

This is a digital copy of a book that was preserved for generations on library shelves before it was carefully scanned by Google as part of a project to make the world's books discoverable online.

It has survived long enough for the copyright to expire and the book to enter the public domain. A public domain book is one that was never subject to copyright or whose legal copyright term has expired. Whether a book is in the public domain may vary country to country. Public domain books are our gateways to the past, representing a wealth of history, culture and knowledge that's often difficult to discover.

Marks, notations and other marginalia present in the original volume will appear in this file - a reminder of this book's long journey from the publisher to a library and finally to you.

Usage guidelines

Google is proud to partner with libraries to digitize public domain materials and make them widely accessible. Public domain books belong to the public and we are merely their custodians. Nevertheless, this work is expensive, so in order to keep providing this resource, we have taken steps to prevent abuse by commercial parties, including placing technical restrictions on automated querying.


We also ask that you:

- + *Make non-commercial use of the files* We designed Google Book Search for use by individuals, and we request that you use these files for personal, non-commercial purposes.
- + *Refrain from automated querying* Do not send automated queries of any sort to Google's system: If you are conducting research on machine translation, optical character recognition or other areas where access to a large amount of text is helpful, please contact us. We encourage the use of public domain materials for these purposes and may be able to help.
- + *Maintain attribution* The Google "watermark" you see on each file is essential for informing people about this project and helping them find additional materials through Google Book Search. Please do not remove it.
- + Keep it legal Whatever your use, remember that you are responsible for ensuring that what you are doing is legal. Do not assume that just because we believe a book is in the public domain for users in the United States, that the work is also in the public domain for users in other countries. Whether a book is still in copyright varies from country to country, and we can't offer guidance on whether any specific use of any specific book is allowed. Please do not assume that a book's appearance in Google Book Search means it can be used in any manner anywhere in the world. Copyright infringement liability can be quite severe.

About Google Book Search

Google's mission is to organize the world's information and to make it universally accessible and useful. Google Book Search helps readers discover the world's books while helping authors and publishers reach new audiences. You can search through the full text of this book on the web at http://books.google.com/







50,6 58 ,100

.

.

•

• .

. . .

.

WASHINGTON GOVERNMENT PRINTING OFFICE 1893

c,4.



No. 100

GEOLOGICAL SURVEY

UNITED STATES

OF THE

BULLETIN

J.C.Branner

22/ ,285 75 -DEPARTMENT OF THE INTERIOR

214513

.

.

.

.

.

.

· _ ·

.

.

,

YAAAA GACTAATS

.

UNITED STATES GEOLOGICAL SURVEY

J. W. POWELL, DIRECTOR

•

BIBLIOGRAPHY AND INDEX

OF THE ١ PUBLICATIONS OF THE UNITED STATES GEOLOGICAL SURVEY WITH THE LAWS GOVERNING THEIR PRINTING AND DISTRIBUTION BY ۳°-. PHILIP CREVELING WARMAN . · · · · · · WASHINGTON GOVERNMENT PRINTING OFFICE 1893

. . • . .

CONTENTS.

٠

,

•

.

•

.

.

•

.

,

-

Letter of transmittal	
Notice	
Preface	
Laws relating to the publications of the U.S. Geological Survey	
Bibliography of the publications of the U.S. Geological Survey	
Annual Reporte	
Monographs	
Bulletins	
Reports on Mineral Resources	
Geologic Atlas of the United States and auxiliary and subsidiary maps	
Geologic folios	
Topographic atlas sheets	
Special topographic sheets	
Miscellaneous topographic maps	
Miscellaneous publications	
Circulars of instructions	
Regulations	
Circular concerning publications	
Guyot's tables	
History of American State surveys	
Rules and suggestions for preparation of manuscript and illustrations.	
Johnson's report on the iron regions of Louisiana and Texas	
Digest of decisions concerning water in the arid region	
Index to the publications of the U.S. Geological Survey	
5	,

۲

.

· · ·

,

LETTER OF TRANSMITTAL.

· _

DEPARTMENT OF THE INTERIOR, UNITED STATES GEOLOGICAL SURVEY, Washington, D. C., April 20, 1893.

SIR: I have the honor to transmit herewith the manuscript of a bibliography and index of the publications of the Geological Survey, with a compilation of the laws governing their printing and distribution, prepared with a view to its publication as a bulletin.

Permit me to make use of this opportunity to thank you for the privilege of diverting a portion of my attention to this work and for your constant support and encouragement while engaged therein.

P. C. WARMAN.

Hon. J. W. POWELL, Director.

7

÷

NOTICE.

All the publications of the U. S. Geological Survey are either sold or exchanged for scientific works of like value except the series of Annual Reports. The larger portion of the Survey's quota of the latter, also, go regularly to institutions and individuals with whom the Survey has established exchange relations, so that only a limited number of any Annual are available for gratuitous distribution, and these are quickly exhausted. The earlier Annuals can no longer be supplied by the Geological Survey, but the Secretary of the Interior has a small number for sale at cost of paper, printing, and binding. The Monographs, Bulletins, and Mineral Resources are purchasable of the Director of the Geological Survey at like low prices, which are given individually throughout the bibliography in this Bulletin. Checks, drafte, or postage stamps can not be received; all remittances must be for the exact amount in currency or by postal note or money order made payable to the Chief Clerk of the U. S. Geological Survey.

8

PREFACE.

The publications of the U. S. Geological Survey catalogued and indexed herein are: Annual Reports 1 to 12, Monographs I to XX, Bulletins 1 to 99 (except 87, 88, and 89, reserved as numbers of a series not yet completed), the first eight volumes of Mineral Resources (1882– 1891), such portions of the Geologic Atlas, with auxiliary and subsidiary maps, as have been completed, and a few miscellaneous brochures. The work has been done incidentally to the compiler's regular official duties, and therefore in a desultory manner, occupying his attention, now five minutes, now a half hour, through more than a year's time.

In the bibliographic work no limitations of detail were set, and the information given approximates completeness. Respecting the index, however, the intention has been to avoid much elaboration, which the Director of the Survey thought not highly desirable. The plan contemplated a broad and systematic classification of contents, alphabetically arranged, rather than a detailed and full index composed of unrelated items. To this end the large domain of knowledge into which the publications of the Geological Survey enter has been conceived as falling into the following fields: Geology (structural), geologic processes, petrography, paleontology, topography, and chemistry and physics. Under these names themselves and under the names of grand divisions in each of these fields entries have been grouped. For example, entries of a more strictly geologic character will be found aggregated under the period names of the stratigraphic column-Archean, Algonkian, Cambrian, Silurian, etc.; geologic processes, under the names of the processes, as Degradation, Metamorphism, Volcanism, etc.; those of a paleontologic nature, under Paleontology, Paleobotany, Plants, Vertebrate, Invertebrate, Brachiopoda, Lamellibranchiata, Pteropoda, etc.; those of a petrographic character, under Petrography, Lithology, Igneous, Sedimentary, Rocks, etc.; and so on. The names of states and countries have been treated as leading words, and so of course have the names of authors; and each paper has been entered under every significant word in its title.

For many of the bibliographic details the writer is indebted to Mr. James C. Pilling, who, while Chief Clerk of the Survey, was in the habit

PREFACE.

of making memoranda of such matters as they passed through his hands; and he has contributed valued suggestions during the reading of the proof. Any excellence the index may be found to possess is due in large measure to Mr. G. K. Gilbert, who is responsible for interesting the writer in the project and who has at all times been found ready to advance it by advice and aid, and to Messrs. Whitman Cross, A. C. Peale, Charles S. Prosser, and I. C. Russell, who have kindly rendered assistance in special lines.

P. C. W.

WASHINGTON, D. C., May 25, 1893.

LAWS RELATING TO THE PUBLICATIONS OF THE UNITED STATES GEOLOGICAL SURVEY.

The legal provisions under which the various editions of the reports of the U. S. Geological Survey are published, sold, and distributed are as follows:

GENERAL PROVISIONS IN THE ORGANIC ACT.

The publications of the Geological Survey shall consist of the annual report of operations, geological and economic maps illustrating the resources and classification of the lands, and reports upon general and economic geology and paleontology. The annual report of operations of the Geological Survey shall accompany the annual report of the Secretary of the Interior. All special memoirs and reports of said Survey shall be issued in uniform quarto series if deemed nccessary by the Director, but otherwise in ordinary octavos. Three thousand copies of each shall be published for scientific exchanges and for sale at the price of publication; and all literary and cartographic materials received in exchange shall be the property of the United States and form a part of the library of the organization: And the money resulting from the sale of such publications shall be covered into the Treasury of the United States * * * [Approved March 3, 1879.]—Statutes at Large, vol. 20, pp. 594-595.

USUAL NUMBER EDITION.

Fifteen hundred and fifty copies of any document ordered by Congress shall be printed, and that number shall be known as the usual number. No greater number shall be printed unless ordered by either House or as hereinafter provided.—*Revised* Statutes, sec. 3792.

Increased for a time to 1,900 to meet the requirements of law, and subsequently decreased to 1,734.

USUAL NUMBER TO BE ADDED TO ALL ORDERS.

Resolved by the Senate and House of Representatives of the United States of America in Congress assembled, 'That whenever any document or report shall be ordered printed by Congress, there shall be printed, in addition to the number in each case stated, the "usual number" of copies for binding and distribution among those entitled to receive them; and this shall apply to all unexecuted orders now in the office of the Public Printer. [Approved July 7, 1882.]- Statutes at Large, vol. 22, p. 387.

When the foregoing joint resolution was approved, monograph 11 of the survey publications—the one first to appear—had just been printed and was then being delivered; it was consequently not covered by this resolution, and in order that the same number of copies should be published of it as of the monographs to succeed it, the following joint resolution was subsequently passed:

USUAL NUMBER OF MONOGRAPH II.

Resolved by the Senate and House of Representatives of the United States of America in Congress assembled, That there be printed at the Government Printing Office the usual number of monograph second of the publications of the United States Geological Survey, with the necessary illustrations, and to conform to the editions al-

12 PUBLICATIONS OF THE U.S. GEOLOGICAL SURVEY. (MIL 104.

ready issued by the Survey. [Approved March 2, 1885.]-Statutes at Large, vol. 23, p. 513. •••

MESSAGE AND DOCUMENTS EDITION.

Of the defuments named in this section there shall be printed and bound, in addition to the usual number for Congress, the following numbers of copies, namely :

First. Of the documents accompanying the annual reports of the Executive Departments, one thousand copies for the use of the members of the Senate, and two thousand copies for the use of the members of the House of Representatives .- Re-• viral Statutes, sec. 3758.

DEPARTMENTAL EDITION.

Provided, That hereafter the Congressional Printer shall print, upon the order of the heads of the Executive Departments, respectively, only such limited number of the annual reports of such Departments and necessary accompanying reports of subordinates as may be deemed necessary for the use of Congress.-Revised Statutes, Supplement, p. 93.

SECOND AND THIRD ANNUALS, SPECIAL RDITION.

Resolved by the Senate and House of Representatives of the United States of America in Congress assembled. That there be printed, at the Government Printing Office eleven thousand copies each of the second and third annual reports of the Director of the United States Geological Survey, with the necessary illustrations and charts, five thousand copies of which shall be for the use of the House of Representatives, two thousand five hundred for the use of the Senate, and two thousand five hundred for the use of the United States Geological Survey, and one thousand for sale by the Public Printer, at the cost of publication with ten per cent added thereto; the illustrations and charts to be made by the Public Printer under the direction of the joint committee on printing. [Approved August 5, 1882.]-Statutes at Large, vol. 22, p. 393.

FOURTH AND FIFTH ANNUALS, SPECIAL EDITION.

Resolved by the Senate and House of Representatives of the United States of America in Congress assembled. That there be printed at the Government Printing Office, in addition to the number already ordered by law, fifteen thousand five hundred copies of each of the Fourth and Fifth Annual Reports of the Director of the United States Geological Survey, uniform with the preceding volumes of the series; of which three thousand five hundred of each shall be for the use of the Senate. seven thousand for the use of the House of Representatives, and five thousand for distribation by the Geological Survey. [Approved June 26, 1884.]-Statutes at Large, col. 23, p. 276.

SIXTH AND SEVENTH ANNUALS, SPECIAL EDITION.

Resolved by the Senate and House of Representatives of the United States of America in Congress assembled, That there be printed at the Government Printing Office, in addition to the number already ordered by law, fifteen thousand five hundred copies of each of the sixth and seventh annual reports of the Director of the United States Geological Survey, uniform with the preceding volumes of the series; of which three thousand five hundred shall be for the use of the Senate, seven thousand for the use of the House of Representatives, and five thousand for the distribution by the Geological Survey. [Approved March 2, 1885.]-Statutes at Large, vol. 23, p. 519.

EIGHTH AND NINTH ANNUALS, SPECIAL EDITION.

Resolved by the Senate (the House of Representatives concurring herein), That there be printed at the Government Printing Office, in addition to the number already ordered by law, fifteen thousand five hundred copies of the eighth and ninth annual reports

of the Director of the United States Geological Survey, uniform with the preceding volumes of the series, of which three thousand five bundred of each shall be for the use of the Senate, seven thousand for the use of the House of Represent tives, and five thousand for distribution by the Geological Survey.—Congressional Record, vol. 19, pp. 6498, 6990.

TENTH, ELEVENTH, AND TWELFTH ANNUALS, SPECIAL EDITION.

Resolved by the House of Representatives (the Senate concurring herein), That there be printed at the Government Printing Office, in addition to the number already ordered by law, fifteen thousand five hundred copies each of the tenth, eleventh, and twelfth annual reports of the Director of the United States Geological Survey, uniform with the preceding volumes of the series, of which three thousand five hundred of each shall be for the use of the Senate, seven thousand for the use of the House of Representatives and five thousand for distribution by the Geological Survey.— Congressional Record, vol. 21, pp. 872, 2142.

DISTRIBUTION OF PUBLIC DOCUMENTS.

The copies of journals, books, and public documents which are or may be authorized to be distributed to incorporated bodies, institutions, and associations within the States and Territories, shall be distributed to such bodies as shall be designated to the Secretary of the Interior by each of the Senators from the several States respectively, and by the Representatives in Congress from each congressional district, and by the Delegate from each Territory. The distribution shall be made in such manner that the quantity distributed to each congressional district and Territory shall be equal; except that whenever the number of copies of any publication is insufficient to supply therewith one institution, upon the designation of each member of the Senate and House of Representatives, the copies at the disposal of the Secretary may be distributed to such incorporated colleges, public libraries, athenseums, literary and scientific institutions, boards of trade, or public associations, as he may select.

The selection of an institution to receive the documents ordered to be published or procured at the first session of any Congress shall control the documents of the entire Congress, unless another designation be made before any distribution has taken place under the selection first made. Where the same work is printed by order both of the Senate and House of Representatives, the duplicates may be sent to different institutions, if so desired, by the member whose right it is to direct the distribution. And the public documents to be distributed by the Secretary of the Interior **shall** be sent to the institutions already designated, unless he shall be satisfied that any such institution is no longer a suitable depository of the same. Congressional journals and public documents, authorized to be distributed to institutions on the designation of members of Congress, shall be sent to such libraries and institutions only as shall signify a willingness to pay the cost of their transportation.—*Revised Statutes, secs. 501, 502.*

V DISTRIBUTION OF SPECIAL MEMOIRS AND REPORTS OF THE SURVEY.

Resolved by the Senate and House of Representatives of the United States of America in Congress assembled, That there shall be distributed from the number of special memoirs and reports of the United States Geological Survey now authorized by law one copy of every such publication to every public library which shall be designated to the Secretary of the Interior as follows: Two public libraries to be designated by each of the Senators from the States, respectively, two public libraries by the Representative in Congress from every Congressional district, and two public libraries by the Delegate from every Territory; such public libraries to be additional to those to which the said publications are distributed under existing law. [Approved March 3, 1887.]—Statutes at Large, vol. 24, p. 647,

SALE OF PUBLIC DOCUMENTS BY THE PUBLIC PRINTER.

If any person desiring extra copies of any document printed at the Government Printing Office by authority of law shall, previous to its being put to press, notify the Congressional Printer of the number of copies wanted, and shall pay to him in advance the estimated cost thereof and ten per cent thereon, the Congressional Printer may, under the direction of the Joint Committee on Public Printing, furnish the same.—Revised Statutes, sec. 3809.

SALE OF PUBLIC DOCUMENTS BY THE SECRETARY OF THE INTERIOR.

Resolved, by the Senate and House of Representatives of the United States of America in Congress assembled, That the Secretary of the Interior be, and he is hereby, authorized to sell at cost price, to any party wishing to purchase the same, any public document of which copies available for this purpose, not required for official use, remain: Provided, That only one copy of any document be sold to any one person. [Approved March 3, 1887.]—Statutes at Large, vol. 24, p. 647.

BIBLIOGRAPHY

OF THE

PUBLICATIONS OF THE UNITED STATES GEOLOGICAL SURVEY.

.

.

i

15

٠.

•

•

、 、

_____.

BIBLIOGRAPHY OF THE PUBLICATIONS OF THE U.S. GEOLOGICAL SURVEY.

ł

By P. C. WARMAN.

ANNUAL REPORTS.

FIRST ANNUAL REPORT, 1879-1880.

[First] Annual report of the United States geological survey [by Clarence King, director].

In 46th congress, 3d session, house of representatives, ex. doc. 1, part 5, report of the secretary of the interior, being part of the message and documents communicated to the two houses of congress at the beginning of the third session of the forty-sixth congress, in three volumes, vol. 11, pp. 333-392; Washington, 1880. 8⁵. No map. The report is dated Nov. 1, 1880, and signed Clarence King, director.

This edition of this volume consisted of 1,900 copies, the "usual number." A portion of these (about 800) were, as is customary, delivered unbound; the remainder (about 1,100) were printed later and bound in sheep, and these constitute vol. 10 of the "Executive documents of the house of representatives for the third session of the forty-sixth congress."

In addition to the "usual number" an edition of 3,000 copies of the same document was printed, as the law directs, "1,000 copies for the use of the members of the senate and 2,000 copies for the use of the members of the house of representatives." These 3,000 were bound, as is customary, in black cloth. Their title is identical with that of the 1,900 edition, with the exception of the omission at the top of the designation of the congress, session, etc., the title beginning "Report of the secretary of the interior." Survey report, pp. 333-392.

Besides the 4,900 copies of this volume described above, 750 copies of the same were printed by order of the secretary of the interior. They are bound in dark red cloth and titled as follows:

Annual report | of the | secretary of the interior | on the | operations of the department | for | the year ended June 30, 1880 | In three volumes. | Volume II. |

Washington: | government printing office. | 1880.

The survey report occupies pp. 333-392.

On the requisition of the director of the survey the secretary of the interior caused to be printed for the use of the survey 2,000 separate copies of the survey report, as follows:

First annual report | of the | United States geological survey | to the | hon. Carl Schurz, | secretary of the interior. | By | Clarence King, | director. |

Washington: | government printing office. | 1880.

Paper cover bearing title as above within a border; inner title same, no border, verso blank; the report, pp. 3-62, 8°. Map. This description applies to one-half

Bull. 100----2

17

18 PUBLICATIONS OF THE U. S. GEOLOGICAL SURVEY. (BULL 109.

of the edition only; the other 1,000 copies have no map or paper cover, but were bound in dark red cloth, with the following half-title in gilt on the front cover: First annual report | of the | U. S. geological survey | King, 1880

The only other changes from the original issue are of pagination and running heading on versos, which is changed from "Report of the secretary of the interior" to uniformity with the recto heading—"United States geological survey." The map accompanying the paper-cover quota is entitled "Map showing geographical divisions of the U. S. geological survey, 1880." The "colored areas indicate divisions now [then] organized," all of which are west of the 102d meridian.

Sold by the secretary of the interior, by authority of a joint resolution approved March 3, 1887, for 50 cents.

All the forms of this survey report thus far described were probably printed from the same plates, the type being long primer, with subreports, tables, etc., in brevier. By order of the secretary of the interior there were published 1.000 additional copies of the report, as follows:

First annual report | of the | United States geological survey | to the | hon. Carl Schurz, | secretary of the interior. | By | Clarence King, | director. |

Washington: | government printing office. | 1880.

Paper cover bearing title as above within a border; inner title same, no border, verso blank; text, pp. 3-79. Royal 8[°]. Map. as in the other separate.

The matter was partly, at least, reset, subreports appearing in long primer also, instead of in brovier. The type page is practically the same size as in the carlier separate, but the work is printed on sheets of royal octavo size.

I have seen the same separate bound in the customary dark red cloth, without a paper cover, showing that there were two styles of issue, as was the case with the smaller separate, but I have been unable to ascertain the number of copies issued of each style; the survey requisition merely called for 1,000 copies.

This report was prepared by Mr. King in the fall of 1880 while engaged in survey work in California, and was transmitted to the secretary of the interior from San Francisco. The Washington office not having been fully organized, and there being no special person to supervise the preparation of the survey reports. Mr. King thought it best to submit his report in type; therefrom a private edition of 500 copies was printed; title and collation as follows:

First | annual report | of the | U. S. geological survey | to the | hon. Carl Schurz, | secretary of the interior. | By | Clarence King, | director.

[San Francisco, Cal.: 1880.]

Paper cover bearing title as above; inner title same, verso blank; the report, pp. 3-77. 8° .

SECOND ANNUAL REPORT, 1880-1881.

47th congress, | 1st session. | House of representatives. | Ex. doc. 1, | part 5. | Report | of the | secretary of the interior; | being part of | the message and documents | communicated to the | two houses of congress | at the | beginning of the first session of the forty-seventh congress. | In four volumes. | Volume III. |

Washington: | government printing office. | 1882.

Paper cover with title as above; inner title same, verso blank; half-title, "Report of the director of the United States geological survey", verso blank; letter of trafismittal, p. iii, verso blank; table of contents (including list of illustrations), pp. v-x; text (including half-titles of individual papers), pp. xi-lv, 1-565; index, pp. 567-588. Royal 8⁵. Plates I-LXI; figs. 1-32; 1 map in pocket. Plate XXXVI, opposite p. 162, is wrongly numbered XXXV.

SECOND ANNUAL REPORT.

WABNAN.]

CONTENTS.

Tago
XI-LV
3-46
47 -166
167-200
201-290
291330
331-401
403-566

This edition consisted of 1,900 copies, the "usual number." Of these, about 800 were, as is customary, delivered unbound, as described above; the remainder were printed later and bound in sheep as vol. 11 of the "Executive documents of the house of representatives for the first session of the forty-seventh congress."

Another edition as follows:

Report | of the | secretary of the interior; | being part of | the message and documents | communicated to the | two houses of congress | at the | beginning of the first session of the forty-seventh congress. | In four volumes. | Volume III. |

Washington: | government printing office. | 1882.

Title as above, verso blank; half-title and remainder of collation and the contents as in the preceding edition.

This is the 3,000 edition; bound in black cloth. Another edition as follows:

Annual report | of the | secretary of the interior | on the | operations of the department | for | the year ended June 30, 1881. | In four volumes. | Volume III. |

Washington: | government printing office. | 1882.

Title as above, verso blank; half-title and remainder of collation and the contents as in the preceding editions.

This edition consisted of 750 copies, ordered by the secretary of the interior for distribution by the department; bound in dark red cloth. Another edition as follows:

Second annual report | of the | United States geological survey | to the | secretary of the interior | 1880-'81 | by | J. W. Powell | director | [Survey design] |

Washington | government printing office | 1882

Title as above, verso blank; half-title and remainder of collation and the contents as in the preceding editions, with the exception that this edition has on pp. 565-566 a "Postscript on graphic table," followed by an additional plate (LXII), entitled "Graphic table for computation of thermic correction."

This edition, ordered by joint resolution of congress approved August 5, 1882, consisted of 11,000 copies; bound in dark red cloth.

The second annual is sold by the secretary of the interior, under authority of a joint resolution approved March 3, 1887, at the price of \$1.80.

One hundred copies of this report were divided into the separate papers of which it is composed and the separates issued with the following titles, etc.:

SEPARATES FROM THE SECOND ANNUAL.

Second annual report | of the | United States geological survey | to the | secretary of the interior | 1880-'81 | by | J. W. Powell | director | [Survey design] |

Washington | government printing office | 1882

20

PUBLICATIONS OF THE U. S. GEOLOGICAL SURVEY. [BULL. 100.

Pare

Paper cover with title as above; half-title, "Report of the director of the United States geological survey," verso blank; letter of transmittal, p. iii, verso blank; text, pp. xi-lv. Royal 8° . Plates 1-VII and fig. 1. (Plates VIII and IX of the volume accompany administrative reports, of which there were no separate issues.) 100 copies.

CONTENTS.

	r age.
Introductory	, XI
Tertiary history of the Grand cañon district, by Capt. C. E. Dutton	X11
The history of lake Bonneville, by Mr. G. K. Gilbert	XVI
Geology of the Eureka district, by Mr. Arnold Hague	XVIII
Geology of Leadville, by Mr. S. F. Emmons	2 X
Geology of the Comstock lode, by Mr. G. F. Becker	XXIV
Statistics of coal and iron, by Prof. Raphael Pumpelly	XXVI
The copper-bearing rocks of lake Superior, by Dr. R. D. Irving	XXXI
Precious metal statistics, by Mr. Clarence King	XXXIV
History of the Comstock lode, by Mr. Eliot Lord	XXXVII
New method of hypsometry, by Mr. G. K. Gilbert	XXXVIII
Plan of publication	
General considerations	XLI
General nomenclature	XLII
Colors for geologic cartography	XLIX
Conventional characters for diagrams	LIII
Financial statement	LV

Department of the interior—U. S. geological survey | J. W. Powell director | The | physical geology | of the | Grand cañon district | by | Clarence E. Dutton | Extract from the annual report of the director of the U. S. geological survey—1880–81 | [Survey design] |

Washington | government printing office | 1882 |

Paper cover with title as above; half-title, "The physical geology of the Grand cañon district, by capt. Clarence E. Dutton, ordnance corps, U. S. s.," p. 47, verso blank; text, pp. 49-166. Royal 8°. Plates x-xxxvi; figs. 2-16; 1 map. Plate xxxvi is wrongly numbered xxxv. 100 copies.

CONTENTS,

	r
The Plateau province	
Geography of the Grand cafton district	· · · · · · · · · · · · · · · · · · ·
The terraces	
The Eocene	· · · · · · · · · · · · · · · · · · ·
The Cretaceous	
The Jurassio	
The Trias	
The Vermilion cliffs	
The temples and towers of the Virgen	
The Permian	
The great denudation	
Base levels of erosion	
The Toroweap and Uinkaret	
The Kaibab	
De Motte park	
Point Sublime	
The excavation of the chasm	
Corrasion	
Weathering	

Department of the interior—U. S. geological survey | J. W. Powell director | Contributions | to the | history of lake Bonneville | by | G. K. Gilbert | Extract from the annual report of the director of the U. S. geological survey—1880–81 | [Survey design] |

Washington | government printing office | 1882

WABMAN.]

•

Paper cover with title as above; half-title, "Contributions to the history of lake Bonneville, by G. K. Gilbert," p. 167, verso blank; text, pp. 169-200. Royal 8^o. Plates XXXVII-XLIII; figs. 17-21. 100 copies.

CONTENTS.

Introduction	
The history of the oscillations.	
The lake and the glaciers	
The lake and volcanic eruption	
The lake and mountain building	
Summary	
Summary.	••••••

Department of the interior—U. S. geological survey | J. W. Powell director | Abstract of a report | upon the | geology and mining industry | of | Leadville Lake co. Colorado | by | S. F. Emmons | Extract from the annual report of the director of the U. S. geological survey— 1880-81 | [Survey design] |

Washington | government printing office | 1882

Paper cover with title as above; half title, "Abstract of report on geology and mining industry of Leadville, Lake county, Colorado, by S. F. Emmons," p. 201, verso blank; text, pp. 203-290. Royal So. Plates XLIV and XLV, which are located between pp. 240 and 241. .350 copies—the usual quota of 100 and an additional lot of 250 ordered by the secretary of the interior.

CONTENTS.

	rage
Introductory	203
Topographical position	207
General geology of Mosquito range	211
Rock formations - Composition	215
Archæan rocks	215
Paleozoic formations	216
Cambrian	217
Silurian	218
Carboniferous	218
Quaternary	220
Eraptive or igneous rocks	221
White or Leadville porphyry	222
Other porphyries	222
Dioritic rocks	224
Rock formations—Distribution	225
Sedimentary	225
Bruptive	226
Ore deposits	231
Leadville deposita	234
Descriptive geology of the Leadville region	
General structure	
Area east of Mosquito fault	
Between Mosquito and Ball mountain faults.	244
Between Ball mountain and Weston faults	246
Between Weston and Mike faults	
West of Mike and Weston faulte	251
North of Evans gulch	
Quarternary formations	
Iron hill mines	
Carbonate hill mines	
Fryer hill mines	
Conclusions.	
Metallurgical report.	
Conclusions	280 287
Some separates were ordered by the author and issued in advance of the main	vol-

Some separates were ordered by the author and issued in advance of the main volume; these have title and collate as follows:

Page

Abstract of a report | upon the | geology and mining industry | of | Leadville, Colorado, | with | two colored plates. | By | S. F. Emmons. | geologist-in-charge | Rocky mountain division, U. S. geological survey. | Extract from the annual report of the director of the U. S. geological survey | transmitted December 1, 1881. |

Washington: | government printing office. | 1882.

Paper cover with title as above; "With the compliments of S. F. Emmons," verso blank, 1 l.; title as above, verso blank; list of contents, verso blank; the two colored plates; half-title, "Abstract of report on geology and mining industry of Leadville, Lake county, Colorado, by S. F. Emmons," p. 201, verso blank; text, pp. 203-290. Royal 8°. Plates XLIV and XLV. 250 copies.

Later the author ordered an additional lot; these collate thus:

Paper cover, with title nearly identical with that of the regular official separate; inner title same, verso blank; list of contents, verso blank; text, pp. 203–290. Royal 8°. Plates XLIV and XLV, between pp. 240 and 241. 200 copies.

Department of the interior—U. S. geological survey | J. W. Powell director | A summary | of the | geology of the Comstock lode | and the | Washoe district | by | George F. Becker | Extract from the annual report of the director of the U. S. geological survey—1880–81 | [Survey design] |

Washington | government printing office | 1882

Paper cover with title as above; half-title, "A summary of the geology of the Comstock lode and the Washoe district, by George F. Becker," p. 291, verso blank; two colored plates; text, pp. 293-330. Royal 8⁻⁹. Plates XLVI and XLVII; figs. 22-26. 100 copies.

CONTENTS.

	Page.
Introductory	293
Decomposition of rocks	295
Propylite	297
The rocks of the Washoe district	298
Structural results of faulting	300
Occurrence and succession of rocks	30
Chemistry	
Heat phenomena of the lode	310
The lode	314
Physical investigations	315
On the electrical activity of ore bodics	32
On the thermal effect of kaolinization	32

Department of the interior—U. S. geological survey | J. W. Powell director | Production | of the | precious metals | in | the United States | by | Clarence King | Extract from the annual report of the director of the U. S. geological survey—1880–81 | [Survey design] |

Washington | government printing office | 1882

Paper cover with title as above; half-title, "Production of the precious metals in the United States, by Clarence King," p. 331, verso blank; letter of transmittal (dated New York, November 1, 1881), pp. 333-335, verso blank; text, pp. 337-401. Royal 8°. Plates XLVIII-LIII. 100 copies.

CONTENTS.

		Page.
	Letter of transmittal	333
	Method followed in compilation	337
	Classification of mines	. 341 -
•	Classification of reduction works	342
	Statistics of the Pacific division	343
	California	343

WARMAN.]

SEPARATES FROM SECOND ANNUAL.

Statistics of the Pacific division-continued.	Page
Nevada	
Ūtah	
Arizona.	
Iduho	
Oregon	
Washington	
Alaska	
Statistics of the division of the Rocky mountains	
Colorado	
Dakota	
Montana	
New Mexico	
Wyoming	
Statistics of the eastern division	
Silver contained in placer gold	
Résumé of reduction statistics.	
Production unaccounted for in the preceding tables	
Assay value of fine bullion	
Discount and market value	
The outlook	
Final disposition of the precious metals-coinage	
Consumption of the precious metals in the arts	
Other estimates of the bullion product	
Ballion product of the world	
Explanation of charts	400

Reprinted, with more tabular detail, as: "Department of the interior. Tenth census of the United States. Francis A. Walker, superintendent. Statistics of the production of the precious metals in the United States. By Clarence King, special agent of the census. [Seal of the department of the interior.] Washington: government printing office. 1881." Paper cover with title as above; inner title same, verso blank; table of contents, pp. 5-6; text, pp. 7-94. 4°. Plates A-F, being the same six as in the survey publication.

Appears also, without the plates, as chap. VII of vol. XIII of the Tenth census of the United States, pp. 296-381; Washington, 1885. 4° .

Department of the interior—U. S. geological survey | J. W. Powell director | A new method | of | measuring heights | by | means of the barometer | by | G. K. Gilbert | Extract from the annual report of the director of the U. S. geological survey—1880–81 | [Survey design] |

Washington | government printing office | 1882

Paper cover with title as above; half-title, "A new method of measuring heights by means of the barometer, by G. K. Gilbert," p. 403, verso blank; text, pp. 405– 566. Royal 8°. Plates LIV-LXII; figs. 27-32. 100 copies.

CONTENTS.

The problem stated	405
The fundamental principle	405
Barometers	407
Modifying conditions	409
Gradient	412
Devices for the elimination of errors due to gradient	415
Temperature	420
Devices for the elimination of errors due to temperature	423
Humidity	435
Devices for the elimination of errors due to humidity	426
Brrors of observation	427
General devices for diminishing hypsometric errors	429
Relative importance of different sources of error	434
The practical problem	435

Page.

PUBLICATIONS OF THE U. S. GEOLOGICAL SURVEY. (BULL 100.

	Page.
The new solution	437
The formula	439
Comparative tests	451
Comparison with Williamson's method	. 452
Comparison with Whitney's method	465
Comparison with Plantamour's method	480
Comparison by means of observations at mount Washingt	488
Comparative computations from monthly means	495
Summary	498
Possible improvements	501
1. Redetermination of the constant	501
2. Provision for diurnal periodicity	503
3. Provision for annual periodicity	513
4. Addition of a third base station	518
5. Better form for thermic term	536
6. General provision for non-periodic gradient	536
7. Special provision for non-periodic gradient	539
8. Summary	
Limitations to utility	544
The work of others	
On the uso of the table	
Supplementary note on devices to eliminate wind influence	

Two additional lots of these separates were ordered by the department, one of 250 copies in June, 1882, and the other of 350 copies in June, 1883. It is probable that the former of these lots are identical with the regular 100 separates described above, and that the latter—a year later—are like one 1 have seen which is made up as follows: Cover title as in the regular separates; inner title same, verso blank; contents, differing slightly from those in the regular separate, 1 l., verso blank; text, pp. 405–566; special index to the separate, pp. [i]-iv. Royal 8². Plates LIV-LXM; figs. 27-32.

THIRD ANNUAL REPORT, 1881-1882.

47th congress, | 2d session. | House of representatives. | Ex. doc. 1, | part 5. | Report | of the | secretary of the interior; | being part of | the message and documents | communicated to the | two houses of congress | at the | beginning of the second session of the forty-seventh congress. | In four volumes. | Volume III. |

Washington: | government printing office. | 1883.

Paper cover with title as above; inner title same, verso blank; half-title, "Report of the director of the United States geological survey," p. iii, verso blank; letter of transmittal, p. [v], verso blank; table of contents. pp. vii-ix, verso blank; list of illustrations, pp. xi-xiii, verso blank; text (including half-titles, contents, etc., of individual papers, and plate explanations), pp. xv-xviii, 1-550; index, pp. 551-564. Royal 8°. Plates 1-XXXV and 1-32; 56 figures.

CONTENTS.

	Page.
Powell (J. W.), Report of the director	XV-XVIII
Chiefs of divisions, administrative reports of	1-4i
Marsh (O. C.), Birds with teeth	45-88
Irving (R. D.), The copper-bearing rocks of lake Superior	80_199
Russell (1. C.), Sketch of the geological history of lake Lahontan	180.935
Hague (A.), Abstract of report on geology of the Eureka district, Nevada	927 900
Chamberlin (T. C.), Preliminary paper on the terminal moraine of the second glacial exoch	201 409
White (C. A.), A review of the non-marine fossil mollusca of North America	403-550

This edition consisted of 1,900 copies, the "usual number," about 800 of which were delivered unbound, as described above; the remainder were printed later and bound in sheep as vol. 12 of the "Executive documents of the house of representatives for the second session of the forty-seventh congress." WARMAN.]

Another edition as follows:

Report | of the | secretary of the interior; | being part of | the message and documents | communicated to the | two houses of congress | at the | beginning of the second session of the forty-seventh congress.

| In four volumes. | Volume 111. |

Washington: | government printing office. | 1883.

Advertisement of the publications of the survey, pp. [i]-ii; title as above, verso blank; half-title and remainder of collation and the contents as in the preceding edition.

This is the 3,000 edition; bound in black cloth. Another edition as follows:

Annual report | of the | secretary of the interior | on the | operations of the department | for | the year ended June 30, 1882. | In four volumes. | Volume III. |

Washington: | government printing office. | 1883.

Advertisement of the publications of the survey, pp.[i]-ii; title as above, verso blank; half-title and remainder of collation and the contents as in the previous editions.

This edition consisted of 750 copies; bound in dark red cloth. Another edition as follows:

Third annual report | of the | United States geological survey | to the | secretary of the interior | 1881-'82 | by | J. W. Powell | director | [Survey design] |

Washington | government printing office | 1883

Advertisement of the publications of the survey, pp. [i]-ii; title as above, verso blank; half-title and remainder of collation and the contents as in the preceding editions.

This edition, ordered by joint resolution approved August 5, 1882, consisted of 11,000 copies; bound, as usual, in dark red cloth, but 50 copies were delivered in paper covers.

The third annual is sold by the secretary of the interior. under authority of a joint resolution approved March 3, 1887, at the price of \$2.21.

One hundred copies of this report were divided into the separate papers composing the volume and the separates issued with the following titles:

SEPARATES FROM THE THIRD ANNUAL.

Third annual report | of the | United States geological survey | to the | secretary of the interior | 1881-'82 | by | J. W. Powell | director | [Survey design] |

Washington | government printing office | 1883

Paper cover bearing title as above; inner title same, verso blank; half-title, "Report of the director of the United States geological survey," p. iii, verso blank; letter of transmittal to the secretary, p. [v], verso blank; table of contents (of the whole volume), pp. vii-ix, verso blank; list of illustrations (of the whole volume), pp. xi-xiii, verso blank; text, being the director's own report and the administrative reports of chiefs, pp. xv-xviii, 1-41, verso blank; half-title for accompanying papers, p. 43, verso blank. Royal 8°. Plates I and II; figs. 1 and 2. 100 copies.

Department of the interior—U. S. geological survey | J. W. Powell director | Birds with teeth | by | Othniel Charles Marsh | Extract from the third annual report of the director—1881–82 [Survey design] |

Washington | government printing office | 1883

Paper cover with title as above; half-title, "Birds with teeth, by professor O. C. Marsh," p. 15, verso blank; contents (including illustrations), pp. 47-48; text. pp. 49-88. Royal 8°. Figs. 3-33. 350 copies—100 regular separates and an additional lot of 250 ordered by the author.

CONTENTS.

	ANEC
Introduction	. 49
Description of Hesperorn's	. 52
Restoration of Hesperornis	. 64
Description of Ichthyornis	
Restoration of Ichthyornis	. 77
Conclusion	

Department of the interior—U. S. geological survey | J. W. Powell director | The | copper-bearing rocks | of | lake Superior | by | Roland Duer Irving | Extract from the third annual report of the director— 1881–82 | [Survey design] |

Washington | government-printing office | 1883

Paper cover with title as above; half-title, "The copper bearing rocks of lake Superior, by Roland Duer Irving," p. 89, verso blauk; contents (including illustrations), pp. 91–92; text, pp. 93–188. Royal 8°. Plates III-XVII; figs. 34–43. 100 copies.

CONTENTS.

CONTRATS.	
	Page.
Lutroductory	93
Extent and general nature of the Keweenaw or copper-bearing series	95
Lithology of the Keweenaw sories	101
Structural features of the three classes of rocks of the Keweenaw series	116
General stratigraphy of the Kewoenaw	128
The Keweenawan rocks of the south shore of lake Superior	139
The Keweenawan rocks of the north and east shores of lake Superior	. 140
Relations of the Keweenawan rocks to the associated formations	. 147
Structure of the lake Superior basin	174
The copper deposits	180 .

Department of the interior—U. S. geological survey | J. W. Powell director | Sketch | of the | geological history | of | lake Lahontan | a Quaternary lake of northwestern Nevada | by | Israel Cook Russell | Extract from the third annual report of the director—1881–82 | [Survey design] |

Washington | government printing office | 1883

Paper cover with title as above; half-title, "Sketch of the geological history of lake Lahontan, a Quaternary lake of northwestern Nevada, by Israel C. Russell," p. 189, verso blank; contents, p. 191, verso blank; illustrations, p. 193, verso blank; text, pp. 195-235. Royal 8³. Plates XVIII-XXIII; figs. 44-56. 100 copies.

CONTENTS.

	rage.
Introduction	195
Lake Laboutan	203
The smaller fossil lakes of the Great basin	234

Department of the interior—U. S. geological survey | J. W. Powell director | Abstract of report | on the | geology of the Eureka district | Nevada | by | Arnold Hague | Extract from the third annual report of the director—1881–82 | [Survey design] |

Washington | government printing office | 1883

Paper cover with title as above; half-title, "Abstract of report on geology of the Euroka district, Nevada, by Arnold Hague," p. 237, verso blank; contents and illus-

WARMAN.

trations, p. 239, verso blank; text, pp. 241-290. Royal 8°. Plates XXIV and XXV. 100 copies.

CONTENTS.

•	Page.
Introduction	. 211
General description	. 244
Paleozoic formations	. 248
Cambrian rocks	254
Silurian rooks	. 260
Devonjan rocks	264
Carboniferous rocks	268
Pre-Tertiary igneous rocks	
Tertlary and post-Tertiary volcanic rocks	
Geological cross-sections.	

An additional lot ordered by the author have slightly different title, as follows: Department of the interior—U. S. geological survey | J. W. Powell director | Ab-

stract of report | on the | geology of the Eureka district | Nevada | by | Arnold Hague | Extract from the annual report of the director of the U.S. geological survey-1881-82 | [Survey design] }

Washington | government printing office | 1883

Collation and contents as given above for the regular separates. 150 copies.

Department of the interior—U. S. geological survey | J. W. Powell director | Preliminary paper | on the | terminal moraine | of the | second glacial epoch | by | Thomas Chrowder Chamberlin | Extract from the third annual report of the director—1881–82 | [Survey design] |

Washington | government printing office | 1883

Paper cover with title as above; half title, "Preliminary paper on the terminal moraine of the second glacial epoch, by Thomas C. Chamberlin," p. 291, verso blank; contents and illustrations, pp. 293-294; text, pp. 295-402. Royal 8". Plates XXVI-XXXV. 100 copies.

CONTENTS.

-	
Preliminary definitions	295
Structural classification of drift	296
Genetic classification of drift	296
Associated topographical types	304
The moraine	310
Distribution	313
Special descriptions of morainic loops	314
Moraine of the Green bay glacier	315
Moraine of the lake Michigan glacier	322
Moraine of the Grand traverse glacier	326
Moraine of the Saginaw glacier	327
Moraine of the western Eric or the Manmee glacier	330
Moraine of the Scioto glacier	338
Moraine of the Grand river glacier	311
Dentate margin assumed in the ridged regions	344
Separation of the older from the younger moraine	347
Moraine of the Genesee glacier	351
Moraine of the glacier of the Finger lake region	353
_ Moraine of the Mohawk valley	360
The western marginal moraine of the Hudson river glacier	366
A collateral belt of moraines	369
Morainic loops of the coast region	379
Interlobate moraines in the coast region	380
Moraine of the Chippewa valley glacier	381
Moraine of the lake Superior glacier	382
Moraine of the Minnesota valley glacier	388
Moraine of the Dakota valley glacier	393
Moraines of the Missouri coteau	396
Possible course of the moraine beyond present exploration	401

Paga

28 PUBLICATIONS OF THE U. S. GEOLOGICAL SURVEY. [BULL 100.

Department of the interior—U. S. geological survey | J. W. Powell director | A review | of the | non-marine fossil mollusca | of | North America | by | Charles A. White | Extract from the third annual report of the director—1881–82 | [Survey design] |

Washington | government printing office | 1883

Paper cover with title as above; half-title, "A review of the non-marine fossil mollusca of north America, by C. A. White, m. d.," p. 403, verso blank; letter of transmittal, pp. 405-406; contents, p. 407, verso blank; illustrations, p. 409, verso blank; text, pp. 411-486; plate explanations, pp. 488; 490, 492, and the consecutive even numbers (versos) to and including 550, the recto in each case being blank. Royal 8°. Plates 1-32, each composed of a number of figures. 100 copies.

CONTENTS.

	P
Letter of transmittal	
Introductory remarks	•••••••••••••••••••••••••••••••••••••••
Annotated and illustrated catalogue	••••••••••••••••••••••••••••••••••••••
Conchifera	
Gasteropoda	· · · · · · · · · · · · · · · · · · ·
Tabular view of the non-marine fossil mollusca of North America	
Spurious and doubtful species	
General discussion	

preliminary issue, as follows:

Department of the interior—U. S. geological survey | J. W. Powell director | A review | of the | non-marine fossil mollusca | of | North America | by | Charles A. White | Extract from the annual report of the director of the U. S. geological survey—1881–82 | [Survey design] |

Washington | government printing office | 1883 | 5478

Paper cover with title as above; inner title same, verso blank; contents, p. iii; illustrations, p. iv; letter of transmittal, pp. 3-4; text, pp. 5-80; plate explanations, pp. 82, 84, 86, and the consecutive oven numbers (versos) to and including 144, the recto in each case being blank; index, pp. i-iii. Royal 8³. Plates 1-32, each composed of a number of figures. 100 copies. The number "5478" appearing at the end of the title is doubtless the requisition number.

FOURTH ANNUAL REPORT, 1882-1883.

48th congress, | 1st session. | House of representatives. | Ex. doc. 1, | part 5. | Report | of the | secretary of the interior; | being part of | the message and documents | communicated to the | two houses of congress | at the | beginning of the first session of the forty-eighth congress. | In four volumes. | Volume 111. |

Washington: | government printing office. | 1883.

Paper cover with title as above; inner title same, verso blank; half-title, "Report of the director of the United States geological survey," p. iii, verso blank; letter of transmittal, p. v, verso blank; table of contents. pp. vii-ix, verso blank; list of illustrations, pp. xi-xii; text (including half-titles, contents, etc., of individual papers, and plate explanations), pp. xiii-xxxii, 1-464; index, pp. 465-473. Royal 8°. Plates I-LXXXV; figs. 1-15.

CONTENTS.

	Page,	
Powell (J. W.), Report of the director	XIII-XXXII	
Chiefs of divisions, Administrative reports of	1-72	
Dutton (C. E.), Bawaiian volcanoea	75-219	
Curtis (J. S.), Abstract of a report on the mining geology of the Eureka district, Nevada.	221-251	

This edition consisted of 1,900 copies, the "usual number," about 800 of which were delivered unbound, as described above; the remainder were printed later and bound in sheep, in which form they constitute vol. 12 of the "Executive documents of the house of representatives for the first session of the forty-eighth congress."

Another edition as follows:

Report | of the | secretary of the interior; | being part of | the message and documents | communicated to the | two houses of congress | at the | beginning of the first session of the forty-eighth congress. | In four volumes. | Volume III. |

Washington: | government printing office. | 1883.

Title as above, verso blank; half title and remainder of collation and the contents as in the preceding edition.

This edition consisted of 3,000 copies; bound in black cloth. Another edition as follows:

Annual report | of the | secretary of the interior | on the | operations of the department | for | the year ended June 30, 1883. | In four volumes. | Volume III. |

Washington: | government printing office. | 1883.

Title as above, verso blank; half-title and remainder of collation and the contents as in the proceeding editions.

This edition consisted of 750 copies; bound in dark red cloth. Another edition as follows:

Fourth annual report | of the | United States geological survey | to the | secretary of the interior | 1882-'83 | by | J. W. Powell | director | [Survey design] |

Washington | government printing office | 1884

Title as above, verso blank; half-title and remainder of collation and the contents as in the preceding editions.

This edition, ordered by joint resolution approved June 27, 1884, consisted of 15,500 copies; bound, as usual, in dark red cloth.

The fourth annual is sold by the secretary of the interior, under authority of a joint resolution approved March 3, 1887, at the price of \$1.32.

One hundred and ten copies of this volume were divided into the separate papers composing it and the separates issued with the following titles:

SEPARATES FROM THE FOURTH ANNUAL.

Fourth annual report | of the | United States geological survey | to the | secretary of the interior | 1882-'83 | by | J. W. Powell | director | [Survey design] |

Washington | government printing office | 1884

Paper cover with title as above; inner title same, verso blank; half-title, "Report of the director of the United States geological survey," p. iii, verso blank; letter of transmittal to the secretary, p. v, verso blank; contents (of the whole volume), pp. vii-ix; illustrations (of the whole volume), pp. xi-xii; text, being the director's own report and the administrative reports of the heads of divisions, pp. xiii-xxxii, 1-72; half-title for accompanying papers, which page (recto) is numbered "73-74." Royal 8°. Map (plate 1) and figs. 1 and 2. 110 copies.

4

30

٩

PUBLICATIONS OF THE U. S. GEOLOGICAL SUBVEY. (BULL 100.

CONTENTS.

REPORT OF THE DIRECTOR.

ABFORT OF THE DIRECTOR.	m
Introduction	Page.
Topographic work:	XIII
South Atlantic district	
South Mississippi district	XXI
Rocky mountain district	XXII
Great basin district	XXII
	XXII
District of the Pacific.	XXIII
Special mining districts	XXIII
Geologic work:	
Study of the Eureka district by Mr. Arnold Hague	XXIV
Study of glacial phenomena by Prof. T. C. Chamberlin	XXV
Study of metamorphic rocks by Prof. Roland D. Irving	XXV
Study of Quaternary lakes of the Great basin by Mr. G. K. Gilbert	XXVI
Survey of the Cascade range by Capt. C. E. Dutton.	XXVI
Survey of the mining districts of Colorado by Mr. S. F. Emmons.	XXVII
Survey of the quicksilver districts by Mr. G. F. Becker	XXVIII
Paleontologic work:	
	XXVIII
Work of Dr. C. A. White	XXIX
Work of Mr. C. D. Walcott	XXIX
Work of Mr. Lester F. Ward	XXX
Work of Mr. Lawrence C. Johnson	XXX
Chemio work :	
Physical researches of Dr. Carl Barus and Mr. William Hallock	XXX
Statistica :	
Mineral production of the United States, by Mr. Albert Williams, jr	XXXI
ADMINISTRATIVE REPORTS.	
Report of Mr. Henry Gannett	3
Mr. Arnold Hagne	
Mr. G. K. Gilbert	
Capt. C. E. Dutton	
Prof. T. C. Chamberlin	
Prof. R. D. Irving	
Mr. S. F. Emmons	
Mr. G. F. Becker	
Prof. O. C. Marsh Dr. C. A. White	
Mr. C. D. Walcott	
Mr. L. C. Johnson	
Mr. L. F. Ward	
Dr. Carl Barus.	53

Department of the interior—U. S. geological survey | J. W. Powell director | Hawaiian volcanoes | by | capt. Clarence Edward Dutton | ordnance corps U. S. a. | Extract from the fourth annual report of the director—1882–83 | [Survey design] |

Mr. Albert Williams, jr....

59

Washington | government printing office | 1884

Paper cover with title as above; half-title, "Hawaiian volcanoes, by capt. Clarence Edward Dutton, ordnance corps, U. S. a.," p. "75-76," verso blank; contents, p. "77-78," verso blank; illustrations, p. "79-80," verso blank; text, pp. 81-219. Royal 8°. Plates II-XXX; figs. 3-5. 210 copies—110 regular separates and 100 extras ordered by the author.

CONTENTS.

	age.
Geography of the Hawaiian islands	81
A journey to Kilanea	92
Kilauea	104
Purlieus of Kilauca	
	- 4474

SEPARATES FROM FOURTH ANNUAL.

	Page.
Mauna Loa	
Through Puna to Hilo	
From Hilo to Mauna Kea	
Mauna Kea	
Hamakus-Kohala-Hualalai	
Kona-Eruption of 1868	
The volcanic problem	
Mani	
Oahu	
	· · · · · · · · · · · · · · · · · · ·

Department of the interior—U. S. geological survey | J. W. Powell director | Abstract of a report | on the | mining geology | of the | Eureka district Nevada | by | Joseph Story Curtis | Extract from the fourth annual report of the director—1882–83 | [Survey design] |

Washington | government printing office | 1884

Paper cover with title as above; half-title, "Abstract of a report on the mining geology of the Eureka district, Nevada, by Joseph Story Curtis," p. 221, verso blank; contents and illustrations, p. 223, verso blank; letter of transmittal to the director by G. F. Becker, geologist in charge (dated San Francisco, June 1, 1883), pp. 225-226; text, pp. 227-251. Royal 8°. Plates XXXI-XXXII. 110 copies.

CONTENTS.

	Page.
Letter of transmittal	225
General ontline of Eureka district	227
The structure of Prospect mountain	233
The structure of Ruhy hill	236
Occurrence of the ore:	244
The source of the ore	247
The ore	250
Future of Ruby hill	251

Department of the interior—U. S. geological survey | J. W. Powell director | Popular fallacies | regarding | precious-metal ore deposits | by | Albert Williams jr. | Extract from the fourth annual report of the director—1882–83 | [Survey design] |

Washington | government printing office | 1884

Paper cover with title as above; half-title, "Popular fallacies regarding preciousmetal ore deposits, by Albert Williams, jr.," p. 253, verso blank; contents, p. 255, verso blank; text, pp. 257-271. Royal 8^o. 110 copies.

CONTENTS.

Introduction	257
Local prejudices against formations and in favor of others	257
The supposition that the richness of mineral veins usually increases with depth	259
The prejudice against "specimen " mines	262
The prejudice in favor of certain strikes and against others	263
The predilection for "true fissures"	264
The block system of underground prospecting	264
The prejudice against bedded deposits and veins of small dip	266
That the appearance of ores is a trustworthy index of their value	267

Department of the interior—U. S. geological survey | J. W. Powell director | A review of the | fossil Ostreidæ | of North America | and | a comparison of the fossil with the living forms | by | Charles A. White, m. d. | with appendices by prof. Angelo Heilprin and mr. John

Page

32 PUBLICATIONS OF THE U. S. GEOLOGICAL SURVEY. (BUIL 100.

A. Ryder | Extract from the fourth annual report of the director— 1882–83 | [Survey design] |

Washington | government printing office | 1884

Paper cover with title as above; half-title, "A review of the fossil Ostreidæ," etc., p. 273, verso blauk; contents, p. 275, verso blank; illustrations, p. 277, verso blank; letter of transmittal to the director, pp. 279–280; text by White, pp. 281–308; appendix I, by Heilprin, pp. 309–316; appendix II, by Ryder, pp. 317–333; explanation of plates, pp. 334, 336, 338, and consecutive even pages to and including 430, the recto in each case being blank. Royal 8³. Plates XXIV-LXXXII, most of them composed of several figures each. 160 copies—110 regular separates and 50 extras ordered by the author.

CONTENTS.

	rage
Letter of transmittal	271
Introduction	281
Carboniferous	283
Jurassic	2/4
Cretaceons	290
Laramie group	307
Appendix 1North American Tertiary Ostreidæ, by Prof. Angelo Heilprin	306
Eocene	30
Oligocene	31
Miocene	31
Plicoene	31
Post-Pliocene	31
Appendix IIA sketch of the life-history of the oyster, by Jol n A. Ryder	
Explanation of plates	

Department of the interior—U. S. geological survey | J. W. Powell director | A | geological reconnaissance | in | southern Oregon | by | Israel C. Russell | Extract from the fourth annual report of the director—1882–83 | [Survey design] |

Washington | government printing office | 1884

Paper cover with title as above; half-title, "A geological reconnaissance in southorn Oregon, by Israel C. Russell," p. 431, verso blank; contents and illustrations, p. 433, verso blank; text, pp. 435-464. Royal 8². Plates LXXXIII-LXX? v; figs. 6-15. 110 copies.

CONTENTS.

Introduction	
Route of travel	
Displacements	
Stein mountain fault	
Warner valley fault	
Abert lake fault	
Summer lake fault	
Surprise valley fault	
Summary of observations relating to displacement	
Existing lakes	
Recent changes in existing lakes	
Qnaternary lakes	
Tufa deposits	
Réaumé	••••

FIFTH ANNUAL REPORT, 1883-1884.

48th congress, | 2d session. | House of representatives. | Ex. doc. 1, | part 5. | Report | of the | secretary of the interior; | being part of | the message and documents | communicated to the | two houses of con•

gress | at the | beginning of the second session of the forty-eighth congress. | In four volumes. | Volume III. |

Washington: | government printing office. | 1884.

Paper cover with title as above; inner title same, verso blank; half-title, "Report of the director of the United States geological survey," p. iii, verso blank; letter of transmittal, p. v, verso blank; contents, pp. vii-x; illustrations, pp. xi-xv; text, with half-titles, contents, etc., of individual papers, pp. xvii-xxxvi, 1-452; index, pp. 453-469. Royal 8°. Plates 1-LVIII (I and II being maps in pocket); figures 1-143.

CONTENTS.

	Page.
Powell (J. W.), Report of the director	XVII-XXXVI
Chiefs of divisions, Administrative reports of	1-66
Gilbert (G. K.), The topographic features of lake shores	69-123
Chamberlin (T. C.), The requisite and qualifying conditions of artesian wells	125-173
Irving (R. D.), Preliminary paper on an investigation of the Archean formations of	
the northwestern states	175-242
Marsh (O. C.), The gigantic mammals of the order Dinocerata	243-302
Russell (I. C.), Existing glaciers of the United States	303-355
Ward (L. F.), Sketch of paleobotany	357-452

This edition consisted of 1,900 copies, the "usual number," about 800 of which were delivered unbound, as described above; the remainder were printed later and bound in sheep, in which form they constitute vol. 13 of the "Executive documents of the house of representatives for the second session of the forty-eighth congress,"

Another edition as follows:

Report | of the | secretary of the interior; | being part of | the message and documents | communicated to the | two houses of congress | at the | beginning of the second session of the forty-eighth congress. | In four volumes. | Volume III. |

Washington: | government printing office. | 1884.

Title as above, verso blank; half-title and remainder of collation, and the contents, same as in the edition previously described.

This edition consisted of 3,000 copies; bound in black. Another edition as follows: Report | of the | secretary of the interior | for the | fiscal year ending June 30, 1884. | In four volumes. | Volume III. |

Washington: | government printing office. | 1884.

Title as above, verso blank; half-title and remainder of collation, and the contents, same as in the editions previously described.

This edition consisted of 750 copies; bound in dark red cloth. Another edition as follows:

Fifth annual report | of the | United States geological survey | to the | secretary of the interior | 1883-'84 | by | J. W. Powell | director | [Survey design] |

Washington | government printing office | 1885

Title as above, verso blank; half-title and remainder of collation, and the contents, as in the other editions.

This edition, ordered by joint resolution approved June 27, 1884, consisted of 15,500 copies; bound in dark red cloth.

The fifth annual is sold by the secretary of the interior, under authority of a joint resolution approved March 3, 1887, at the price of \$1.95.

One hundred and ten copies of this edition were divided into the separate papers composing the volume, and the separates issued with the following titles:

Bull. 100-----3

.

SEPARATES FROM THE FIFTH ANNUAL.

Fifth annual report | of the | United States geological survey | to the | secretary of the interior | 1883-'84 | by | J. W. Powell | director | [Survey design] |

Washington | government printing office | 1885

Paper cover with title as above; inner title same, verso blank; half-title. "Report of the director of the United States geological survey," p. iii, verso blank; letter of transmittal to the secretary, p. v, verso blank; contents, pp. vii-x; illustrations, pp. xi-xv, verso blank; report of the director, pp. xvii-xxvi; administrative reports of chiefs, pp. 1-66. Royal 8°. Plates I and II (being maps in pocket). 110 copies.

CONTENTS.

REPORT OF THE DIRECTOR.

Раде

Topographic work	XVII
North Atlantic district	XVIII
South Atlantic district	XVIII
Rocky mountain division	xvm
District of the Great basin	XIX
District of the Pacific	XIX
Geologic work	XX
Survey of the Yellowstone national park, by Mr. Arnold Hague	XX
Studies in Dakotá and Montana, by Dr. F. V. Hayden	XXI
Study of glacier phenomena, by Prof. T. C. Chamberlin	172
Study of the Archean rocks, by Prof. Roland D. Irving	XXII
Study of the Quaternary lakes of the Great basin, by Mr. G. K. Gilbert	xxu
Survey of the Cascade range, by Capt. C. E. Dutton	XXIII
Survey of the District of Columbia and adjacent territory, by Mr.W J McGee	XXIII
Economic studies in Colorado, by Mr. S. F. Emmons	XXIV
Survey of mining districts, by Mr. G. F. Becker	XXIV
Paleontologic work	XXV
Work of Prof. O. C. Marsh	XXV
Work of Dr. C. A. White	XXVI
Work of Mr. Charles D. Walcott	XXVI
Work of Mr. Lester F. Ward	XXVI
Work of Prof. William M. Fontaine	XXVII
Chemic work	XXVII
Work of Prof. F. W. Clarke	XXVII
Statistics	XXVIII
Mineral production of the United States, by Mr. Albert Williams, jr	XXVIII
Preliminary geologic map of the United States and thesaurus of American formations	XXVIII
Bibliography of North American geology	XXX
The publications of the survey	XXXI
Sale of publications.	
Exchange of publications	
Library	
Photographic work	
Financial statement	

ADMINISTRATIVE REPORTS.

Report of Mr. Henry Gannett	3
Mr. Arnold Hague	15
Mr. T. C. Chamberlin	20
Prof. Roland D. Irving	24
Dr. F. V. Havden	28
Mr. G. K. Gilbert	30
Mr. W J McGee	34
Capt. C. E. Dutton	42
Mr. S. F. Emmons.	43
Mr. G. F. Becker	47
Prof. O. C. Marsh	49

	rage.
Report of Dr. C. A. White	50
Mr. Charles D. Walcott	52
Mr. Lester F. Ward	55
Mr. F. W. Clarke	59
Mr. Albert Williams, jr	63
Mr. George W. Shutt.	64

Map of the United States | exhibiting | the present status of knowledge | relating to the | areal distribution of geologic groups | (preliminary compilation) | compiled by W J McGee | 1884 | Extract from the fifth annual report of the director of the U.S. geological survey

[Washington: government printing office. 1885.]

Half-title as above, verso beginning of text; text (headed "The general map"), pp. 36-38. 8° . Accompanied by a geologic map of the United States about $17\frac{1}{2}$ by 28 $\frac{1}{2}$ inches in size within the borders.

200 copies of both text and map, published by the department of the interior for gratuitous distribution.

These three pages of text (36-38) are extracted from the fifth annual, and the geologic map is the same as plate 11 of that annual. The color scheme on p. 36 of this separate, however, differs from that on p. 36 of the volume, and does not conform to the colors actually used on these 200 maps, which are identical in coloring with the volume map; and the map is printed on heavier paper than the folding map for the pocket of the volume. Moreover, 100 of the maps have wide margins. But there were published, in addition, 25 copies of the map (heavier paper, narrow margins) with colors conforming to those named in this separate. And further, there was issued one copy of the map (now in Mr. McGee's possession) in eleven sheets, one for each color.

Department of the interior—U. S. geological survey | J. W. Powell, director | The topographic features | of | lake shores | by | Grove K. Gilbert | (Extract from the fifth annual report of the director, 1883-'84.) | [Survey design] |

Washington | government printing office | 1885

Paper cover with title as above; general half-title for papers accompanying, p. 67, verso blank; half-title, "The topographic features of lake shores, by G. K. Gilbert," p. 69, verso blank; contents, p. 71, verso blank; illustrations, p. 73, verso blank; text, pp. 75–123. Royal 8°. Plates III-XX; figs. 1–6. 310 copies—110 regular separates and 200 extras ordered by the author.

CONTENTS.

	I age.
Introduction	75
Earth shaping	· 78
Wave work	80
Littoral crosion	80
Littoral transportation	85
Littoral deposition	90
The distribution of wave-wrought shore features	101
Stream work; the delta	104
Ice work; the shore wall	109
Submergence and emergence	110
The discrimination of shore features	112
Cliffs	112
Теггасов	115
Ridges	120
The recognition of ancient shores	122

D

Department of the interior—U. S. geological survey | J. W. Powell, director | The requisite and qualifying conditions | of | artesian wells | by | Thomas C. Chamberlin | (Extract from the fifth annual report of the director, 1883-'84.) | [Survey desigu] |

Washington | government printing office | 1885

Paper cover with title as above; half-title, "The requisite and qualifying conditions of artesian wells, by Thomas C. Chamberlin," p. 125, verso blank; contents, pp. 127-128; illustrations, p. 129, verso blank; text, pp. 131-173. Royal 8°. Plate xx1; figs. 7-31. 610 copies—110 regular separates and 500 extras ordered by the author.

CONTENTS.

	Page
Introduction	. 131
Essential features of artesian wells	134
The water-bearing beds	. 135
The confining beds	138
The inclination of the beds	141
The reservoir or fountain head	. 144
The collecting area	. 145
Advantages of low inclination of the strata	. 146
Surface condition of the porous bed	. 147
Rainfall	147
Irrigation by artesian wells	148
Adequacy of rainfall measured by capacity of strata	
Escape of water at lower levels than the well	153
Conditions relating to the well itself	. 154
Loss of flow in the well	157
Height of flow	159
Detection of flow	160
Effect of time on flow	163
Character of the water	166
Limits in depth	167
The art of sinking wells	169
Record of drillings	170
Areas of favorable, doubtful, and adverse probabilities	172

Department of the interior—U. S. geological survey | J. W. Powell, director | Preliminary paper | on an | investigation of the Archæan formations | of the | northwestern states | by | Roland D. Irving | (Extract from the fifth annual report of the director, 1883–'84.) | [Survey design] |

Washington | government printing office | 1885

Paper cover with title as above; half-title, "Preliminary paper on an investigation of the Archæan formations of the northwestern states, by R. D. Irving," p. 175, verso blank; contents, p. 177, verso blank; illustrations, pp. 179-180; text, pp. 181-242. Royal 8°. Plates XXII-XXXI (the last two composed of several figures each); figs. 32-35. 210 copies—110 regular separates and 100 extras ordered by the author.

CONTENTS.

	Page.
Scope of the investigation	181
Preliminary geological map of the region	181
Problems to be attacked	183
General plan of operation	186
Field investigations	187
Investigations in Huronian areas	187
Granitic and gneissic areas	208
Petrographical studies	209
Systematic microscopic studies	209
Enlargements of mineral fragments in certain detrital rocks	218
Metamorphism in the Huronian	241

36

Department of the interior—U. S. geological survey | J. W. Powell, director | The gigantic mammals | of the | order Dinocerata | by | Othniel C. Marsh | (Extract from the fifth annual report of the director, 1883-'84.) | [Survey design] |

Washington | government printing office | 1885

Paper cover with title as above; half-title, "The gigantic mammals of the order Dinocerata, by professor O. C. Marsh," p. 243, verso blank; contents, p. 245, verso blank; illustrations, pp. 247-248; text, pp. 249-302. Royal 8°. Figures 36-137. 360 copies—110 regular separates and 250 extras ordered by the author.

CONTENTS.

Introduction240The skull.256The nasal bones258The pre-nasal bones259The frontal bones260The parietal bones262The occiput.203The sqamosal bones205The malar bones205The malar bones205The malar bones206The parietal bones205The malar bones205The malar bones206The premaxillaries266The palate266The palate266The palate266The palate267The palate270The torners272The lower jaw273The teeth277The incisors279The upper molars282The lower molars282The vortes279The vortes279The vortes279The vortes282The over molars282The vortes283The vortebre284The cranial norves285Brain growth288The vortebre294The fore limbs208The polvis300The bind limbs300The bind limbs300The bind limbs300		Page.
The nasal bones258The pre-nasal bones259The frontal bones260The parietal bones262The occiput203The sqamosal bones205The malar bones205The malar bones206The maillaries206The premaxillaries206The premaxillaries207The twomers207The twomers207The tower jaw273The teeth277The canines277The canines279The upper molars282The lower molars283The vertebre284The oranial nerves285Brain growth288The orbits298The fore limbs298The fore limbs298The plays300The bind limbs300	Introduction	249
The pre-nasal bones259The frontal bones260The parietal bones262The occiput203The sqanosal bones205The malar bones205The mailar bones206The mailar bones206The maxillaries206The premaxillaries206The palate207The palate207The polate270The vomers272The lower jaw273The teeth277The incisors279The upper molars279The owner molars283The owner molars283The owner283The owner283The owner283The oranial nerves284The ribs and sternum298The fore limbs298The fore limbs298The fore limbs298The polysion300The bind limbs300	The skull	256
The frontal bones260The parietal bones262The occiput203The sqamosal bones205The malar bones205The lachrymal bones206The maxillaries266The premaxillaries266The palate.267The palate bones269The platine bones269The palate.260The palate.260The palate.260The palate.260The palate.260The poles260The pole bones260The pole bones260The pole bones260The pole bones260The pole bones260The pole bones260The pole bones270The teeth272The lower jaw273The teeth277The canines279The upper molars282The brain283The brain284The cranial nerves285Brain growth288The ore limbs298The fore limbs298The fore limbs298The bind limbs300	The nasal bones	258
The parietal bones262The occiput.203The sqamesal bones205The malar bones265The lachrymal bones266The maxillaries266The premaxillaries266The palatie267The palatine bones269The palatine bones269The palatine bones269The palatine bones269The palatine bones269The palatine bones269The pole of the premaxillaries260The pole of the premaxillaries260The pole of the pole of the premaxillaries260The pole of the pole of the premaxillaries266The pole of the pole	The pre-nasal bones	259
The occiput.203The sqanosal bones205The malar bones205The malar bones206The maxillaries266The maxillaries266The premaxillaries266The palatine bones266The palatine bones266The palatine bones269The powers270The vomers272The lower jaw273The teeth277The incisors277The outper molars270The bower molars282The brain283The vertebre284The vertebre285The ins and sternum298The fore limbs298The power298The bolower298The bolower300The bind limbs300	The frontal bones	260
The sqamosal bones205The malar bones205The malar bones206The lachrymal bones206The maxillaries206The premaxillaries206The palate206The palate207The palate209The pterygoid bonos270The vomers272The lower jaw273The teeth277The incisors277The incisors277The owner molars282The bower molars283The brain283The verable235Brain growth288The vertebre294The fibs and sternum298The fore limbs298The fore limbs298The joins298The fore limbs298The fore limbs298The fore limbs298The fore limbs298The fore limbs298	The parietal bones	262
The malar bones205The matiliaries266The matiliaries266The premaxillaries266The palate267The palate269The palate269The pitrygold bones270The vomers272The lower jaw273The teeth277The incisors277The incisors277The outer s279The outer molars282The lower molars283The other molars284The cranial nerves235Brain growth288The vortebre294The instant288The outer s298The outer s298The outer s298The fore limbs298The fore limbs298The fore limbs298The bind limbs300	The occiput	263
The lachrymal bones266The maxillaries266The premaxillaries266The palate.267The palatine bones269The platine bones269The platine bones269The platine bones270The vomers.272The lower jaw273The teeth277The incisors.277The canines279The upper molars.279The brain.283The brain.284The cranial nerves.275Brain growth288The vertebre284The ribs and sternum298The fore limbs.298The platine298The fore limbs.298The bind limbs300	The sqamosal bones	205
The maxillaries266The premaxillaries266The palate.267The palatine bones269The pterygoid bonos270The vomers272The lower jaw.273The teeth277The incisors277The canines279The upper molars282The brain283The brain284The vertebre285Brain growth288The vertebre284The ribs and sternum298The joins281The joins283The brain284The vertebre295The inbs298The joins298The joins298The joins298The joins298The joins298The joins298The joins298The joins300The bind limbs300	The malar bones.	265
The premaxiliaries266The palate.267The palatine bones269The pterygoid bonos270The vomers272The lower jaw.273The teeth277The incisors277The canines279The upper molars.282The lower molars.283The bower molars.283The vertebre284The vertebre285Brain growth288The vertebre294The fore limbs.298The jore and sternum298The jore limbs.298The jore limbs.300The bind limbs.300	The lachrymal bones	266
The palate. 267 The palate. 269 The perpresentation of the provided bonds. 270 The vomers. 272 The lower jaw. 273 The teeth 277 The incisors. 277 The canines . 279 The upper molars. 282 The lower molars. 283 The tranial nerves. 235 Brain growth. 288 The vertebre. 294 The fore limbs. 298 The fore limbs. 298 The fore limbs. 298 The fore limbs. 298 The fore limbs. 300 The bind limbs. 300	The maxillaries	266
The palatine bones 269 The pterygold bonos 270 The vomera 272 The lower jaw 273 The teeth 277 The incisors 277 The canines 277 The owner molars 279 The owner molars 282 The owner 283 The oranial nerves 283 The vertebre 284 The vertebre 284 The overtebre 298 The fore limbs 298 The fore limbs 298 The fore limbs 298 The provis 300 The bind limbs 300	The premaxillaries	
The pterygoid bonds.270The vomers.272The lower jaw.273The teeth273The incisors.277The incisors.277The canines279The upper molars.279The brain.283The brain.284The cranial nerves.285Brain growth.286The vertebre.286The vertebre.286The brain.288The vertebre.286The brain.288The vertebre.298The fore limbs.298The fore limbs.298The pelvis.300The hind limbs.300	The palate	267
The vomers 272 The lower jaw 273 The teeth 273 The teeth 277 The incisors 277 The canines 279 The upper molars 279 The bower molars 282 The brain 283 The brain 284 The cranial nerves 285 Brain growth 288 The vertebre 294 The fore limbs 298 The fore limbs 298 The pelvis 300 The bind limbs 300	The pelatine bones	
The lower jaw 273 The teeth 277 The incisors 277 The canines 279 The upper molars 282 The lower molars 283 The bower molars 283 The cranial nerves 285 Brain growth 288 The vertebre 294 The ribs and sternum 298 The jows 298 The problematic sternum 300 The bind limbs 300	The pterygoid boncs	270
The teeth 277 The incisors 277 The canines 279 The upper molars 282 The lower molars 283 The bower molars 284 The cranial nerves 285 Brain growth 288 The vertebre 294 The ribs and sternum 298 The fore limbs 298 The previse 298 The previse 298 The polvis 300 The bind limbs 300	The vomers	272
The incisors 277 The canines 279 The upper molars 282 The lower molars 283 The brain 284 The cranial nerves 285 Brain growth 288 The vertebre 294 The ribs and sternum 298 The fore limbs 298 The prevision 300 The hind limbs 300	The lower jaw	273
The canines 279 The upper molars 282 The lower molars 283 The brain 283 The brain 283 The cranial nerves 283 Brain growth 285 The vertebre 284 The vertebre 285 The vertebre 298 The fore limbs 298 The fore limbs 298 The pelvis 300 The bind limbs 300	The teeth	277
The upper molars 282 The lower molars 283 The brain 283 The transal nerves 284 The cranial nerves 285 Brain growth 288 The vertebre 294 The ribs and sternum 298 The fore limbs 298 The pelvis 300 The hind limbs 300	The incisors	277
The lower molars. 283 The brain. 284 The cranial nerves. 284 The cranial nerves. 285 Brain growth. 288 The vertebre. 294 The ribs and sternum. 298 The fore limbs. 298 The pelvis. 300 The hind limbs. 300	The canines	279
The brain 284 The cranial nerves 285 Brain growth 288 The vertebre 294 The ribs and sternum 298 The fore limbs 298 The pelvis 300 The hind limbs 300	The upper molars	282
The cranial nerves. 235 Brain growth. 288 The vertebre. 294 The ribs and sternum. 298 The fore limbs. 298 The pelvis. 300 The hind limbs. 300	The lower molars	283
Brain growth. 288 The vertebre. 294 The ribs and sternum. 208 The fore limbs. 298 The pelvis. 300 The hind limbs. 300	The brain	284
The vertebre 294 The ribs and sternum 298 The fore limbs 298 The pelvis 300 The hind limbs 300	The cranial nerves	285
The ribs and sternum 298 The fore limbs 298 The pelvis 300 The hind limbs 300	Brain growth	288
The fore limbs	The vertebre	294
The pelvis. 300 The bind limbs 300	The ribs and sternum	298
The hind limbs 300	The fore limbs	298
The hind limbs 300	The pelvis	300
Restoration		
	Restoration	302

Department of the interior—U. S. geological survey | J. W. Powell, director | Existing glaciers | of the | United States | by | Israel C. Russell | (Extract from the fifth annual report of the director, 1883–'84.) | [Survey design] |

Washington | government printing office | 1885

Paper cover with title as above; half-title, "Existing glaciers of the United States, by Israel C. Russell," p. 303, verso blank; contents, p. 305, verso blank; illustrations, p. 307, verso blank; text, pp. 309-355. Royal 8°. Plates XXII-LV; figs. 138-143. 110 copies.

CONTENTS.

-	Page.
What is a glacier f	309
Existing glaciers of the Sierra nevada	314
Personal observations	. 315
Previous explorations	. 324

-

PUBLICATIONS OF THE U. S. GEOLOGICAL SURVEY. (BULL 100

	Page.
Ancient glaciers of the Sierra nevada	. 327
Glaciers of northern California and the Cascade mountains	. 329
Permanent ice on the mountains of the Great basin	. 342
Existing glaciers in the Rocky mountains	. 344
Glaciers of Alaska	. 348

38

Department of the interior—U. S. geological survey | J. W. Powell, director | Sketch of paleobotany | by | Lester F. Ward | (Extract from the fifth annual report of the director, 1883-'84.) | [Survey design] | Washington | government printing office | 1885

Paper cover with title as above; half-title, "Sketch of paleobotany, by Lester F. Ward," p. 357, verso blank; contents, p. 359, verso blank; illustrations, p. 361, verso blank; text, pp. 363-452; index (to the whole volume), pp. 453-469. Royal 8°. 160 copies—110 regular separates and 50 extras ordered by the author.

CONTENTS.

Pag	ю.
On the term "Paleobotany"	363
Interrelations of geology and biology	363
Scope of the present paper	364
Need of a condensed exhibit	364
Future prospects of paleobotany	365
Interdependence of botany and paleobotany	366
Historical view of paleobotanical discovery	368
A.—Biographical sketches	368
BSketch of the early history and subsequent progress of palcobotany	385
Nomenclature and classification of fossil plants	125
The natural method as indicated by paleobotany	131
1. Types of vegetation	132
2. The Linnæan system	133
3. Systems of the Jussieus	134
4. Systems of modern botanists	135
5. Modified system proposed4	136
6. Classification of the cryptogams	137
7. Geognostico botanical view of the plant life of the globe	139

SIXTH ANNUAL REPORT, 1884-1885.

49th congress, | 1st session. | House of representatives. | Ex. doc. 1, | part 5. | Report | of the | secretary of the interior; | being part of | the message and documents | communicated to the | two houses of congress | at the | beginning of the first session of the forty-ninth congress. | In five volumes. | Volume III. |

Washington: | government printing office. | 1886.

Paper cover bearing title as above; inner title same, verso blank; half-title, "Report of the director of the United States geological survey," p. iii, verso blank; contents, pp. v-viii; illustrations, pp. ix-xi; letter of transmittal, p. xiii, verso blank; text, including half-titles, contents, etc., to individual papers, pp. xv-xxix, 1-557; index, pp. 559-570. Royal 8°. Plates 1-LXV (I being a map in pocket); figs. 1-57.

CONTENTS.

	Page.
Powell (J. W.), Report of the director	XV-XXIX
Chiefs of divisions, Administrative reports of	1-101
Dutton (C. E.), Mount Taylor and the Zuñi plateau	105198
Chamberlin (T. C.) and Salisbury (R. D.). Preliminary paper on the driftless area of the	
upper Mississippi valley	199-322
Curtis (J. S.), The quantitative determination of silver by means of the microscope	323- 352
Shaler (N. S.), Preliminary report on sea-coast swamps of the eastern United States	353398
Ward (L. F.), Synopsis of the flors of the Laramie group	399557

WARMAN.]

This edition consisted of 1,900 copies, the "usual number," about 800 of which. were delivered unbound, as described above; the remainder were printed later and bound in sheep as vol. 13 of the "Executive documents of the house of representatives for the first session of the forty-ninth congress."

Another edition as follows:

Report | of the | secretary of the interior; | being part of | the message and documents | communicated to the | two houses of congress | at the | beginning of the first session of the forty-ninth congress. | In five volumes. | Volume III. |

Washington: | government printing office. | 1886.

Title as above, verso blank; half-title and remainder of collation and the contents as in the preceding edition.

This edition consisted of 3,000 copies; bound in black cloth. Another edition as follows:

Report | of the | secretary of the interior | for the | fiscal year ending June 30, 1885. | In five volumes. | Volume III. |

Washington: | government printing office. | 1886.

Title as above, verso blank; half-title and remainder of collation and the contents as in the preceding editions.

This edition consisted of 750 copies; bound in dark red cloth. Another edition as follows:

Sixth annual report | of the | United States geological survey | to the | secretary of the interior | 1884-'85 | by | J. W. Powell | director | [Survey design] |

Washington | government printing office | 1885

Title as above, verso blank; half-title and remainder of collation and the contents as in the other editions.

This edition, ordered by joint resolution approved March 2, 1885, consisted of 15,500 copies; bound, as usual, in dark red cloth.

The sixth annual is sold by the secretary of the interior, under authority of a joint resolution approved March 3, 1887, at the price of \$1.67.

One hundred copies of this report were divided into the papers composing the volnme and the separates issued with the following titles:

SEPARATES FROM THE SIXTH ANNUAL.

Sixth annual report | of the | United States geological survey | to the | secretary of the interior | 1884–'85 | by | J. W. Powell | director | [Survey design] |

Washington | government printing office | 1885

Paper cover with title as above; inner title same, verso blank; half-title, "Report of the director of the United States geological survey," p. iii, verso blank; contents (of the whole volume), pp. v-viii; illustrations (of the whole volume), pp. ix-xi, verso blank; letter of transmittal, p. xiii, verso blank; report of the director, pp. xv-xxix; administrative reports of chiefs, pp. 1-101. Royal 8°. Plates II-X. (Plate I is a map in pocket, and though pertaining to this portion of the volume, it does not accompany these separates.) 100 copies.

CONTENTS.

BEPORT OF THE DIRECTOR.

REPORT OF THE DIRECTOR.	Page.
Letter of transmittal.	XIII
Topography	XN
Paleontology	XXI

	Page.
Chemistry	XX
Physical researches	XX
Lithology	XX
Statistics	XX
Illustrations	XXI
Library	XXI
Publications	XXII
General geology	xxm
Economic geology	xxv
Appointments	XXV
Government and state surveys	XXVI
Office of the survey	XXVII
Financial statement	XXVIII
Reports of operations	XXVIII

ADMINISTRATIVE REPORTS.

Prof. Raphael Pumpelly 18 Prof. N. S. Shaler 18 Mr. G. K. Gilbert 22 Mr. W J McGee 25 Mr. T. C. Chamberlin 33 Prof. R. D. Irving 40 Dr. F. V. Hayden 48 Mr. Arnold Hague 54 Capt. C. E. Dutton 56 Mr. J. S. Curtis 62 Mr. J. S. Curtis 71 Prof. O. C. Marsh 71 Dr. C. A. White 72 Mr. I. F. Ward 74 Prof. William M. Fontaine 81 Prof. F. W. Clarke 86 Mr. Albert Williams, jr 88 Mr. George W. Shutt 93 Mr. W. H. Jaln 93 Mr. George W. Shutt 93 Mr. W. H. Holmes 94 Mr. Charles C. Darwin 97	Report of Mr. Henry Gannett	3
Mr. G. K. Gilbert 22 Mr. W J McGee 25 Mr. T. C. Chamberlin 33 Prof. R. D. Irving 40 Dr. F. V. Hayden 48 Mr. Arnold Hague 54 Capt. C. E. Dutton 59 Mr. George F. Becker 67 Mr. J. S. Curtis. 71 Prof. O. C. Marsh 71 Dr. C. A. White 72 Mr. L. F. Ward 85 Prof. F. W. Charke 86 Mr. A. Boert Williams, jr 88 Mr. Albert Williams, jr 88 Mr. George W. Shnutt 93 Mr. W. H. Holmes 93	Prof. Raphael Pumpelly	18
Mr. W J McGee 25 Mr. T. C. Chamberlin 33 Prof. R. D. Irving 40 Dr. F. V. Hayden 48 Mr. Arnold Hague 54 Capt. C. E. Dutton 56 Mr. S. F. Emmons 62 Mr. George F. Becker 67 Mr. J. S. Curtis. 71 Prof. O. C. Marsh 71 Dr. C. A. White 72 Mr. L. F. Ward 81 Prof. William M. Fontaine. 85 Prof. F. W. Clarke 86 Mr. Albert Williams, jr 88 Mr. W. H. Holmes 93 Mr. W. H. Holmes 93	Prof. N. S. Shaler.	18
Mr. T. C. Chamberlin. 33 Prof. R. D. Irving 40 Dr. F. V. Hayden 48 Mr. Arnold Hague 54 Capt. C. E. Dutton 56 Mr. S. F. Emmons 62 Mr. George F. Becker 67 Mr. J. S. Curtis. 71 Prof. O. C. Marsh 71 Dr. C. O. Walcott 72 Mr. C. D. Walcott 74 Dr. W. H. Dall 78 Mr. L. F. Ward 81 Prof. William M. Fontaine 85 Mr. Albert Williams, jr 88 Mr. George W. Shutt 93 Mr. W. H. Holmes 93	Mr. G. K. Gilbert	22
Prof. R. D. Irving 40 Dr. F. V. Hayden 48 Mr. Arnold Hague 54 Capt. C. E. Dutton 59 Mr. S. F. Emmons 62 Mr. George F. Becker 67 Mr. J. S. Curtis. 71 Prof. O. C. Marsh 71 Dr. C. A. White 72 Mr. C. D. Walcott 74 Dr. W. H. Dall 78 Mr. L. F. Ward 81 Prof. F. W. Clarke 85 Mr. Albert Williams, jr 88 Mr. George W. Shutt. 93 Mr. W. H. Holmes. 93	Mr. W J McGee	25
Dr. F. V. Hayden 48 Mr. Arnold Hague 54 Capt. C. E. Dutton 59 Mr. S. F. Emmons 62 Mr. George F. Becker 67 Mr. J. S. Curtis. 71 Prof. O. C. Marsh 71 Dr. C. A. White 72 Mr. U. D. Walcott 74 Dr. W. H. Dall 78 Mr. I. F. Ward 81 Prof. F. W. Clarke 86 Mr. Albert Williams, jr 88 Mr. George W. Shnutt 93 Mr. W. H. Holmes 93	Mr. T. C. Chamberlin	33
Mr. Arnold Hague 54 Capt. C. E. Dutton 56 Mr. S. F. Emmons 62 Mr. George F. Becker 67 Mr. J. S. Curtis. 71 Prof. O. C. Marsh 71 Dr. C. A. White 72 Mr. L. F. Ward 78 Mr. L. F. Ward 81 Prof. F. W. Charke 86 Mr. Albert Williams, jr 88 Mr. George W. Shnutt 93 Mr. W. H. Holmes 93	Prof. R. D. Irving	40
Capt. C. E. Dutton 56 Mr. S. F. Emmons 62 Mr. George F. Becker 67 Mr. J. S. Curtis. 71 Prof. O. C. Marsh 71 Dr. C. A. White 72 Mr. L. F. Ward 78 Mr. L. F. Ward 81 Prof. William M. Fontaine 85 Prof. F. W. Clarke 86 Mr. Albert Williams, jr 88 Mr. George W. Shutt. 93 Mr. W. H. Holmess. 94	Dr. F. V. Hayden	48
Mr. S. F. Emmons 62 Mr. George F. Becker 67 Mr. J. S. Curtis 71 Prof. O. C. Marsh 71 Dr. C. A. White 72 Mr. C. D. Walcott 74 Dr. W. H. Dall 78 Mr. L. F. Ward 81 Prof. William M. Fontaine 85 Prof. F. W. Clarke 86 Mr. Albert Williams, jr 88 Mr. George W. Shutt 93 Mr. W. H. Holmes 94	Mr. Arnold Hague	54
Mr. George F. Becker 67 Mr. J. S. Curtis. 71 Prof. O. C. Marsh. 71 Dr. C. A. White 72 Mr. C. D. Walcott. 74 Dr. W. H. Dall 78 Mr. L. F. Ward 81 Prof. William M. Fontaine. 85 Prof. F. W. Clarke 86 Mr. Albert Williams, jr 88 Mr. George W. Shnitt. 93 Mr. W. H. Holmes. 94	Capt. C. E. Dutton	59
Mr. J. S. Curtis. 71 Prof. O. C. Marsh 71 Dr. C. A. White 72 Mr. C. D. Walcott 74 Dr. W. H. Dall 78 Mr. L. F. Ward 81 Prof. William M. Fontaine 85 Prof. F. W. Clarke 86 Mr. Albert Williams, jr 88 Mr. George W. Shnitt 93 Mr. W. H. Holmes 94	Mr. S. F. Emmons	62
Prof. O. C. Marsh. 71 Dr. C. A. White. 72 Mr. C. D. Walcott 74 Dr. W. H. Dall. 78 Mr. L. F. Ward. 81 Prof. William M. Fontaine. 85 Prof. F. W. Clarke 86 Mr. Albert Williams, jr 88 Mr. George W. Shnitt. 93 Mr. W. H. Holmes. 94		67
Dr. C. A. White	Mr. J. S. Curtis.	71
Mr. C. D. Walcott 74 Dr. W. H. Dall 78 Mr. L. F. Ward 81 Prof. William M. Fontaine 85 Prof. F. W. Clarke 86 Mr. Albert Williams, jr 88 Mr. George W. Shutt 93 Mr. W. H. Holmes 94	Prof. O. C. Marsh	71
Dr. W. H. Dall 78 Mr. L. F. Ward 81 Prof. William M. Fontaine 85 Prof. F. W. Clarke 86 Mr. Albert Williams, jr 88 Mr. George W. Shutt 93 Mr. W. H. Holmes 94	Dr. C. A. White	72
Mr. L. F. Ward 81 Prof. William M. Fontaine 85 Prof. F. W. Clarke 86 Mr. Albert Williams, jr 88 Mr. George W. Shutt 93 Mr. W. H. Holmes 94	Mr. C. D. Walcott	74
Prof. William M. Fontaine. 85 Prof. F. W. Clarke 86 Mr. Albert Williams, jr 88 Mr. George W. Shntt. 93 Mr. W. H. Holmes. 94		78
Prof. William M. Fontaine. 85 Prof. F. W. Clarke 86 Mr. Albert Williams, jr 88 Mr. George W. Shntt. 93 Mr. W. H. Holmest. 94	Mr. L. F. Ward	81
Mr. Albert Williams, jr	Prof. William M. Fontaine	85
Мг. George W. Shutt	Prof. F. W. Clarke	86
Mr. W. H. Holmes		88
		93
Mr. Charles C. Darwin		94
	Mr. Charles C. Darwin ,	97

Department of the interior—U. S. geological survey | J.W. Powell, director | Mount Taylor | and | the Zuñi plateau | by | capt. Clarence E. Dutton | ordnance corps, U. S. a. | Extract from the sixth annual report of the director, 1884–85 | |Survey design] |

Washington | government printing office | 1886

Paper cover with title as above; half-title, "Mount Taylor and the Zuñi plateau, by capt. Clarence E. Dutton, ordnance corps. U. S. a.," p. "105-106," verso blank; contents p. "107-108," verso blank; illustrations, p. "109-110," verso blank; letter of transmittal to the director, p. "111-112," verso blank; text, pp. 113-198. Royal 8~. Plates x1-xx11; figs. 1-25. 100 copies.

	. 1
Letter of (ransmitta)	
The plateau country at large	· · · · · · · · · · · · · · · · · · ·
The general features of the district	· · · · · · · · · · · · · · · · · · ·
The stratigraphy	•
The Zuñi plateau	· · · · · · · · · · · · · · · · · · ·
The Nutria monocline	· · · · · · · · · · · · · · · · · · ·
Mount Taylor and vicinity	
Recent lavas of the San José valley	· · · · · · · · · · · · · · · · · · ·
Recent lavas of the San José valley General conclusions	•

40

٤.

WARMAN.]

Department of the interior—U. S. geological survey | J. W. Powell, director | Preliminary paper | on the | driftless area of the upper Mississippi valley | by | T. C. Chamberlin and R. D. Salisbury | Extract from the sixth annual report of the director, 1884–85 | [Survey design] |

Washington | government printing office | 1886

Paper cover with title as above; half-title, "Preliminary paper on the driftless area of the upper Mississippi valley, by T. C. Chamberlin and R. D. Salisbury," p. 199, verso blank; table of contents, pp. 201-202; illustrations, p. 203, verso blank; text, pp. 205-322. Royal 8°. Plates XXIII-XXIX; figs. 26-48. 100 copies.

CONTINUE.	Page.
Introduction	
Significance of phenomena	
Table of Quaternary formations of the interior.	
Correlative features and stratigraphy	
General relationships	
Form	
Location.	
Drainage relations.	
Topographical relationships	
Stratigraphy of the region	
Pre-glacial degradation and residuary products	
Erosion and its results.	
Erosion history.	
Channelings of the region	
Flat-bottomed valleys.	
Slit-bottomed valleys	
Diversities due to stratal inequalities	
Longitudinal profile of valleys	
The absence of falls in the driftless region	
Rarity of constricted gorges.	
Special instance of valley sculpture-the Mississippi valley	
The reliefs of the region	
Forms of ridges	
Evidence of non-glaciation	
Residuary products	
Physical characteristics of residuary earths	
Formation of residuary earths	
Microscopic character of residuary earths	244
Size of particles	248
Chemical constitution of the residuary earths	249
Rock relics	251
Amount of residuary material	254
Rock surface	256
Capacity of the valleys and its rolation to the amount of residuary material	257
Circumjacent glacial phenomena	259
Border of the driftless area	
Morainie border	259
The fringing deposits of glacial waters	261
The fringing deposits of pended waters	
Attenuated till and bowlder border	
Nature of the border	
Course of the border of the old drift	
Absonce of valley drift	
Attenuated pebble drift border	
Distribution.	
Metbod of deposit	
The loss	
Differential characters.	
Chemical and mineralogical constitution	
Distribution	
Later fluvial loess	
Fossils	

.

42 PUBLICATIONS OF THE U. S. GEOLOGICAL SURVEY. [BULL 100.

The locss—continued.	Page.
. Origin of the locas	
Æolian hypothesis	
Ice dams	288
Ice attraction and crust deformation	291
Possibilities of ice attraction	291
Crust changes	300
Deformations produced by ice	302
Source of the silt	304
Time of the deposit	305
The assortment of the material	306
Terraces	308
Terraces of the glacial flood deposits	
History and genesis	
Sequence of events	312
Origin of the driftless region	315
The zone of waste.	
Climatic influences	

Department of the interior—U. S. geological survey | J. W. Powell, director | The | quantitative determination of silver | by means of | the microscope | by | Joseph Story Curtis | Extract from the sixth annual report of the director, 1884–85 | [Survey design] |

Washington | government printing office | 1886

Paper cover with title as above; half-title, "The quantitative determination of silver by means of the microscope, by Joseph Story Curtis," p. 323, verso blank; contents, p. 325, verso blank; illustrations, p. 327, verso blank; text, pp. 329-352. Royal 8°. Plate xxx; figs. 49 and 50. 300 copies—100 regular separates and 200 extras ordered by the author.

CONTENTS.

n

	Page.
The Plattner scale	329
The micrometer measuring apparatus	331
Manipulations before measuring	334
Method of calculation	342
The determination of small quantities of silver in country rocks	345
Table showing weights of silver beads, number of onnees to the ton, etc	348

Department of the interior—U. S. geological survey | J. W. Powell, director | Preliminary report | on | sea-coast swamps of the eastern United States | by | Nathaniel Southgate Shaler | Extract from the sixth annual report of the director, 1884–85 | [Survey design] | Working the superscript of the director, 1884–85 | [Survey design] |

Washington | government printing office | 1886

Paper cover with title as above; half-title, "Preliminary report on sea-coast swamps of the eastern United States, by Nathaniel Southgate Shaler," p. 353, verso blank; contents, p. 355, verso blank; illustrations, p. 357, verso blank; text, pp. 359-398. Royal 8°. Figures 51-57. 200 copies—100 regular separates and 100 extras ordered by the author.

CONTENTS.

	Page.
General introduction	359
The coast swamps of New England	. 362
Economic problems connected with marine swamps	374
Detailed account of selected areas of salt marsh lands	. 381
Plum island marshes	. 381
Green harbor river diked lands	. 384
Principal areas of salt marshes between the Hudson river and Portland, Maine	. 389

Department of the interior—U. S. geological survey | J. W. Powell, director | Synopsis | of the | flora of the Laramie group | by | Lester . WARMAN.]

F. Ward | Extract from the sixth annual report of the director, 1884–85 | [Survey design] |

Washington | government printing office | 1886

Paper cover with title as above; half-title, "Synopsis of the flora of the Laramie group, by Lester F. Ward," p. 399, verso blank; contents, p. 401, verso blank; illustrations, p. 403, verso blank; text, pp. 405-549; list of species illustrated, pp. 549-557. Royal 8°. Plates XXX1-LXV. 100 copies.

CONTENTS.

CONTENTS.	-
·	Page.
In troduction	. 405
Historical review of opinion	. 406
Nature and extent of the Laramie group	. 433
Vegetation of the Laramie age	. 436
Explanation of the table of distribution	. 440、
Table of distribution of Laramie, Senonian, and Eccene plants	. 443
Discussion of the table of distribution	. 515
Recent collections of fossil plants from the Laramie group	. 536
Collections from the Lower Laramie strata	. 537
Collections from the fort Union group	. 542
List of species illustrated	. 549

SEVENTH ANNUAL REPORT, 1885-1886.

49th congress, | 2d session. | House of representatives. | Ex. doc. 1, | part 5. | Report | of the | secretary of the interior; | being part of | the message and documents | communicated to the | two houses of congress | at the | beginning of the second session of the forty-ninth congress. | In five volumes. | Volume III. |

Washington: | government printing office. | 1888.

Paper cover with title as above; inner title same, verso blank; half-title, "Seventh annual report of the director of the United States geological survey," p. iii, verso blank; contents, pp. v-xiv; illustrations, pp. xv-xx; letter of transmittal, p. 1, verso blank; text, with half-titles, contents, and illustrations to individual papers, pp. 3-646; index, pp. 647-656. Royal 8°. Plates I-LXXI (I and IV being folded maps in pocket); figs. 1-114.

CONTENTS.

	rago.
Powell (J. W.), Report of the director	3-42
Chiefs of divisions, Administrative reports of	43-143
Chamberlin (T. C.), The rock-scorings of the great ice invasions	147-248
Iddings (J. P.), Obsidian cliff, Yellowstone national park	249-295
Shaler (N. S.), Report on the geology of Martha's vineyard	297-363
Irving (R. D.), On the classification of the early Cambrian and pre-Cambrian formations; a brief discussion of principles, illustrated by examples drawn mainly from the lake Superior	
region	365-454
Davis (W. M.), The structure of the Triassic formation of the Connecticut valley	455-490
Chatard (T. M.), Salt-making processes in the United States	
McGee (W J), The geology of the head of Chesapeake bay	537646

This edition consisted of 1,734 copies, the "usual number," about 600 of which were issued unbound, as described above; the remainder were printed later and bound in sheep as vol. 10 of the "Executive documents of the liouse of representatives for the second session of the forty-ninth congress."

Another edition as follows:

Report | of the | secretary of the interior; | being part of | the message and documents | communicated to the | two houses of congress |

n.

Ì

at the | beginning of the second session of the forty-ninth congress. | In five volumes. | Volume III. |

Washington: | government printing office. | 1888.

Advertisement of survey publications, pp. i-iv; library catalogue slips (samples), p. v, verso blank; title as above, verso blank; half-title and remainder of collation, and the contents, as in the edition previously described.

This edition consisted of 3,000 copies; bound in black cloth. Another edition as follows:

Report | of the | secretary of the interior | for the | fiscal year ending June 30, 1886. | In five volumes. | Volume III. |

Washington: | government printing office. | 1888.

Collation and contents as in the 3,000 edition, described next above.

This edition consisted of 750 copies; bound in dark red cloth. Another edition as follows:

Seventh annual report | of the | United States geological survey | to the | secretary of the interior | 1885-'86 | by | J. W. Powell | director | [Survey design] |

Washington | government printing office | 1888

Collation and contents as in the 3,000 edition, described above.

This edition, ordered by joint resolution approved March 2, 1885, consisted of 15,500 copies; bound, as usual, in dark red cloth.

The seventh annual is sold by the secretary of the interior, under anthority of a joint resolution approved March 3, 1887, at the price of \$1.60.

One hundred and ten copies of this report were divided into the separate papers composing the volume and the separates issued with the following titles:

SEPARATES FROM THE SEVENTH ANNUAL.

Seventh annual report | of the | United States geological survey | to the | secretary of the interior | 1885-'86 | by | J. W. Powell | director | [Survey design] |

Washington | government printing office | 1888

Paper cover with title as above; inner title the same, verso blank; half-title, "Seventh annual report of the director of the United States geological survey," p. iii, verso blank; contents (of the whole volume), pp. v-xiv; illustrations (of the whole volume), pp. xv-xx; letter of transmittal to the secretary, p. 1, verso blank; report of the director, pp. 3-42; half-title to administrative reports of chiefs, p. 43, verso blank; administrative reports of chiefs, pp. 45-143. Royal 8°. Plates 1-VII pertain to the text of this separate, but 1 and 1V (being maps in pocket) do not accompany it; the others do. 110 copies.

CONTENTS.

REPORT OF THE DIRECTOR.

	Page.
Letter of transmittal	1
Remarks on the plan and organization of the survey	3
The geographic division	
The geologic divisions	
The accessory divisions	
Schedule of organization	
Topographic work	
Geologic work	
The investigation of the Archa an rocks	
The surveys of the Atlantic coast	18

SEPARATES FROM SEVENTH ANNUAL.

.

WABMAN.]

Geologic work-continued.	Page.
The surveys of the Appalachian region	19
The surveys of the lake Superior region	20
The investigations in glacial geology	21
The surveys in Montana	23
The researches in the Yellowstone national park	23
The surveys in Colorado	24
The surveys in California	25
The researches in volcanic goology	26
The investigations in the lower Mississippi region	27
The investigations on the Potomac river	
Paleontologic work	
The researches in vertebrate paleontogy	29
The researches in Paleozoic invertebrate paleontology	
The investigation of Mesozoic invertebrate fossils	
The study of Cenozoic invertebrate fossils	32
The researches in paleobotany	
The researches in fossil insects	34
Miscellaneous	35
Work in the division of chemistry and physics	35
Researches on sea level as affected by the attraction of adventitious masses	36
Work in the division of mining statistics and technology	
Office of the survey	
Acknowledgments	
Financial statement.	

ADMINISTRATIVE REPORTS.

Report of Mr. Henry Gannet	45
Mr. Raphael Pumpelly	60
Mr. N. S. Shaler	61
Mr. G. K. Gilbert	65
Mr. R. D. Irving.	68
Mr. T. C. Chamberlin	76
Mr. F. V. Hayden	85
Mr. Arnold Hague	87
Mr. S. F. Emmons	91
Mr. G. F. Becker	93
Mr. C. E. Dutton	97
Mr. L. C. Johnson	103
Mr. W J McGee	104
Mr. O. C. Marsh	111
Mr. C. D. Walcott	113
Mr. C. A. White	117
Mr. W. H. Dall.	120
Mr. L. F. Ward	123
Mr. S. H. Seudder	127
Mr. F. W. Clarke	127
Mr. Albert Williams	130
Mr. G. W. Shutt	135
Mr. W. H. Holmes	136
Mr. C. C. Darwin	138

Department of the interior—U. S. geological survey | J. W. Powell, director | The rock-scorings | of the | great ice invasions | by | Thomas Chrowder Chamberlin | Extract from the seventh annual report of the director, 1885–1886 | [Survey design] |

Washington | government printing office | 1888

.,

.

Paper cover with title as above; half-title, "The rock-scorings of the great ice invasions, by T. C. Chamberlin," p. 147, verso blank; contents, pp. 149–151, verso blank; illustrations, pp. 153–154; text, pp. 155–248. Royal 8°. Plate VIII; figs. 1–50. 110 copies.

.

46 PUBLICATIONS OF THE U. S. GEOLOGICAL SURVEY. [BULL 100.

•

CONTENTO.	CON	TEN	TS.
-----------	-----	-----	-----

	Page.
Geographical distribution of strim	155
Extent of the ice invasion	
Disparity of distribution of striæ	
Illusory irregularity of present mapping	
Postglacial destruction of striæ	
Unequal search for striæ Unequal detection of striæ	
Original distribution of striæ	
Topographical relations of the strike	
Range of striæ in altitude	
Upper limit of glacial markings	
The margin of glaciated area vertically undulatory	162
Varying position of the striated surface	
Strise on lovel plains	
Strize on descending plane surfaces	
Striæ on ascending plane surfaces	
Relations of the striæ to the inclined surfaces	
(1) Horizontal	
(2) Descending	
(3) Ascending	
Striæ on terraced surfaces	
Striæ on rounded angles	
Strige on horizontally curved surfaces	. 177
Strike on obliquely curved surfaces	
Striæ on vertically arched surfaces	
Striæ on domes	
Striæ on warped surfaces.	
Topography as affecting the distribution of striæ	
Distribution and direction of striæ Distinction between glacial borders	
Influence of deeply overridden topography on glacial currents	
Temperature and saturation as affecting glacial movement	
Pressure as affecting plasticity	
Rate of flowage as affecting the course of striæ about obstacles	
The forms of prominences as affecting the course of flow about them	. 191
The element of magnitude	
Miniature ridges behind hard knobs	
Grooving in front of obstacles	
Absence of grooving in front of obstacles	
Deflection of currents in crossing valleys	
Cross striation	
Changes of glacial movement during a symmetrical retreat	
Changes of movement due to varying topographic influence, producing an unsymmet	. 201
rical retre st	
Changes of movement due to inequalities of supplies	. 202
Changes of movement due to varying rates of ablation	. 203
Changes of movement due to glacial drainage	. 203
Changes of movement due to the seasons	. 203
Changes of movement due to solar action	. 204
Changes of movement due to climatic periods.	. 204
Changes of movement due to inequalities of debris covering Changes of course due to possible movements of the earth's crust	. 205
Scoring action and the scorings	
I. Disruption by glacial action	909
Inthrusting of drift	910
II. Glacial grooves	911
Pre-existent grooves	911
Single grooves	917
Compound grooves	914
III. Striation.	. 216
Definition of the lines	- 216
"Çbatter marks"	. 218

WARMAN.]

SEPARATES FROM SEVENTH' ANNUAL.

	Page.
Jagged grooves	219
Crescentic gouges	219
Crescentic cross fractures	
Jumping gouges	222
Lunoid furrows	222
Variations in the width and depth of striæ	
Variations in length of strize	224
Interrupted continuity of striæ	225
Persistency or deviation of direction	
Straight strim	
Deflected strim	
Angulated striæ	
Curved striæ	
Supposed iceberg striss	
Zigzag striæ	
Origin and disappearance of strim	229
The process of striation	230
Other modes by which scoring debris was brought into action	235
By melting	235
By precipitation through crevasses	236
By quasi-fluidal movement	236
By gravitation	236
By derivation from the bottom	237
By rotation	237
By mutual action of subglacial debris	237
Removal of scoring debris from activity	238
By rotation	238
By quasi-fluidal movements	239
By removal of the rider	239
By crashing	239
By wearing out	239
IV. Polishing	240
Attrition polishing	240
Pressure polishing	241
Glacial polishing distinguishable from that of wind er of water	241
V. Planstion	242
The aid of striction in estimating glacial erosion	243
Observation on the character of the striated surface	243
Methods of determining the point of motion	244
Knobs and trails	244
Advance cones	245
Abrasion of the distal side of cavities	
Drag-lines	246
Stoss and lee phenomena	246
Truncation of prominences	
The phenomena of "plucking "	246
Fluted hills	216
Character of the ends of scratches	246
The roll of a pebble	247
Chatter marks	247
Disrupted gouges	
Crescentic oracks	248

Department of the interior—U. S. geological survey | J. W. Powell, director | Obsidian cliff | Yellowstone national park | by | Joseph Paxson Iddings | Extract from the seventh annual report of the director, 1885–1886 | [Survey design] |

Washington | government printing office | 1888

Paper cover with title as above; half-title, "Obsidian cliff, Yellowstone national park, by Joseph P. Iddings," p. 249, verso blank; contents, p. 251, verso blank; illustrations, pp. 253-254; text, pp. 255-295. Royal 8°. Plates IX-XVIII; figs. 51-54. 260 copies—110 regular separates and 150 extras ordered by the author. ł

48

PUBLICATIONS OF THE U. S. GEOLOGICAL SUBVEY. [BULL 100.

Page.

Introduction	255
Geological occurrence	255
Lithological structure	257
Columnar cracking	257
Lamination	360
Petrographical character	261
Obsidian	261
Spherulites	262
Hollow sphernlites	263
Lithoidite	264
Lithophyse	265
Minerals composing lithophyse	266
Quartz	207
Tridymite	267
Feldspar	367
Fayalite	270
Microscopical characters	273
Trichites and microlites	273
Granophyre groups	274
Spherulites	276
Porous spherulites	278
Fayalite	278
Origin of fayalite and lithophysm	279
Mineral association	279
Chemical evidence	283
Conclusion	283
Apparent exceptions	283
Development of various structures in obsidian	284
Conditions modifying the development of lithophysic	286
The cause of different layers of lamination	286
Historical review	287
Geographical distribution of obsidian	290
Conclusion	294
· · · · · · · · · · · · · · · · · · ·	

CONTENTS.

Department of the interior—U. S. geological survey | J. W. Powell, director | Report | on the | geology of Martha's vineyard | by | Nathaniel Southgate Shaler | Extract from the seventh annual report of the director, 1885–1886 | [Survey design |]

Washington | government printing office | 1888

Paper cover with title as above; half-title. "Report on the geology of Martha's vineyard, by Nathaniel S. Shaler," p. 297, verso blank; contents, p. 299, verso blank; illustrations, p. 301, verso blank; text, pp. 303-360; appendix (consisting of a report to Prof. Shaler by Henry L. Whiting, of the results of his surveys in Martha's vineyard), pp. 361-363. Royal 8°. Plates XIX-XXIX; figs. 55-63. 210 copies—110 regular separates and 100 extras ordered by the author.

CONTENTS.

Introduction	r
General geological relations of this area	
Surface contour of Martha's vineyard	
Glacial deposits of Martha's vineyard	
Ordinary ground moraines	
Frontal moraine drift	
Kame and terrace drift	
Origin of glacially transported materials	
Cretaceous rocks of Martha's vineyard	
Tertiary rocks of Martha's vineyard	
Stratigraphy of the Vineyard series	
Analyses of dips in Vineyard series	
Origin and nature of the rocks of the Vineyard series	
Deposits of doubtful age	
Dislocations of the Vineyard series	

WARMAN.]

SEPARATES FROM SEVENTH ANNUAL.

	Page.
Postglacial erosion of Martha's vineyard	. 347
Postglacial fossiliferous deposits of Martha's vineyard	. 351
No man's land	. 352
Reconomic resources of Martha's vineyard	. 353
Mineral resources of Martha's vineyard	. 355
Clays	. 355
Lignites	. 357
Phosphates	. 357
Irop ores	
Mineral waters	. 358
Analyses	. 359
Appendix	. 361

Department of the interior—U. S. geological survey | J. W. Powell, director | On the classification | of the | early Cambrian and pre-Cambrian formations | by | Roland Duer Irving | Extract from the seventh annual report of the director, 1885–1886 | [Survey design] |

Washington | government printing office | 1888

Paper cover with title as above; half-title, "On the classification of the early Cambrian and pre-Cambrian formations, a brief discussion of principles, illustrated by examples drawn mainly from the lake Superior region, by R. D. Irving," p. 365, verso blank; contents, pp. 367-368; illustrations, pp. 369-370; toxt, pp. 371-454. Royal 8°. Plates xxx-Li; figs. 64-96. 110 copies.

CONTENTS.

	Page.
The problem stated	271 ST
Paleontological characters as a basis for classification	
The use of fossils in determining the grander groups of strata	
The use of fossils in establishing correlations within one geological basin	
The use of fossils in establishing general correlations	
Lithological characters as a basis for classification	377
The use of lithology in marking off the grander groups of strata	
The use of lithological characters in establishing correlations between different portions of	
the same geological basin	
The use of lithological characters in establishing correlatious between the stratal groups of	-
different geological basins	
Unconformity as a basis for classification	
General nature and significance of unconformities	390
True unconformity	390
The crosion interval	392
Overlap	394
Distinguishing characters of true unconformities, with examples	395
Cases in which the overlying strata are undisturbed	395
Visible superpositions	395
Lateral contacts	396
Basal conglomerates	397
Relation of eruptives to unconformable contacts	399
The general relative attitudes of unconformable formations	399
Examples	399
Pre-Potsdam land surface of central Wisconsin	399
The sub-Potsdam land surface in the Marquette and Menominee regions of Michi-	
gan	409
The Potsdam-Huronian unconformity of the north shore of lake Huron	411
The Potedam Keweenaw unconformity	412
Pre-Potsdam land surface of the Grand cañon region	414
Cases in which overlying strata are inclined	414
Relations of the rock belts of the discordant formations	415
Belative lithological characters of the discordant formations	416
Relative structural characters of the discordant formations	416
Relations of eruptives to the contact of the discordant formations	416
Minor phenomena of the contact line-basal conglomerates	417
Examples	417

• -

PUBLICATIONS OF THE U. S. GEOLOGICAL SURVEY. [BULL 100.

Unconformity as a basis for classification—continued.	Page.
Unconformities between the Animike series of the north side of lake Superior and the	8
adjacent formations	. 417
Unconformities of the Penokee-Gogebic region of northern Wisconsin and Michigan	. 423
Cases in which the overlying strata are folded	. 428
Examples	. 429
The Laurentian-Huronian unconformits of the north shore of lake Huron	
gion of Michigan	
The unconformity between the iron-hearing and gneissic formations in the Menomi	-
nee region of Michigan and Wisconsin	. 434
The unconformity among the schistose rocks of the Vermilion lake region	. 485
Résumé	. 437
The use of unconformities in classification	. 438
The use of unconformities in defining the grander groups of strata	438
The use of unconformities in correlating the formations of a single geological basin	439
Correlation of the rock groups and unconformities of the lake Superior region	. 440
The use of unconformities in establishing general relations	. 443
Summary of conclusions	446
Taxonomy of the lower part of the geological column	. 448

Department of the interior—U. S. geological survey | J. W. Powell, director | The structure | of the | Triassic formation of the Connecticut valley | by | William Morris Davis | Extract from the seventh annual report of the director, 1885–1886 | [Survey design] |

Washington | government printing office | 1888

Paper cover with title as above; half-title, "The structure of the Triassic formation of the Connecticut valley, by William Morris Davis." p. 455, verso blank; contents, p. 457, verso blank; illustrations, p. 459, verso blank; text, pp. 461–490. Royal 8°. Plate LII; figs. 97–108. 110 copies.

CONTENTS.

Deer

		L CHCC
I.	The conditions of accumulation	
	Original area of deposits	
	Igneous rocks	
	Dikea	
	Intrusive sheets	
	Overflow sheets	
	Structural significance of overflows	466
	Sequence and thickness of the Triassic series	487
	Main trap overflow	467
	Anterior trap overflow	468
	Limestone	468
	Posterior trap overflow	468
	The Southbury Woodbury Triassic area	468
11.	The structure of the formation	464
	General attitude	469
	Classes of faults	469
	Oblique faults	489
	Strike faults	471
	Marginal faults.	474
	Systematic arrangement of faults	474
	Faults with reversed throw	477
	Folds of the crescentic ridges	477
	Summary of structure to be accounted for	481
ш.	Mechanical origin of the Triassic monocline	481
	Conditions of the problem	481
	Oblique deposition	481
	Contemporaneous disturbance	482
	Disturbance by intrusions	482
	General tilting and faulting	
	Relation of several Triassic areas	
	Character of the disturbing force	

50

	Pagr.
Action of compression on tilted schists	485
Formation of the faulted Triassic mouocline	486
Origin of the crescentic ridges	488
Faults with reversed throw	459

Department of the interior—U. S. geological survey | J. W. Powell, director | Salt-making processes | in | the United States | by | Thomas Marean Chatard | Extract from the seventh annual report of the director, 1885–1886 | [Survey design] |

Washington | government printing office | 1888

WARMAN.]

Paper cover with title as above; half-title, "Salt-making processes in the United States, by Thomas M. Chatard," p. 491, verso blank; contents, p. 493, verso blank; illustrations, p. 495, verso blank; text, pp. 497-535. Royal 8°. Plates LIII-LV. 110 copies, plus some extras ordered by the author.

CONTENTS.

	Page.
Introduction	. 497
Chemistry of brine	498
Impurities of brine	. 498
Sulphate of lime	. 500
Solubility of brine	
Removal from brine	. 501
Fuel in relation to product of solt	
Salt-making processes	. 505
Solar salt	
A prons	
Bay salt	
Kettle and pan processes	
Kettle process	
Steam kettles.	
Vacuum Dans	
Pan processes	
Short pans	
Construction and management of pans	
Anstrian pan construction	
Economy of heat	
Pan flue construction at Varangeville	
English results	
American results.	
Suggestions for existing pan blocks	
Steam or grainer processes	
Use of high or low pressure steam	
Chapman's pipe system	
Relation of salt product to grainer surface	
Day and night production in Michigan	
Comparison of grainer results	
Kanawha or Pomeroy method	
Description of Juhler's works	
Conclusion	
Tables	

Department of the interior—U. S. geological survey | J. W. Powell, director | The geology | of the | head of Chesapeake bay | by | W J McGee | Extract from the seventh annual report of the director, 1885– 1886 | [Survey design] |

Washington | government printing office | 1888

Paper cover with title as above; half-title, "The geology of the head of Chesapeake bay, by W J McGee," p. 537, verso blank; contents, pp. 539-541, verso blank; illustrations, p. 543, verso blank; text, pp. 545-646. Royal 84. Plates LVI-LXXXI; figs. 109-114. 110 copies. 52

I

PUBLICATIONS OF THE U. S. GEOLOGICAL SURVEY. [BOLL 100.

CONTENTS.	
-----------	--

Page.

		Page.
	ory n ote	545
1.	Geography	548
	The great natural divisions	548
	The general hydrography	550
11.	Topography	551
	General configuration	551
	Subordinate configuration	552
-	Analysis of topography	558
	Resumé	564
ш.	The geologic exposures.	564
	Exposures in the Piedmont plateau	565
	Exposures along the Piedmont margin	567
	Exposures along the margin of the Coastal plain	571
	The boring within the bay	580
	Exposures on the east side of the bay	580
	Exposures along Elk river	567
	Exposures along Sassafras river.	590
עז	The formations	593
1 .	Allaviam.	593
	The Columbia formation.	594
	Structure and composition.	594 594
	Distribution and local variation	
		596
	The low-level phase	601
	Generals.	601
		602
	The littoral phase of the formation	007
	Taxonomy	608
	The Sassafras river greensand	612
	The Potomac formation	613
_	The Archean (1)	616
v .	The displacement.	616
	Evidences of displacement	516
	Position and character of the displacement	619
	Geographic extent of the displacement	619
	Topographic effects of the displacement	620
	The date of the displacement	621
	The amount of displacement	623
	The rate of displacement	624
	Possible cause of the displacement	626
	General hypothesis	626
	The special conditions	626
	The special hypotheses	628
	Résumó	633
VI .	The general section	
VI1.	The Quaternary history recorded in the Columbia formation	638
	The application of the investigation	
	The local application	640
	The general application	

EIGHTH ANNUAL REPORT, 1886-1887.

50th congress, | 1st session. | House of representatives. | Ex. doc. 1, | part 5. | Report | of the | secretary of the interior | being part of | the message and documents | communicated to the | two houses of congress | at the | beginning of the first session of the fiftieth congress. | In five volumes. | Volume III—in two parts. | Part 1 [-2]. |

Washington: | government printing office. | 1889.

Two parts, bound as separate volumes. Part 1: paper cover with title as above; library catalogue slips (sample), verso blank, 1 l.; advertisement of the publications of the survey, pp. i-iv; title as above, verso blank; half-title, "Eighth annual report of the director of the United States geological survey," p. iii, verso blank; contents (of the two parts), pp. v-xv, verso blank; illustrations (of the two parts), pp. xviixix, verso blank; letter of transmittal to the secretary, verso blank; text, including half-titles, tables of contents, and lists of illustrations of individual papers, also plate explanations, pp. [3]-474; index to part 1, pp. i-xii. Royal 8°. Plates I-LIII (I being a map in pocket); figs. 1-22.

Part 2 has the following additional title:

Eighth annual report | of the | United States geological survey | to the | secretary of the interior | 1886-'87 | by | J. W. Powell | director | Part II | [Survey design] |

Washington | government printing office | 1889

Part 2: paper cover with title as in part 1; first inner title same, verso blank; second inner title as given next above, verso blank; text, with half-titles, tables of contents, and lists of illustrations of individual papers, pp. 475–1061; index to part 2, p. 1063. Royal 8^c. Plates LIV-LXXVI; figs. 23-45.

CONTENTS (OF BOTH PARTS).

	Page.
Powell (J. W.), Report of the director	3-93
Chiefs of divisions, Administrative reports of	95 257
Russell (I. C.), Quaternary history of Mono valley, California	261-394
Diller (J. S.), Geology of the Lassen peak district	395-432
Scudder (S. H.), The fossil butterflies of Florissant	433-474
Orton (Edward), The Trenton limestone as a source of petroleum and inflammable gas in	
Ohio and Indiana	475-662
Ward (L. F.), The geographical distribution of fossil plants	663-960
Becker (G. F.), Summary of the geology of the quicksilver deposits of the Pacific slope	961-985
Shaler (N.S.), The geology of the island of mt. Desert, Maine	987-1061

This edition consisted of 1,734 copies, the "usual number," about 600 of which were delivered unbound, as described above; the remainder were printed later and bound in sheep as vol. 12 (in two parts) of the "Executive documents of the house of representatives for the first session of the fiftieth congress."

Another edition as follows:

Report | of the | secretary of the interior; | being part of | the message and documents | communicated to the | two houses of congress | at the | beginning of the first session of the fiftieth congress. | In five volumes. | Volume III—in two parts. | Part 1 [-2]. |

Washington: | government printing office. | 1889.

This edition collates precisely like the unbound quots of the previous edition, except, of course, that there are no paper covers, and its contents are the same. The title beginning "Eighth annual report" is found in part 2.

This edition consisted of 3,000 copies; bound in black cloth. Another edition as follows:

Report | of the | secretary of the interior | for the | fiscal year ending June 30, 1887. | In five volumes. | Volume III—in two parts. | Part 1 [-2]. |

Washington: | government printing office. | 1889.

Collation and contents as in the 3,000 edition, described next above.

This edition consisted of 750 copies; bound in dark red cloth. Another edition as follows:

Eighth annual report (of the | United States geological survey | to the | secretary of the interior | 1886-'87 | by | J. W. Powell | director | Part I [- II] | [Survey design] |

Washington | government printing office | 1889

54 PUBLICATIONS OF THE U. S. GEOLOGICAL SURVEY. [BUIL 109.

Two parts, bound as two volumes. Part 1: library catalogue slips (sample), verso blank, 1 l.; advertisement of the publications of the survey, pp. i-iv; title as above, verso blank; half-title, "Eighth annual report of the director of the United States geological survey," p. iii, verso blank; contents (of both parts), pp. v-xv, verso blank; illustrations (of both parts), pp. xvii-xix, verso blank; letter of transmittal to the secretary, p. [1], verso blank; text, with half-titles, contents, illustrations, and plate explanations of individual papers, pp. [3]-474; index to part I, pp. i-xii. Plates I-LIII (I being a map in pocket); figs. 1-22. Part II: title as above, verso blank; text, with half-titles, contents, etc., of individual papers, pp. 475-1061, verso blank; index to part II, p. 1063. Plates LIV-LXXVI; figs. 23-45. Royal 8°. Contents as in the earlier editions.

This edition, ordered by concurrent resolution of the senate adopted by the house July 29, 1888, consisted of 15,500 copies; bound, as usual, in dark red cloth.

The eighth annual is sold by the secretary of the interior, under authority of a joint resolution approved March 3, 1887, at the price of \$2.60.

One hundred and ten copies of this report were divided into the separate papers composing it and the separates issued with the following titles:

SEPARATES FROM THE EIGHTH ANNUAL.

Eighth annual report | of the | United States geological survey | to the | secretary of the interior | 1886-'87 | by | J. W. Powell | director | [Survey design] |

Washington | government printing office | 1889

Paper cover with title as above; inner title, same as second one above (part 1), verso blank; half-title, "Eighth annual report of the director of the United States geological survey," p. iii, verso blank; contents (of the whole volume), pp. v-xv. verso blank; illustrations (of the whole volume), pp. xvii-xix, verso blank; letter of transmittal to the secretary, verso blank; report of the director, pp. [3]-93, verso blank; half-title to administrative reports, p. 95, verso blank; administrative reports of chiefs, pp. 97-257. Royal 8^o. Plates 16-xv. Plate 1 is a map in pocket, and though pertaining to this separate, does not accompany it. 110 copies.

CONTENTS.

REPORT OF THE DIRECTOR.

Pam

Letter of transmittal	1
Business organization of the survey	3
Introductory remarks	3
General plan of the survey	4
The fiscal system	9
Principles controlling the system	9
Appropriations	10
Method of allotment	11
Methods of making purchases	12
Vouchers	13
Transportation over bonded railroads	16
Disbursing officers and their specific duties.	17
The custodial system	20
Principles of the system	20
Methods employed	20
Camp equipage and rations	22
Custodians of property	23
The museum system	25
Production of museum property	25
Acquisition, custody, and transfer of collections.	26
The illustration system	28
Uses of illustrations	28
Production, custody, and disposition of illustrations	20
A TORACTION CONTRACT OF MARTINE OF MURICHARDING.	

•

.

.

.

SEPARATES FROM EIGHTH ANNUAL.

Business organization of the survey-continued.	Page.
The editorial system	. 36
Functions of the editorial system	. 36
Methods of work	
The document system	40
Publications of the survey	40
Principles recognized in the document system	46
Custody and mode of distribution of documents	49
The library system	54
General plan of the library	54
Accessions	
The circulation	. 57
Bibliographic work	58
The stationery system	59
The correspondence system	. 6
The general administrative system	62
The survey regulations	67
Summary	68
Work of the fiscal year	70
Progress in topography	70
Progress in geology	74
Plan for the geologic map	
Work of the geologic divisions	
Progress in paleontology	80
Methods pursued	80
Results attained	81
Work of the accessory divisions	83
Chemistry and physics	83
Mining statistics	85
Miscellaneous	87
Collateral investigations	88
Natural gas.	88
The Charleston earthquake	
Researches in terrestrial physics	
Financial statement	
Acknowledgments	93

ADMINISTRATIVE REPORTS.

Report of Mr. Henry Gannett	97
Mr. R. S. Woodward	121
Prof. Raphael Pumpelly	124
Prof. N. S. Shaler	125
Mr. G. K. Gilbert	128
Prof. B. D. Irving	132
Prof. T. C. Chamberlin	141
Mr. S. F. Rinmons	144
Dr. A. C. Poale	146
Mr. Arnold Hague	149
Mr. George F. Becker	153
Capt. C. E. Dutton	156
Mr. L. C. Johnson	165
Mr. W J McGee	166
Prof. O. C. Marsh	173
Mr. C. D. Walcott	174
Dr. C. A. White	178
Mr. W. H. Dall	181
Mr. Lester F. Ward	184
Mr. S. H. Scudder	188
 Prof. F. W. Clarke 	189
Mr. J. S. Diller	193
Mr. David T. Day	195
Mr. George W. Shutt	201
Mr. W. H. Holmes	202
Mr. Charles C. Darwin	203
Mr. John D. McChesney.	210
· · · · · · · · · · · · · · · · · · ·	

.

56 PUBLICATIONS OF THE U. S. GEOLOGICAL SURVEY. [BULL 109.

Department of the interior—U. S. geological survey | J. W. Powell, director | Quaternary history | of | Mono valley, California | by | Israel C. Russell | Extract from the eighth annual report of the director, 1886–'87 | [Survey design] |

Washington | government printing office | 1889

Paper cover with title as above; half-title, "Quaternary history of Mono valley, California, by Israel C. Russell," p. 261, verso blank; contents, pp. 263-264; illustrations, pp. 265-266; prefatory note, p. 267; verso blank; text, pp. 269-394. Royal 8°. Plates xv1-xL1V; figs. 1-12. 110 copies.

CONTENTS.

Page

-	Page.
Prefatory note	267
The Mono basin	200
Lacustral bistory	287
The present lake	287
Sources of water supply	287
Streams	287
Springs	287
Chemical composition	292
Chemical deposits	296
Fluctuation of level	296
The Quaternary lake	299
Sediments	305
Chemical deposits	- 310
Thinolite	315
• Fossils	319
Glacial history	321
The high sierra	321
Existing glaciers	334
Mt. Dana glacier	334
Mt. Lyell glacier	325
Parker creek glacier	325
Quaternary glaciers of the high sierra	326
Névé region and Quaternary glaciers of the Mono basin	829
Mt. Dana névé field	330
Rush creek névé field	331
Lundy cañon glacier	331
Leeving creek glacier	. 333
Gibbs cafton glacier	336
Bloody canon glacier	337
Parker cafion glacier	340 ·
Rusb creek glacier	342
Glacial phenomena	847
Glacial cafiona	347
Scarps and terraces	348
Measure of glacial erosion in cañons	349
High lateral cañons	351
Glacial cirques	
(lacial erosion and deposition	
Moraines	358
Terminal moraines	358
Lateral moraines	359
Morainal embankments	360
Polished and striated surfaces	366
Perched bowlders	367
(}lacial lakes	366
Relation of the glaciers to the Quaternary lake of Mono valley	868
Voleanic history	371
Recent volcanic phenomena	871
Fumaroles and hot springs	372
Modern craters and lava flows	872

Volcanic history —continued.	Page.
Quaternary volcanic phenomena	. 377
The Mono craters	
Interstratified lapilli	. 386
Associated phenomena	. 387
Post-Quaternary orographic movementa	
Résumé	. 390
Mono valley in Quaternary times as compared with its present condition	. 390
Relation of ancient lake Mono to lakes Bonneville and Labontan	

Department of the interior—U. S. geological survey | J. W. Powell, director | Geology | of the | Lassen peak district | by | J. S. Diller | Extract from the eighth annual report of the director, 1886-'87 | [Survey design] |

Washington | government printing office | 1889

,

Paper cover with title as above; half-title, "Geology of the Lassen peak district, by J. S. Diller," p. 395, verso blank; contents, p. 397, verso blank; illustrations, p. 399, verso blank; text, pp. 401-432. Royal 8⁵. Plates XLV-LI; figs. 13-19. 110 copies.

CONTENTS.

	1
ntroduction	
ypeography	
General hypsographic features	
Hypsography of the Lasson peak district	· · · · · · ·
eology	
Geologic formations in the Lassen peak district	
Auriferous slate series	
Distribution	• • • • • • •
Carboniferous limestone	
Serpentine	.
Age of the auriferous slate series	
Cretaceous-Chico beds	
Composition	
Distribution	 .
Age of the fossils	
Upper and lower limits	
Geography of the district during the Chico epoch	
Miocene	
Composition of the Miocene strata	
Distribution and relations	
Fossils found in the Miocene strata	
Hypsographic and climatic conditions during the Miecene	
Pliocene	
Upheaval of the piedmont region	• • • • • • • •
Structure of the sierras	
Relation of the uplifting and the faulting of the sierras to each other and to volcanic	c phe-
nomena	
Recapitulation	

Department of the interior—U. S. geological survey | J. W. Powell, director | The | fossil butterflies | of | Florissant | by | Samuel H. Scudder | Extract from the eighth annual report of the director, 1886-'87 | [Survey design] |

Washington | government printing office | 1889

Paper cover with title as above; half-title, "The fossil butterflies of Florissant, by Samuel H. Soudder," p. 433, verso blank; contents, p. 435, verso blank; illustrations, p. 437, verso blank; text, pp. 439-470; plate explanations, pp. 472 and 474, rectos blank. Royal 8°. Plates LII and LIII; figs. 20-22. 110 copies.

PUBLICATIONS OF THE U. S. GEOLOGICAL SURVEY.

CONTENTS.	Page.
Introduction	
Classified list of known fossil butterflies	
Nymphalidæ	
Nymphalinge	441
Vanesaidi	441
Prodryas	
Jupiteria	448
Lithopsyche	452
Nymphalites	457
Apanthesis	459
Libytheinæ	461
Prolibythea	461
Papilionidæ	467
Pierinæ	467
Pieridi	467
Stolopsyche	467
Appendix (Libythea labdaca)	469

CONTENTS

Department of the interior-U.S. geological survey | J.W. Powell, director | The Trenton limestone | as/a source of |'petroleum and inflammable gas | in | Ohio and Indiana | by | Edward Orton | Extract from the eighth annual report of the director, 1886-'87 | [Survey design] | Washington | government printing office | 1889

Paper cover with title as above; half-title, "The Trenton limestone as a source of petroleum and inflammable gas in Ohio and Indiana, by Edward Orton," p. 475, verso blank; contents, 'pp. 477-479, verso blank; illustrations, p. 481, verso blank; text, pp. 483-662. Royal 8. Plates LIV-LX. 110 copies.

CONTENTS.

Page.

Introduction..... 483

Theories respecting the origin of petroleum and natural gas	485
Statement and discussion of theories of chemical origin	486
Statement of theories of organic origin	487
Theory of origin from primary decomposition of organic matter	488
Statement of Hunt's theory	488
Statement of theories of indigenous origin	489
Theory of origin from distillation of organic matter	490
Statement of Newberry's distillation theory	491
Statement of Peckham's distillation theory	493
• • • •	493
Discussion of Peckham's theory	495
	497
	498
-	506

CHAPTER II.

Modes of accumulation	507
Composition and order of sequence of petroleum-bearing rocks	508
Sandstones as reservoirs	566
Limestones as reservoirs	510
Permeability of the reservoirs	510
Relative importance of the elements of an oil series	512
Effect of disturbances of strata upon the accumulation of oil and gas	
Earlier statements of the anticlinal theory	518
The anticlinal theory as specially applied to gas wells	528
Arrested anticlines	517
Structural irregularities in northwestern Ohio	11

x.

NBMAN.

SEPARATES FROM EIGHTH ANNUAL.

CHAPTER III.

· ·	1'age
e discovery of oil and high-pressure gas in the Trenton limestone of Ohio	52
Black swamp	
Surface indications	52
The pioneer well	52
Development of the new horizon	
A year's progress	53
Magnitude and importance of the new field	
The Findlay gas rock in Indiana.	
CHAPTER IV.	
e geology of the new gas and oil fields	54
The geological scale	
The Trenton limestone	54
The Utica shale	64
The Medina shale	
The Clinton group	
The Niagara group	54
The Niagara shale	5
The Niagara limestone	
The lower Helderberg scries	
The upper Holderberg limestone	
The Devonian shalo	
Geological structure	
The Cincinnati uplift	
Disturbed stratification in the Wabash valley	
Geological factors in gas and oil production	
Porosity of the Trenton limestone	
The relief of the Trenton limestone as connected with gas and oil production	
CHAPTER V.	

ectical development of the gas and oil fields..... 590 Trenton limestone gas-its composition and uses..... 590 The rock pressure of Trenton limestone gas 593 Causes of rock pressure..... 593 Measurement of gas wells 598 Centers of production of gas and oil 604 Divisions of the fields in Ohio..... 604 The Findlay gas field 604 Probable duration of the gas production 611 Gas fields of northwestern Ohio, exclusive of Findlay..... 612 The Lima oil field 615 Structure of the field..... 615 The oil and salt water rock..... 619 Production and promise of the field 622 The quality and the uses of Trenton limestone oil 623 The Findlay oil field 827 The north Baltimore oil field 629 Divisions of the gas field in Indiana 631 Discovery 631 Ares..... 632 Geological scale..... 633 633 The Devonian lineatone The lower Helderberg limestone (Water-lime) 634 The Niagara limestone..... 636 The Clinton limestone 637 The Hudson river shale (Cincinnati group) 637 The Utica shale..... 638 The Trenton limestone 639 Geological structure of the gas field..... 639 Conditions of gas production in Indiana 641 Perosity of the gas rock..... 641 Relief of the gas rock..... 643 Character of the production..... 645 Absence of oil 645 Rock pressure..... 645

60 PUBLICATIONS OF THE U. S. GEOLOGICAL SURVEY. [BUIL M.

Practical development of the gas and oil fields-continued.	Page.
Composition of Indiana gas	. 44
Composition of the gas wells	. 646
Conters of production	. 647
Mnncie	. 648
Hartford city	. 648
Anderson	. 649
Marion	. 619
Nobleaville	. 650
Kokomo	. 650
CHAPTER VI.	
Summary	. 653
Table I (statistics of wells)	. 655

661

682

Para

i.

Department of the interior—U. S. geological survey | J. W. Powell, director | The geographical distribution | of | fossil plants | by | Lester F.Ward | Extract from the eighth annual report of the director, 1886–'87 | [Survey design] |

Washington | government printing office | 1889

Paper cover with title as above; half-title, "The geographical distribution of fossil plants, by Lester F. Ward," p. 663.verso blank; contents and illustration, pp. 665-668; text, pp. 669-931, verso blank; index, pp. 933-960. Royal 8°. Plate LXI. 110 copies.

CONTENTS.

reduction	P
Relations of the present paper to preceding and to prospective contributions	-
umeration of the localities, with the geological horizons, as far as practicable, at which vege	
table remains have been found in the strata of the globe	
ographical distribution	
Europe	
Great Britain	
France	-
Spain	-
Portugal	-
Italy	
()reece	-
Roumelia	-
	•
Bosnia.	
Austrian empire	-
Switzerland	-
Germany	
Belgium	-
Netherlands	-
Denmark	-
Norway	-
Sweden	-
Russia	•
Asia	-
Siberia	-
Japan	
Corea	
China	-
Cochin China	
Burmab	
India	-
Turkestan	
Persia	
Transcancasia	
Asia Minor	

WARMAN.)

SEPARATES FROM EIGHTH ANNUAL.

Geographical distribution—continued.	Page.
Arabia	. 799
<u>Africa</u>	. 799
South Africa	. 799
Egypt	. 800
Nubis	. 802
Abyesinia	. 803
Western Africa and Algeria	. 803
Sunda islands	
Java	. 803
Sumatra	. 805
Borneo	
Australasia	
Australia	
Tasmania	
New Zealand	
New Guines	
Kerguelen land	
Madeira	
West Indies	
South America	. 820
Chili	. 820
Argentine Republic	
Bolivía	. 823
Brazil	. 823
Honduras	. 824
Mexico	
Arctic regions	
Nova Zembla	
Bear island	
Spitzbergen	
Iceland	
Greenland	
Grinnell land	
Bathurst island	
Melville island	
Bank's land	
North America	
Mackenzie river	
British Columbis	
British northwest territory	
Canada	
New Branswick	
Prince Edward island	
Nova Scotia	
Cape Breton	
Newfoundland	
United States	
Alaeka	
Explanation of the map	. 927

Department of the interior—U. S. geological survey | J. W. Powell, director | Summary | of the | geology of the quicksilver deposits | of the | Pacific slope | by | George F. Becker | Extract from the eighth annual report of the director, 1886–'87 | [Survey design] |

Washington | government printing office | 1889

Paper cover with title as above; half title, "Summary of the geology of the quicksilver deposits of the Pacific slope, by George F. Becker," p. 961, verso blank; **Contents and illustrations**, p. 963, verso blank; text, pp. 965–985. Royal 8°. Plates **LXII and LXIII. 110 copies.**

61

Forèign occurrences of quicksilver	
Lithological geology	365
Sedimentary rocks	166
Massive rocks	967
Historical geology	967
Descriptive geology	771
Deposits of the Pacific slope	072
Clear lake district	774
Sulphur bank	774
	774
	975
Knoxville district	76 •
New Idria district	277
New Almaden district	978
Steamboat springs	979
Oatbill, Great eastern, and Great western districts	960
Other guicksilver deposits	181
Generalizations	юз ,
Discussion of the ore deposits	182
	83
	85

CONTENTS.

Department of the interior—U. S. geological survey | J. W. Powell, director | The geology | of the | island of mount Desert, Maine | by | Nathaniel Southgate Shaler | Extract from the eighth annual report of the director, 1886–'87 | [Survey design] |

Washington | government printing office | 1889

Paper cover with title as above; half-title. "The geology of the island of mount Desert, Maine, by Nathaniel Southgate Shaler," p. 987, verso blank; contents, p. 989, verso blank; illustrations, p. 991, verso blank; text, pp. 993-1061. Royal 8°. Plates LXIV-LXXVI; figs. 23-45. 110 copies.

CONTENTS.

	Page.
Introduction	993
I. Surface and glacial geology	. 994
Description of the surface	. 994
Description of the superficial deposits	997
Glacial action	. 1002
Direction of glacial movement.	. 1003
Glacial sculpture	. 1005
Evidences of subsidence during and after the glacial period	. 1009
First beuch	. 1916
Second bench	. 1018
Third bench	. 1019
Fourth bench	. 1030
Fifth bench	. 1031
Sixth bench	. 1022
Seventh bench	. 1022
Sea-worn cliffs	
Evidences of bonches above the level of 1,000 fect	. 1035
Generalization of evidences from benches	1027
Evidences from chasms	. 1027
Evidences of subsidence from distribution of glacial waste	. 1029
Conclusions respecting subsidence	. 1031
II. Structural geology	. 1065
Prefatory	. 1035
Granites of mount Desert	. 1035
Stratified rocks of mount Desert	. 1037
General statement	. 1037
Bartlett's island series	. 1038
Schooner head series	. 1041
Sutton's island series	, 1941

62

WARMAR.]

NINTH ANNUAL REPORT.

II. Structural geology-continued.	age.
Cranberry island series	1.143
Bar harbor series	1047
Dikes of mount Desert	1052
Granitic dikes	1052
Baker's island dike	1052
Dix's point	1053
Lesser dikes	1053
Felsite porphyry masses	1054
Other dikes	1055
Trend of the dikes	1056
Dikes of white quartz	1057
Origin and physical history of mount Desert rocks	1057
Explanation of geologic maps	1000
	1060
	1060

NINTH ANNUAL REPORT, 1887-1888.

50th congress, | 2d session. | House of representatives. | Ex. doc. 1, | part 5. | Report | of the | secretary of the interior; | being part of | the message and documents | communicated to the | two houses of congress | at the | beginning of the second session of the fiftieth congress | In six volumes. | Volume IV. |

Washington: | government printing office. | 1889.

Paper cover with title as above; library catalogue slips (sample), verso blank, 1 l.; advertisement of the publications of the survey, pp. i-iv; title as above, verso blank; half-title, "Ninth-annual report of the director of the United States geological survey," p. iii, verso blank; contents, pp. v-viii; illustrations, pp. ix-xiii, verso blank; letter of transmittal to the secretary, p. 1, verso blank; text, pp. 3-712; index, pp. 713-717. Royal 8°. Plates I-LXXXVIII; figs. 1-61.

CONTENTS.

Powell (J. W.). Report of the director	Page. 3-46
Chiefs of divisions. Administrative reports of	47-199
Dutton (C. E.), The Charleston carthquake of August 31, 1886.	203-528
Shaher (N. S.), The geology of cape Ann, Massachusetts	529-611
Weed (W. H.), Formation of travertine and siliceous sinter by the vegetation of hot springs .	612.676
	010-010
White (C. A.), On the geology and physiography of a portion of northwestern Colorado and	
adjacent parts of Utah and Wyoming	677-712

This edition consisted of 1,734 copies, the "usual number," about 600 of which were delivered unbound, as described above; the remainder were printed later and bound in sheep, in which form they constitute vol. 13 of the "Executive documents of the house of representatives for the second session of the fiftieth congress," and have three titles, as follows:

First title: The | executive documents | of the | house of representatives | for the | second session of the fiftieth congress. | 1888-'89. | Volume 13. |

Washington: | government printing office. | 1890.

-Second title: 50th congress, | 2d session. | House of representatives. | Ex. doc. 1, | part 5. | Report | of the | secretary of the interior; | being part of | the message and documents | communicated to the | two houses of congress | at the | beginning of the second session of the fiftieth congress | In six volumes. | Volume IV. |

Washington: | government printing office. | 1889.

Third title: Ninth annual report | of the | United States geological survey | to the | secretary of the interior | 1887-'88 | by | J. W. Powell | director | [Survey design] |

Washington | government printing office | 1889

First title above, verso blank; second title above, verso blank; sample library catalogue slips, 1 p., verso blank; advertisement of the publications of the survey, pp. i-iv; third title above, verso blank; half-title, contents, illustrations, etc., as in the unbound quota. About 1,100 copies.

Another edition as follows:

Report | of the | secretary of the interior; | being part of | the message and documents | communicated to the | two houses of congress | at the | beginning of the second session of the fiftieth congress. | In six volumes. | Volume IV. |

Washington: | government printing office. | 1889.

Collation precisely like that of the unbound quota of the previous edition, except, of course, that there is no paper cover, and the contents are the same.

This edition consisted of 3,000 copies; bound in black cloth. Another edition as follows:

Annual report | of the | secretary of the interior | for the | fiscal year ending June 30, 1888. | In six volumes. | Volume IV. |

Washington: | government printing office. | 1889.

Collation and contents as in the 3,000 edition, described next above.

This edition consisted of 750 copies; bound in dark red cloth. Another edition as follows:

Ninth annual report | of tlie | United States geological survey | to the | secretary of the interior | 1887-'88 | by | J. W. Powell | director | [Survey design] |

Washington | government printing office | 1889

Library catalogue slips (sample), verso blank, 1 l.; advertisement of the publications of the survey, pp. i-iv; title as above, verso blank; half-title, "Ninth annual report of the director of the United States geological survey," p. iii, verso blank; contents, pp. v-viii; illustrations, pp. ix-xiii; letter of transmittal to the secretary, p. 1, verso blank; text, with half-titles, contents, etc., of individual papers, pp. 3-712; index, pp. 713-717. Royal 8°. Plates I-LXXXVIII; figs. 1-61. Contents as in the earlier editions.

This edition, ordered by concurrent resolution of the senate adopted by the house July 29, 1888, consisted of 15,500 copies; bound, as usual, in dark red cloth.

The ninth annual is sold by the secretary of the interior, under authority of a joint resolution approved March 3, 1887, at the price of \$1.50.

One hundred and ten copies of this report were divided into the separate papers composing it and the separates issued with the following titles:

SEPARATES FROM THE NINTH ANNUAL.

Ninth annual report | of the | United States geological survey | to the | secretary of the interior | 1887-'88 | by | J. W. Powell | director † [Survey design] |

Washington | government printing office | 1889

Paper cover with title as above; inner title same, verso blank; half-title, "Ninth annual report of the director of the United States geological survey," p. iii, verso blank; contents (of the whole volume), pp. v-viii; illustrations (of the whole volume), pp. ix-xiii, verso blank; letter of transmittal of the volume to the secretary, p. 1, verso blank; report of the director, pp. 3-46; half-title to administrative reports of chiefs, p. 47, verso blank; administrative reports of chiefs, pp. 49-199. Royal 8°. Plates I-VI. 110 copies.

SEPARATES FROM NINTH ANNUAL.

CONTENTS.

WARMAN.]

BEPORT OF THE DIRECTOR.

BRPORT OF THE DIRRTOR.	Page.
Letter of transmittal	
Progress in topographic work	
Progress in geologic work	
Atlantic coast division	
Division of Archean geology	
Lake Superior division	. 10
Glacial division	. 11
Appelachian division	. 12
Pacific coast division	. 13
California division	
Colorado division	
Yellowstone park division	
Correlation of formations.	
Division of volcanic geology	
Potomac division	
Montana division	
Progress in peleontologic work	
Tendency to specialize	
Vertebrate paleontology	
Invertebrate paleontology	
Cenozoic invertebrate fossils	
Fossil plants and fishes	
Fossil insects.	
Miscellaneous	
Mining statistics and technology	
Chemistry and physics	
Illustrations division	. 30
Division of library and documents	. 31
Necrology	
Ferdinand Vandiveer Hayden	
Roland Duer Irving	
James Stevenson	
Thomas Hampeon	. 44
ADMINISTRATIVE REPORTS.	
Report of Mr. Henry Ganuett	
Mr. R. S. Woodward	
Prof. N. S. Shaler.	
Prof. Raphael Pumpelly Mr. G. K. Gilbert.	
Mr. C. R. Van Hise.	
Prof. T. C. Chamberlin	
 Prof. S. F. Emmons. 	
Mr. Arnold Hague	
Capt. C. E. Dutton	
Mr. J. S. Diller	
. Mr. Geo. F. Becker	. 100
Mr. W J McGee	. 102
Mr. L. C. Johnson	
Mr. A. C. Peale	
Prof. O. C. Marsh	
Mr. C. D. Walcott	
Dr. C. A. White	
Mr. W. H. Dall	
Mr. Lester F. Ward	
Prof. J. S. Newberry Prof. W. M. Fontaine.	
Prof. Semuel H. Scudder	
Dr. David T. Day	
Prof. F. W. Clarke	
Mr. W. H. Holmes.	
Mr. C. C. Darwin	
Mr. John D. McChesney	
Bull. 1005	

.

. -

66 PUBLICATIONS OF THE U. S. GEOLOGICAL SURVEY. (BULL 100.

Department of the interior—U. S. geological survey | J. W. Powell, director | The Charleston earthquake | of | August 31, 1886 | by | capt. Clarence Edward Dutton | U. S. ordnance corps | Extract from the ninth annual report of the director, 1887-'88 | [Survey design] |-

Washington | government printing office | 1890

Paper cover with title as above; half-title, "The Charleston earthquake of August 31, 1886, by capt. Clarence Edward Dutton, U. S. ordnance corps," p. 203, verso blank; contents, p. 205, verso blank; illustrations, pp. 207-208; preface, pp. 209-211; text, pp. 212-109; appendix: list of localities furnishing reports, pp. 410-528. Royal 8°. Plates VII-XXXI; figs. 1-41. 110 copies.

CONTENTS.

Pa	age.
Preface	209
Accounts of the earthquake by persons who experienced it in Charleston: (1) Mr. Carl McKinley;	
(2) Dr. G. E. Manigault; (3) Mr. F. R. Fisher	212
General discussion of the effects of the carthquake. Detailed examination of these effects	248
Detailed study of the epicentral tracts	270
Computation of the depths of the fori	311
Summary view of the effects throughout the country at large	321
Discussion of the isoseismals, or lines of supposed equal intensity of the shocks	349
Discussion of the speed of propagation of the principal vibrations through the ground	355
On the nature and mechanism of wave motion through solid bodies	390

Department of the interior—U. S. geological survey | J. W. Powell, director | The geology | of | cape Ann, Massachusetts | by | Nathaniel Southgate Shaler | Extract from the ninth annual report of the director, 1887-'88 | [Survey design] |

Washington | government printing office | 1890

Paper cover with title as above; half-title, "The geology of cape Ann, Massachusetts, by Nathaniel Southgate Shaler," p. 529, verso blank; ³contents, p. 531, verso blank; illustrations, pp. 533-535, verso blank; letter of transmittal to the director, p. 537, verso blank; text, pp. 539-611. Royal 8³. Plates XXII-LXXVII; figs. 42-51. 110 copies.

CONTENTS.

n- ---

Letter of transmittal	
Nature and objects of report	
General geographic and geologic relations of the cape Ann district	················
General form of the cape Ann anticline	· · · · · · · · · · · · · · · · · · ·
Nature and distribution of drift deposits	
Shoved moraines	
Form of drift deposits	
Serpent kames	
Drumlins	· · · · · · · · · · · · · · · · · · ·
Composition and nature of glacial materials	
Decay of bowlders	
Amount of erosion during the glacial period	
Glacial scratches	
Carriage of erratics	
Post-glacial erosion on cape Ann	
Atmospheric erosion	
Marine erosion	
Sea beaches	
Effect of sea weeds on movement of pebbles	
Rate of wear of pebbles	
Decay of rocks in place	

SEPABATES FROM NINTH ANNUAL.

	Page.
Recent changes of level in cape Ann	. 567
Evidences of recent subsidence	
Evidences of recent elevation	. 569
Height of sea since glacial period	. 571
Dunes of cape Ann district	. 574
Marshes	
Physical structure of the bed rocks of cape Aan	. 576
Minerological character of rocks	. 579
Dikes of the cape Ann district	. 579
Distribution of dikes	. 580
Area occupied by dikes	. 583
Joint-planes of cape Ann district	. 583
List of dikes of cape Ann	. 589
Rifting of the quarried rocks	. 602
The general petrography of cape Ann	. 605
Influence of geological structure on health of district	. 610

Department of the interior—U. S. geological survey | J. W. Powell, director | The formation | of | travertine and siliceous sinter | by the | vegetation of hot springs | by | Walter Harvey Weed | Extract from the ninth annual report of the director, 1887–'88 | [Survey design] |

Washington | government printing office | 1890

Paper cover with title as above; half-title, "Formation of travertine and siliceous sinter by the vegetation of hot springs, by Walter Harvey Weed," p. 613, verso blank; contents, p. 615, verso blank; illustrations, p. 617, verso blank; text, pp. 619-676. Royal 8°. Plates LXXVIII-LXXXVII; figs. 52-56. 260 copies—110 regular separates and 150 extras ordered by the author.

CONTENTS.

	Tage.
Introduction	619
Plants as rock-builders	619
Vegetation of hot waters	620
Hot springs of the Yellowstone national park	628
Mammoth hot springs	628
Geological relations	629
Travertine deposits	629
The springs and their vegetation	630
General occurrence of the alge	
Effect of environment	633
Description of the vegetable growth	
Solubility of carbonate of lime	
Character of the hot spring waters	
Deposition of carbonate of lime	
Deposits of carbonate of lime due to plant life	642
Description of the deposits	
Weathering of the travertine	
Origin of siliceous sinter	
Upper Geveer basin of the Firehole river	
General description	
Character of the hot spring waters	654
Formation of siliceous sinter	
Algous vegetation of the hot waters	
Alge pools and channels	
Fibrous varieties of algous sinter	
Rate of deposition of siliceous sinter	
Microscopic evidence	667
Mona sinter	
Diatom beds	668
Nature of siliceous sinter	-
Siliceons sinters from New Zealand.	
Sommary	676

Dama

\$

÷

PUBLICATIONS OF THE U. S. GEOLOGICAL SURVEY. [BUIL. 100.

Department of the interior—U. S. geological survey | J. W. Powell, director | On the geology and physiography | of | a portion of northwestern Colorado and | adjacent parts of Utah and Wyoming | by | Charles A. White | Extract from the ninth annual report of the director, 1887-'88 | [Survey design] |

Washington | government printing office | 1890

68

Paper cover with title as above; half-title, "On the geology and physiography of a portion of northwestern Colorado and adjacent parts of Utah and Wyoming, by Charles A. White," p. 677. verso blank; contents, p. 679, verso blank; illustrations, p. 681, verso blank; text, pp. 683-712; index (to the whole volume), pp. 713-717. Royal 8°. Plate LXXXVIII; figs. 57-61. 110 copies.

CONTENTS.

CONTENTS.	-
	Page.
Topography of the district	
Geological formations	685
Archean rocks	686
Uinta sandstone	087
Carboniferous	688
Jura-Trias	688
Cretsceous	689
The Dakota group	689
The Colorado group	689
The Fox hills group	689
The Laramie group	690
Tertiary	690
The Wasatch group	600-
The Green river group	890
The Bridger group	🕬 🔿
The Brown's park group	69 🛳
Displacements	69
The Uinta fold	🐲 🚞
The Yampa plateau and other subordinate folds	6
Junction mountain upthrust	70-
Yampa mountain upthrust	70
Relation of the Uinta fold to other folds and to the Park range uplift	70
Canons traversing the upthrust and folds	7
The Uinta canons of the Green river	70
Yampa mountain cafion	7
Junction mountain cañon	7
Yampa cafion	
Concluding remarks	71
-	

TENTH ANNUAL REPORT, 1888-1889.

51st congress, | 1st session. | House of representatives. | Ex. doc. 1, | part 5. | Report | of the | secretary of the interior; | being part of | the message and documents | communicated to the | two houses of congress | at the | beginning of the first session of the fifty-first congress. | In five volumes. | Volume IV—in two parts. | Part 1 [-2]. | "Wowhing to us | grower printing office | 1800

Washington: | government printing office. | 1890.

Two parts, bound as two volumes. Part 1: paper cover with title as above; library catalogue slips (sample), verso blank, 1 l.; advertisement of the publications of the survey, pp. i-v, verso blank; title as above, verso blank; half-title, "Tenth annual report of the director of the United States geological survey, part I—geology," p. iii, verso blank; contents, pp. v-ix, verso blank; illustrations, pp. xi-xv, verso blank; letter of transmittal to the secretary, p. 1, verso blank; text, including half-titles, tables of contents, and lists of illustrations of individual papers, also plate designations and explanations, pp. 3-760; (there are no pp. 761, 762); errata, p. 763, verso WARMAN.]

blank; index, pp. 765-774. Plates I-XCVIII (I being a map in pocket); figs. 1-69. Part II: paper cover with title as above; inner title the same, verso blank; half-title, "Tenth annual report of the director of the United States geological survey, part II irrigation," p. iii, verso blank; contents, pp. v-vi; abstract, pp. vii-viii; text, pp. 1-119, verso blank; index, pp. 121-123. No illustrations. Royal 8°.

CONTENTS OF PART L.

Page.

Powell (J. W.), Report of the director
Chiefs of divisions, Administrative reports of
Shaler (N. S.), General account of the fresh-water morasses of the United States, with a de-
scription of the Dismal swamp district of Virginia and North Carolina
Irving (R. D.) and Van Hise (C. R.), The Penokee iron bearing series of Michigan and Wis-
consin
Walcott (C. D.), The fauna of the lower Cambrian or Olenellus zone

CONTENTS OF PART II.

betract of this report
igin of the irrigation survey
Letter from the secretary of the interior to the president pro tempore of the senate
Letter from the acting commissioner of the general land office to the secretary of the
interior
Letter from the director of the United States geological survey to the secretary of the
interior
Letter from the secretary of the interior to the president pro tempore of the senate
Letter from the director of the United States geological survey to the secretary of the
interior
Letter of the secretary of the interior to the president pro tempore of the senate
Letter from the director of the United States geological survey to the secretary of the
interior
eliminary report on the organisation and prosecution of the survey of the arid lands for pur-
poses of irrigation
Topographic work
Work in Nevada
Work in Colorado
Work in New Mexico.
Hydraulie work
Segregation work
Reservoir sites
Irrigable lands
Appropriation of reservoir sites
Disposal of irrigable lands
arpose of the survey
an of the survey
Details of the plan of operations
Topographic operations
Montana
Colorado
New Mexico
Idaho
Nevada and California
Hydraulie work
Ragineering survey
Upper Missouri division
Colorado division
New Mexico division
Ideho division
Labortan division
California division
Recapitulation
structions
reas surveyed
mervoir sites selected
port of Prof. A. H. Thompson
Time and location of work
General organization and personnel
a contract of Contraction of the Lord and the second

70	PUBLICATIONS OF THE U. S. GEOLOGICAL SURVEY.	I. 100.
Report	t of Prof. A. H. Thompson-continued.	Page.
	tailed report by divisions	. 66
	California and Nevada	. 66
	Colorado	. 68
	Montana	. 71
	New Mexico	. 72
Fi	eld methods	. 74
	Character of work	. 74
	Methods of control	. 74
	Horizontal control	. 74
	Vertical control	. 75
	Control of representation	. 76
Of	ice work	. 76
	Organization	. 76
	California and Nevada	. 76
	Colorado	. 77
	Montana	. 77
	New Mexico	. 77
Report	of Capt. C. E. Dutton	. 28
	drographic work	
•	Stream gauging	
	Measurement of river flow	
	Meteorology	. 84
	Evaporation	. 85
	Suspended matter	85
	. Topography of river channel	
	Arkansas river	
	Rio Grande	. 87
	Gila and Salt rivers.	. 87
	Truckee and Carson rivers	. 87
	Hydrographie work in Utah	. 88
	Snake river	
	Yellowstone and upper Missouri	
Ge	neral remarks on hydrographic work	
	Montana division.	
	Arkansas division	
	Rio Grande division	
	California division	
	Lahontan division, in Nevada	
	Snake river division	
Expen	ditures	

(A preliminary report of the director of the geological survey, on "the organization and prosecution of the survey of the arid lands for purposes of irrigation," was transmitted to the secretary of the interior December 31, 1888, and by the secretary transmitted to the president pro tempore of the senate January 2, 1889, to be laid before congress. It was printed as senate ex. doc. no. 43, 50th congress, 2d session; 12 pp. 8°; and it is reprinted on pp. 16-29 of part 11 of the tenth annual.)

Classification of expenditures

Abstract of disbursements

Index.....

108

108

121

This edition consisted of 1,734 copies, the "usual number," about 600 in paper covers, as described, the balance printed later and bound in sheep, in which form they constitute vol. 14 (in two parts) of the "Executive documents of the house of representatives for the first session of the fifty-first congress."

Another edition as follows:

Report | of the | secretary of the interior; | being part of | the message and documents | communicated to the | two houses of congress | at the | beginning of the first session of the fifty-first congress. | In five volumes. | Volume IV—in two parts. | Part 1 [-2]. |

Washington: | government printing office. | 1890.

WARMAN.]

The two parts collate as in the unbound quots of the previous edition, except that there are no paper covers, and their contents are the same.

This edition consisted of 3,000 copies; bound in black cloth. Another edition as follows:

Report | of the | secretary of the interior | for the | fiscal year ending June 30, 1889. | In five volumes. | Volume IV—in two parts. | Part 1 [-2]. |

Washington: | government printing office. | 1890.

Two parts, bound as two volumes. Part I: title as above, verso blank; half-title, contents, and remainder of volume as described under previous editions. Part II: title as above, verso blank; half-title, contents, and remainder of volume as described under previous editions.

This edition consisted of 750 copies; bound in dark red cloth. Another edition as follows:

Tenth annual report | of the | United States geological survey | to the | secretary of the interior | 1888–'89 | by | J. W. Powell | director | Part I—geology [—II—irrigation] | [Survey design] |

Washington | government printing office | 1890

Two parts, bound as two volumes. Part 1: Sample library catalogue slips, verso blank, 1 l.; advertisement of the publications of the survey, pp. i-v, verso blank; title as above, verso blank; half title, "Tenth annual report of the director of the United States geological survey, part I—geology," p. iii, verso blank; contents, **pp. v-ix**, verso blank; illustrations, pp. xi-xv, verso blank; letter of transmittal by the director to the secretary of the interior, p. 1, verso blank; text, including halftitles, contents, etc., of individual papers, pp. 3-760; errata, p. 763 [sic], verso blank; index, pp. 765-774. Plates I-xCVIII (I being a map in pocket); figs. 1-69. Part II: title as above, verso blank; half title, "Tenth annual report of the director of the United States geological survey, part II—irrigation," p. iii, verso blank; contents, pp. v-vi; abstract of this the first irrigation annual report, pp. vii-viii; text, **pp.** 1-119; index, pp. 121-123. No illustrations. Royal 8°. Contents as in the earlier editions.

There were published of this edition, under resolution of the house concurred in by the senate March 13, 1890, 15,500 copies; bound, as usual, in dark red cloth.

Part II (irrigation), being small and not illustrated, and needed for the immediate information and use of congress, was put in type and a few hundred copies delivered to the survey some months in advance of the main portion of the edition. These were in paper covers, the main title being repeated on the front cover.

The tenth annual is sold by the secretary of the interior, under authority of a joint resolution approved March 3, 1887, at the price of \$2.80 for both parts.

One hundred and ten copies of part I of this report were divided into the separate papers composing it, and the separates issued with the following titles:

SEPARATES FROM THE TENTH ANNUAL.

Tenth annual report | of the | United States geological survey | to the | secretary of the interior | 1888–'89 | by | J. W. Powell | director | Part I—geology | [Survey design] |

Washington | government printing office | 1890

Paper cover with title as above; inner title the same, verso blank; half-title, "Tenth annual report of the director of the United States geological survey, part I-geology," p. iii, verso blank; contents (of the whole volume), pp. v-ix, verso PUBLICATIONS OF THE U. S. GEOLOGICAL SURVEY. [SULL 100.

blank; illustrations (of the whole volume), pp. xi-xv, verso blank; letter of transmittal of the volume to the secretary, p. 1, verso blank; report of the director, pp. 3-80; half-title to administrative reports of chiefs, p. 81, verso blank; administrative reports of chiefs, pp. 83-252. Royal 8°. 110 copies.

CONTENTS.

REPORT OF THE DIRECTOR.

Page.

_

Changes in organization 3 Progress of topographic work 5 Progress in geologic work 10 Work in geologic work 10 Work in a Arbean geology 12 Work in the Atlantic coast 14 Work in the Atlantic coast 16 Work in the Atlantic coast 16 Work in the lake Superior division 16 Work in glacial geology 21 Work in Montana 22 Work in Vellowstone park 33 Work in Colorato 55 Work of the Coascale division 39 Progress in paleontologic work 33 Work of the Potomac division 39 Progress in paleontologic work 33 Work in Paleoscic invertebrate paleontology 38 Work in Paleoscic invertebrate paleontology 39 Work in Infereozio invertebrate paleontology 30 Work in Infereozio invertebrate paleontology 39 Work in Celosoic invertebrate paleontology 30 Work in Mescoio invertebrate paleontology 30 Work in the division of illustrations 41 Work in hetenstry and p	Letter of transmittal	1
Progress in geologic work 10 Work in geologic correlation 10 Work on the Atlantic coast 12 Work on the Atlantic coast 14 Work in the lake Superior division 16 Work in the lake Superior division 16 Work in the lake Superior division 16 Work in glacial geology 21 Work in glacial geology 21 Work in Colorado 25 Work of the Coascale division 27 Work of the Coascale division 28 Work of the Potomac division 29 Progress in paleontologic work 23 Work on vertebrate fossils 33 Work in Mesozoic invertebrate paleontology 36 Work in Mesozoic invertebrate paleontology 36 Work in Cosoli invertebrate paleontology 39 Work in Cosoli invertebrate paleontology 36 Work in Cosoli invertebrate paleontology 36 Work in Cosoli invertebrate paleontology 30 Work in Cosoli invertebrate paleontology 40 Work in Cosoli invertebrate paleontology 40 Work in Cosoli invertebrate paleontology 41 <td>Changes in organization</td> <td>3</td>	Changes in organization	3
Work in geologic correlation 10 Work in Archean geology 12 Work on the Atlantic coast 14 Work in the Applachian region 16 Work in the lake Superior division 19 Work in the lake Superior division 19 Work in Montana 22 Work in Velowstone park 33 Work in Colorado. 55 Work of the Potomac division 39 Progress in paleontologic work 33 Work in paleobotany 36 Work in Caloosic invertebrate paleontology 36 Work in Cossil insects 37 Work in Cossil insects 40 Progress in accessory work 41 Work in Cossil insects 41 Work in Cossil insects 41 Work in chemistry and physics 42 Processes 43 Rocks in general 44 Vork in mathematics 54 Publications 55 Work in the division of illustrations 55 Work in mathematics 54 Publications 55 Conventional aymbols f	Progress of topographic work	5
Work in Archean geology 12 Work on the Atlantic coast 14 Work in the Apalachian region 16 Work in the lake Superior division 19 Work in Montana 22 Work in Colorado. 55 Work of the Datomac division 26 Work of the Potomac division 28 Work of the Potomac division 29 Progress in paleontologic work 23 Work in Paleosoic invertebrate paleontology 38 Work in Mesozoic invertebrate paleontology 39 Work in Mesozoic invertebrate paleontology 39 Work in Mesozoic invertebrate paleontology 39 Work in Mesozoic invertebrate paleontology 40 Work in Mesozoic invertebrate paleontology 40 Work in the elemistry and physics 41 Work in petrography 42 Processes 43 Rocks in general 44 Volcanic rocks 45 Metamorphic rocks		10
Work on the Atlantic coast. 14 Work in the Appalachian region 16 Work in the lake Superior division 19 Work in the lake Superior division 19 Work in Mentana 22 Work in Yellowstone park 23 Work in Colorado. 25 Work in Colorado. 25 Work of the Cascale division 26 Work of the Potomac division 29 Progress in paleontologic work 23 Work in Paleosoic invertebrate paleontology 28 Work in Mecozoic invertebrate paleontology 28 Work in Canzole invertebrate paleontology 28 Work in Mecozoic invertebrate paleontology 29 Work in Canzole invertebrate paleontology 29 Work in in Sciencestry work 41 Work in heensels 41 Work in petrography 42 Processes 43 Rocks in general 44 Volcanic rocks 45 Medimentality rocks 55 Work in mathematics 54 Publications 55 Work in the division of illustrations		10
Work in the Appalachian region 16 Work in the lake Superior division 19 Work in glacial geology 21 Work in Montana 22 Work in Colorado 25 Work in Colorado 25 Work in Colorado 27 Work of the Cascade division 29 Progress in paleontologic work 23 Work in paleobotany 36 Work in Calorado cluster paleontology 38 Work in Calozade division 29 Progress in paleontologic work 33 Work in Paleosoic invertebrate paleontology 38 Work in Cancaoic invertebrate paleontology 38 Work in Cancaoic invertebrate paleontology 39 Work in chemistry and physics 40 Work in petrography 42 Proceases 41 Work in general 42 Volcanic rocks 45 Metamorphic rocks 45 Merk in thematics 55 Work in the division of illustrations 55 Work in the division of illustrations 55 Work in the division of for ceologic maps		12
Work in the lake Superior division19Work in glacial geology21Work in Montana22Work in Montana22Work in Colorado33Work in California37Work of the Cascade division38Work of the Potomac division39Progress in paleontologic work33Work in Paleoxotic invertebrate paleontology36Work in Paleoxotic invertebrate paleontology38Work in Mecozoic invertebrate paleontology39Work in Canozoic invertebrate paleontology30Work in Caccesory work40Progress in accessory work41Work in petrography42Processes43Rovis in general44Volcanic rocks55Mork in methody56Work in the division of fillustrations56Work in the division of lilustrations56Work in the division of fillustrations56Work of the library56Conference on map publication56The work of the conference56Conference.56Conventional symbols for geologic sections57Work in the division of geologic sections57<	Work on the Atlantic coast	
Work in glacial geology21Work in Montana22Work in Montana23Work in Colorado.25Work in California27Work of the Cascade division.28Work of the Patomac division29Progress in paleontologic work23Work in paleobotany.36Work in Cascade invertebrate paleontology38Work in Paleosoic invertebrate paleontology36Work in Cascade invertebrate paleontology36Work in Mesozoic invertebrate paleontology36Work in Mesozoic invertebrate paleontology36Work in Mesozoic invertebrate paleontology36Work in Detography40Work in petrography.41Work in petrography.41Work in general.42Processes43Rocks in general.44Volcanic rocks45Metamorphic rocks49Sedimentary rocks54Publications55Work in the division of illustrations55Work in the division of illustrations56The occasion for the conference.56The work of the conference.56Th		16
Work in Montana 22 Work in Yellowstone park 23 Work in Colorado. 25 Work in Colorado. 25 Work of the Cascale division 29 Progress in paleontologic work 23 Work of the Potomac division 29 Progress in paleontologic work 23 Work on vertebrate fossila 33 Work in Paleosoic invertebrate paleontology 36 Work in Cenozoic invertebrate paleontology 39 Work in Cenozoic invertebrate paleontology 30 Work in no fossil insecta 40 Progress in accessory work 41 Work in theoration physics 41 Work in the pereral 42 Processes 43 Rocks in general 44 Volcanic rocks 45 Sedimentary rocks 54 Publications 55 Work in the division of illustrations 56 Work in the division of illustrations 56 Work in the division of illustrations 56 Work in the ofference. 56 The work of the conference. 56		19
Work in Yellowstone park33Work in Colorado.35Work in California37Work of the Potomac division38Work of the Potomac division39Progress in paleontologic work33Work in vertebrate fossila33Work in Paleobotany36Work in Baleobotany36Work in Cancel invertebrate paleontology38Work in Cancel invertebrate paleontology39Work in Mesozoic invertebrate paleontology39Work in Mesozoic invertebrate paleontology39Work in Cancessory work40Progress in accessory work41Work in chemistry and physics41Work in general44Volcanic rocks45Metamorphic rocks45Mork in mining statistics and technology51Work in the division of illustrations55Work in the division of illustrations56Work in the division of illustrations56Conference on map publication56The work of the conference.56Chroular letter56Conventional symbols for geologic sections77Diabursements57Work industrational symbols for geologic sections77Work industrational symbols for geologic sections77Work industrational symbols for geologic sections78Work industrational symbols for geologic sections78Work industrational symbols for geologic sections78Work industrational symbols for geologic sections		21
Work in Colorado. 25 Work in California 27 Work of the Cascade division. 28 Work of the Potomac division 29 Progress in paleontologic work 23 Work on vertebrate fossils 33 Work in paleobotany. 36 Work in Paleosoic invertebrate paleontology 38 Work in Cenozoic invertebrate paleontology 39 Work in Cenozoic invertebrate paleontology 39 Work in Cenozoic invertebrate paleontology 39 Work in Cenozoic invertebrate paleontology 30 Work in cenozoic invertebrate paleontology 40 Work in chemistry and physics 41 Work in chemistry and physics 41 Work in general 42 Processes 43 Rocks in general 44 Volcanic rocks 49 Sedimentary rocks 54 Work in mathematics 54 Publications 55	Work in Montana	
Work in Colorado. 25 Work in California 27 Work of the Cascade division. 28 Work of the Potomac division 29 Progress in paleontologic work 23 Work on vertebrate fossils 33 Work in paleobotany. 36 Work in Paleosoic invertebrate paleontology 38 Work in Cenozoic invertebrate paleontology 39 Work in Cenozoic invertebrate paleontology 39 Work in Cenozoic invertebrate paleontology 39 Work in Cenozoic invertebrate paleontology 30 Work in cenozoic invertebrate paleontology 40 Work in chemistry and physics 41 Work in chemistry and physics 41 Work in general 42 Processes 43 Rocks in general 44 Volcanic rocks 49 Sedimentary rocks 54 Work in mathematics 54 Publications 55	Work in Yellowstone park	23
Work of the Cascade division 28 Work of the Potomac division 29 Progress in paleontologic work 33 Work in vertebrate fossils 33 Work in paleobotany 36 Work in Paleosoic invertebrate paleontology 38 Work in Cencolic invertebrate paleontology 39 Work in Cencolic invertebrate paleontology 39 Work in Cencolic invertebrate paleontology 40 Progress in accessory work 41 Work in petrography 42 Processes 43 Rocks in general 44 Volcanic rocks 49 Sedimentary rocks 49 Work in maining statistics and technology 52 Work in the division of illustrations 55 Work in the division of illustrations 55 Work in the division of illustrations 56 Conference on map publication 56 The work of the conference 56 Circular letter 56 The work of the conference 56 Conventional symbols for geologic maps 57 Work in publication 57	Work in Colorado	
Work of the Potomac division 99 Progress in paleontologic work 33 Work on vertebrate fossils 33 Work in paleobotany 36 Work in Paleosoic invertebrate paleontology 39 Work in Absocic invertebrate paleontology 39 Work in Cenozoic invertebrate paleontology 39 Work in Cenozoic invertebrate paleontology 39 Work in Cenozoic invertebrate paleontology 40 Work on fossil insects 40 Progress in accessory work 41 Work in chemistry and physics 41 Work in petrography 42 Processes 43 Rocks in general 43 Volcauic rocks 45 Metamorphic rocks 45 Metamorphic rocks 51 Work in mathematics 52 Work in mathematics 53 Work in the division of illustrations 55 Work in the division of illustrations 55 Work in the division of illustrations 56 Conference on map publication 56 The work of the conference 56 Cont		27
Progress in paleontologic work 33 Work on vertebrate fossils 33 Work in paleobotany 36 Work in Paleobotic invertebrate paleontology 38 Work in Mesozoic invertebrate paleontology 39 Work in Chenozoic invertebrate paleontology 39 Work in Chenozoic invertebrate paleontology 40 Work in Chenozoic invertebrate paleontology 40 Work in chemistry and physics 40 Processes 41 Work in petrography 42 Processes 43 Rocks in general 44 Volcanic rocks 45 Metamorphic rocks 45 Mork in mining statistics and technology 52 Work in maining statistics and technology 52 Work in maining statistics and technology 52 Work in the division of illustrations 55 Work in the division of illustrations 56 Conference on map publication 56 The occasion for the conference. 56 Conventional symbols for geologic maps 67 The illustrative plates. 77 Diabursements		28
Work on vertebrate fossils 33 Work in paleobotany 36 Work in Paleosoic invertebrate paleontology 38 Work in Mesozoic invertebrate paleontology 39 Work in Concole invertebrate paleontology 39 Work in Concole invertebrate paleontology 40 Progress in accessory work 41 Work in chemistry and physics 41 Work in percography 42 Processes 43 Rocks in general 44 Volcanic rocks 45 Metamorphic rocks 45 Metamorphic rocks 51 Work in mathematics 52 Work in mathematics 54 Publications 55 Work of the library 56 Conference on map publication 56 The work of the conference 56 Circular letter 56 The work of the conference 56 Unit of publication 53 Nomenclature 53 Conventional symbols for geologic maps 76 The illustrative plates 77 Diabursements	Work of the Potomac division	- 29
Work in paleobotany36Work in Paleosoic invertebrate paleontology38Work in Meeozoic invertebrate paleontology39Work in Cenozoic invertebrate paleontology40Work in Cenozoic invertebrate paleontology40Work on fossil insects40Progress in accessory work41Work in chemistry and physics41Work in petrography42Processes43Rocks in general44Volcanic rocks45Metamorphic rocks49Sedimentary rocks51Work in mathematics54Publications55Work of the library56Conference on map publication56The occasion for the conference56Circular letter56The work of the conference56Conventional symbols for geologic maps77Disbursements57Disbursements59Work in a symbols for geologic sections78Conventional symbols for geologic sections78Conventional symbols for geologic sections78Conventional symbols for geologic sections78Conventional symbols for geologic sections78Weak in the plates78Conventional symbols for geologic sections78Conventional symbols for geologic sections78Weak in the plates78Conventional symbols for geologic sections78Weak in the plates78Weak in the plates78Work in t	Progress in paleontologic work	33
Work in Paleosoic invertebrate paleontology 38 Work in Mesozoic invertebrate paleontology 39 Work in Cenozoic invertebrate paleontology 40 Work in Cenozoic invertebrate paleontology 40 Work in Cenozoic invertebrate paleontology 40 Progress in accessory work 41 Work in chemistry and physics 41 Work in petrography 42 Processes 43 Rocks in general 44 Volcanic rocks 45 Metamorphic rocks 45 Work in mathematics 51 Work in the division of illustrations 55 Work in the division of illustrations 56 Conference on map publication 56 The work of the conference. 56 Circular letter 56 The work of the conference. 56 Unit of publication 56 The work of the conference. 56 The work of the conference. 57 Work in of publication 56 The work of the conference. 56 Conventional symbols for geologic maps. 77 <	Work on vertebrate fossils	33
Work in Mesozoic invertebrate paleontology 39 Work in Cenozoic invertebrate paleontology 40 Work on fossil insects 40 Progress in accessory work 41 Work in chemistry and physics 41 Work in petrography 42 Processes 43 Rocks in general 44 Volcanic rocks 45 Metamorphic rocks 45 Sedimentary rocks 45 Work in mathematics 51 Work in the division of illustrations 55 Work in the division of illustrations 56 Conference on map publication 56 The occasion for the conference. 56 Circular letter 56 The over of the conference. 56 Unit of publication 56 The work of the conference. 56 Conventional symbols for geologic maps. 77 Disbursements. 50		36
Work in Mesozoic invertebrate paleontology 39 Work in Cenozoic invertebrate paleontology 40 Work on fossil insects 40 Progress in accessory work 41 Work in chemistry and physics 41 Work in petrography 42 Processes 43 Rocks in general 44 Volcanic rocks 45 Metamorphic rocks 45 Sedimentary rocks 45 Work in mathematics 51 Work in the division of illustrations 55 Work in the division of illustrations 56 Conference on map publication 56 The occasion for the conference. 56 Circular letter 56 The over of the conference. 56 Unit of publication 56 The work of the conference. 56 Conventional symbols for geologic maps. 77 Disbursements. 50	Work in Paleozoic invertebrate paleontology	38
Work on fossil insects. 40 Progress in accessory work 41 Work in chemistry and physics. 41 Work in petrography. 42 Processes 43 Rocks in general 44 Volcanic rocks 45 Metamorphic rocks 45 Sedimentary rocks 49 Sedimentary rocks 51 Work in maining statistics and technology 52 Work in mathematics 54 Publications 55 Work of the library 56 Conference on map publication 56 The work of the conference. 56 Circular letter 56 The work of the conference. 56 Unit of publication 56 The work of the conference. 56 The work of the conference. 56 Conventional symbols for geologic maps. 67 The illustrative plates. 77 Disbursements. 89	Work in Mesozoic invertebrate paleontology	39
Work on fossil insects. 40 Progress in accessory work 41 Work in chemistry and physics. 41 Work in petrography. 42 Processes 43 Rocks in general 44 Volcanic rocks 45 Metamorphic rocks 45 Sedimentary rocks 49 Sedimentary rocks 51 Work in maining statistics and technology 52 Work in mathematics 54 Publications 55 Work of the library 56 Conference on map publication 56 The work of the conference. 56 Circular letter 56 The work of the conference. 56 Unit of publication 56 The work of the conference. 56 The work of the conference. 56 Conventional symbols for geologic maps. 67 The illustrative plates. 77 Disbursements. 89	Work in Cenozoic invertebrate paleontology	40
Work in chemistry and physics 41 Work in petrography. 42 Processes 43 Rocks in general 44 Volcanic rocks 45 Metamorphic rocks 45 Sedimentary rocks 49 Sedimentary rocks 51 Work in maining statistics and technology 52 Work in mathematics 54 Publications 55 Work in the division of illustrations 55 Work of the library 56 Conference on map publication 56 The work of the conference. 56 Circular letter 56 The work of the conference. 56 Unit of publication 63 Nomenclature. 63 Conventional symbols for geologic maps. 76 Conventional symbols for geologic sections. 77 Disbursements. 89	Work on fossil insects	
Work in chemistry and physics 41 Work in petrography. 42 Processes 43 Rocks in general 44 Volcanic rocks 45 Metamorphic rocks 45 Sedimentary rocks 49 Sedimentary rocks 51 Work in maining statistics and technology 52 Work in mathematics 54 Publications 55 Work in the division of illustrations 55 Work of the library 56 Conference on map publication 56 The work of the conference. 56 Circular letter 56 The work of the conference. 56 Unit of publication 63 Nomenclature. 63 Conventional symbols for geologic maps. 76 Conventional symbols for geologic sections. 77 Disbursements. 89	Progress in accessory work	41
Processes 43 Rocks in general 44 Volcanic rocks 45 Metamorphic rocks 49 Sedimentary rocks 51 Work in mining statistics and technology 52 Work in mathematics 54 Publications 55 Work of the division of illustrations 55 Work of the library 56 Conference on map publication 56 The occasion for the conference. 56 Circular letter 56 The work of the conference. 56 Unit of publication 56 Nomenclature. 63 Conventional symbols for geologic maps. 67 The illustrative plates. 77 Disbursements. 89	Work in chemistry and physics	41
Rocks in general. 44 Volcanic rocks. 45 Metamorphic rocks. 49 Sedimentary rocks. 51 Work in mining statistics and technology. 52 Work in mathematics. 54 Publications. 55 Work of the library. 56 Conference on map publication. 56 The occasion for the conference. 56 Clircular letter. 56 The work of the conference. 56 Unit of publication. 56 Nomenclature. 63 Conventional symbols for geologic maps. 67 The illustrative plates. 76 Conventional symbols for geologic sections. 40 Substrative sections. 40	Work in petrography	42
Volcanic rocks 45 Metamorphic rocks 49 Sedimentary rocks 51 Work in mining statistics and technology 52 Work in mathematics 54 Publications 55 Work in the division of illustrations 55 Work of the library 56 Conference on map publication 56 Circular letter 56 Circular letter 56 The work of the conference. 56 Unit of publication 63 Nomenclature. 63 Conventional symbols for geologic maps. 76 Conventional symbols for geologic sections. 77 Disbursements. 80		43
Metamorphic rocks 49 Sedimentary rocks 51 Work in mining statistics and technology 52 Work in mathematics 54 Publications 55 Work in the division of illustrations 55 Work of the library 56 Conference on map publication 56 Circular letter 56 The work of the conference. 56 Circular letter 56 The work of the conference. 62 Unit of publication 63 Nomenclature. 63 Conventional symbols for geologic maps. 76 Conventional symbols for geologic sections. 77 Disbursements. 80	Rocks in general	44
Sedimentary rocks 51 Work in maining statistics and technology 52 Work in mathematics 54 Publications 55 Work in the division of illustrations 55 Work in the division of illustrations 55 Work of the library 56 Conference on map publication 56 The occasion for the conference. 56 Circular letter 56 The work of the eonference. 56 Unit of publication 63 Nomenclature. 63 Conventional symbols for geologic maps 76 Conventional symbols for geologic sections 77 Disbursements 80		
Sedimentary rocks 51 Work in maining statistics and technology 52 Work in mathematics 54 Publications 55 Work in the division of illustrations 55 Work in the division of illustrations 55 Work of the library 56 Conference on map publication 56 The occasion for the conference. 56 Circular letter 56 The work of the eonference. 56 Unit of publication 63 Nomenclature. 63 Conventional symbols for geologic maps 76 Conventional symbols for geologic sections 77 Disbursements 80	Metamorphic rocks	49
Work in mathematics 54 Publications 55 Work in the division of illustrations 55 Work of the library 56 Conference on map publication 56 The occasion for the conference 56 Circular letter 56 The work of the conference 56 Unit of publication 62 Unit of publication 63 Nomenclature 63 Conventional symbols for geologic maps 76 Conventional symbols for geologic sections 77 Disbursements 89	Sedimentary rocks	51
Publications 55 Work in the division of illustrations 55 Work of the library 56 Conference on map publication 56 The occasion for the conference. 56 Circular letter 56 The work of the conference. 56 Unit of publication 62 Unit of publication 63 Nomenclature. 63 Conventional symbols for geologic maps. 76 Conventional symbols for geologic sections. 77 Disbursements. 89	Work in mining statistics and technology	. 52
Work in the division of illustrations 55 Work of the library 56 Conference on map publication 56 The occasion for the conference. 56 Circular letter 56 The work of the conference. 56 Unit of publication 63 Nomenclature. 63 Conventional symbols for geologic maps. 67 The tillustrative plates. 76 Conventional symbols for geologic sections. 77 Disbursements. 89	Work in mathematics	54
Work in the division of illustrations 55 Work of the library 56 Conference on map publication 56 The occasion for the conference. 56 Circular letter 56 The work of the conference. 56 Unit of publication 63 Nomenclature. 63 Conventional symbols for geologic maps. 67 The tillustrative plates. 76 Conventional symbols for geologic sections. 77 Disbursements. 89	Publications	55
Conference on map publication 56 The occasion for the conference. 56 Circular letter 56 The work of the conference. 56 Unit of publication 62 Unit of publication 63 Nomenclature. 63 Conventional symbols for geologic maps. 67 The illustrative plates. 76 Conventional symbols for geologic sections. 90		55
The occasion for the conference. 56 Circular letter 58 The work of the conference. 62 Unit of publication. 63 Nomenclature. 63 Conventional symbols for geologic maps. 67 The illustrative plates. 76 Conventional symbols for geologic sections. 77 Disbursements. 89		56
Circular letter 58 The work of the conference. 62 Unit of publication. 63 Nomenclature. 63 Conventional symbols for geologic maps. 67 The illustrative plates. 76 Conventional symbols for geologic sections. 77 Disbursements. 89	Conference on map publication	56
The work of the conference. 62 Unit of publication. 63 Nomenclature. 63 Conventional symbols for geologic maps. 67 The illustrative plates. 76 Conventional symbols for geologic sections. 77 Disbursements. 89	The occasion for the conference	56
Unit of publication	Circular letter	58
Nomenclature	The work of the conference	62
Conventional symbols for geologic maps		
The illustrative plates		
Conventional symbols for geologic sections		
Conventional symbols for geologic sections	The illustrative plates	76
	Disbursements	80
Financial statement	Financial statement	80

ADMINISTRATIVE REPORTS.

Report of Mr. Honry Gannett	83
Mr. R. S. Woodward	106
Mr. G. K. Gilbert	108
Mr. Raphael Pumpelly	114
Prof. N. S. Shaler	117
Mr. Bailey Willis	119
Prof. C. R. Van Hise	123
Dr. T. C. Chamberlin	128
Dr. A. C. Peale	130

72

.

SEPARATES FROM TENTH ANNUAL.

ADMINISTRATIVE REPORTS—continued.	Page.
Report of Mr. Arnold Hague	132
Mr. S. F. Emmons	137
Mr. George F. Becker	141
Mr. J. S. Diller	
Mr. W J McGee	
Prof. O. C. Marsh	
Mr. Charles D. Walcott	160
Dr. C. A. White	
Dr. W. H. Dall	166
Mr. Loster F. Ward.	
Prof. S. H. Scudder	176
Prof. F. W. Clarke	177
Dr. D. T. Day	
Mr. W. A. Croffut.	
Mr. W. H. Holmes	
Mr. Charles C. Darwin	
Mr. John D. McChesney.	

Department of the interior—U. S. geological survey | J. W. Powell, director | General account | of the | fresh-water morasses of the United States | with a description of | the Dismal swamp district of Virginia | and North Carolina | by | Nathaniel Southgate Shaler | Extract from the tenth annual report of the director, 1888–'89 | [Survéy design] | Washington | generated priviling a cfice | 1800

Washington | government printing office | 1890

Paper cover with title as above; half-title, "General account of the fresh-water morasses of the United States, with a description of the Dismal swamp district of Virginia and North Carolina, by Nathaniel Southgate Shaler," p. 255, verso blank; contents, p. 257, verso blank; illustrations, pp. 259-260; text, pp. 261-339. Royal 8°. Plates VI-XIX; figs. 2-38. 110 copies.

- CONTENTS.	Page.
Inundated lands	261
Prefatory note	261
Classification of swamps	261
Classification of inundated lands based on physical characters	263
Table of classification of inundated lands	204
Delta swamps	271
Classification of inundated lands based on the character of the vegetation	282
Effect of certain plants on the formation of morasses	291
Mangrove swamps	291
The effect of glacial action in perturbing drainage	295
Economic uses of morasses	
Area of inundated lands in the United States which are winnable to agricultural uses	310
List of approximate areas of inundated lands in the several states	311
Description of the Dismal swamp district of Virginia and North Carolina	313
General character of the beds below the level of the Dismal swamp	
List of fossils found in beds exposed near Suffolk, Va	
Topography of the Dismal swamp	
General character of the vegetation in the Dismal swamp	
The Nansemond bench or elevated sea margin	
liffect of recent changes in the continental level on the Dismal swamp district	
Animal life of the Dismal swamp	
Method of draining the Dismal swamp	
Healthfulness of the Dismal swamp district	338

Department of the interior—U. S. geological survey | J. W. Powell, director | The | Penokee iron-bearing series | of | Michigan and Wisconsin | by | Roland Duer Irving | and | Charles Richard Van Hise | Extract from the tenth annual report of the director, 1888-'89 | [Survey design] |

Washington | government printing office | 1890

[BULL.100. PUBLICATIONS OF THE U.S. GEOLOGICAL SUBVEY.

Paper cover with title as above; half-title, "The Penokee iron-bearing series of Michigan and Wisconsin, by Roland Duer Irving and Charles Richard Van Hise," p. 341, verso blank; contents, p. 343, verso blank; illustrations, pp. 345-346; text, pp. 347-464; half-title, "Plates," p. 465, verso blank; explanations of plates, pp. 468, 470, 472, and consecutive even pages (versos) to and including p. 506, the recto in each case containing the word "Plate" and its number as a half-title; "Plate XLII," p. 507, verso blank (being a map and requiring no separate explanation). Royal 8°. Plates xx-xLII; figs. 39-43. 110 copies.

CONTENTS.

	age.
Introduction	347
Geological explorations and literature	351
The southern complex	353
The chorty linestone member	365
The quartz slate member	370
The iron-bearing member	380
Details	380
Origin of the rocks of the iron-bearing member	393
The Animikie iron-bearing series	402
The iron ores	409
The upper slate member	423
Details	423
Origin of the upper slate rocks	429
Braptives	436
The eastern area	439
General geology	445
Flexures and faults	445
Structure	445
Correlation	458

Department of the interior-U. S. geological survey | J. W. Powell, director | The | fauna of the lower Cambrian | or | Olenellus zone | by | Charles Doolittle Walcott | Extract from the tenth annual report of the director, 1888-'89 | [Survey design] |

Washington | government printing office | 1890

Paper cover with title as above; half-title, "The fauna of the lower Cambrian or Olenellus zone, by Charles D. Walcott," p. 509, verso blank; contents, pp. 511-512; illustrations, pp. 513-514; text, pp. 515-658; half-title, "Plates," p. 659, verso blank; explanations of plates, pp. 662, 664, 666, and consecutive even pages (versos) to and including p. 760, the recto in each case containing the word "Plate," and its number as a half-title; errata (for the whole volume), p. 763, verso blank; index (for the whole volume), pp. 765-774. Royal 8°. Plates XLIII-XCVIII; figs. 44-69. 110 copies.

CONTENTS.

Page.

I. Definition of title	515
II. Scope of paper	< 515
III. List, by authors, of books and papers	516
Chronologic arrangement of the preceding list by authors	523
IV. Historical review	524
North America.	524
Geologic investigation	524
Newfoundland	528
New Brunswick.	529
Vermout	531
New York and Massachusetts	534
Appalachian area south of New York	536
Massachusetta	537
Rocky mountain province	537
Paleontologic investigation	538
	545

74

WARMAN.] SEPARATES FROM TENTH ANNUAL.

Typical locality of Cambrian group. 5 Table showing classification of Paleoxolo and subjectut strita. 5 Base of the Olenelhus zons. 5 Eureks section of Nevada. 5 Wasatch section of Jithis Columbia. 5 Grand calou section of Arizons. 5 Katern Nev Tork section. 5 Versont section. 5 Vi. The Nev Tork and section. 5 VI. The Nev Tork and section. 5 VI. The Nev Tork American continent during Cambrian time. 5 VI. The Nev To American sonthant during Cambrian time. 5 VI. The Nev To American sonthant during Cambrian time. 5 A thatite coast province. 5 Champlain-Hudson province. 5 Recky mountain province. 5 Recky mountain province. 5 Basin. 5 Spain. 5 Solutions of the geographic distribution of the superjacent faunas. 5 Nev York a		Page
Table bowing classification of Paleozoic and antijaccut strata 5 Table showing classification of the Cambrian group 5 Base of the Olenelhus zone. 5 Enreks section of Nerdas 5 Wastch section of British Columbia. 5 Mount Stophen section of Private 5 Vernout section of Aritons. 5 Vernout section of Link Columbia. 5 Newfoundland section and pre-Cambrian. 5 VI. The contract the Olenelhus faune 5 VI. The contract the Olenelhus faune 5 VI. The contract the Olenelhus faune 5 VI. The contract of Kurope during the deposition of the sediment now forming the Olenelhus faune 5 VI. Obscince of the One province 5 Rucky mountain province 5 Rucky mountain province 5 Soandinavia 5 Soandinavia 5 Soandinavia 5 Soandinavia 5 Soandinavia 5 Resta 5 Spain 5 Privical or the prographic distribution of the lower Cambrian in North America. Spongite 5	V. The lower Cambrian or Olenellus Zone, as known to the geologist	
Table showing classification of the Cambrian group 5 Base of the Olensitus zons. 5 Enreks section of Nevada. 5 Wasatch section of British Columbia. 5 Grand calou section of Arizons. 5 Exatorn New York socion. 5 Yermont section. 5 New foundiand section. 5 Line of domarkation between Cambrian and pre-Cambrian. 5 YI. The North American continent during Cambrian time 5 Habits of the Obsellus fauna 5 YII. The continent of Europe during the deposition of the sediment now forming the Olenalus zone. 5 YII. The continent of Europe during the deposition of the sediment now forming the Olenalus zone. 5 Champlain-Hudson province. 5 Basia. 5 Spain 5 Basia. 5 Spain 5 Traite ost province. 5 Basia. 5 Spain 5 Prance. 5 IX. Relations of the lower Cambrian to the superjacent faunas. 5 Physical or stratigraphic relations. 5 New York and Vermont. </td <td></td> <td></td>		
Base of the Olenelhus zone		
Hurcks socion of Norada 5 Wession section of Arisons 5 Grand calon section of Arisons 5 Rastern New York socion 5 Vermont section 5 Vermont section 5 Vermont section 5 Vince of demarkation between Cambrian and pre-Cambrian 5 VI. The North American continust during Cambrian time 5 VI. The continent of Europe during the deposition of the sediment now forming the Ole 6 nalitas sone 5 Champlain-Hudson province 5 Rocky mountain province 5 Rocky mountain province 5 Bandinavia 5 Russia 5 Spain 5 Physical or a tratigraphic distribution to the superjacent faunas 5 Physical or a tratigraphic relations 5 New York and Vermont. 5 Rocky mountain province 5 New York and Vermont. 5 Rocky mountain province 5 New York and Vermont. 5 Rocky mountain province 5 New York and Vermont. 5<		
Wastoh section of Utah. 5 Mount Stephen section of Arizous. 5 Grand caBon section of Arizous. 5 Wermoni section of Arizous. 5 New York section. 5 New York section. 5 VI. The North American continent during Cambrian time. 5 Habitat of the Oleaellus fauns. 5 VII. The continent of Europe during the deposition of the sediment now forming the Ole 5 New foundian province. 5 Champlain-Hudson province. 5 Rocky mountain province. 5 Statistic operaphic distribution of the lower Cambrian fauns in North America. 5 Spain. 5 Spritain . 5	Base of the Olenellus zone	. 54
Mont Stephen section of Arizona 5 Grand calon section of Arizona 5 Vermont section 5 New foundand section 5 Line of demakation between Cambrian and pre-Cambrian 5 VI. The North American continent during Cambrian itime 5 Habitat of the Olesellus fanns 6 VII. The North American continent during Cambrian itime 5 VI. The North American continent during Cambrian time 5 VII. The continent of Europe during the deposition of the sediment now forming the Olenulus zone. 5 Atlantic coast province 5 Rocky mountain province 5 Rocky mountain province 5 Rasia. 5 Scandinavia 5 Rasia. 5 Scandinavia 5 Russia. 5 Scandinavia 5 Physical or stratigraphic relations 5 New York and Vermont. 5 Rokions of the lower Cambrian to the superjacent fauna. 5 Physical or stratigraphic relations 5 New York and Vermont. 5 Rokions of the lower Cambrian to the super	Kureka section of Nevada	. 54
Grand calon section of Arizona 5 Restern New York section 5 New foundland section 5 Line of demarkation between Cambrian and pre-Cambrian 5 The North American continent during Cambrian time 5 Habitat of the Obsellus fama a. 5 VI. The continent of Europe during the deposition of the sediment now forming the Olenalian same. 6 VII. The continent of Europe during the deposition of the sediment now forming the Olenalian same. 5 VI. The continent of Europe during the deposition of the sediment now forming the Olenalian state of the Olenalian same. 5 Table of the geographic distribution of the lower Cambrian fauna in North America. 5 Distribution in Europe 5 Sandinavia 5 Ruesia. 5 Spain 5 France. 5 IX. Relations of the lower Cambrian to the superjacent faunas. 5 New York and Vermont. 5 New York and Vermont. 5 Rocky mountain province 5 New York and Vermont. 5 Rocky mountain province 5 Attante coalitions. 5 Attante coalitions.	Wasatch section of Utah	54
Xestern New York soction 5 Vermont section 5 New foundland section 5 VI. The North American continent during Cambrian and pre-Cambrian 5 VI. The North American continent during Cambrian time 5 Habitat of the Olseellus fana 5 VII. The continent of Europe during the deposition of the sediment now forming the Ole- nellus zone. 5 Atlantic coast province 5 Champlain-Hudson province 5 Rocky mountain province 5 Rocky mountain province 5 Sandinavia 5 Russia 5 Spain 5 Spain 5 Solicital to its province 5 Solicital in Europe 5 Sandinavia 5 Russia 5 Spain 5 Stantin 5 Zoological relations 5 New York and Vermont 5 Roky mountain province 5 New York and Vermont 5 Roky mountain province 5 Alge 5 Spon	Mount Stephen section of British Columbia	55
Vermont section 5 New foundland section 5 VI. The North American continent during Cambrian and pre-Cambrian 5 Withtat of the Obsellus fauna 5 VII. The continent of Europe during the deposition of the sediment now forming the Olenelus fauna 5 VII. The continent of Europe during the deposition of the sediment now forming the Olenelus fauna 5 VII. Geographic distribution 5 Atlantic coast province 5 Champlan-Hudson province. 5 Rocky mountain province. 5 Rotata 5 Spain 5 Distribution in Europe 5 Rotata 5 Physical or stratgraphic relations 5 Zoological relations 5 New York and Vermont. 5 Roky mountain province 5 New York and Vermont. 5 Roky mountain province 5 Aigs 5 Spongie	Grand cafion section of Arizons	. 53
Vermont section		
New foundland section 5 Line of demarkation between Cambrian and pre-Cambrian 5 VI. The North American continuation during Cambrian time 5 Habitat of the Olenellus fauna 5 VII. The continent of Europe during the deposition of the sediment now forming the Olenellus asone. 5 VII. The continent of Europe during the deposition of the sediment now forming the Olenellus asone. 5 A falantic coast province 5 Champlain-Hudson province. 5 Rocky mountain province 5 Distribution in Europe. 5 Scandinavia 5 Britain 5 France. 5 IX. Relations of the lower Cambrian to the superjacent faunas. 5 Physical or stratigraphic relations. 5 New York and Vormont. 5 Rocky mountain province 5 Newfoundland. 5 Rockations. 5 Newfoundland. 5 Rockations. 5 Algs. 5 Spongite 5 Hydrosca. 5 Actinocos 5 Comparison of	 Vermont section	55
Line of demarkation between Cambrian and pre-Cambrian	Newfoundland section	
VI. The North American continent during Cambrian time 5 Habitat of the Olenellus fauna 5 VII. The continent of Europe during the deposition of the sediment now forming the Olenellus some 5 VII. Geographic distribution 5 Atlantic coast province 5 Champlain-Hudson province 5 Rocky mountain province 5 Table of the geographic distribution of the lower Cambrian fauna in North America. 5 Distribution in Europe 5 Sendinavia 5 Russia. 5 Spain 5 Britain 5 France 5 New York and Vormont. 5 Roky mountain province 5 New York and Vormont. 5 Roky mountain province. 5 New York and Vormont. 5 Roky mountain province. 5 New York and Vormont. 5 Roky mountain province. 5 Atigs 5 Spongie 5 Atigs 5 Spongie 5 Actinosce 5		
Habitat of the Olenellus fauns 5 VII. The continent of Europe during the deposition of the sediment now forming the Olenellus sone. 5 VII. Geographic distribution 5 Atlantic coast province 5 Champlain-Hudson province. 5 Table of the geographic distribution of the lower Cambrian fauna in North America. 5 Distribution in Europe. 5 Scandinavia 5 Pristion 5 Spain 5 Britain 5 France. 5 IX. Relations of the lower Cambrian to the superjacent faunas. 5 New York and Vermont. 5 Rocky mountain province. 5 New York and Vermont. 5 Rocky mountain province. 5 New York and Vermont. 5 Backy mountain province. 5 New York and Vermont. 5 Backy mountain province. 5 New York and Vermont. 5 Backy mountain province. 5 New York and Vermont. 5 Backy mountain province. 5 Age. 5 <td>-</td> <td></td>	-	
 VII. The continent of Europe during the deposition of the sediment now forming the Olenellus zone		
nellus cone		
VIII. Geographic distribution 5 Atlantic coast province 5 Champiain-Hudson province 5 Racky mountain province 5 Table of the geographic distribution of the lower Cambrian fauna in North America. 5 Distribution in Europe 5 Scandinavia 5 Rassia 5 Spain 5 Princian 5 France. 6 IX. Relations of the lower Cambrian to the superjacent faunas 5 Polysical or stratigraphic relations 5 New York and Vermont 5 Recky mountain province 5 New York and Vermont 5 Recky mountain province 5 Aige 5 Aige 5 Aige 5 Arctinozoa 5 Lamellibranchista 5 Gasteropoda 5 Priopoda 5 Origin of fanna 5 Comparison and correlation 5 X Notes on the genera and species 5 Spongize 5		
Atlantic coast province 5 Champlain-Hudson province 5 Rocky montain province 5 Table of the geographic distribution of the lower Cambrian fauna in North America. 5 Distribution in Europe 5 Scandinavia 5 Russia 5 Spain 5 Prance. 5 IX. Relations of the lower Cambrian to the superjacent faunas. 5 Physical or stratigraphic relations 5 Zoological relations 5 New York and Vermont. 5 Rocky mountain province 5 New York and Vermont. 5 Rocky mountain province 5 New York and Vermont. 5 Rocky mountain province 5 Alges 5 Alges 5 Alges 5 Actinozoa 5 Actinozoa 5 Actinozoa 5 Crustacea. 5 Trilobita. 5 Comparison of the faunas as a whole. 5 Origin of faunas. 5		
Champlain-Hudson province 5 Rocky mountain province 5 Table of the geographic distribution of the lower Cambrian fauna in North America. 5 Distribution in Europe 5 Scandinavia 5 Ruesia 5 Spain 5 Britain 5 France. 5 IX. Relations of the lower Cambrian to the superjacent faunas. 5 Zoological relations 5 Zoological relations 5 New York and Vermont. 5 Recky mountain province 5 New York and Vermont. 5 Rocky mountain province 5 Spongise 5 Algs 5 Hydrosca 5 Actinotes 5 Comparison of the genera and species 5 Tribolita. 5 Comparison and correlation. 5 Comparison and species 5 Tribolita. 5 Comparison and species 5 Spongie 5 Spongie 5 Trils, burr		
Rocky mountain province 5 Table of the geographic distribution of the lower Cambriau fauna in North America. 5 Distribution in Europe 5 Scandinavia 5 Russia. 5 Spain 5 Britain 5 France. 5 IX. Relations of the lower Cambrian to the superjacent faunas. 5 Physical or stratigraphic relations 5 Zological relations. 5 New York and Vermont. 5 Rocky mountain province 5 NewYoundland. 5 Rolations of the genera and apecies. 5 Algm. 5 Algm. 5 Actinozoe 5 Actinozoe 5 Actinozoe 5 Crustacee. 5 Trilobita. 5 Sopongie 5 Actinozoe 5 Comparison and correlation. 5 Comparison and correlation. 5 Sopongie 5 Sopongie 5 Actinozoe 5		
Table of the geographic distribution of the lower Cambrian fauna in North America. 5 Distribution in Europe 5 Seandinavia 5 Russia 5 Spain 5 Britain 5 France. 5 IX. Relations of the lower Cambrian to the superjacent faunas. 5 Zoological relations 5 Zoological relations 5 New York and Vermont. 5 Roky montain province 5 Newfoundland 5 Relations of the genera and species. 5 Alges 5 Actinozoa 5 Lamellibranchiata 5 Gasteropoda 5 Comparison and correlation 5 Comparison and correlation 5 Atinozoa 5 Lamellibranchiata 5 Gasteropoda 5 Comparison and correlation 5 X. Notes on the genera and species 5 Spongia 5 Actinozea 5 Comparison and correlation 5		
Distribution in Europe	• •	
Scandinavia 5 Russia 5 Spain 5 Britain 5 France. 5 IX. Relations of the lower Cambrian to the superjacent faunas. 5 Physical or stratigraphic relations 5 Zoological relations 5 New York and Vermont. 5 Rocky mountain province 5 New York and Vermont. 5 Rocky mountain province 5 New York and Vermont. 5 Rocky mountain province 5 New York and Vermont. 5 Rocky mountain province 5 New York and Vermont. 5 Roky mountain province 5 New York and Vermont. 5 Roky mountain province 5 Alge 5 Atinozoa 5 Actinozoa 5 Echinodermata 5 Amelida, eto 5 Brachlopoda 5 Camparison of the faunas as whole 5 Origin of faunas 5 Comparison and correlation		
Russis. 5 Spain 5 Britain 5 France. 5 IX. Relations of the lower Cambrian to the superjacent faunas. 5 Physical or stratigraphic relations 5 Zoological relations 5 New York and Vermont. 5 Roky mountain province 5 New York and Vermont. 5 Roky mountain province 5 New York and Vermont. 5 Roky mountain province 5 New York and Vermont. 5 Roky mountain province 5 New York and Vermont. 5 Roky mountain province 5 New York and Vermont. 5 Roky mountain province 5 New York and Vermont. 5 Rokitons of the genera and_species. 5 Alge. 5 Alge. 5 Annelida, eto 5 Brachlopoda 5 Lameliforanchiata 5 Gasteropoda 5 Comparison of the faunas as a whole. 5 Orig		
Spain 5 Britain 5 France. 5 IX. Relations of the lower Cambrian to the superjacent faunas. 5 Physical or stratgraphic relations 5 Zoological relations 5 New York and Vermont. 5 Rocky mountain province 5 New York and Vermont. 5 Rocky mountain province 5 New Yourdland. 5 Balations of the genera and species. 5 Alge 5 Spongise 5 Actinozoa 5 Echinodermata 5 Annelida, etc 5 Brachiopoda 5 Lamellibranchista 5 Gasteropoda 5 Origin of faunas as a whole 5 Origin of faunas 5 Actinozoa 5 Actinozoa 5 Actinozoa 5 Origin of faunas 5 Comparison of the faunas as a whole 5 Origin of faunas 5 Actinozoa 5 Ac		
Britain 5 France. 5 IX. Relations of the lower Cambrian to the superjacent faunas. 5 Physical or stratigraphic relations 5 Zoological relations 5 New York and Vermont. 5 Recky nountain province 5 Newfoundland. 5 Newfoundland. 5 Relations of the geners and species. 5 Alges 5 Spongise 5 Hydrosca. 5 Actinozoa 5 Annelida, eto 5 Brachlopoda 5 Comparison of the faunas as a whole. 5 Origin of fauna. 5 Comparison and correlation. 5 X. Notes on the genera and species. 5 Actinozoa		
France. 5 IX. Relations of the lower Cambrian to the superjacent faunas. 5 Physical or stratigraphic relations. 5 Zoological relations. 5 New York and Vermont. 5 Rocky mountain province. 5 Newfoundland. 5 Relations of the genera and species. 5 Alges 5 Spongise 5 Hydrosca. 5 Actinozoa 5 Lamellibranchiata 5 Gasteropoda. 5 Comparison of the faunas as a whole. 5 Origin of faunas. 5 Comparison and correlation. 5 X. Notes on the genera and species. 5 Spongise 5 Actinozoa 5 Comparison and correlation. 5 X. Notes on the genera and species. 5 Spongise 5 Actinozoa 5 Trails, burrows, and tracks 6 Hydrozoa. 6 Brachiopoda 6 Cateropoda 6 Comparison	Spain	. 58
IX. Relations of the lower Cambrian to the superjacent faunas. 5 Physical or stratigraphic relations 5 Zoological relations 5 New York and Vermont. 5 Rocky mountain province 5 NewYoundland. 5 Relations of the genera and species. 5 Alge 5 Spongise 5 Hydroscos. 5 Annelida, eto 5 Brachiopods 5 Gasteropoda 5 Crustaces. 5 Comparison of the faunas as a whole. 5 Origin of faunas. 5 Actinozoe 5 Trilobita. 5 Comparison and correlation. 5 X. Notes on the genera and species. 5 Spongise. 5 Actinozoe 5 Trilis, burrows, and tracks 6 Hydrosoe. 5 Actinozoe 5 Actinozoe 5 Actinozoe 5 Actinozoe 5 Actinozoe 5 <	Britain	. 58
Physical or stratigraphic relations 5 Zoological relations 5 New York and Vermont 5 Rocky mountain province 5 Newfoundland 5 Relations of the genera and species 5 Algs 5 Spongise 5 Hydrosos 5 Actinozoa 5 Echinodermata 5 Annelida, etc 5 Brachiopoda 5 Crustacea 5 Trilobita 5 Comparison of the faunas as a whole 5 Spongise 5 Actinozoa 5 Comparison and correlation 5 X. Notes on the genera and species 5 Spongise 5 Actinozoa 5 Trails, burrows, and tracks 6 Hydrozoa 6 Zoroboda 5 Spongise 5 Comparison of the faunas as a whole 5 Origin of fauna 5 Comparison and correlation 5 Zoroboda <t< td=""><td>France</td><td>. 58</td></t<>	France	. 58
Zoolugical relations. 5 New York and Vermont. 5 Rocky mountain province 5 New York and Vermont. 5 Rocky mountain province 5 New York and Vermont. 5 Rocky mountain province 5 New York and Vermont. 5 Relations of the genera and species. 5 Algs. 5 Algs. 5 Hydrosca. 5 Actinozca 5 Echinodermata. 5 Annelida, etc 5 Brachiopoda 5 Lamellibranchista 5 Gasteropoda 5 Crustacea. 5 Trilobita. 5 Comparison of the faunas as a whole. 5 Origin of fauna. 5 X. Notes on the genera and species. 5 Spongis. 5 Actinozoa 5 Trilobita. 5 Comparison and correlation 5 Spongis. 5 Actinozoa 5 Spongis. 5<	IX. Relations of the lower Cambrian to the superjacent faunas	. 58
New York and Vermont	Physical or stratigraphic relations	. 58
Rocky mountain province 5 Newfoundland. 5 Relations of the genera and species. 5 Alge 5 Spongise 5 Hydrosoa. 5 Actinozoa 5 Echinodermata 5 Annelida, eto 5 Brachiopoda 5 Crustacea. 5 Trilobita. 5 Comparison of the faunas as a whole. 5 Origin of fauna. 5 Spongise 5 Actinozoa 5 Comparison of the faunas as a whole. 5 Spongise 5 Actinozoa 5 Brachiopoda <td>Zoological relations</td> <td>. 58</td>	Zoological relations	. 58
Rocky mountain province 5 Newfoundland 5 Relations of the genera and species 5 Algæ 5 Spongie 5 Hydrosos 5 Actinozos 5 Actinozos 5 Actinozos 5 Actinozos 5 Actinozos 5 Actinozos 5 Anelida, etc 5 Brachiopoda 5 Lamellibranchiata 5 Gasteropoda 5 Crustacea. 5 Trilobita. 5 Comparison of the faunas as a whole. 5 Origin of fauna. 5 Spongie 5 Actinozos 5 Trails, burrows, and tracks 6 Hydrozoa. 6 Brachiopoda 6 Lamellibranchiata 6 Brachiopoda 6 Comparison and correlation. 5 Spongie 5 Actinozos 5 Brachiopoda 6	New York and Vermont	. 58
Newfoundland. 5 Relations of the genera and species. 5 Alge 5 Spongie 5 Hydrosos. 5 Actinozoa 5 Echinodermata 5 Annelida, eto 5 Brachiopoda 5 Crustacea 5 Trilobita. 5 Comparison of the faunas as a whole. 5 Origin of fauna. 5 Comparison and correlation. 5 X. Notes on the genera and species. 5 Actinozoa 5 Reschiopoda 6 Hydrosoa 6 Hydrosoa 6 Actinozoa 6 Hydrosoa 6 Actinozoa 6 Actinozoa <td>Rocky mountain province</td> <td></td>	Rocky mountain province	
Relations of the genera and species 5 Algæ 5 Spongis 5 Hydrosce 5 Actinozoa 5 Echinodermata 5 Annelida, eto 5 Brachiopoda 5 Gasteropoda 5 Crustacea 5 Trilobita 5 Comparison of the faunas as a whole 5 Origin of fauna 5 Comparison and correlation 5 X. Notes on the genera and species 5 Spongis 5 Actinozoa 5 Gasteropoda 5 Comparison and correlation 5 X. Notes on the genera and species 5 Spongis 5 Actinozoa 5 Gasteropoda 6 Hydrosca 6 Brachiopoda 6 Gasterpoda 6 Gasterpoda 6 Originopia 6 Actinozoa 6 Brachiopoda 6 Crustacea 6		
Alge 5 Spongie 5 Hydrosos 5 Actinozoa 5 Echinodermata 5 Annelida, eto 5 Brachiopoda 5 Iamellibranchiata 5 Gasteropoda 5 Crustacea 5 Trilobita 5 Comparison of the faunas as a whole 5 Origin of fauna 5 Comparison and correlation 5 X. Notes on the genera and species 5 Spongise 5 Actinozoa 5 Brachiopoda 6 Hydrozoa 6 Brachiopoda 6 Gasteropoda 6 Origin of fauna 5 Comparison and correlation 5 Spongise 5 Actinozoa 5 Gasteropoda 6 Hydrozoa 6 Brachiopoda 6 Gasterpoda 6 Originoda 6 Brachiopoda 6 Gaster		
Spongie 5 Hydrosos 5 Actinozos 5 Echinodermata 5 Annelida, etc 5 Brachiopoda 5 Lamelibranchiata 5 Gasteropoda 5 Crustaces 5 Trilobita 5 Comparison of the faunas as a whole 5 Origin of fauna 5 Comparison and correlation 5 X. Notes on the genera and species 5 Spongize 5 Actinozos 5 Trails, burrows, and tracks 6 Hydrozoa 6 Brachiopoda 6 Crustacea. 6 Brachiopoda 6 Comparison and correlation 5 Spongize 5 Actinozos 5 Gasterpoda 6 Hydrozoa 6 Brachiopoda 6 Crustacea. 6 Pteropoda 6 Crustacea. 6		
Hydrosoa. 5 Actinozoa 5 Echinodermata 5 Annelida, eto 5 Brachlopoda 5 Lamellibranchiata 5 Gasteropoda 5 Crustacea. 5 Trilobita. 5 Comparison of the faunas as a whole. 5 Origin of fauna. 5 Comparison and correlation. 5 X. Notes on the genera and species. 5 Actinozoa 5 Actinozoa 5 Brachiopoda 6 Hydrozoa. 6 Brachiopoda 6 Crustacea. 6 Origin of fauna. 6 Comparison and correlation. 5 Sopongize 5 Actinozoa 5 Actinozoa 5 Gasterpoda 6 Hydrozoa 6 Brachiopoda 6 Crustacea. 6 Pteropoda 6 Crustacea. 6 Stacea. 6		
Actinozos 5 Echinodermata 5 Annelida, etc 5 Brachiopoda 5 Izamellibranchiata 5 Gasteropoda 5 Crustacea 5 Trilobita 5 Comparison of the faunas as a whole 5 Origin of fauna 5 Comparison and correlation 5 X. Notes on the genera and species 5 Actinozoa 5 Actinozoa 6 Hydrozoa 6 Brachiopoda 6 Casterpoda 6 Crustacea. 6 Drigin of fauna 5 Comparison and correlation 5 Spongis 5 Actinozoa 5 Actinozoa 5 Gasterpoda 6 Hydrozoa 6 Brachiopoda 6 Lamellibranchista 6 Gasterpoda 6 Pteropoda 6 Crustacea 6		
Echinodermata 5 Annelida, eto 5 Brachlopoda 5 Lamellibranchiata 5 Gasterpoda 5 Crustacea 5 Trilobita 5 Comparison of the faunas as a whole 5 Origin of fauna 5 Comparison and correlation 5 X. Notes on the genera and species 5 Actinozea 5 Hydroza 6 Brachiopoda 6 Gasterpoda 6 Crustacea 6 Pteropoda 6 Comparison and correlation 5 Spongise 5 Actinozea 5 Brachiopoda 6 Brachiopoda 6 Gasterpoda 6 Oristacea 6 Drackscea 6 Crustacea 6 Origin of fauna 6 Gasterpoda 6 Origin of the faunas as a whole 6 Crustacea 6 Crustacea 6		
Annelida, etc 5 Brachiopoda 5 Lamellibranchiata 5 Gasteropoda 5 Pteropoda 5 Crustacea 5 Trilobita 5 Comparison of the faunas as a whole 5 Origin of fauna 5 Comparison and correlation 5 X. Notes on the genera and species 5 Spongize 5 Actinozoa 5 Trails, burrows, and tracks 6 Hydrozea 6 Brachiopoda 6 Gasterpoda 6 Crustacea. 6 Contextorea 6 Brachiopoda 6 Casterpoda 6 Crustacea. 6 Origin of superstanta 6 Brachiopoda 6 Contextorea 6 Brachiopoda 6 Crustacea. 6 Crustacea. 6 Crustacea. 6 Crustacea. 6 Crustacea. 6		
Brachiopoda 5 Lamellibranchiata 5 Gasteropoda 5 Pteropoda 5 Crustacea 5 Trilobita 5 Comparison of the faunas as a whole 5 Origin of fauna 5 Comparison and correlation 5 X. Notes on the genera and species 5 Spongize 5 Actinozoa 5 Trails, burrows, and tracks 6 Hydrozoa 6 Brachiopoda 6 Gasterpoda 6 Crustacea 6 Origin of fauna 6 Comparison and correlation 5 Spongize 5 Actinozoa 5 Actinozoa 6 Hydrozoa 6 Brachiopoda 6 Casterpoda 6 Origina 6 Gasterpoda 6 Origina 6 Crustacea 6 Origina 6 Origina 6 Br		
Lamellibranchiata 5 Gasteropoda 5 Pteropoda 5 Crustacea 5 Trilobita 5 Comparison of the faunas as a whole 5 Origin of faunas 5 Comparison and correlation 5 X. Notes on the genera and species 5 Actinozoa 5 Trails, burrows, and tracks 6 Hydrozoa 6 Brachiopoda 6 Gasterpoda 6 Pteropoda 6 Chinodermata 6 Gasterpoda 6 Pteropoda 6 Crustacea 6 Originata		
Gasteropods 5 Pteropoda 5 Crustacea. 5 Trilobita 5 Comparison of the faunas as a whole. 5 Origin of fauna. 5 Comparison and correlation 5 X. Notes on the genera and species. 5 Spongise 5 Actinozoa 5 Trails, burrows, and tracks 6 Hydrozoa 6 Brachiopoda 6 Gasterpoda 6 Pteropoda 6 Chinozea 6 Chinodermata 6 Grasterpoda 6 Crustacea. 6 Crustacea. 6		
Pteropoda 5 Crustacea. 5 Trilobita. 5 Comparison of the faunas as a whole. 5 Origin of fauna. 5 Comparison and correlation. 5 X. Notes on the genera and species. 5 Spongise 5 Actinozea. 5 Hydrozea. 6 Brachiopoda 6 Gasterpoda. 6 Pteropoda 6 Crustacea. 6		
Crustacea	•	
Tribbita. 5 Comparison of the faunas as a whole. 5 Origin of faunas. 5 Comparison and correlation. 5 X. Notes on the genera and species. 5 Actinozos 5 Trails, burrows, and tracks 6 Hydrozos 6 Brachiopoda 6 Lamellibranchista 6 Pteropoda 6 Casterpoda 6 Crustaces 6		
Comparison of the faunas as a whole		
Origin of fauna		
Comparison and correlation		
X. Notes on the genera and species. 5 Spongise 5 Actinozoa 5 Trails, burrows, and tracks 6 Hydrozoa 6 Echinodermata 6 Brachiopoda 6 Gasterpoda 6 Pterpoda 6 Crustacea 6		
Spongize 5 Actinozoa 5 Trails, burrows, and tracks 6 Hydrozoa 6 Echinodermata 6 Brachiopoda 6 Gasterpoda 6 Pteropoda 6 Crustacea 6		
Spongize 5 Actinozoa 5 Trails, burrows, and tracks 6 Hydrozoa 6 Echinodermata 6 Brachiopoda 6 Gasterpoda 6 Pteropoda 6 Crustacea 6	X. Notes on the genera and species	. 51
Trails, burrows, and tracks 6 Hydrozoa 6 Echinodermata 6 Brachiopoda 6 Lamellibranchiata 6 Gasterpoda 6 Pteropoda 6 Crustacea 6	Spongiæ	. 51
Trails, burrows, and tracks 6 Hydrozoa 6 Echinodermata 6 Brachiopoda 6 Lamellibranchista 6 Gasterpoda 6 Pteropoda 6 Crustacea 6	Actinozos	. 59
Hydrozoa 6 Echinodermata 6 Brachlopoda 6 Lamellibranchiata 6 Gasterpoda 6 Pteropoda 6 Crustacea 6		
Echinodermata		
Brachiopoda		
Lamellibranchista		
Gasterpoda	•	
Pteropoda		
Crustacea		
	•	
	Trilobita	

75

.

ELEVENTH ANNUAL REPORT, 1889-1890.

51st congress, | 2d session. | House of representatives. | Ex. doc. 1, | part 5. | Report | of the | secretary of the interior; | being part of | the message and documents | communicated to the | two houses of congress | at the | beginning of the second session of the fifty-first congress. | In five volumes. | Volume IV—in two parts. | Part 1 [-2]. |

Washington: | government printing office. | 1890.

Two parts, to be issued as two volumes. At this writing part I has not appeared, the preparation of some of the illustrations having delayed it. The above title is from part II, which collates as follows: Paper cover bearing title as above; inner title the same, verso blank; half-title, "Eleventh annual report of the director of the United States geological survey, part II—irrigation," p. iii, verso blank; contents, pp. v-vii, verso blank; illustrations, p. ix, verso blank; abstract of this report, pp. xi-xiv; text, pp. 1-388; index, pp. 389-395. Royal 8°. Plates LXVII-XCVI; figs. 121-124.

CONTENTS OF PART L.

D----

Page

Powell (J. W.), Report of the director	гаде. 3–30
Chiefs of divisons, Administrative reports of	
McGee (W J), The Pleistocene history of northeastern Iowa	
Phinney (A. J.), The natural gas field of Indiana	

CONTENTS OF PART II.

HYDROGRAPHY.

	- <u></u>
Outline of this report	XI
Scope of work	1
Units of measurement	2
Stream measurements	5
Current meters	6
Rating the meter	11
River stations	14
Equipment of station	15
Diurnal variation	18
Rating the station	19
Ruinfall	23
Evaporation	30
Hydrography of the drainage basins	34
Yellowstone basin	36
Upper Missouri basin	38
The Missouri river	41
The Sun river	43
Cache la poudre basin	44
The Arkansas basin	45
Rio Grande basin	52
Gila basin	58
Truckee and Carson basins	63
Salt lake basin	66
Snake river basin	77
Tables of monthly discharges	93
Tables of gaugings at temporary stations	107

ENGINEERING.

Scope of work	111
Montena division	119
The Sun river surveys	120
Arkansas division	133
Twin lake reservoir	135
Rio Grande division	145

.

ELEVENTH ANNUAL REPORT.

WARMAN-]

	Page.
California division	150
The Clear lake survey	
Lahontan division	
Utah division	183
Utah lake	
Snake river division	
Canal surveys	194
THE ARID LANDS.	
Statement of the director of the U.S. geological survey to the house committee on irrigation	
Extracts from the constitutions of states, relating to irrigation	240
Artesian irrigation on the Great plains	
General considerations affecting artesian water-supply	260
Economic limit to utilization of artesian water for irrigation	203
Irrigation by artesian wells in various countries	
Geologic conditions and statistics of artesian wells on the Great plains	200
Summary and conclusions	275
тородварну.	
Report of A. H. Thompson, geographer	
Time and location of work	
General organisation and personnel	293
Detail report of divisions	
California-Nevada	294
Colorado	299
Idaho	. 302
Montana	305
New Mexico	306
Summary	300
Reservoir sites	310
Field methods	310
Character of the work	310
Vertical control	311
Representation	311
Office work	812
Disbursements of money	312
BIBLIOGRAPHY.	
Irrigation literature	345

This edition consists of 1,734 copies, the "usual number," about 600 in paper covers, as described, the balance printed later and bound in sheep, in which form they constitute, part 1 vol. 14 and part 2 vol. 15 of the "Executive documents of the house of representatives for the second session of the fifty-first congress."

I have not seen a copy of the message and documents edition (3,000), nor of the de **partmental edition** (750). Survey edition as follows:

Eleventh annual report | of the | United States geological survey | to the | secretary of the interior | 1889-'90 | by | J. W. Powell | director | Part I—geology [-II—irrigation] | [Survey design] |

Washington | government printing office | 1891

Two parts, bound as two volumes. Part 1: sample library catalogue slips, verso blank, 1 l.; advertisement of the publications of the survey, pp. i-v, verso blank; title as above, verso blank; half-title, "Eleventh annual report of the director of the United States geological survey, part I—geology," p. iii, verso blank; contents, pp. v-x; illustrations, pp. xi-xv, verso blank; letter of transmittal, p. [1], verso blank; text, with half-titles, contents, etc., to individual papers, pp. 3-742; index, pp. 743-757. Plates I-LXVI; figs. 1-120. Part II: title as above, verso blank; halftitle, "Eleventh annual report of the director of the United States geological survey, part II—irrigation," p. iii, verso blank; contents, pp. v-vii, verso blank; illustrations, p. ix, verso blank; abstract of this report, pp. xi-xiv; text, with halftitles to individual papers, pp. 1-388; index, pp. 389-395. Royal 8°. Plates LXVII-XCVI; figs. 121-124.

At this writing, part I of this report has not been issued, the preparation of illustrations causing delay, but I have seen a copy in unbound form and from it composed the foregoing description.

One hundred and ten copies of part I of this report were divided into the separate papers composing it, and the separates issued with the following titles:

SEPARATES FROM THE ELEVENTH ANNUAL.

Eleventh annual report | of the | United States geological survey | to the | secretary of the interior | 1889-'90 | by | J. W. Powell | director | Part I—geology | [Survey design] |

Washington | government printing office | 1891

Paper cover bearing title as above; inner title same, verso blank; half-title, "Eleventh annual report of the director of the United States geological survey, part 1—geology," p. iii, verso blank; contents (of the whole volume), pp. v-x; illustrations (of the whole volume), pp. xi-xv, verso blank; letter of transmittal to the secretary, p. [1], verso blank; report of the director, pp. 3-30; half-title to administrative reports of chiefs, p. 31, verso blank; administrative reports of chiefs, pp. 33-185. Royal 8°. The "map showing progress of the topographic survey" (plate 1) is not with the separate. 110 copies.

CONTENTS.

REPORT OF THE DIRECTOR.

Letter of transmittal	-	*Page
Changes in organization		
Progress of topographic work for geologic purposes		
Engraving	••••••	
Progress in geologic work		
Progress in gelogic work		
Progress in accessory work		12
Chemistry and physics	•••••••••••••••••	17
Mathematica		
Statistics of mineral products		
Publications.		
Tlinstrations.		
Organization of the engraving division		
The library		
Disbursements		
Financial statement		
Accompanying papers		
Offices and laboratories		
Acknowledgments.		
	•••••••••••	
ADMINISTRATIVE REPORTS,		
Report of Mr. Henry Gannett		
Mr. G. K. Gilbert		
Prof. N. S. Shaler		
Prof. R. Pumpelly.		
Mr. W J McGee		
Mr. Bailey Willis		
President T. C. Chamberlin		
Prof. C. R. Van Hise Dr. W. P. Jenney.	•••••••••••••••••••••••••••••••••••••••	
Dr. W. P. Jenney.	• • • • • • • • • • • • • • • • • • •	• • • • •
Dr. A. C. Peale		
Mr. Arnold Hague		
Mr. S. F. Emmons.	••••••••••••	
Mr. J. S. Diller		
Dr. G. F. Becker		
Mr. Alpheus Hyatt		
Prof. O. C. Marsh.		
Mr. Charles D. Walcott		1

WARMAN.]

SEPARATES FROM ELEVENTH ANNUAL.

	Page.
Report of Dr. C. A. White	. 107
Mr. W. H. Dall.	. 109
Mr. Lester F. Ward	. 114
Prof. Samuel H. Scudder	. 128
Prof. F. W. Clarke	. 125
Mr. R. S. Woodward	. 128
Dr. David T. Day	. 130
Mr. W. A. Croffut.	. 131
Mr. DeLancey W. Gill	. 133
Mr. S. J. Kübel	. 134
Mr. Charles C. Darwin	. 137
Mr. John D. McChesney	. 140

Department of the interior—U. S. geological survey | J. W. Powell, director | The Pleistocene history of northeastern Iowa. | By | W J McGee. | Extract from the eleventh annual report of the director, 1889–'90 | [Survey design] |

Washington | government printing office | 1891

Paper cover bearing title as above; no inner title; half-title, "The Pleistocene history of northeastern Iowa, by W J McGee," p. 189, verso blank; contents, pp. 191-192; illustrations, pp. 193-197, verso blank; text, pp. 199-577; index (to the whole volume), pp. 743-757. Royal 8°. Plates II-XXI, XXIV-XXIX, XXXI-XLII, XLV-LXI (XXII, XXIII, XXX, XLIII, and XLIV-all being maps in pocket—are lacking, not being completed when the separates were issued; but it is the intention of the author to forward to recipients of the separates these five maps when they are completed); figs. 1-120. 110 copies, 60 of which the author had bound in dark red cloth.

CONTENTS.

•	
Prefatory note	199
Chapter I. Northeastern Iowa	202
Chapter II. Principles and definitions	238
Section I. General statement	238
Section II. Diastatic geology	242
Section III. Geomorphic geology	244
Primary classification	244
The law of land profiles	247
Ice-fashioned land forms	249
River terraces	256
Analysis of terraces	256
The formation of river torraces	259
Section IV. Stratic geology	273
Section V. The products of rock decay	275
Section VI. Glacial geology	280
Glacial deposits in general	280
The locas	291
The general features of the locss	291
The specific features of the loss	296
Chapter III. The indurated rocks	304
Section I. The formations and terranes	304
The Rockville conglomerate	304
The coal measures	308
The sub-carboniferous formations	312
The St. Louis limestone	312
The Keokuk limestone	312
The Burlington limestone	312
The Kinderhook limestone	813
The Devonian formations	314
The Hackberry shale	314
The Cedar valley limestone	314
The Independence shale	320
The Niagara limestone	823

Page

PUBLICATIONS OF THE U. S. GEOLOGICAL SURVEY. [BULL 100.

80

Chapter III.—The indurated rocks—continued. P	'ago.
Section I. The formation and terranes-continued.	
The Maquoketa shale	326
The Galena limestone	827
The Treuton limestone and shale	329
The St. Peter sandstone	\$30
The Oneota limestone	331
The Potsdam saudstone	3.73
Résumé	334
Section II. The deformations	336
The types of deformation	336
The general inclination	336
The irregular deformations	337
The regular deformations	338
Section III. The Paleozoic history	347
Section IV. The ante-Pleistocone surface	353
The driftless area	353
The drift-border area	355
The drift-covered area	355
Chapter IV. Topography	358
Section I. The drainage	358
Section II. The general relief	363
Section III. The local relief	367
The topographic areas	367
The driftless area	367
The drift-border area	382
The drift plain	393
The ridged-drift area	396
The loess-drift area	411
The Gumbo area	414
Section IV. Résumé.	415
Chapter V. The post-glacial phenomena	417
Section I. Alluvium	417 425
Section III. Relations between alluvium and terraces	432
Chapter VI. The locas	435
Section 1. The locas of the northern area	435
Soction II. The locas of the river ridges and paha	450
Section III. The southern loess	461
Chapter VII. The drift	472
Section I. The upper till	472
Section II. The forest bed	486
Section III. The lower till	896
Section IV. The glacial talus.	510
Section V. Representative well sections	514
Section VI. Résumé	540
Chapter VIII. The ice markings	543
Section I. The glacial strist	543
Section 11. The rock molding	544
Section III. The surface molding	545
Chapter IX. The residuary products	548
Section I. The geest of the driftless area	548
Section II. The history recorded in the residuary products	561
Chapter X. The glacial history	567

Department of the interior—U. S. geological survey | J. W. Powell, director | The natural gas field of Indiana. | By | Arthur John Phinney. | Extract from the eleventh annual report of the director, 1889– '90 | [Survey design] |

Washington | government printing office | 1891

Paper cover bearing title as above; no inner title; half title, "The natural gas field of Indiana, by Arthur John Phinney," p. 579, verso blank; contents, pp. 581-583, verso blank; illustrations, p. 585, verso blank; letter of transmittal to the director by W J McGee, geologist in charge, pp. 587-588; introduction, by W J McGee, pp. 589-616; text, pp. 617-742. Royal 8°. Plates LXII-LXVI. 110 copies.

WARMAN.] SEPARATES FROM ELEVENTH ANNUAL.

CONTENTS.

•	Page.
Letter of transmittal	587
Introduction, by W J McGee. Rock gas and related bitumens	589
Section I. The conquest of the bitumens	589
Section II. The constitution of the bitumens	592
Section III. The distribution of the bitumens	594
General remarks.	
Recent deposita	574
	595
Pleistooene	595
Tertiary	596
Cretaceous	597
Jura-Trias	598
Carboniferous	598
Devonian	599
Silurian	600
Pre-Silurian and eruptive	600
Résumé	601
Section IV. The natural storage of the lighter bitumens	603
Section V. The origin of rock gas and related bitumens	
	607
Section VI. The future of rock gas and its allies	614
The natural gas field of Indiana, by A. J. Phinney	617
History of the investigation	617
The geologic map	620
Acknowledgments	621
Chapter I. Geologic structure of Indiana	623
Section I. General structure	623 ·
Section II. Stratigraphy	624
General section of the rocks of Indiana	624
The lower Magnesian limestone	625
The lower magnetian nurround	
	625
The Trenton limestone	627
The Utica shale	629
The Hudson river group	630
The Clinton and Medina	631
The Niagara	632
The lower Helderberg and Waterlime	633
The Suboharie	634
The upper Helderberg	635
The Hamilton limestone and shale	636
The brown shale	637
The black shale	
	637
The Waverly, or Knobstone	638
The Keekuk, St. Louis, and Chester	638
The coal measures	639
The drift	639
Topography of the rock surface	642
Section III. The altitude of the strata	643
The Cincinnati arch	643
The topography of the Trenton in Indiana	648
The hypothetic Wabash arch	651
Chapter II. Conditions of gas accumulation	654
Section I. Conditions of rock structure.	654
Section 11. Conditions of rock texture	657
Chapter III. Gas pressure and its measurements.	662
Chapter 111. Gas pressure and its measurements.	
Section I. Definitions	662 •
Section II. The static pressure	663
Section III. The open pressure	666
Section IV. The retained pressure	669
Section V. The measurement of gas wells	671
Chapter IV. The gas field and the borings within it	676
Section I. The area yielding gas and oil	676
Section II. Records of borings within this area	678
Chapter V. Records of borings outside of the gas field	720
Chapter V. Moona of gas wells	741
A DESCRIPTION OF A DESC	147

•

4

•

TWELFTH ANNUAL REPORT, 1890-1891.

52d congress, | 1st session. | House of representatives. | Ex. doc. 1, | part 5. | Report | of the | secretary of the interior; | being part of | the message and documents | communicated to the | two houses of congress | at the | beginning of the first session of the fifty-second congress. | In five volumes. | Volume IV—in two parts. | Part 1 [-2]. |

Washington: | government printing office. | 1892.

Two parts, to be issued as two volumes. At this writing part I has not appeared, the preparation of some of the illustrations having delayed it. The above title is from part II, which collates as follows: Paper cover bearing title as above; inner title the same, verso blank; half-title, "Twelfth annual report of the director of the United States geological survey, part II—irrigation," p. iii, verso blank; contents, pp. v-viii; illustrations, pp. ix-xiv; abstract of this report, pp. xv-xviii; text (including half-titles, contents, etc., of individual papers), pp. 1-568; index, pp. 569-576. Royal 8°. Plates LIV-CXLVI; figs. 81-270.

CONTENTS OF PART I.

Deen

· · · · ·	rage.
Powell (J. W.), Report of the director	3-19
('hiefs of divisions, Administrative reports of	1-210
Shaler (N. S.), The origin and nature of soils	3-345
McGee (W J), The Lafayette formation	7-521
Walcott (C. D.), The North American continent during Cambrian time	:3-568
Iddings (J. P.), The eruptive rocks of Electric peak and Sepulchre mountain, Yellowstone	
national park	0-664

CONTENTS OF PART II.

Thompson (A. H.), Report upon the location and survey of reservoir sites during the fiscal	
year ended June 30, 1891	1-212
Newell (F. H.), Hydrography of the arid regions	213-361
Wilson (H. M.), Irrigation in India	863-561

This edition consists of 1,734 copies, the "usual number," about 600 in paper covers, as described, the balance printed later and bound in sheep, in which form they constitute, part 1 vol. 17 and part 2 vol. 18 of the "Executive documents of the house of representatives for the first session of the fifty-second congress."

I have not seen a copy of the message and documents edition (3,000), nor of the departmental edition (750). Survey edition as follows:

Twelfth annual report | of the | United States geological survey | to the | secretary of the interior | 1890-'91 | by | J. W. Powell | director **b** Part I—geology [-II—irrigation] | [Survey design] |

Washington | government printing office | 1891

Two parts, bound as two volumes. Part 1: sample library catalogue slips, verso blank, 1 l.; advertisement of the publications of the survey, pp. i-v, verso blank = title as above, verso blank; half-title, "Twelfth annual report of the director of the United States geological survey, part I—geology," p. iii, verso blank; contents, 4 pp. v-viii; illustrations, pp. ix-xiii, verso blank; letter of transmittal, p. 1, verso blank; text, with half-titles, contents, etc., to individual papers, pp. 3-664; index, = pp. 665-675. Plates I-LIII; figs 1-81. Part II: title as above, verso blank; half-title, "Twelfth annual report of the director of the United States geological survey, part II—irrigation," p. iii, verso blank; contents, pp. v-viii; illustrations, p. ix-xiv abstract of this report, pp. xv-xviii; text, with half-titles, contents, etc., to individual papers, pp. 1-561; financial statement, pp. 562-568; index, pp. 569-576. Royal 8°. Plates LIV-CXLVI; figs. 81-270. At this writing part I of this report has not been issued, the preparation of some of the illustrations causing delay, but I have seen a copy in unbound form and from it composed the foregoing description.

One hundred and ten copies of both parts of this report were divided into the separate papers composing them and the separates issued with the following titles:

SEPARATES FROM THE TWELFTH ANNUAL.

Twelfth annual report | of the | United States geological survey | to the | secretary of the interior | 1890-'91 | by | J. W. Powell | director | Part I—geology | [Survey design] |

Washington | government printing office | 1891

Paper cover bearing title as above; inner title same, verso blank; half-title, "Twelfth annual report of the director of the United States geological survey, part I—geology," p. iii, verso blank; contents (of the whole volume), pp. v-viii; illustrations (of the whole volume), pp. ix-xiii, verso blank; letter of transmittal to the secretary, p. 1, verso blank; report of the director, pp. 3-19, verso blank; half-title to administrative reports of chiefs, p. 21, verso blank; administrative reports of chiefs, pp. 23-210. Royal 8°. The "map showing the progress of the topographic survey" (plate I) is not with the separate. 110 copies.

CONTENTS. .

REPORT OF THE DIRECTOR.

	mittal	1
	pographic work	3
	ta	5
	on	5
	rs east of the one hundredth meridian	5
. Survey	e west of the one hundredth meridian	6
Engraving		7
	ologic work	8
Progress of pa	leontologic work	9
Progress in ac	cessory work	13
Chemistry	and physics	13
Statistics o	of mineral products	14
Illustration	D8	16
Engraving	and printing	16
Publication	D	17
Library		17
Disbursem	ente	18
Acknowled	Igments	19
	ADMINISTRATIVE REPORTS.	
D		
	Henry Gannett	23
	A. H. Thompson	42
	G. K. Gilbert	52
	. N. S. Shaler	66
		67
	W J MoGee	70
	Bailey Willis	78
	George H. Eldridge	82
	C. R. Van Hise	84
	T. C. Chamberlin	88
	W. P. Jenney.	90
	A. C. Peale	91
	Arnold Hague	93
	S. F. Emmons	96
	J. 8. Diller	100
	G. F. Becker	104
Mr.	C. D. Walcott	106

Sha ana

Pi	age.
Report of Prof. Alpheus Hyatt	111
Mr. C. A. White	112
Mr. W. H. Dall	115
Prof. O. C. Marsh	118
Mr. Lester F. Ward	120
· Prof. Samuel H. Scudder	125
Mr. F. W. Clarke	127
Mr. David T. Day	129
Mr. F. H. Newell	134
Mr. DeLancey W. Gill	136
Mr. J. S. Kübel	138
Mr. W. A. Croffut	141
Mr. Charles C. Darwin	142
Mr. W. F. Morsell	145
Mr. Jno. D. McCheeney	146

ADMINISTRATIVE REPORTS-continued.

Department of the interior—U. S. geological survey | J. W. Powell, director | The | origin and nature of soils | by | Nathaniel Southgate Shaler | Extract from the twelfth annual report of the director, 1890-'91 | [Survey design] |

Washington | government printing office | 1892

Paper cover bearing title as above; half-title, "The origin and nature of soils, by Nathaniel Southgate Shaler," p. 213, verso blank; contents, p. 215, verso blank; illustrations, pp. 217-218; text, pp. 219-345. Royal 8°. Plates II-XXXI; figs. 1-27. 110 copies.

CONTENTS.

	Page.
Prefatory note	219
Nature and origin of soils.	221
Process of soil formation	230
Cliff talus soils	232
Glaciated soils	236
Volcanic soils	229
Soils of newly elevated ocean bottoms	245
Physiology of soils	250
Effect of animals and plants on soils	268
Effect of certain geologic conditions on soils	287
Glacial aggregation	258
Alluvial aggregation	258
Overplacement	296
Inheritance	300
Certain peculiar soil conditions	306
Swamp soils	311
Marine marshes	317
Tule lands	3750
Ancient soils	321
Prairie soils	32
Wind-blown soils	23
Action and reaction of man and the soil	33
Effects of soil on health.	3-10
Man's duty to the earth	9
•	

Department of the interior—U. S. geological survey | J. W. Powel director | The | Lafayette formation | by | W J McGee | Extract from the twelfth annual report of the director, 1890-'91 | [Survey design] Washington | government printing office | 1892

Paper cover bearing title as above; half-title, "The Lafayette formation, by J McGee," p. 347, verso blank; contents, p. 349, verso blank; illustrations, pp. 353-52; text, pp. 353-521. Royal 8°. Plates XXXII-XII; figs. 28-72. 110 copies.

WARNAN.]

SEPARATES FROM TWELFTH ANNUAL.

CONTENTS.

٠

	Page.
Chapter I. The area occupied by the formation	. 353
The physiographic provinces	
The configuration of the coastal plain	. 360
The general geology of the coastal plain	. 880
The method of classification	. 380
The Columbia formation	. 384
The Grand gulf formation	
The Chesapeake formation	. 410
The Vicksburg-Jackson limestone	
The Claiborne-Meridian	. 413
The Lignitic deposits	
The Pamunkey formation	
The upper Cretaceous	. 419
The Severn formation	
The Potomac and Tuskaloosa formations	
Résumé	
Chapter II. The features of the formation	
The features in detail	
The general features	. 489
Chapter III. Definition and synonymy of the formation	. 497
Definition	
Sydonymy	. 498
Chapter IV. Material resources of the formation	. 503
State of the survey	
Solls	. 503
Siliceons clave	
Gravel	. 506
Iron	. 506
Chapter V. The history recorded in the formation	. 507
The antecedent physiography	
The Lafeyette deposition	
The Lafayette degradation	
The burial of the Lafayette	
The relations of the continent movements	

Department of the interior—U. S. geological survey | J. W. Powell, director | The | North American continent | during | Cambrian time | by | Charles D. Walcott | Extract from the twelfth annual report of the director, 1890–'91 | [Survey design] |

Washington | government printing office | 1892

Paper cover bearing title as above; half-title, "The North American continent during Cambrian time, by Charles D. Walcott," p. 523, verso blank; contents, p. 525, verso blank; illustrations, p. 527, verso blank; text, pp. 529-568. Royal 8°. Plates XLH-XLV; figs. 73-78. 110 copies.

CONTENTS.

CONTENIS.	_
	Page
Introductory observations	52
Deposition of sediments	53
Character and extent of the sediments	53
Pre-Cambrian land	54
Atlantic coast province	54
Appelachian province	
Rocky mountain province	54
Interior continental province	54
Résumé	54
Geographic distribution	54
Surface of the pre-Cambrian land	54
Appalachian province	
Rocky mountain province	54
Interior continental province Résumé Geographic distribution Surface of the pre-Cambrian land Atlantic coast province	•••

85

86 PUBLICATIONS OF THE U. S. GEOLOGICAL SURVEY. [BULL 100.

Pro-Cambrian land-continued.	Page.
Continental features	557
Dana	557
Chamberlin	. 561
Walcott	. 562
Middle Cambrian land	. 563
Post-Cambrian land	. 565
Conclusions	567

Department of the interior—U. S. geological survey | J. W. Powell, director | The eruptive rocks | of | Electric peak and Sepulchre mountain | Yellowstone national park | by | Joseph Paxson Iddings | Extract from the twelfth annual report of the director, 1890–'91 | [Survey design] |

Washington | government printing office | 1892

Paper cover bearing title as above; half-title, "The eruptive rocks of Electric peak and Sepulchre mountain, Yellowstone national park, by Joseph Parson Iddings," p. 569, verso blank; contents, p. 571, verso blank; illustrations, p. 573, verso blank; tables, p. 575, verso blank; text, pp. 577-664. Royal 8°. Plates XLVI-LIII; figs. 79-81. 260 copies—110 regular issue and 150 additional ordered by the author.

CONTENTS.

Page

	Page.
Introduction	577
Geological sketch of the region	578
Electric peak	579
Geological description	579
Geological map	581
The cruptive rocks of Electric peak	582
Use of the terms porphyrite and porphyry	582
Sheet rocks	584
Dike and stock rocks	
The dike rocks and certain contact facies of the stock	588
The stock rocks and apophyses	595
Intergrowth of hornblende and pyroxene in glassy rocks	610
Quarts-mics-diorite-porphyrite	617
General consideration of the mineral and chemical composition of the rocks	619
Sepulchre mountain	
Geological description	633
The volcanic rocks of Sepulchre mountain	634
The lower breccia	634
The upper breecia	
The dike rocks	640
General consideration of the mineral and chemical composition of the rocks	
Comparison of the rocks from the two localities	
Correlation of the rocks on a chemical basis	652
Effect of mineralizing agents	
Application to the classification of igneous rocks.	
Appendix	
••	

Department of the interior-U. S. geological survey | J. W. Powell, director | Report | upon the | location and survey of reservoir sites | during the | fiscal year ended June 30, 1891 | by | A. H. Thompson | chief of western division of topography | Extract from the twelfth annual report of the director, 1890-'91 | [Survey design] |

Washington | government printing office | 1892

Paper cover bearing title as above; half-title, "Report upon," etc., p. 1, verso blank; contents, p. 3, verso blank; illustrations, pp. 5-7, verso blank; text, pp. 9-212. Royal 8°. Plates LIV-LVII; figs. 81-222. 110 copies.

SEPARATES FROM TWELFTH ANNUAL.

CONTENTS.

.

CONTENTS.	Page.
Introduction	. 9
California	. 10
Colorado	. 55
Montana	. 127
New Mexico	. 165
Nevada	

Department of the interior—U. S. geological survey | J. W. Powell, director | Hydrography | of | the arid regions | by | F. H. Newell | Extract from the twelfth annual report of the director, 1890-'91 | [Survey design] |

Washington | government printing office | 1892

Paper cover bearing title as above; half-title, "Hydrography of the arid regions. by F. H. Newell," p. 213, verso blank; contents, pp. 215-216; illustrations, pp. 217-218; text, pp. 219-361. Royal 8°. Plates LVIII-CV1; figs. 223-229. 110 copies.

CONTENTS.

•	Page.
Hydrographic measurements and irrigation	219
The arid regions	
Hydrographic data	
Deficiency of water	
Increase of water duty	
Water storage	
Relative amount of flood waters	
Time of floods	
Intensity of floods	230
Rainfall and river flow	230
Points of maximum utility	231
Classification of drainage basins	232
Hamidity and irrigation	234
Evaporation observations	
Results of stream measurements	
Upper Missouri and Yellowstone basins	236
Platte basin	
Arkansas basin	
Rio Grande basin	
Topography and elevations	
Annual and monthly rainfall	
The Colorado district of the Rio Grande	
San Luis valley	
Irrigation practice.	
The Taos district of the Rio Grande	
Tres Piedras mesa.	
Embudo gauging station	
Espanoia valley	
The Chama district	
Santa Fe district	
Albuquerque district	
Tributaries below the Chama	
Santa Fe and adjacent streams	
Jemes river	
Paeroo river	
Résumé of water supply	
Meaas along the Rio Grande	
Mesills valley	
Gypsum plains district	
Pecos river	
General topography	
Climate and water supply	283
Upper tributaries.	. 284
Lower tributeries in New Mexico	286

.

Para

88 PUBLICATIONS OF THE U. S. GEOLOGICAL SURVEY. [SCIL. 100.

	Page.
Agriculture along the Pecos	287
Irrigation works on the Pecos	298
Colorado river drainage basin	290
The Gila basin	
Topography and altitudes	292
Agricultural lands	295
Duty of water	296
Water storage	298
Rainfall	299
Upper Gila district	302
San Pedro district	363
Middle Gila district	305
Vorde district	309
Upper Salt district	310
Lower Salt district	311
Lower Gila district	314
Agua Fris and Hassayampa districts	315
Santa Cruz district	315
Sacramento and San Joaquin basins	816
Kern rivor	319
Tule river	819
Kaweah rivor	320
Kings river	320
San Josquin river	321 ,
Merced river	322
Tuolumuo river	322
Mokelumnø river	823
Lower San Joaquin river	323
The Great basin	824
Truckee river	324
Carson river	325
Salt Lake basin	825
Bear river	325
Bear lake	827
Lower Bear river	329
Cache valley	330
Ogden and Weber rivers	334
Utah lake drainage	334
Sevier river	338
Snake river drainage	344
Discharge tables	845

Department of the interior—U. S. geological survey | J. W. Powell, director | Irrigation in India | by | Herbert M. Wilson, c. e. | Extract from the twelfth annual report of the director, 1890-'91 | [Survey design] |

Washington | government printing office | 1892

Paper cover bearing title as above; half-title, "Irrigation in India, by Herbert M. Wilson, c. e.," p. 363, verso blank; contents, pp. 365-366; illustrations, pp. 367-368; preface, introduction, and text, pp. 369-561; financial statement (of moneys appropriated and expended for the irrigation branch of the survey for the fiscal year 1890-'91), pp. 562-568. Royal 8°. Plates CVII-CXLVI; figs. 230-270. 110 copies.

CONTENTS.

	Lude -
Preface	369
Anthor's list	871
Introduction	
Chapter I Finance and statistics	
· · · · · · · · · · · · · · · · · · ·	
Value and necessity of irrigation	
Land and crops	895

WARMAN] SEPARATES FROM TWELFTH ANNUAL.

.

.

	Pa
Chapter II-Topography, meteorology, and forestry	. :
Topography and geology	
Meteorology	
Forestry	
Chapter III.—History and administration	
History of irrigation works	. 4
Administration and legislation	. (
Chapter IV.—Wells and inundation canals	. (
Classes of works	. 4
Extent of irrigation	. 4
Financial and agricultural results	. (
Objections to irrigation	. 4
Wells	
Inundation canals	
Chapter VDeltaio and perenuial canals	
Source of supply	
Water duty and evaporation.	
Deltaic canals	
Perennial canale	
Ganges canal	
Lower Ganges canal	
Agra canal	
Sirbind canal	
Bari Doab and Western Jumns canals.	
Sidhnai canal	
Some canals	
Cross-section, slope, and alignment.	
Headworks	
Weirs	-
Scouring sluices	
Canal regulators	
Well foundations	
Recapes	
Falls and rapids	
Drainage works	
Distributaries	-
Methods of applying water	
hapter VIStorage works	•
Classes of works	•
Reservoirs	
Mutha project	-
Nira project	
Betwa project	
Periar project	
Tansa reservoir	. 1
Masonry dams	. 1
Materials, labor, and cost	
Tanks	
Ekruk tank	
Ashti tank	
Tank dama	
Combined storage and canal systems	
Palar aniout system	
Zhara Kares irrigation acheme	
Zhara Kares irrigation scheme River conservancy	

- --

89

.

.

.

• • • · · · • • -

MONOGRAPHS.

MONOGRAPH I.

General title: Department of the interior | Monographs | of the | United States geological survey | Volume I | [Seal of the department of the interior] |

Washington | government printing office | 1890

Special title: United States geological survey | J. W. Powell, director | lake Bonneville | by | Grove Karl Gilbert | [Survey design] |

Washington | government printing office | 1890

Library catalogue slips (samples), verso blank, 1 l.; advertisement of the publications of the survey, pp. i-iv; general title as given above, verso blank; special title as given above, verso blank; contents, pp. v-ix, verso blank; illustrations, pp. xi-xiii, verso blank; letter of transmittal to the director, p. xv, verso blank; preface, pp. xvii-xviii; abstract of volume, pp. xix-xx; text, pp. 1-402; half-title for appendixes, p. 403, verso blank; appendixes, pp. 405-426; index, pp. 427-438. 4^o. Plates I-LI; figs. 1-51; folded map, in cover pocket.

CONTENTS OF MONOGRAPH I.

CONTENTS OF MONOGRAPH 1.	Page.
Letter of transmittal	-
Preface	
A batract of volume	XIX
Chapter I.—Introduction	1
	-
Interior basins	5
The Great besin	12
Bistory of investigation	
The Bonneville basin	20
Chronologic nomenclature	22
Chapter IITHE TOPOGRAPHIC FEATURES OF LAKE SHORES	23
Wave work	29
Littoral erosion	. 29
The sea cliff	34
The wave-cut terrace	35
Littoral transportation	37
The beach	39
The barrier	40
The subsqueous ridge	43
Littoral deposition	46
Embankments	46
The spit	47
The bar	48
The hook	52
The loop	55
	55
The wave-built terrace	57
The v-terrace and v-bar	••
Drifting sand; dunes	59
The distribution of wave-wrought shore features	60

92 PUBLICATIONS OF THE U. S. GEOLOGICAL SURVEY. [BULL 100.

.

	-continued.	Pag
	work; the delte	
	k; the rampart	
	gence and emergence	
	crimination of shore features	
Clif	Γε	
	The cliff of differential degradation	
	The stream cliff	
	The coulée edge	
	The fault scarp	. '
	The land-slip cliff	
	Comparison	
Ter	T8C68	
	The terrace by differential degradation	
	The stream terrace	, ,
	The moraine terrace	,
	The fault terrace	
	The land-slip terrace	
	Comparison	
Rid	gea	
	The moraine	
	The osar or kame	
	Comparison	
The rec	ognition of ancient shores	
•	nneville shore-line	
	o question of a higher shore-line	
	re ancient lakes.	
	line of the lake	
	ent of the lake	
	re details	
	bankment series	
	ermination of still-water level	
)th	
	• map	
	ovo shore-line	
	line and extent	
Sho	re characters	
	Deltas	-
	The underscore	
Em	bankment series	1
The	9 map	1
The Sta	insbury shore-line	1
The int	ermediate shore-lines	. 1
Des	cription of embankments	. 1
	Granteville	. 1
	Preuss valley	. 1
	The snow-plow	
	Stockton and Wellsville	
	Dove creek.	
	nparison of embankmente	
	pothesis of differential displacement	
	pothesis of oscillating water surface	
	uperposition of embankments	
	The snow-plow	-
	Reservoir butte	
	Stockton.	
	Blacksmith's fork.	
	Dove creek	
	Double series in Preuss valley	
Deltas .	· · · · · · · · · · · · · · · · · · ·	
	American fork delta	
	Logan delta:	
	Summary	-
Résumé	5	. 1

•

WARMAN.]

•

MONOGRAPH I.

	Page.
Chapter IVTHE OUTLET	171
Red rock pass	173
Marsh valley	176
The river	176
The gate of Bear river	
The question of an earlier discharge	180
The old river bed	181
Other ancient rivers	184
Outlets and shore-lines	
Chapter VTHE BONNEVILLE BEDS	
Lower river bed section	
Lemington section	
Upper river hed section.	
Yellow clay	
First gravel	
White marl	. 195
Lower sand	. 195
Second gravel	. 195
Upper sand	. 196
Upper gravel	. 196
Oscillations of water level	. 196
Height of the first maximum	
The whiteness of the white marl	
Source of material	
Composition of lake water	
Experiments.	
Deposition by desiccation	
Organio remains.	
Joint structure	
Chapter VI.—The HISTORY OF THE BONNEVILLE BASIN	
The pre-Bonneville history	
Alluvial cones and aridity	
The post-Bonneville history	
Sabdivision of the basin	
Snake valley salt marsh	
Sevier lake	
Salt bed	
Rush lake	
Great salt lake	
Surveys.	
Depth	
Gauging	
Oscillations since 1875	
Oscillations prior to 1875	
Changes in area	. 243
Causes of change	. 244
Future changes	. 250
Saline contents	. 251
Sources of saline matter	. 254
Rate and period of salt accumulation	. 255
Fauna	. 258
The general history of the Bonneville oscillations	. 259
The topographic interpretation of lake oscillations	
Hydrographic hypothesis	
Orogenic hypothesis	
Kpeirogenic hypothesis	
Theclimatic interpretation of lake oscillations.	
Opinions on correlation with glaciation	
The argument from analogy	
Recency	
Episodal character	269
	269
Bipartition	270
Genetic of relation	275
The effect of a change in solar energy	283
The evidence from molluscan life	297

93

•

.

.

94 PUBLICATIONS OF THE U. S. GEOLOGICAL SURVEY. [BULL 100.

Chapter VI.—continued.	Page.
Depauperation and cold	300
Depaupe ra tion and salinity	301
The ovidence from vertebrate life	303
The evidence from encroaching moraines	305
Wasatch-Bonneville moraines	306
Sierra-Mono moraines	311
Summary of chapter	316
Chapter VIILAKE BONNEVILLE AND VOLCANIC ERUPTION	319
Ice spring craters and lava field.	320
Pavant butte	325
Tabernacle crater and lava field	329
Pleistocene winds	332
Fumarole butte and lava field	332
Other localities of basalt	335
Pleistocene eraptions elsewhere	336
Rhyolite	337
Summary and conclusions	338
Chapter VIII.—LAKE BONNEVILLE AND DIASTROPHISM	340
Evidence from faulting; fault scarps	340
General features of fault scarps	354
Local displacements versus local loading and unloading	357
Mountain growth	359
Earthquakes	360
Evidence from shore-lines	363
Measurements	363
Deformation of the Bonneville shore-line	365
Deformation of the Provo shore-line	371
Deformation during the Provo epoch	372
Postulate as to the cause of deformation	373
Hypothesis of geoidal deformation	376
Hypothesis of expansion from warming	377
Hypothesis of terrestrial deformation by loading and unloading	379
Evidence from the position of Great salt lake	384
The strength of the earth	387
Chapter IX.—THE AGE OF THE EQUUS FAUNA	393
The fauna and its physical relations	393
The paleontologic evidence	397
Appendix AALTITUDES AND THEIR DETERMINATION. By Albert L. Webster	405
Scheme of tables	405
Trigonometric data	406
Barometric data	406
Lake records	409
Railroad records	411
Special spirit-level determinations	411
Combination of data	413
Altitudes of shore-lines and their differences	416
Appendix B ON THE DEFORMATION OF THE GEOID BY THE REMOVAL, THEOUGH EVAPORATION, OF	-10
THE WATER OF LAKE BONNEVILLE. By R. S. Woodward	421
Appendix C ON THE ELEVATION OF THE SURFACE OF THE BONNEVILLE BASIN BY EXPANSION DUE	
TO CHANGE OF CLAMATE. By R. S. Woodward	425
Index	427
	701

3,000 copies; bound in dark marcon cloth. Sold by the director of the U. S. geological survey at \$1.50 per copy, its actual cost as computed by the public printer. Documentary edition as follows:

51st congress, | 1st session. | House of representatives. | Mis. doc. | no. 194. | Department of the interior | Monographs | of the | United States geological survey | Volume I | [Seal of the department of the interior] |

Washington | government printing office | 1890

Paper cover bearing title as above; library catalogue slips (sample), verso blank, 1 l.; advertisement of the publications of the survey, pp. i-iv; general title as on cover, verso blank; then follow special title, contents, and remainder of volume as collated for the other edition, except that plates XI, XIV, and XXIII are lacking in the copies of this edition which I have seen, and that plate XXXVI in this edition differs totally from the correspondingly numbered plate in the 3,000 edition. The folded map is loose.

1,734 copies, the "usual number" edition; published under authority of a joint resolution approved July 7, 1882. Of these, a portion were delivered in paper covers, as described; the remainder were bound in sheep, in which form they constitute vol. 17 of the "Miscellaneous documents of the house of representatives for the first session of the fifty-first congress."

MONOGRAPH II.

General title: Department of the interior | Monographs | of the | United States geological survey | Volume II | [Seal of the department of the interior] |

Washington | government printing office | 1882

Special title: United States geological survey | J. W. Powell director | Tertiary history | of the | Grand cañon district | with atlas | by Clarence E. Dutton | captain of ordnance U. S. a. | [Survey design] | Washington | government printing office | 1882

Advertisement of the publications of the survey, verso blank, 11.; general title as above, verso blank; special title as above, verso blank; letter of transmittal to the director, p. v, verso blank; preface, pp. vii-ix, verso blank; contents, including lists of plates and atlas sheets, pp. xi-xiv; abstract of the monograph, pp. 1-8; text, pp. 9-260; index, pp. 261-264. 4°. Plates I-XLII.

CONTENTS OF MONOGRAPH II.

	Page.
A batract of the monograph	1
Chapter I General description of the topographic and geologic features of the Grand canon dis-	•
trict	9
IIThe Mesozoic terraces upon the northern border of the district	26
III.—A description of the Vermilion cliffs and of the valley of the Virgen	51
IV.—The great denudation	61
VThe Toroweap valley and the middle portion of the Grand canon	78
VI.—The Uinkaret plateau	101
VIIA journey from Kanab across the desert to the Kaibab plateau and to the brink of	
the chasm	122
VIIIThe scenery of the Grand canon in the Kaibab division viewed from point Sublime	140
IX.—The amphitheaters of the Kaibab division	157
XStructural geology and evolution of the Kaibab plateau	183
XI.—The Paria plateau and the Marble cañon platform	199
XII.—Physical history and evolution of the Grand canon district	206
XIII.—The excevation of the Grand canon—corrasion and weathering	230.
XIV The excavation of the Grand canon-origin of the details of its erosion	250

A volume of atlas sheets accompanies the text, as follows:

Half-title: United States geological survey | J. W. Powell director | Atlas | to accompany | the Tertiary history | of the | Grand cañon district | Dutton | [Device: geologist's hammers crossed]

Title: Department of the interior | United States geological survey | J. W. Powell director | Atlas | to accompany the monograph | on the | Tertiary history | of the | Grand cañon district | by | capt. Clarence E. Dutton U. S. a. | [Survey design] |

Washington 1882 | Julius Bien & co. lith. New York

Deen

Half-title as above in gilt on front cover; engraved title as above, verso blank, and list of atlas sheets, verso blank, the two constituting one double sheet; twenty-two other sheets, folio and double, measuring from edge to edge about 33 by 20 inches. Twelve are maps, all of which are colored except sheet IV; ten are panoramic and general views, four of which by Holmes are in colors, one by Thomas Moran in black, and five by Holmes in gray tints. The list is as follows:

CONTENTS OF ATLAS TO MONOGRAPH IL.

Sheet.
Title page and table of contents I
Sketch map showing the approximate distribution of the strata in the western part of the southern Plateau province
Sketch map showing the approximate arrangement of the principal faults and displacements in the district of the High plateaus and in the Grand caffou district
Panoramic view of the temples and towers of the Virgen
View of the Torowap valley looking north from Vulcan's throne, and view of the Uinkarst plateau northwest from the same standpoint.
View looking eastward from Vulcan's throne, disclosing the inner garge of the Grand caffon, the great esplanade, and the upper or outer walls on either hand
Map of the Uinkaret plateau
Panoramic views from the summit of mount Trumbull, on the Uinkaret plateau, looking east- ward and southward, with distant glimpses of the Kanab division of the Grand casion and
some of its lateral gorges
the Uinkaret plateau 🕱
Map of the southern portion of the Kaibab plateau, and of the Kaibab division of the Grand cafion, and of the lower portion of the Marble cafionXI, XII, XIII, XIIII, XIII, XIII, XI
The panorama from point Sublime in the Kaibab
The Transept. View of a lateral gorge opening into one of the branches of the Bright angel amphitheater in the Kaibab
View looking from the castern brink of the Kaibab, and overlooking the Marble caffon plat- form
Sheets from the general topographic and geologic atlas of the United States geological survey

3,050 copies of both text and atlas published, being the 3,000 required by law and 50 extras ordered of the public printer by the author; bound in dark marcon cloth. Sold by the director of the U. S. geological survey at \$10 for both parts.

Documentary edition as follows:

48th congress, | 2d session. | House of representatives. | Mis. doc. | no. 35. | Department of the interior | Monographs | of the | United States geological survey | Volume II | [Seal of the department of the interior] |

Washington | government printing office | 1885

Title as above on paper cover; inner title same, verso blank; then follow special title, letter of transmittal, preface, and remainder of volume as collated for the other edition. Atlas as follows:

48th congress, | 2d session. | House of representatives. | Mis. doc. | no. 35. | Department of the interior | United States geological survey | J. W. Powell director | Atlas | to accompany the monograph | on the | | Tertiary history | of the | Grand cañon district | by | capt. Clarence E. Dutton U. S. a. | [Survey design]

· [Washington: government printing office. 1885.]

The atlas of this edition is identical with that of the earlier edition except in binding and cover title. This atlas is not bound, but the sheets are laid loosely inside a heavy-paper cover, on the front of which the above half-title appears.

1,900 copies of text and atlas; published under a joint resolution approved March 2, 1885; about 800 of which were delivered unbound, as described; the remainder

WARMAN.]

were, as usual, bound in sheep as vol. 11 of the "Miscellaneous documents of the house of representatives for the second session of the forty-eighth congress," the 23 atlas-sheets being folded quarto size and laid loosely inside half-sheep covers.

MONOGRAPH III.

General title: Department of the interior | Monographs | of the | United States geological survey | Volume III | [Scal of the department of the interior] |

Washington | government printing office | 1882

Special title: United States geological survey | Clarence King director | Geology | of the | Comstock lode and the Washoe district | with atlas | by George F. Becker | [Survey design] |

Washington | government printing office | 1882

Advertisement of survey publications, pp. i-ii; general title as above, verso blank; special title as above, verso blank; letter of transmittal, p. iii, verso blank; preface, pp. v-vii, verso blank; contents, p. ix, verso blank; list of illustrations (in the text), p. xi, verso blank; list of atlas-sheets, p. xiii, verso blank; brief outline of results, p. xv, verso blank; text, pp. 1-404; note to chap. iii, pp. 405-408; index to mining claims, pp. 409-412; general index, pp. 413-422. 4°. Plates 1-V11; figs. 1-33.

Mr. King's name appears on the title-page of this monograph because it was projected and work on it was begun under his directorship.

CONTENTS OF MONOGRAPH III.

	Page.
Letter of transmittal	. ш
Preface	. v
Contents	. IX.
List of illustrations	. XI
List of atlas sheets	. xiii
Brief outline of results	. xv
Chapter I.—The Comstock mines	
II,-Previous investigations of the Comstock lode	
III.—Lithology	
Section 1. The rocks of the Washoe district	
2. The decomposition of the rocks	
3. Propylite	
4. Detailed description of slides	
Description of illustrations	
Tables of analyses and assays	
IVStructural results of faulting	
VThe occurrence and succession of rocks	
VI.—Chemistry	
VII.—Heat phenomena of the lode	
Section 1. General discussion	
2. Thermal survey	. 214
VIII.—The lode	. 266
IXOn the thermal effect of the action of aqueous vapor on feldspathic rocks (kaolini-	
sation), by Carl Barus	
X.—On the electrical activity of ore bodies, by Carl Barus	. 309
XI.—Sammery	
Note to Chapter III (on the determination of feld'spars by Szabo's method)	405
Index to the mining claims	409
General index	. 415

A volume of atlas sheets accompanies the text, as follows:

Half-title: United States geological survey | Clarence King director | Atlas | to accompany the | geology of the Comstock lode | and the | Washoe district | Becker | [Geologist's hammers crossed]

Bull. 100----7

Title: Department of the interior | United States geological survey | Clarence King director | Atlas | to accompany the monograph | on the | geology | of the | Comstock lode | and the | Washoe district | by | George F. Becker | [Survey design] |

Washington | 1882 | Julius Bien & co. lith. New York

Half-title as above in gilt on front cover; XXI engraved sheets, of which I, II, XII, and XXI are single, the others double, I bearing the title as given above, and II the contents, verso of both blank. The double sheets measure, from edge to edge, about 33 by 20 inches. The full list is as follows:

CONTENTS OF ATLAS TO MONOGRAPH III.

CONTENTS OF ATLAS TO MONOGRAPH III.	
Title	Sheet.
Contents	1
Map of the Washoe district, showing mining claims	
Geological map of the Washoe district	17
Vertical cross-sections of the Comstock lode, through the Utah, Sierra nevada, Union, and C. & C. shafts.	v
Vertical cross-sections of the Comstock lode, through the Sutro tunnel and the Forman shaft. Vertical cross-sections of the Comstock lode, through the Combination, Yellow jacket, Belcher,	vi
and Savage shafts	VII
Horizontal cross-section of the Constock lode on the Sutro tunnel level (1,900 feet). North end	VIII
Ditto. South end	IX
Vertical longitudinal projection of the Comstock lode, showing the position of ore-bodies from the Utah to the Potosi	x
Ditto. From the Bullion-Ward to the Baltimoro consolidated	 X1
Ditto. From the Overman to the Silver hill	XII
Comstock mine maps: no. 1, Utah, Sierra nevada	хш
Ditto, no. 2. Sierra nevada, Union, Mexican	XIV
Ditto, no. 3. Ophir, California, Con. Virginia, Best & Belcher	xv
Ditto, no. 4. Gould & Curry, Savage, Hale & Norcross, Chollar	XVI
Ditto, no. 5. Potosi. Bullion, Exchequer, Alpha, Imperial	XVII
Ditto, no. 6. Challenge, Confidence, Yellow jacket, Kentuck, Crown point, Belcher.	xvm
Ditto, no. 7. Segregated belcher. Overman, Caledonia, New York	XIX
Ditto, no. 8. Lady Washington, Alta, Justice Woodville, Silver hill, Succor, Niagara	XX
Ditto, no. 9. Knickerbocker, Baltimore consolidated	XXI

3,075 copies of both text and atlas published, the 3,000 required by law and 75 extras ordered of the public printer by the author; bound in dark maroon cloth. Monograph III is sold by the director of the survey at cost price, \$11 for both parts. Documentary edition as follows:

47th congress, | 1st session. | House of representatives. | Mis. doc. | no. 52. | Department of the interior | Monographs | of the | United States geological survey | Volume III | [Seal of the department of the interior]

Washington | government printing office | 1882

Title as above on paper cover; advertisement of survey publications, pp. i-ii; inner title same as cover title, verso blank; special title, letter of transmittal, preface, and remainder of volume as collated for the other edition. Atlas as follows:

47th congress, | 1st session. | House of representatives. | Mis. doc. | no. 52. | Department of the interior | Monographs | of the | United States geological survey | Volume III | Atlas | [Seal of the department of the interior] |

Washington | government printing office | 1882

Paper cover with title as above; then follow the XXI engraved sheets as in the other edition, from the same plates.

98

WARMAN.]

1,900 copies of text and atlas, the "usual number," published under a joint resolution approved July 7, 1882. Of these, about 800 were delivered in paper covers, as described; the remainder were printed later and bound in sheep as vol. 17 (2 parts) of the "Miscellaneous documents of the house of representatives for the first session of the forty-seventh congress."

MONOGRAPH IV.

General title: Department of the interior | Monographs | of the | United States geological survey | Volume IV | [Seal of the department of the interior] |

Washington | government printing office | 1883

Special title: United States geological survey | Clarence King director | Comstock | mining and miners | by Eliot Lord | [Survey design] |

Washington | government printing office | 1883

Advertisement of survey publications, pp. i-ii; general title as above, verso blank; special title as above, verso blank; letter of transmittal, p. vii, verso blank; preface, pp. ix-x; contents (including list of plates), pp. xi-xiv; text, pp. 1-414; appendix (tabular), pp. 415-446; index, pp. 447-451. 4^o. Plates I-III. (plate III being the same as plate III of the atlas accompanying monograph III, by Becker).

Mr. King's name appears on the title-page of this monograph because it was projected and work on it begun under his directorship.

CONTENTS OF MONOGRAPH IV.

	Page.
Chapter I.—The discovery of gold	1
II.—The Gold caffon placer mining colony	15
II.—The discovery of the Comstock lode	33
IV.—The mining camp	56
VThe foundation of a great mining town	77
VI.—The inevitable litigation	97
VII.—Constructive and disorganizing agencies	109
VIII.—Interminable litigation	. 131
IX.—Industrial conflicts	181
XThe mining city	198
XI.—Six years of progress	216
XII.—The contests with water	230
XIII.—A controlling combination	244
XIVA hazardous task	263
XV.—A fortunate deliverance	278
XVI.—The great bonanza	301
XVII.—Feats of labor	322
XVIII.—The laborers of Washoe	355
XIX.—Pains and perils of mining	389
XXA significant contrast	407
Appendix (tablue)	. 415

3,000 copies; bound in dark maroon cloth. Issued in the summer of 1884. Monograph IV is sold by the director of the survey at cost price, \$1.50 a copy.

Documentary edition as follows:

47th congress, | 1st session. | House of representatives. | Mis. doc. | no. 51. | Department of the interior | Monographs | of the | United States geological survey | Volume IV | [Seal of the department of the interior] |

Washington | government printing office | 1883

Paper cover with title as above; advertisement of the publications of the survey, pp. i-ii; general title as on cover, verso blank; then follow special title, letter of transmittal, preface, and remainder of volume as collated above for the other edition.

D- ---

1,900 copies, the "usual number" edition; published under authority of a joint resolution approved July 7, 1882. Of these, about 800 were delivered unbound, as described; the remainder were printed later and bound in sheep, in which form they constitute vol. 16 of the "Miscellaneous documents of the house of representatives for the first session of the forty-seventh congress."

MONOGRAPH V.

General title: Department of the interior | Monographs | of the | United States geological survey | Volume v | [Seal of the department of the interior] |

Washington | government printing office | 1883

Special title: United States geological survey | Clarence King director | The | copper-bearing rocks | of | lake Superior | by Roland Duer Irving | [Survey design] |

Washington | government printing office | 1883

General title as above, verso blank; special title as above, verso blank; letter of transmittal by Raphael Pumpelly, in charge of division of mining geology, to the director, p. v, verso blank; letter of transmittal by the author to Raphael Pumpelly, p. vii, verso blank; contents, p. ix, verso blank; illustrations, pp. xi-xvi; text, pp. 1-430; notes, pp. 431-446; index, pp. 447-464. 4°. Plates I-XXIX; figs. 1-37.

Mr. King's name appears on the title-page of this monograph because it was projected and work on it was begun under his directorship.

CONTENTS OF MONOGRAPH V.

	Page.
Chapter IIntroductory	
Literature	
Chapter IIExtent and general nature of the Keweenaw series	
Chapter IIILithology of the Koweenaw series	
Section IBasic original rocks	. 35
Section II.—Acid original rocks	. 91
Section III Summary view of the original rocks of the Keweenaw series	. 126
Section IV.—Detrital rocks	. 127
Chapter IVStructural features of the three classes of rocks of the Kewcenaw series	. 134
Chapter VGeneral stratigraphy of the Keweenaw series	. 152
Chapter VIThe Keweenawan rocks of the south shore of lake Superior	161
Introductory	, 161
Section IKeweenaw point	163
Section IIThe region between Portage lake and the Ontonagon river	196
Section III.—The south range	201
Section IV The region between the Ontonagon river and Numakagon lake of Wisconsin,	
including the Porcupine mountains	206
Section VNorthwestern Wisconsin and the adjoining part of Minnesota	234
Chapter VII The Keweenawan rocks of the north and east shores of lake Superior	260
Introductory	260
Section I.—The Minnesota coast	263
Section II.—Isle Royale to Nipigon bay	329
Section III Michipicoten island and the east coast of lake Superior	
Chapter VIII Relations of the Keweenaw series to the associated formations	
Section I To the newer formations	
Section II.—To the older formations	
Chapter IXStructure of the lake Superior basin	
Chapter XThe copper deposite	
Notes	

3,000 copies; bound in dark maroon cloth. Monograph v is sold by the director of the survey at \$1.85 a copy, cost price.

Documentary edition as follows:

47th congress, | 1st session. | House of representatives. | Mis. doc. | no. 50. | Department of the interior | Monographs | of the | United WARMAN.]

Washington | government printing office | 1884

Title as above, verso blank; then follow special title, letters of transmittal, and remainder of volume as collated above for the other edition.

1,900 copies, the "usual number" edition; published under authority of a joint resolution approved July 7, 1882. Of these, about 800 were delivered unbound, as described; the remainder were printed later and bound in sheep, in which form they constitute vol. 15 of the "Miscellaneous documents of the house of representatives for the firs session of the forty-seventh congress."

MONOGRAPH VI.

General title: Department of the interior | Monographs | of the | United States geological survey | Volume VI | [Seal of the department of the interior] |

Washington | government printing office | 1883

Special title: United States geological survey | J. W. Powell director | Contributions | to the knowledge of the | older Mesozoic flora of Virginia | by William Morris Fontaine | [Survey design] |

Washington | government printing office | 1883

General title as above, verso blank; special title as above, verso blank; letter of transmittal to the director, p. v, verso blank; contents, p. vii, verso blank; illustrations, pp. ix-xi, verso blank; text, pp. 1-128; explanation of plates, pp. 129-140; index, pp.141-144; plates I-LIV, facing each of which is its explanation, recto blank, these explanations being a repetition of those on pp. 129-140. 4°.

CONTENTS OF MONOGRAPH VI.

Page. Letter of transmittal..... v Part I.—The geology of the Mesozoic areas 1 IL.—The fossil flora 10 Description of the species 10 Fruits of cycads 85 Undetermined plants..... 90 General observations on the flora..... 92 III.—The older Mesozoic flora of North Carolina..... 97 General remarks and conclusions 121 Explanation of plates..... 129

3,000 copies; bound in dark maroon cloth. Sold by the director of the survey at the price of \$1.05 a copy, its actual cost as estimated by the public printer. Documentary edition as follows:

47th congress, | 2d session. | House of representatives. | Mis. doc. | no. 43. | Department of the interior | Monographs | of the | United States geological survey | Volume VI | [Seal of the department of the interior] |

Washington | government printing office | 1883

Paper cover with title as above; inner title same, verso blank; special title, letter of transmittal, contents, and remainder of volume as in the other edition.

1,900 copies, the "usual number" edition; published under authority of a joint resolution approved July 7, 1882. Of these about 800 were delivered unbound, as described; the remainder were printed later and bound in sheep, in which form they constitute vol. 14 of the "Miscellaneous documents of the house of representatives for the second session of the forty-seventh congress."

MONOGRAPH VII.

General tille: Department of the interior | Monographs | of the | United States geological survey | Volume VII | [Seal of the department of the interior] |

Washington | government printing office | 1884

Special title: United States geological survey | J. W. Powell director | Silver-lead deposits | of | Eureka Nevada | by Joseph Story Euretis | [Survey design |]

Washington | government printing office | 1884

. General title as above, verso blank; special title as above, verso blank; letter of transmittal by G. F. Becker, in charge of Pacific division, to the director, p. v, verso blank; contents, p. vii, verso blank; illustrations, p. ix, verso blank; preface, pp. xi-xii; brief outline of results, p. xiii, verso blank; text, pp. 1-193, verso blank; index, pp. 195-200. 4^{-.}. Plates 1-XV1; figs. 1-10.

CONTENTS OF MONOGRAPH VII.

D----

	Page.
Letter of transmittal	v
Contents	VII
Illustrations	1X
Preface	XI
Brief outline of results	XIII
Chapter IGeneral description of Eureka district	1
II.—Surface geology	5
III Structure of Prospect mountain	' 11
IV.—Structure of Ruby hill	19
V Ores of Prospect mountain and Ruby hill	51
VI The ore deposits	64
VIL The source of the ore	80
VIIIThe manner of deposition of the ore	93
IX Water	107
X.= Do the Ruby hill deposits form a lode	111
XI. Assaying	120
XII. Prospecting	139
XIII. Tribute system	150
XIV.– Timbering in the Euroka mines	153
XV Metallurgy	158
XVIAdams hill	165
XVII. Future of Eureka district	169
XVIII.—Summary	175
Index	195

3,125 copies published, being the 3,000 required by the law relating to these monographs, and 125 extras ordered of the public printer by the anthor. Bound in dark maroon cloth. Sold by the director of the survey at \$1.20 per copy, cost price. Documentary edition as follows:

48th congress, | 1st session. | House of representatives. | Mis. doc. | no. 72. | Department of the interior | Monographs | of the | United States geological survey | Volume VII | |Seal of the department of the interior | |

Washington | government printing office | 1884

Paper cover with title as above; inner title same, verso blank; special title, letter of transmittal, contents, and remainder of volume as in the other edition.

1,900 copies, the "usual number" edition; published under authority of a joint resolution approved July 7, 1892. Of these, about 800 were delivered unbound, as described; the remainder were printed later and bound in sheep, in which form they

constitute vol. 37 of the "Miscellaneous documents of the house of representatives for the first session of the forty-sighth congress."

MONOGRAPH VIII.

General title: Department of the interior | Monographs | of the | United States geological survey | Volume VIII | [Seal of the department of the interior] |

Washington | government printing office | 1884

Special title: United States geological survey | J. W. Powell director | Paleontology | of | the Eureka district | by Charles Doolittle Walcott | [Survey design] |

Washington | government printing office | 1884

General title as above, verso blank; special title as above, verso blank; letter of transmittal by the author to Mr. Arnold Hagne, geologist in charge, p. v., verso blank; letter of transmittal by Mr. Hagne to the director, p. vii, verso blank; preface, p. ix, verso blank; contents, p. xi, verso blank; illustrations, p. xiii, verso blank; summary of results, pp. 1-9, verso blank; text, pp. 11-285, verso blank; index, pp. 287-298. 4°. Plates I-XXIV; figs. 1-7. The 24 plates are grouped together after the index, and facing each plate is its explanation; this leaf of explanations, if the latter occupy but a page, precedes the plate and its recto is blank, but if the explanations require both sides of the leaf, the latter follows the plate. The department seal in the general title of this monograph and the later ones differs slightly from that in the earlier ones.

CONTENTS OF MONOGRAPH VIII.

Page. Letter of transmittal to Mr. Arnold Hague, by the author..... Letter of transmittal to the director, by Mr. Arnold Hague VII Preface 1X Summary of results..... 1 Fossils of the Cambrian 11 Observations on Olenellus Howelli 32 Fossils of the lower Silurian..... 65 Fossils of the Devonian..... 99 Fossils of the Carboniferons..... 212 Systematic list of species..... 268 Paleozoic section in central Nevada..... 283

3,050 copies—being the 3,000 required by the law relating to these monographs, and 50 extras ordered of the public printer by the author. Bound in dark maroon cloth. Sold by the director of the survey at \$1.10 per copy, cost price.

Documentary edition as follows:

48th congress, | 1st session. | House of representatives. | Mis. doc. | no. 73. | Department of the interior | Monographs | of the | United States geological survey | Volume VIII | [Seal of the department of the interior] |

Washington | government printing office | 1884

Title as above verso blank; followed by special title, letters of transmittal, proface, contents, etc., as in the other edition.

1,900 copies, being the "usual number" edition; published under authority of a joint resolution approved July 7, 1882. Of these, about 800 were delivered unbound; the remainder were printed later and bound in sheep as vol. 38 of the "Miscellaneous documents of the house of representatives for the first session of the forty-eighth songress."

ł

MONOGRAPH IX.

General title: Department of the interior | Monographs | of the | United States geological survey | Volume IX | [Seal of the department of the interior] |

Washington | government printing office | 1885

Special title: United States geological survey | J. W. Powell director | Brachiopoda and Lamellibranchiata | of the | Raritan clays and greensand marks | of | New Jersey | by | Robert P. Whitfield | [Survey design] |

Washington | government printing office | 1885

General title as above, verso blank; special title as above, verso blank; contents, p. v, verso blank; illustrations, p. vii, verso blank; letter of transmittal by Geo. H. Cook, state geologist of New Jersey, to the director (which includes a "Sketch of the geology of the Cretaceous and Tertiary formations of New Jersey"), pp. ix-xiii, verso blank; letter of transmittal by the author to Prof. Cook, p. xv, verso blank; preliminary remarks, pp. xvii-xx; half-title, "Brachiopoda and Lamellibranchiata of the Raritan clays and greensand marls of New Jersey, by R. P. Whitfield," p. 1, verso blank; half-title, "Brachiopoda," p. 3, verso blank; text, pp. 5-15, verso blank; half-title, "Lamellibranchiata," p. 17, verso blank; text, pp. 19-252; appendix, pp. 253-264; index, pp. 265-269; plate explanations, pp. 270, 272, 274, and each even page consecutively to and including 338, rectos blank, each explanation facing the plate to which it pertains. 4°. Plates i-xxxv; figs. 1 and 2; map in pocket.

CONTENTS OF MONOGRAPH IX.

Dene

	Page.
Letter of transmittal from Prof. George II. Cook	IX
Sketch of the geology of the Cretaceous and Tertiary formations of New Jersey	21
Letter of transmittal from Prof. Robert P. Whitfield	XV
Proliminary remarks	XVII
Brachiopoda	3
Section I.—Brachiopoda of the marl beds	5
Lamellibranchiata	17
Section IILamellibranchiata from the Raritan clays	22
III.—Lamellibranchiata from the lower marl beds	29
IV.—Lamellibranchiata from the middle marl boda	194
VLamellibranchiata from the base of the upper marks	205
VILamellibranchiata from the Eccene marla	222
VII.—Unionidæ from the Camden clays	243
VIIIClassified list of the species	253

3,000 copies; bound in dark maroon cloth. Sold by the director of the survey at cost price, \$1.15 a copy.

Documentary edition as follows:

48th congress, | 1st session. | House of representatives. | Mis. doc. | no. 74. | Department of the interior | Monographs | of the | United States geological survey | Volume IX | [Seal of the department of the interior] |

Washington | government printing office | 1885

Paper cover with title as above; inner title same, verso blank; special title, contents, illustrations, and remainder of collation as in the other edition.

1,900 copies, the "usual number" edition; published under authority of a joint resolution approved July 7, 1882. Of these, about 800 were delivered unbound, as described; the remainder were printed later and bound in sheep, in which form they constitute vol. 39 of the "Miscellaneous documents of the house of representatives for the first session of the forty eighth congress."

The geological survey of New Jersey purchased of the public printer 1,050 copies, unbound, of this work, and issued them with the following title:

Geological survey of New Jersey | George H. Cook, state geologist | Brachiopoda and Lameflibranchiats | of the | Raritan clays and greensand marls | of | New Jersey | by | Robert P. Whitfield | [Seal of the state of New Jersey] |

John L. Murphy | State Gazette printing office, Trenton, N. J. | 1886

Title as above, verso blank; contents, illustrations, letters of transmittal, and remainder of the work precisely as collated above except that page xiii, which contains the closing portion of the letter of transmittal of Geo. H. Cook, state geologist of New Jersey, was reset for the purpose of changing the address of the letter to "His excellency Leon Abbett, governor and ex-officio president of the board of managers of the geological survey of New Jersey."

MONOGRAPH X.

General title: Department of the interior | Monographs | of the | United States geological survey | Volume x | [Seal of the department of the interior] |

Washington | government printing office | 1886

Special title: United States geological survey | J. W. Powell, director | Dinocerata | a | monograph | of an | extinct order of gigantic mammals | by | Othniel Charles Marsh | [Survey design] |

Washington | government printing office | 1886

General title as above, verso blank; special title as above, verso blank; letter of transmittal, dated December 18, 1884, verso blank; table of contents, p. VII, verso blank; illustrations (list of plates and list of woodcuts), pp. ix-xvi; preface, pp. xvii-xviii; introduction, pp. 1-10; text, pp. 11-191, verso blank; appendix: synopsis of dinocerata, pp. 193-223, verso blank, and bibliography, pp. 225 237, verso blank; index, pp. 239-243. 4°. Plates I-LVI; figs. 1-200. The plates are assembled after the index. Six of them (I, IX, XXVII, XLI, XLII, LV) are double, and one (LVI) is dissected and mounted on cloth, it being about 23½ by 16½ inches in size. Preceding each plate is a leaf bearing on verso the plate explanation and on recto the plate number.

CONTENTS OF MONOGRAPH X.

	Paga
Lotterof transmittal	v
Table of contents	VII
List of illustrations.	IX
Preface	. XVII
Introduction	1
Chapter I. The skull	11
II. The lower jaw	35
11I. The teeth.	41
IV. The brain	53
V. The cervical vertebree	69
VI. The dorso-lumbar vertebræ	79
VII. The fore limbs	87
VIII. The fore limbs (continued)	101
IX. The ribs and sternum	129
X. The pelvic arch and tail	135
XI. The hind limbs	139
XII. The hind limbs (continued)	145
XIII. Restorations of Dinoceras and Tinoceras	165
XIV. Conclusion	169
AppendixSynopsis	193
Bibliography	225
Postscript	237

Deme

3,000 copies, the number required by the law relating to these monographs; bound in dark marcon cloth. Sold by the director of the survey at \$2.70 a copy, cost price-Documentary edition as follows:

49th congress, | 1st session. | House of representatives. | Mis. doc. | no. 305. | Department of the interior | Monographs | of the | United States geological survey | Volume x | [Seal of the department of the interior | |

Washington | government printing office | 1886

Paper cover with general title as above; inner title same, verso blank; special title, letter of transmittal, and remainder of collation as in the other edition.

1,900 copies, the "usual number" edition; published under authority of a joint resolution approved July 7, 1882. Of these, a portion (about 800) were delivered unbound, as described; the remainder were printed later and bound in sheep, in which form they constitute a part of vol. 2 of the "Miscellaneous documents of the house of representatives for the first session of the forty-ninth congress."

To save trouble and delay in transmitting proof-sheets back and forth between himself and the government printing office at Washington, the author procured a font of pica type, such as is used by that office in the monographs of the survey, and had the material put in type at New Haven and electrotyped, and from these plates had, by permission of the director, 500 large-paper copies struck off for his own use in advance of the official edition, which was somewhat delayed; titles and collation as follows:

Half-title: Dinocerata | a | monograph | of an | extinct order of gigantic mammals | by | Othniel Charles Marsh

Title: United States geological survey | Volume x | Dinocerata | a | monograph | of an | extinct order of gigantic mammals | by | Othniel Charles Marsh | [Survey design] |

Washington | 1884

Half-title as above on board cover; title as above, verso blank; letter of transmittal to the director, dated Dec. 18, 1884, p. v, verso blank; table of contents, p. vii, verso blank; lists of illustrations, pp. ix-xvi; preface, pp. xvii-xviii; introduction, pp. 1-10; text, pp. 11-191; appendix, pp. 193-223; bibliography of dinocerata, pp. 225-237; followed by plates I-LVI, each preceded by a leaf bearing on verso the plate explanation and on recto the plate number. No index. The text and appendix contain 200 wood-cuts. The size of the type page is about the game as that of the official editions, but the paper used is considerably larger, a leaf measuring about $10\frac{1}{2}$ by 14 inches.

These 500 copies were issued in three forms of binding: the first lot with pasteboard covers and half-title thereon, as described above, another lot in green cloth, and the remainder in half-morocco.

MONOGRAPH XI.

General title: Department of the interior | Monographs | of the | United States geological survey | Volume XI | [Seal of the department of the interior] |

Washington | government printing office | 1885

Special title: United States geological survey | J. W. Powell director | Geological history | of | lake Lahontan | a Quaternary lake of northwestern Nevada | by | Israel Cook Russell | [Survey design] |

Washington | government printing office | 1885

۰.

MONOGRAPH XI.

General title as above, verso blank; special title as above, verso blank; letter of transmittal to the director by G. K. Gilbert, geologist in charge of the division of the Great basin, p. v, verso blank; preface, pp. vii-viii; contents, pp. ix-xi, verso blank; illustrations, pp. xiii-xiv; text, pp. 1-283, verso blank; index, pp. 285-288. 4°. Plates I-XLVI (the last one being a folded map in pocket of cover); figs. 1-36.

CONTENTS OF MONOGRAPH XI.

	Page.
Letter of transmittal	v
Preface	. vii
A betract of monograph	1
Chapter I.—Introductory :	
The field of study	6
The Great basin	7
Explorations	15
Chapter II.—Genesis of lake Labontan :	
The formation of lacustral basins	23
Origin of the Lahontan basin	24
Geographical extent of lake Lahontan	28
The hydrographic basin	28
The lake basin	31
Qnestion of ontlet	32
Chapter III.—Physiography of the Lahontan basin:	
Valleys	36
Monntains	38
Rivers	40
The Humboldt	40
Quinn river	41
The Truckee	42
The Carson	43
The Walker	45
Springs	47
Extinct springs	54
Lakes	55
Honey lake, California	55
Pyramid lake, Nevada	56
Winnemucca lake, Nevada	63
Humboldt lake, Nevada	66
North Carson lake, Nevada	68
South Carson lake, Nevada	68
Walker lake, Nevada	69
Tahoe lake, Nevada and California	71
Soda lakes, near Rugtown, Nevada	73
Playa-lakes and playas	81
Chapter IVPhysical history of lake Lahontan:	
Section 1. Shore phenomena in general	87
Terraces	88
Sea-cliffs	89 00
Bars Embankments	90 93
Deltas	96 98
•	99 99
Section 2. Shore phenomena of lake Labontan	100
Bars and embankments	100
Embankments at the west end of Humboldt lake	105
Embankments at the west end of ridmoont fate	112
Embankments at Buffalo springs, Novada	115
Deltas	123
Section 3. Sediments of lake Lahontan	124
Exposures in the caffon of the Humboldt river	126
Exposures in the callon of the Truckee river	120
Exposures in the canon of the Carson river	137
Exposures in the callon of the Walker river	138
Generalized section of Labortan sediments	143
Exceptional sedimentary deposits	146

. .

Section 3. Sediments of lake Lahontan-conti	nued.	
Pumiceous dust		,
White marl		
Æolian sands		
Section 4. Ancient stream channels		
Section 5. Illustrations of geological structur	re	
	· · · · · · · · · · · · · · · · · · ·	
	· · · · · · · · · · · · · · · · · · ·	
	· · · · · · · · · · · · · · · · · · ·	
	· · · · · · · · · · · · · · · · · · ·	
	•••••••••••••••••••••••••••••••••••••••	
Chapter V.—Chemical history of lake Lahontan.	•••••••••••••••••••••••••••••••••••••••	
	F8	
	· · · · · · · · · · · · · · · · · · ·	
	· · · · · · · · · · · · · · · · · · ·	
	· · · · · · · · · · · · · · · · · · ·	
	ion	
	· · · · · · · · · · · · · · · · · · ·	
• • • • • • • • • • • • • • • • • • • •	n .'	
	••••••	
	study of thinolite	
	J	
-	•••••••••••••••••••••••••••••••••••••••	
	es, castles, crags, etc	
••• •	•	
	· · · · · · · · · · · · · · · · · · ·	
The freshening of lakes by desiccation	•••••••••••••••••••••••••••••••••••••••	•
Buffalo springs salt works		•
5	· · · · · · · · · · · · · · · · · · ·	
Sand spring salt works		
Chapter VILife history of lake Lahontan		
Chapter VII Résumé of history of lake Lahont	an	
Chapter VIIIQuaternary climate		
Chapter IX Geological age of lake Lahontan		
Chapter X Post-Lahoutan orographic movemen		
Index		

3,025 copies published, the 3,000 required by law and 25 extras ordered by the author. Sold by the director of the survey at \$1.75 a copy, the cost of publication. Documentary edition as follows:

49th congress, | 1st session. | House of representatives. | Mis. doc. | no. 304. | Department of the interior | Monographs | of the | United States geological survey | Volume XI | [Seal of the department of the interior] |

Washington | government printing office | 1885

Paper cover bearing title as above; inner title same, verso blank; then follow special title, letter of transmittal, preface, and remainder of volume as collated above for the other edition.

1,900 copies, being the "usual number" edition; published under authority of a joint resolution approved July 7, 1882. Of these, a portion (about 600) were delivered unbound, as described; the remainder were printed later and bound in aheep as a portion of vol. 2 of the "Miscellaneous documents of the house of representatives for the first session of the forty-ninth congress."

MONOGRAPH XII.

General title: Department of the interior | Monographs | of the | United States geological survey | Volume XII | [Seal of the department of the interior] |

Washington | government printing office | 1886

Special title: United States geological survey | Clarence King, director | Geology | and | mining industry | of | Leadville, Colorado | with atlas | by | Samuel Franklin Emmons | [Survey design] |

Washington | government printing office | 1886

General title as above, verso blank; special title as above, verso blank; letter of transmittal by the author to J. W. Powell, director, p. v. verso blank; preface, pp. vii-xi, verso blank; contents (of the whole volume), pp. 13-23, verso blank; list of illustrations (in the volume of text), pp. xxv-xxvi; list of atlas sheets, pp. xxvii-xxviii; brief outline of results, p. xxix, verso blank; half-title to part I, p. 1, verso blank; text of part I, pp. 3-313, verso blank; half-title of appendix A, p. 315, verso blank; contents of appendix A (repeated), pp. 317-318; text of appendix A, pp. 319-362; half-title to part 11, p. 363, verso blank; contents of part 11 (repeated), p. 365; list of illustrations of part II (repeated), p. 366; text of part II, pp. 367-584; half-title of appendix B, p. 585, verso blank; contents of appendix B (repeated), p. 587, verso blank; text of appendix B, pp. 589-608; half-title of appendix C, p. 609, verso blank; contents of appendix C (repeated), pp. 611-612; text of appendix c, pp. 613-747, verso blank; plates XXIII-XLV (which pertain to appendix C); list of metallurgical plates (also contained, in an abridged form, in the general list of illustrations at the beginning of the volume), pp. 749-750; index of letters used on plates (xxiii-xlv), p. 751, verso blank; index (to the whole volume), pp. 753-770. 4°. Plates I-XLV; figs. 1-6.

Mr. King's name appears on the title-page of this monograph because it was projected and work on it was begun under his directorship.

CONTENTS OF MONOGRAPH XII.

Letter of transmittal	111
Preface	v
Table of contents	xm
List of illustrations	XXV
Lint of atlas sheets	
Brief outline of results	XXIX

PART I.

Geology.

CHAPTER I.

Leadville	Its position, discovery, and development	1
	graphical description	
	es of approach	
	wery of the precious metals	
	lopment of mines	
	th of the city	
	Botion	

Page

110 PUBLICATIONS OF THE U.S. GEOLOGICAL SURVEY. [MILL 100.

CHAPTER II.

CARFINA 11.	
1	Page.
General geology of the Mosquito range	19
Rocky mountains in Colorado	19
Eastern uplift	29
The parks	22
Western uplift	23
Mountain structure.	
Mosquito range-Topography	27
Geological history	
Mineral deposition	
Structural results of the dynamic movements	34 .
Displacement	39
General orosion—Arkansas valley crusion	40
Glacial erosion	
Stream erosion-Valleys	42
• •	~

CHAPTER III.

Rock formations	45
Sodimentary rocks	45
Archean formations	45
(iranite	46
Gneiss	48
Amphibolite	50
Relative ago	51
Paleozoic formations	53
Cambrian	58
Lower quartzite	56
Silurian	60
White limestone	60
Parting quartzite	61
Corresponding beds in Colorado range	62
Carboniferous	63
Blue or ore-bearing limestone	63
Its composition	64
Weber shales	67
Weber grits	68
Upper coal measures	69
Mesozoic formations	70
Quaternary formations	71
Glacial or lake beds	71
Recent or post-glacial	73
Distribution of sedimentary formations	73
Eruptive or igneous rocks	74
Secondary eruptives	74
Mount Zion porphyry White porphyry	76
Lincoln porphyry	78
Gray porphyry	80
Sacramento porphyry	81
Pyritiferous porphyry	82
Mosquito porphyryGreen porphyrySilverheels porphyry	83
Diorite	84
Porphyrite	85
Tertiary eruptives	86
Rhyolite	87
Trachyte—Andesito	88
	·· 、

CHAPTER IV.

Descriptive geology of the Mosquito range	90
Introductory	90
Surface features	91
Glacial formations	92
Post-glacial formations – Archean exposures	93
Northeastern division	94
Middle eastern division	

.

MONOGRAPH XII.

,

WARMAN.]

.

Descriptive geology of the Mosquito range—continued. Southern division	Page. 169
Northwestern division	
CHAPTER V.	
Descriptive geology of Leadville and vicinity	202
General structure	202
Distribution of porphyry bodies	206
Area east of Mosquito fault	209
Area between Mosquito and Ball mountain faults	215
Area between Ball mountain and Weston faults	219
Area between Weston and Mike faufts	226
Area north of Breece fault	237
Area between Mike and Iron-dome faults	244
Area between Iron-dome and Carbonate faults	248
Little stray horse syncline	253
Fryer hill	255
Prospect mountain	257

CHAPTER VI.

cussion of geological phenomena	
Sedimentary rocks	
Archean	
Paleozoic	
Dolomitic sediments	
Serpentine	
Origin of the serpentine	
Structural features	
Folds and faults	
Hade of faults	
The one-sided or S-shaped fold	
Eruptive rocks	
Age	
Manner of occurrence-Intrusive sheets	
Dikes	
Relation of form to composition	
Amount of intrusive force	
Source of intrusive force	
Why intrusive and not surface flows	
Internal structure	
Orthoclastic and plagioclastic rocks	
Distribution of intrusive rocks in the Rocky mountains	
Contact metamorphism	
Nonabsorption of sedimentary rocks by eruptive masses	

APPENDIX A, BY WHITMAN CROSS.

Petrography.

i cuography.	
L oduction	319
Discussion of elassification in general	319
Classification of Monguito range eruptives	322
1 ereruptives.	323
Quartz-porphyry	323
Diorite	333
Porphyrite	334
a nger cruptives	345
Rhyolite	345
-Andeaite	353
** * amé	354
Rock structures observed-Individual rock types	355
Mutual relations of rock type-Rock constituents-Their decomposition	356
Negative observations-Chemical composition	357
s upon the Henry mountain rocks	359
Hornblendic rocks	359
Augitic rocks	361
Résumé	362

.

.

-

.

PART II.

--

Mining Industry.

CHAPTER I.

•

.

	açe.
Ore deposits	
Classification of ore deposits in general	367
Leadville deposite	375
Manner of occurrence	375
Composition	376
Distribution	877
Secondary alterationMode of formation	378
Age of deposits-Origin of the metallic contents	379

CHAPTER II.

Iron hill group of mines	380
Iron hill	380
General description	380
Geological structure	381
Later intrusive sheets	382
White porphyry	383
Blue limestone—Silurian—Cambrian—Iron fault	384
California fault	385
Dome fault–Emmet fault–Dome Hill	386
Ore deposite	398
Mine workings	369
North iron hill	401
General geological structure	401
Iron faultAdelaide fault-Rock formations	402
Ore deposits	404
Mine workings	405

CHAPTER III.

Carbonate hill group of mines
General structure
Rock formations
Carlonate fault
Pendery faultMorning star fault -Ore deposits
Southwest slope of carbonate hill
Southern group of mines
Northern group of mines

CHAPTER IV.

CHAPTER IV.	
yer hill group of mines	
General description	
Rock formations	
Gray porphyry	
White porphyry	
Weber quartzite-Blue limestone	
Gangue -Ore deposits	
Parting quartzite-White limestone-Lower quartzite	
Explanation of Fryer hill map	
Mine workings	
Résumé	

CHAPTER V.

CHATTER V.	
Other groups of mines	493
Mines and prospects in the Leadville region	
Mines and prospects outside the Leadville district	519

CHAPTER VI.

Genesis of Leadville deposits	539
Manner of occurrence-Why in blue limestone rather than in any other formation	540
Composition of ores	543
Composition of vein materials	556
Ores deposited as sulphides	562
More of formation	565
Origin or source of the metallic minerals	569

APPENDIX B, BY W. F. HILLEBRAND.

Chemistry.

Tables of analyses and notes on methods employed	. 589
Eruptive rocks	. 589
Limestones	
Ores and vein materials	. 599
APPENDIX C, BY ANTONY GUYARD.	
36 - 4 - 11	

Mctallurgy.

Introduction	513
Preliminary conditions of smelting	514
Materials used in smolting	5 36
Plant and smelting operations	85 9
Products of smelting	692
Theoretical discussion	731
Metallurgical plates	749
General index	753

A volume of atlas shocts accompanies the text, as follows.

Department of the interior | United States geological survey | Clarence King director | Atlas | to accompany a monograph | on the | geology and mining industry | of | Leadville | Colorado | by | Samuel Franklin Emmons | [Survey design] |

Washington | 1883 | Julius Bien & co. lith. New York

This atlas consists of 35 engraved sheets; paper cover. Sheets I-III, v, x, xv-xx, xxiv-xxxv, are double; sheets IV, VI-IX, XI-XIV, XXI-XXIII, single. A double sheet measures, from edge to edge, about 33 by 20 inches. Sheet I contains the title, as given above; sheet II, contents; sheet III, legend; then follow topographic and geologic maps and sections, mostly colored, as listed below. The paper cover bears an engraved title very nearly identical with that on sheet I, but enough variations can be detected to show that it is from another plate.

CONTENTS OF ATLAS TO MONOGRAPH XII.	Sheets.
Title	1
List of atlas shoets	n
Legend	111
Central Colorado	ıv
Mosquito range. Topography	v
Mosquito range. Geology	VI, VII
Mosquito range. Geological sections	
Leadville and vicinity. Tepography	
Leadville and vicinity. Geology	
Leadville and vicinity. Geological sections	xvxx11
Iron hill. Geology and mine workings	xxIII
Iron hill. Geological sections	XXIV, XXV
North iron hill. Geology and mine workings	xxvi
North iron hill. Geological sections	xxvii
Carbonate hill. Geology and mine workings	ххун
Carbonate hill. Geological sections	x x i x, x x x
Freyer hill. Geology and mine workings	XXXI
Freyer hill. Geological sections	
Index to shafts on Leadville map	

3,100 copies of both text and atlas published — being the 3,000 required by the law relating to these monographs and 100 extras ordered by the author; the text is bound in dark maroon cloth; the atlas sheets are laid loosely inside a paper cover. Of a portion of the 100 extras, the volume of text was issued in two separately bound parts, part I ending with p. 362, and part II commencing with p. 363 — preceding which, however, are the general and special titles, as in part I. The atlas is identical with the atlas of the regular edition except the paper cover, which in these 100 differs not only in color but to such an extent in particularities of the title it bears as to lead to the conclusion that the title was printed from still another plate.

Bull. 100-8

Page.

114 PUBLICATIONS OF THE U. S. GEOLOGICAL SURVEY. [BULL 160.

Monograph XII is sold by the director of the survey at \$8.40 for both parts, the cost of publication.

Documentary edition as follows:

49th congress, | 1st session. | House of representatives. | Mis. doc. | no. 397. | Department of the interior | Monographs | of the | United States geological survey | Volume XII | [Seal of the department of the interior] |

Washington | government printing office | 1886

Paper cover bearing title as above; inner title same, verso blank; special title, letter of transmittal, preface, and remainder of collation as in the 3,000 edition.

I have not seen a copy of the atlas accompanying the unbound portion of this edition of the text.

1,900 copies, being the "usual number" edition; published under authority of a joint resolution approved July 7, 1882. Of these, a portion were delivered in paper covers, as described; the remainder were bound in sheep as vol. 27 of the "Miscellaneous documents of the house of representatives for the first session of the fortyninth congress," the 35 atlas-sheets being folded quarto size and laid loosely inside half-sheep covers.

MONOGRAPH XIII.

General title: Department of the interior | Monographs | of the | United States geological survey | Volume XIII | [Seal of the department of the interior] |

Washington | government printing office | 1888

Special title: United States geological survey | J. W. Powell, director | Geology | of the | quicksilver deposits | of the | Pacific slope | with an atlas | by | George F. Becker | [Survey design] |

Washington | government printing office | 1888

Advertisement of the publications of the survey, pp. i-iv; general title as above, verso blank; special title as above, verso blank; letter of transmittal by the author to the director, p. v, verso blank; contents, p. vii, verso blank; illustrations (in the volume of text), p. ix, verso blank; list of atlas sheets, p. xi, verso blank; preface, pp. xiii-xv, verso blank; brief outline of results, pp. xvii-xix, verso blank; text, pp. 1-475, verso blank; index, pp. 477-486. 4°. Plates 1-v11; figs. 1-20.

CONTENTS OF MONOGRAPH X	II. Page.
Letter of transmittal	
Preface	XIII
Brief outline of results	XV
Chapter I. Statistics and history	
II. Notes on foreign occurrences of quicksilver	
III. The sedimentary rocks	
IV. The massive rocks	
V. Structural and historical geology of the quicksilve	r belt
(Appendix to Chapter V, remarks on the genus Au	cella, by Dr. C. A. White)., 228
VI. Descriptive geology of the Clear lake region	
VII. Descriptive geology of Sulphur bank	
VIII. Descriptive geology of the Knoxville district	
IX. Descriptive geology of the New Idria district	
X. Descriptive goology of the New Almaden district.	
XI. Descriptive geology of the Steamboat springs distr	ict 33
XII. Descriptive geology of the Oathill, Great western,	and Great eastern district m. S
XIII. Other deposits of the Pacific slope	
XIV. Discussion of the ore deposits	
XV. On the solution and percipitation of cinnabar and ot	
XVI. The origin of the ore	
XVII. Summary of results	
Index	

An atlas accompanies the text, as follows:

Department of the interior | United States geological survey | J. W. Powell director | Atlas | to accompany a monograph | on the geology of | the quicksilver deposits | of | the Pacific slope | by | George F. Becker. | [Survey design] |

Washington 1887 | Giles litho. & liberty printing co. N. Y.

This atlas consists of 14 sheets, laid loosely inside a paper cover bearing title as given above. Sheet I, title as above; sheet II, contents; the remaining 12 sheets are topographic and geologic maps and sections and plans of mine workings, as listed below. Sheets I-IV, VI, VIII, XII-XIV, are single; sheets V, VII, IX-XI, double. A double sheet measures, from edge to edge, about 34 by 22 inches.

CONTENTS OF ATLAS TO MONOGRAPH XIII.	Sheet.
Title	. I
Contents	
Geological map of the Clear lake district	. 111
Geological map of the Sulphur bank district	. IV
Geological map of the Knoxville district	. v
Geological map of the Knoxville district } Tepographical map of the region of Clear lake }	
Geological map of the New Idria district	. 'vı
Geological map of the New Almaden district	. vn
Ore bodies of the New Almaden shown beneath the topography	. vm
Map of the workings of the New Almaden mine	. 1X
Vertical section of the New Almaden mine on a broken line nearly north and south	. x
Two north and south sections of the New Almaden mine	. XI
East and west sections of the New Almaden mine	. x11
Plan of the clays of the New Almaden mine	. xm
Geological map of the Steamboat springs district	

3,000 copies, the number required by the law relating to these monographs; text bound in dark marcon cloth; atlas sheets laid loosely inside paper cover. Monograph XIII is sold by the director of the survey at \$2 for both parts, the cost of publication.

Documentary edition as follows:

. .

. . . .

50th congress, | 1st session. | House of representatives. | Mis. doc. | no. 610. | Department of the interior | Monographs | of the | United States geological survey | Volume XIII | [Seal of the department of the interior] |

Washington | government printing office | 1888

General title as above, verso blank; special title, letter of transmittal, contents, illustrations, and remainder of collation as in the other edition. Atlas as follows:

50th congress, | 1st session. | House of representatives. | Mis. doc. | **no.** 610. | Department of the interior | United States geological survey | **J.** W. Powell director | Atlas | to accompany a monograph | on the **geology** of | the quicksilver deposits | of | the Pacific slope | by | **George F. Becker.** | [Survey design] |

Washington 1887 | Giles litho. & liberty printing co. N. Y.

Consists of 14 sheets, laid loosely inside a paper cover bearing title as given **bove**. The 14 sheets are identical with those of the other edition, being from the **same** plates.

1,734 copies of both text and atlas, the "usual number" edition; published under authority of a joint resolution approved July 7, 1882. Of these a portion (about 600) were delivered unbound, as described above, while the remainder were, as usual, bound in sheep as vol. 24 of the "Miscellaneous documents of the house of representatives for the first session of the fiftieth congress."

L have not seen a copy of the atlas accompanying the bound portion of the edition.

MONOGRAPH XIV.

General title: Department of the interior | Monographs | of the | United States geological survey | Volume XIV | [Seal of the department of the interior] |

Washington | government printing office | 1888

Special title: United States geological survey | J. W. Powell, director | Fossil fishes and fossil plants | of the | Triassic rocks | of | New Jersey and the Connecticut valley | by | John S. Newberry | [Survey design] |

Washington | government printing office | 1888

Advertisement of the publications of the survey, pp. i-iv; sample library catalogue slips, p. v, verso blank; general title as above, verso blank; special title as above, verso blank; contents, pp. v-vi; illustrations, pp. vii-viii; letter of transmittal. p. ix, verso blank; preface, pp. xi-xiv; half-title, "Part I, geological relations of the Triassic rocks of New Jersey and the Connecticut valley," p. [1], verso blank; text, pp. 3-15, verso blank; half-title, "Part II, fossil fishes of the Triassic rocks of New Jersey and the Connecticut valley," p. [1], verso blank; text, pp. 3-15, verso blank; half-title, "Part II, fossil fishes of the Triassic rocks of New Jersey and the Connecticut valley," p. 17, verso blank; text, pp. 19-76; half-title, "Part III, fossil plants of the Triassic rocks of New Jersey and the Connecticut valley," p. 77, verso blank; text, pp. 79-95, verso blank; half-title, "Plates," verso blank, pp. [97-98]; "Plate I," verso explanation of same, pp. [99]-100 (followed by plate I); "Plate II," verso explanation of same, pp. [101]-102 (followed by plate II); etc. consecutively to "plate xxvI," verso explanation of same, pp. [149]-150 (followed by plate xxvI); index, pp. 151-152. 4°. Plates t-xxVI.

CONTENTS OF MONOGRAPH XIV.

Letter of transmittal	Fage. IX
Preface	XI IX
PART I.	
GEOLOGICAL RELATIONS OF THE TRIASSIC ROCES OF NEW JERSEY AND THE CONNECTIOUT VALLEY	1
Geological sketch	3
Geological equivalents of our Triassic rocks	8
PART II.	
FOSSIL FISHES OF THE TBIASSIC BOCKS OF NEW JEBSEY AND THE CONNECTICUT VALLEY	17
Fossil fishes	19
List of Triassic fishes	23
Descriptions of genera and species	24
Genus Ischypterus Egerton	94
Ischypterus ovatus W. C. R.	27
Marshii W. C. R	28
Agassizii W. C. R.	30
micropterus, n. sp	31
tenuiceps, Ag. sp	33
fultus, Ag. #p	24
robustus, n. sp	36
elegans, n. sp	87
alatus, n. sp	57 38
modestas, n. sp	30 39
lenticularis. n. sp	40
lineatus, n. sp	41
macropterus W. C. R	43
Braunii, n. sp	45
parvus W. C. R. (MS.)	46
latus J. H. R	48
minutus, n. sp	49
	-

MONOGRAPH XIV.

il fishes-conti	nnad	Page.
	pteros J. H. R.	
	rus Rolfieldi Egorton	
	gracilis J. H. R.	
	minor, n. sp	
:	ornatus, n. sp.	
	anguilliformis W. C. R	
	parvulus W. C. R.	
Genus Dict	yopyge Egerton	
	yge macrura Egerton	-
Genus Ptyc	holepis, Ag.	65
Ptychol	lepis Marshii Newb	
Genus Acer	atrophorus Traquair	67
Acentro	phorus Chicopensis, n. sp	69
Genus Dipl	urus Newb	
Dipluru	us longicaudatus Newb	

PART IIL

IL PLANTS OF THE TELASSIC ROCKS OF NEW JERSEY AND THE CONNECTICUT VALLEY	77
ch of Triassic flora	79
Descriptions of genera and species	82
Dendrophycus triassicus, n. sp	82
Baiera Münsteriana Ung	84
Equisetum Rogersi Schimper	85
Equisetum Meriani(?) Brong	86
Schizoneura planicostata Rogers ap	87
Pachyphyllum simile, n. sp.	88
Pachyphyllum brevifolium, n. sp	89
Cheirolepis Münsteri Schimper	90
Otozamites latior Saporta	90
Otozamites brevifolius F. Br	91
Cycadinocarpus Chapini Newb., n. sp	92
Dioönites longifolius Emmons sp.	92
Loperia simplex, n. sp	93
Clathropteris platyphylla Brong	94
Palissya (1) sp.	94

000 copies, the number required by law; bound in dark maroon cloth. Sold by director of the survey at \$1 a copy, the cost of publication. ocumentary edition as follows:

ocumentary edition as follows:

Oth congress, | 1st session. | House of representatives. | Mis. doc. | 611. | Department of the interior | Monographs | of the | United ites geological survey | Volume XIV | [Seal of the department of interior] |

Nashington | government printing office | 1888

aper cover bearing title as above; advertisement of the publications of the sur-, pp. i-iv; library catalogue slips, p. v, verso blank; title as above, verso blank; cial title, contents, illustrations, and remainder of collation as in the other edition. .734 copies, the "usual number" edition; published under authority of a joint blution approved July 7, 1882. Of these, about 600 were issued unbound, as debed above; the remainder were printed later and bound in sheep as vol. 25 of "Miscellaneous documents of the house of representatives for the first session the fiftieth congress."

MONOGRAPH XV.

General title: Department of the interior | Monographs | of the | nited States geological survey | Volume xv—text | [Seal of the dertment of the interior] |

Washington | government printing office | 1889

MAN.]

118 PUBLICATIONS OF THE U. S. GEOLOGICAL SURVEY. [mul. 10.

Special title: United States geological survey | J. W. Powell, director | The Potomac | or | younger Mesozoic flora | by | William Morris Fontaine | [Survey design] |

Washington | government printing office | 1889

Sample library catalogue slips, 1 l., verso blank; advertisement of the publications of the survey, pp. i-iv; general title as above, verso blank; special title as above, verso blank; contents, verso blank; illustrations, pp. vii-xii; letter of transmittal to the director, pp. xiii-xiv; text, pp. 1-348; half-title, "Tables," p. 349; the tables, being lists of species and localities, pp. 350-372; index, pp. 373-377. 4° .

CONTENTS OF MONOGRAPH XV.

Deen

	Page.
Letter of transmittal	
Introduction	-
Plant localities	
Location and geology of the Potomac beds	. 33
Location of the Potomac beds	. 33
Geology of the Potomac beda	. 47
Geological position and origin of the lower Poppara beda	. 58
Description of the species	63
Cryptoganis	63
Equisetea.	
Filices	
Phanerogams	
Gymnosperma	
Zamiew.	
Conifera	
Gymnospermous fruits	
Undetermined plants	
Angiosperma	
General remarks and conclusions	
List of Potomac plants	
Geological atinities of the Potomac plants.	
Equiseta	
Ferns.	
Cycads	
Conifers	
Angiosperma	
• •	
Tables	
Index	. 373

The plates are in a separate volume, as follows:

Department of the interior | Monographs | of the | United States geological survey | Volume xv—plates | [Seal of the department of the interior] |

Washington | government printing office | 1889

General title as above, verso blank; special title as with the volume of text, verso blank; illustrations (being the same list as appears in the volume of text), pp. v-x; half-title, "Plates," verso blank; then follow 180 plates, each preceded by a leaf bearing on verso the plate explanation and on recto the plate number. 4°. Plates 1-CLXXX; LXXIII, LXXV, and CXIV are double, the others single.

3,000 copies of both text and plates published, being the number required by the law relating to these monographs; bound in dark maroon cloth. Sold by the director of the survey at \$2.50 for both parts, the cost of their publication.

Another edition as follows:

50th congress, | 2d session. | House of representatives. | Mis. doc. 147, | part 1. | Department of the interior | Monographs | of the |

United States geological survey | Volume XV—text | [Seal of the department of the interior] |

Washington | government printing office | 1889

Paper cover bearing title as above; sample library catalogue slips, 1 l., •verso blank; advertisement of the publications of the survey, pp. i-iv; title as on cover repeated, verso blank; special title, lists of contents and illustrations, and remainder of volume as in the other edition. Plates in a separate volume, as follows:

50th congress, | 2d session. | House of representatives. | Mis. doc. 147, | part 2. | Department of the interior | Monographs | of the | United States geological survey | Volume XV—plates | [Seal of the department of the interior] |

Washington | government printing office | 1889

Paper cover bearing title as above; first inner title the same, verso blank; then follow special title, list of illustrations, half-title, and plates as in the other edition.

1,734 copies of both text and atlas, being the "usual number" edition, about 600 of which were issued in paper covers, as described; the remainder were printed later and bound in sheep (text and plates in a single volume) as vol. 17 of the "Miscellaneous documents of the house of representatives for the second session of the fiftieth congress."

MONOGRAPH XVI.

General title: Department of the interior | Monographs | of the | United States geological survey | Volume XVI | [Seal of the department of the interior] |

Washington | government printing office | 1889

Special title: United States geological survey | J. W. Powell, director | The Paleozoic fishes | of | North America | by | John Strong Newberry | [Survey design] |

Washington | government printing office | 1889

General title as above, verso blank; special title as above, verso blank; contents, p. 5, verso blank; illustrations, pp. 7-9, verso blank; letter of transmittal to the director, p. 11, verso blank; introduction, pp. 13-15, verso blank; half-title, "Part 1, fishes of the upper Silurian rocks" p. 17, verso blank: text, pp. 19-20; half-title, "Part II, fishes of the Devonian age," p. 21, verso blank; text, pp. 23-74; half-title, "Part III, fishes of the Carboniferous system," p. 75, verso blank; text, pp. 77-228; half-title, "Plates," verso blank, pp. [229-230]; "Plate I," verso explanation of same, pp. [231]-232 (followed by plate 1); "Plate 11," verso explanation of same, pp. [233]-334 (followed by plate II); etc., consecutively to "Plate LIII," verso explanation of same, pp. [335]-336 (followed by plate LIII); index, pp. 337-340, 4°. Plates I-LIII; figs. 1-3.

CONTENTS OF MONOGRAPH XVI.

	Page.
Letter of transmittal	. n
Introduction	. 13
Part I. Fishes of the upper Silurian rockn	. 17
Part II. Fishes of the Devonian age	. 21
Origin of the Devonian fishes.	. 25
Stratigraphical distribution of Devonian fishes	. 25
Section A. Fishes of the Corniferous limestone	. 26
Fish beds of the Corniferous limestone	. 29
Section B. Fishes of the Hamilton group	. 57

120 PUBLICATIONS OF THE U.S. GEOLOGICAL SURVEY. [BULL 100.

· · · · · · · · · · · · · · · · · · ·	Page.
Part III. Fishes of the Carboniferous system	75
Section A. Fishes of the Chemung group	
Section B. Fishes of the Catskill group	
Section C. Fishes of the Waverly group	
Section D. Fishes of the Cleveland shale	
The structure and relations of Dinichthys	135
The fins of Dinichthys	
The eyes of Dinichtbys	
Section E. Fishes of the Carboniferous limestone	
Fishes of the lower Carboniferous rocks of New Brunswick	
Section F. Fishes of the Coal measures	
The structure and relations of Edestus.	
Plates	
Index	
Index	

3,000 copies, the number required by the law relating to these monographs; bound in dark maroon cloth. Sold by the director of the survey at \$1 a copy, cost of publication.

Documentary edition as follows:

51st congress, | 1st session. | House of representatives. | Mis. doc. | no. 249. | Department of the interior | Monographs | of the | United States geological survey | Volume XVI | [Seal of the department of the interior] |

Washington | government printing office | 1890

Paper cover bearing title as above; sample library catalogue slips, verso blank. 11; advertisement of the publications of the survey, pp. i-iv; title as on cover, verso blank; special title, contents, illustrations, and remainder of collation as in the other edition.

1,734 copies, being the "usual number" edition; published under authority of a joint resolution approved July 7, 1882. Of these, a portion (about 600) were delivered in paper covers, as described; the remainder were printed later and bound in sheep as vol. 37 of the "Miscellaneous documents of the house of representatives for the first session of the fifty-first congress."

MONOGRAPH XVII.

General title: Department of the interior | Monographs | of the | United States geological survey | Volume XVII | [Seal of the department of the interior] |

Washington | government printing office | 1892

Special title : United States geological survey | J. W. Powell, director | The flora | of the | Dakota group | a posthumous work | by | Leo Lesquereux | Edited by F. H. Knowlton | [Survey design] |

Washington | government printing office | 1891

Sample library catalogue slips, verso blank, 1 l.; advertisement of the publications of the survey, pp. i-v, verso blank; general title as above, verso blank; special title as above, verso blank; contents, pp. 5-6; illustrations, pp. 7-10; letter of transmittal to the director by Prof. Lester F. Ward, p. 11, verso blank; editor's preface, pp. 13-18; introduction, pp. 19-22; text, pp. 23-256; half-title, "Plates," verso blank, pp. [257-258]; half-title, "Plate I," verso explanation of same, pp. [259]-260 (followed by plate I); half title, "Plate II," verso explanation of same, pp. [261]-262 (followed by plate II); etc., consecutively to "Plate LXVI," verso explanation of same, pp. [389]-390 (followed by plate LXVI); index, pp. 391-400. 4°. Plates I-LXVI.

•

-

MONOGRAPH XVII.

CONTENTS OF MONOGRAPH XVII.

	CONTENTS OF MONOGRAPH XVII.
tter of tr	ansmittal
itor's pre	B face
-)n
	a of species
	gamia
	5
r. 11	Pyrenomycetes
F	• •
	D8
	Polypodiaceæ
	ogamia
Gyı	mnosphermæ
	Cycadacee
	Coniferse
	Conifers of uncertain relation
Mo	nocotyledones
	Graminese
	Alismaces
	Агасеве
	Palmæ
	Liliacea
	Dioscoreacea
	Bromeliacese
D /-	
	otyledones
	Saliciner
	Capaliferæ
	Myricacese
	Juglandeæ
	Platanaceæ
	Urticacea
	Balanophoreæ
	Proteaceæ
	Lanrinez
	Moniniaces
	Aristolochier
	Kbenacen.
	Sapotaceæ
	Myrsines
	Ericacese
	Caprifoliaceæ
	Cornaces
	Araliacere
	Myrtaceæ
	Hamamelidea
	Rosacen
	Leguminosæ
	Anacardiacee
	Aceracen
	Sapindace
	•
	Rhamnese
	Celastrineæ
	Ticineæ
	Tiliaceæ
	Sterculiacea:
	Menispermacces
	Anonacem
	Magnoliacen
	and species of uncertain relation
	Aspidiophyllum
	Phyllites
	Ptenostrobus
	Nordenskiöldia
	Carpites
	•
M-L1	f distribution

٠,

3,000 copies, the number required by the law relating to these monographs; bound in dark maroon cloth. Sold by the director of the survey at \$1.10 a copy, cost price. Documentary edition as follows:

52d congress, | 1st session. | House of representatives. | Mis. doc. | no. 60. | Department of the interior | Monographs | of the | United States geological survey | Volume XVII | [Seal of the department of the interior ||

Washington | government printing office | 1892

No cover; sample library catalogue slips, verso blank, 1 l.; advertisement of the publications of the survey, pp. i-v, verso blank; general title as above; verso blank; special title, contents, illustrations, letter of transmittal, and remainder of volume as described under the previous edition.

1,734 copies, the "usual number" edition; published in pursuance of a joint resolution approved July 7, 1882. Of these, a portion (about 600) were delivered unbound, as described; the remainder were printed later and bound in sheep as vol. 29 of the "Miscellaneous documents of the house of representatives for the first session of the fifty-second congress."

MONOGRAPH XVIII.

General title: Department of the interior | Monographs | of the | United States geological survey | Volume XVIII | [Seal of the department of the interior] |

Washington | government printing office | 1892

Special title: United States geological survey | J. W. Powell, director | Gasteropoda and Cephalopoda | of the | Raritan clays and greensand marls | of | New Jersey | by | Robert Parr Whitfield | |Survey design] |

Washington | government printing office | 1892

.....

Sample library catalogue slips, verso blank, 11.; advertisement of the publications of the survey, pp. i-v, verso blank; general title as above, verso blank; special title as above, verso blank; contents, p. 5, verso blank; illustrations, pp. 7-8; letter of transmittal to the director by Geo. H. Cook, state geologist of New Jersey, p. [9], verso blank, letter of transmittal to Professor Cook by the author, p. 11, verso blank; preliminary remarks by the author, pp. 13-15, verso blank; half-title "Gasteropoda," p. 17, verso blank; text, pp. 19-239, verso blank; half-title "Cephalopoda," p. 241, verso blank; text, pp. 243-295, verso blank; half-title "Plates," verso blank, pp. [297-298]; half-title "Plate I," verso explanation of same, pp. [299]-300 (followed by plate 1); half title "Plate 11," verso explanation of same, pp. [301]-302 (followed by plate II); etc. consecutively to half-title "Plate L," verso explanation of same, pp. [397]-398 (followed by plate L); index, pp. 399-402. 4°. Plates 1-L; figs. 1 and 2.

CONTENTS OF MONOGRAPH XVIII.	Page.
Letter of transmittal from Prof. Geo. H. Cook	9
Letter of transmittal from Prof. R. P. Whitfield	11
Preliminary remarks	13
Gasteropoda	17
Section I. Gasteropoda of the lower marl beds	19
II. Gasteropoda of the middle marl bed	172
III. Gasteropoda of the base of the upper marl bed	183
IV. Gasteropoda of the Eocene marks	190
Cephalopoda	
Section V. Cephalopoda of the Cretaceous marls	-513
VI. Cephalopoda of the Eocene marks	
Classified lists of the Mollusca of the Cretaceous and Eocene formations	2

3,000 copies, the number required by law; bound in dark maroon cloth. Monograph XVIII is sold by the director of the survey at \$1 a copy, the cost of its publication.

Documentary edition as follows:

52d congress, | 1st session. | House of representatives. | Mis. doc. | no. 77. | Department of the interior | Monographs | of the | United States geological survey | Volume XVIII | [Seal of the department of the interior] |

Washington | government printing office | 1892

No cover; general title as above on white paper; sample library catalogue slips, verso blank, 1 l.; advertisement of the publications of the survey, pp. i-v, verso blank; special title, contents, illustrations, letters of transmittal, and remainder of volume as described under the previous edition.

1,734 copies, the "usual number" edition; published in pursuance of a joint resolution approved July 7, 1882. Of these, about 600 were delivered unbound, as described; the remainder were printed later and bound in sheep as vol. 30 of the "Miscellaneous documents of the house of representatives for the first session of the fifty-second congress."

MONOGRAPH XIX.

General title: Department of interior | Monographs | of the | United. States geological survey | Volume XIX | [Seal of the department of the interior] |

Washington | government printing office | 1892

Special title: United States geological survey | J. W. Powell director ' | The | Penokee iron-bearing series | of | Michigan and Wisconsin | by | Roland Duer Irving | and | Charles Richard Van Hise | [Survey design] |

Washington | government printing office | 1892

[•] Sample library catalogue slips, verso blank, 11.; advertisement of the publications of the survey, pp. i-v, verso blank; general title as above, verso blank; special title as above, verso blank; contents, pp. v-vii, verso blank; illustrations, pp. ixxii; letter of transmittal by Van Hise, pp. xiii-xv, verso blank; ontline of the monograph, pp. xvii-xix, verso blank; introduction, pp. 1-4; text, pp. 5-474; half-title, "Plate x1v," p, 475; explanation of plate x1v, p. 476; followed by the plate; halftitle, "Plate xv," p. 477; explanation of plate xv, p. 478, followed by the plate; etc. consecutively with half-titles on odd pages and explanations of plates on even pages to "Plate xxxv11," p. 521; explanation of plate xxxv11, p. 522, followed by the plate; index, pp. 523-534. 4°. Plates 1-xxxv11; figs. 1-12.

CONTENTS OF MONOGRAPH XIX.

Page. Chapter I.-Geological explorations and literature..... II.-The southern complex 103 127 III.—The cherty limestone..... IV.-The quartz-slate member..... 143 V.-The iron-bearing member..... 182 VI.-The upper slate member 296 VII.—The eruptives 346 360 VIII.—The eastern area..... IX.--General geology of the district..... 437

3,000 copies, the number required by the law relating to these monographs; bound dark marcon cloth.

124 PUBLICATIONS OF THE U. S. GEOLOGICAL SURVEY. [SUL 100.

At this writing monograph XIX is not yet out of press; the foregoing description, therefore, which has been made up from final page proof, should be taken cum grano salis. The documentary edition liss not, of course, been issued, but I understand the sheep portion will constitute vol. 52 of the miscellaneous documents of the house of representatives for the first session of the fifty-second congress.

MONOGRAPH XX.

General title: Department of the interior | Monographs | of the | United States geological survey | Volume XX | [Seal of the department of the interior] |

Washington | government printing office | 1892

Special title: United States geological survey | J. W. Powell, director | Geology | of the | Eureka district, Nevada | with an atlas | by | Arnold Hague | [Survey design] | -

Washington | government printing office | 1892

Sample library catalogue slips, verso blank, 11.; advertisement of the publications of the survey, pp. i-v, verso blank; general title as above, verso blank; special title as above, verso blank; contents, p. v, verso blank; illustrations, p. vii; atlas sheets, p. viii; letter of transmittal, p. [ix], verso blank; preface, pp. xi-xiv; outline of volume, pp. xv-xvii, verso blank; text, including appendixes A and B with halftitles, pp. 1-394; explanation of plate III, pp. 395-396, followed by the plate; explanation of plate, IV, p. 398, recto blank, followed by the plate; explanation of plate, IV, p. 398, recto blank, followed by the plate; explanation of plate, IV, p. 398, recto blank, followed by the plate; explanation of plate V, p. 400, recto blank, followed by the plate; explanation of plate VI, p. 402, recto blank, followed by the plate; explanation of plate VII, p. 404, recto blank, followe; by the plate; explanation of plate VIII, p. 406, recto blank, followed by the plated index, pp. 407-419. 4^o. Plates I-VIII; figs. 1-9.

CONTENTS OF MONOGRAPH XX.

Outline of volume
Chapter I General description
Chapter IIGeological sketch of the Eureka district
Chapter IIICambrian and Silurian rocks
Chapter IVDevonian and Carboniferous rocks
Chapter V.—Descriptive geology
Chapter VIGeneral discussion of the Paleozoic rocks
Chapter VII Pre-Tertiary igneous rocks
Chapter VIII Tertlary and post-Tertiary volcanic rocks
Chapter IXOre deposits
Appendix A Systematic lists of fossils of each geologic horizon. By C. D. Walcott
Appendix BMicroscopical petrography of the eruptive rocks. By J. P. Iddings
Accompanied by an atlay as follows:

Accompanied by an atlas, as follows:

Department of the interior | United States geological survey | Clarence King, director | Atlas | to accompany the monograph | on the | geology | of the | Eureka district | Nevada | by | Arnold Hague | [Survey design] |

Washington | 1883 [sic] | Julius Bien & co. lith. New York.

13 sheets, folio (first four single, last nine double), laid loosely inside a granite paper cover bearing title as given above.

The title of this atlas bears Mr. King's name because the monograph was projected and work on it begun under his directorship, and it bears the date 1883 because it was engraved at that time, although the atlas was not issued until the text was ready, in 1892. Ł

MONOGRAPH XX.

CONTENTS OF ATLAS TO MONOGRAPH XX.

	Sucer
Title (as on cover)	T
List of atlas sheets and legend	u u
Topographical and index map of the Eureka district	
Geological map of the Eureka district	
Geological map of the northwest sheet	
Geological map of the northeast sheet	
Geological map of the northwest-central sheet	. v 11
Geological map of the northeast-central sheet	. vm
Geological map of the southwest-central sheet	IX.
Geological map of the southeast-central sheet	. x
Geological map of the southwest sheet	. xı
Geological map of the southeast sheet	. XII
Geological cross-sections	. xm

3,000 copies of both text and atlas published, the number required by law; text **bound in dark marcon** cloth; atlas sheets in paper cover. Monograph xx is sold by the director of the survey at \$5.25 for both parts, the cost of their publication. Documentary edition as follows:

52d congress, | 1st session. | House of representatives. | Mis. doc. | no 343. | Department of the interior | Monographs | of the | United States geological survey | Volume xx | [Survey design] |

Washington | government printing office | 1892

No cover; general title as above, verso blank; sample library catalogue slips, verso blank, 1 l.; advertisement of the publications of the survey, pp. i-v, verso blank; then follow special title, contents, and remainder of volume as collated for the other edition.

The atlas furnished with this edition is identical in title and contents with that accompanying the other edition, the distinguishing mark being that in this edition the atlas cover bears in its upper right corner a pasted slip on which is printed: 52d congress, 1st session. | House of representatives. | Mis. doc. no. 343.

1,734 copies, the "usual number" edition, published under authority of a joint resolution approved July 7, 1882. Of these, a portion (about 600) were issued unbound, as described; the remainder were printed later and bound in sheep as vol. 53 of the "Miscellaneous documents of the house of representatives for the first session of the fifty-second congress."

125

CL - - 4

• • • • • • • . × • • -. •

BULLETINS.

BULLETIN 1.

Cover title: Department of the interior | Bulletin | of the | Unitcd States | geological survey | no.1 | On hypersthene-andesite and on triclinic pyroxene in augitic | rocks, by Whitman Cross; with a geological sketch of | Buffalo peaks, Colorado, by S. F. Emmons, geologist- | incharge of Rocky mountain division |

Washington | government printing office | 1883

General title: Department of the interior | Bulletin | of the | United States | geological survey | no. 1 | [Seal of the department of the inerior] |

Washington | government printing office | 1883

Special title: United States geological survey | J. W. Powell direcr | On | hypersthene-andesite | and on | triclinic pyroxene in augitic rks | by | Whitman Cross | with a | geological sketch of Buffalo peaks Lorado | by | S. F. Emmons | geologist in charge of Rocky mountain rision | [Survey design] |

Washington | government printing office | 1883

➡ per cover bearing title as above; advertisement of the publications of the survey,
■ 2; general title as above, verso blank; special title as above, verso blank; letter
■ a namittal by Mr. Emmons to the director, p. "7-8," verso blank; contents and
■ t rations, p. "9-10," verso blank; "Errors in bulletin 1, United States geological
■ y," verso blank, 1 l.; introductory sketch by Emmons, pp. 11-17, verso blank;
▷ by Cross, pp. 19-38; index, pp. 39-42; "notice" (as to numbering and binding)
■ theses, is carried through the text at the foot of the pages. In this (the first)
○ tin it runs uniform with the regular pagination; and it is explained by the
○ w ing extract from the advertisement:

The Bulletins will each contain but one paper, and be complete in itself. They however, be numbered in a continuous series, and will in time be united into unces of convenient size. To facilitate this each Bulletin will have two paginons, one proper to itself at the top, and at the bottom, one which belongs to it in volume."

CONTENTS OF BULLETIN 1.

Dam

	L ago.
Atter of transmittal	7
petroductory geological sketch of Buffalo peaks, by S. F. Emmons	11
On hypersthene-andesite and on triclinic pyroxene in augitic rocks, by Whitman Cross	. 19
Chapter I Hypersthene-andesite from Buffalo peaks, Colorado	19
Description of rock	19
Triclinic pyroxene in other rocks	
Chemical composition of the rock	25
Inlation and analysis of hypersthene	
127	

Cha

		Page.
pter II.—Rhomble pyroxene in other and esites Previous observations of rhomble pyroxene in augite and esites		
Rhombic pyroxene in diabasic rocks		
Rhombic pyroxene in hornblende-andesite		
Classification of andesitic rocks	 	
Results	 	
		 -

BULL 100

3,200 copies published—3,000 required by the law relating to these bulletins, and 200 extras ordered by the authors. The selling price of this bulletin is 10 cents. Documentary edition of bulletin 1 as follows:

47th congress, | 2d session. | House of representatives. | Mis. doc. | no. 16. | Department of the interior | Bulletin | of the | United States | geological survey | no. 1 | On hypersthene and esite and on triclinic pyroxene in augitic | rocks, by Whitman Cross; with a geological sketch of | Buffalo peaks, Colorado, by S. F. Emmons, geologist | incharge of Rocky mountain division |

Washington | government printing office | 1883

Outside title as above, on white paper; advertisement, general title, special title, and remainder of collation as in the other edition.

1,900 copies, the "usual number" edition; published by authority of a joint resolution approved July 7, 1882. Of these, about 800 were delivered unbound, as described above; the remainder were printed later and bound in sheep as a part of vol. 1 of the "Miscellaneous documents of the house of representatives for the second session of the forty-seventh congress."

This bulletin appears again in the documentary edition of vol. I, description $\mathbf{o}($ which will be found *infra* between the descriptions of bulletins 6 and 7.

BULLETIN 2.

Cover title: Department of the interior | Bulletin | of the | Unit ed States | geological survey | no. 2 | Gold and silver conversion tables, giving the coining values | of troy ounces of fine metal, and the weight st of | fine metal represented by given sums | of United States money |

Washington | government printing office | 1883

General title: Department of the interior | Bulletin | of the | Unit.ed States | geological survey | no. 2 | [Seal of the department of the interior] |

Washington | government printing office | 1883

Special title: United States geological survey | J. W. Pow Cli director | Gold and silver | conversion tables | giving the | coini T I values of troy ounces of fine metal, and the | weights of fine me represented by given | sums of United States money | computed by Albert Williams, jr., | chief of division of mining statistics and tec I nology | [Survey design] |

Washington | government printing office | 1883

3,000 copies published, being the number required by the law relating to these bulletins. The selling price of this bulletin is 5 cents.

There is no documentary edition of this bulletin and subsequent ones separately. Bulletin 1 does appear separately in documentary form, but thereafter, seeing that several bulletins would appear within a year and that they were prepared for combination into volumes, it was concluded to issue a documentary edition of the volumes instead of one of each brochure. For description of the documentary edition of vol 1, see infra between descriptions of bulletins 6 and 7.

BULLETIN 3.

Corer title: Department of the interior | Bulletin | of the | United States | geological survey | no. 3 | On the fossil faunas of the upper Devonian along the | meridian of 76° 30′ from Tompkins county N. Y. | to Bradford county Pa. |

Washington | government printing office | 1884

General title: Department of the interior | Bulletin | of the | United States | geological survey | no. 3 | [Seal of the department of the interior] |

Washington | government printing office | 1884

Special title: United States geological survey | J. W. Powell director | On | the fossil faunas | of the | upper Devonian | along the meridian of 76° 30′ from Tompkins county, N. Y., | to Bradford county, Pa. | by | Henry S. Williams | [Survey design] |

Washington | government printing office | 1884

Paper cover bearing title as above; advertisement of the publications of the surey, 1 unpaged leaf; general title as above, verso blank; special title as above, **erso blank**; text, pp. [5]-31 (55-81 of the volume) verso blank; index, pp. 33-36; **ptice as** to numbering and binding, outside of back cover. 8° .

33,000 copies published, being the number required by the law relating to these **alletins**. The price of this bulletin is 5 cents.

BULLETIN 4.

Cover title: Department of the interior | Bulletin | of the | United Lates | geological survey | no. 4 | On Mesozoic fossils |

Washington | government printing office | 1884

General title: Department of the interior | Bulletin | of the | United Leates | geological survey | no [sic] 4. | [Seal of the department of the Lerior] |

Washington | government printing office | 1884

Special title: United States geological survey | J. W. Powell direc **r** | On | Mesozoic fossils | by | Charles A. White, m. d. | [Survey de**gn**] |

Washington | government printing office | 1884

Paper cover bearing title as above; advertisement of the publications of the surby, 1 unpaged leaf; general title as above, verso blank; special title as above, verso lank; contents and illustrations, verso blank, 1 leaf; text, pp. [5]-17 (93-105 of the olume), verso blank; index, p. [19]; explanation of plate I, p. 20 (followed by the plate); explanation of plate II, p. 22, recto blank (followed by the plate); etc. even pages to 36, rectos blank, each followed by a plate; notice as to numbering and binding, ontside of back cover. 8°. Plates I-IX.

Bull. 100-9

CONTENTS OF BULLETIN 4.

Page.

3,000 copies published, being the number required by the law relating to these bulletins. Price, 5 cents.

BULLETIN 5.

Corer title: Department of the interior | Bulletin | of the | United States | geological survey | no. 5 | A dictionary of altitudes in the United States |

Washington | government printing office | 1884

General title: Department of the interior | Bulletin | of the | United, States | geological survey | no. 5 | [Seal of the department of the interior] |

Washington | government printing office | 1884

Special title: United States geological survey | J. W. Powell director | A | dictionary of altitudes | in | the United States | compiled by | Henry Gannett | chief geographer | [Survey design] |

Washington | government printing office | 1884

Paper cover bearing title as above; advertisement of the publications of the survey, 1 unpaged leaf; general title as above, verso blank; special title as above, verso blank; letter of transmittal, verso blank, 1 leaf; contents, pp. [7]-8; discussion of authorities, pp. [9]-16; abbreviations of names of railroads given as authorities, pp. [17]-24; the dictionary of altitudes, pp. [25]-325 (149-449 of the volume); notice as to numbering and binding, outside of back cover 8[°].

Arranged alphabetically by states, and within each state by railroad stations.

3.500 copies—the 3.000 required by the law relating to these bulletins, and 500 additional ordered by the department. Price, 20 cents. See bulletin no. 76.

BULLETIN 6.

Cover title: Department of the interior | Bulletin | of the | United States | geological survey | no. 6 | Elevations in the dominion of Canada |

Washington | government printing office | 1884

General title: Department of the interior | Bulletin | of the | United States | geological survey | no. 6 | [Seal of the department of the interior] |

Washington | government printing office | 1884

Special title: United States geological survey | J. W. Powell director | Elevations | in the | dominion of Canada | by | J.W.Spencer | [Survey design] |

Washington | government printing office | 1884

Paper cover bearing title as above; advertisement of the publications of the survey, 1 unpaged leaf; general title as above, verso blank; special title as above, verso blank; letter of tmansmittal, verso blank, 1 leaf; preface, verso blank, 1 leaf; table of contents, verso blank, 1 leaf; the tables of elevations, pp. [11]-43 (461-493

of the volume), verso blank; title for vol. I (see below), verso blank; contents for vol. I, p. iii, verso blank; illustrations for vol. I, p. v, verso blank; notice as to manubering and binding, outside of back cover. 8° .

CONTENTS OF BULLETIN 6.

	Page.
Letter of transmittal	5
Proface	7
Profiles	11
Great western railway	11
Wellington, Grey and Bruce railway	15
Welland railway	17
Hamilton and northwestern railway	17
Northern railway	18
Toronto, Grey and Bruce railway	20
Credit valley railway	21
Canada southern railway	22
Grand trunk railway	23
Toronto and Nipissing railway	29
Midland railway	29
Ontario and Quebec railway	
Saint Lawrence and Ottawa railway	32
Saint Lawrence river	33
Ottawa river and Rideau navigation co	33
Quebec, Montreal, Ottawa and occidental railway	33
Alphabetic list of elevations in Canada, abstracted from the foregoing profiles	35
2000 coming the number required by the law relating to these bulleting	

3,000 copies, the number required by the law relating to these bulletins. Price, 5 conts.

Bulletins 1-6 form vol. I, as follows:

Department of the interior | Bulletins | of the | United States | Cological survey | Vol. I | [Seal of the department of the interior] | Washington | government printing office | 1884

Title as above, verso blank; contents of the volume, p. iii, verso blank; illustrane of the volume, p. v, verso blank; the six bulletins, pp. 1-493. 8°. 11 plates. Documentary edition of vol. I, as follows:

LSth congress, | 1st session. | House of representatives. | Mis. doc. **20.** 71. | Department of the interior | Bulletins | of the | United **Les** | geological survey | Vol. I |

washington | government printing office | 1884

itle as above on white paper; then follow title, contents, illustrations, and render of volume as in the other edition.

, 900 copies published, the "usual number" edition. A portion of the edition Out 800) were delivered unbound, as described above; the remainder were printed or and bound in sheep, in which form they constitute the greater part of vol. 36 the "Miscellaneous documents of the house of representatives for the first session the forty-eighth congress."

BULLETIN 7.

Cover title: Department of the interior | Bulletin | of the | United tates | geological survey | no. 7 | A catalogue of geological maps elative to | North and South America |

Washington | government printing office | 1884

General title: Department of the interior | Bulletin | of the | United States | geological survey | no. 7 | [Seal of the department of the interior] |

Washington | government printing office | 1884

132 PUBLICATIONS OF THE U. S. GEOLOGICAL SURVEY. [BULL 100.

Special title: United States geological survey | J. W. Powell director | Mapoteca geologica americana | A catalogue | of | geological maps | of | America (North and South) | 1752–1881 | in geographic and chronologic order | by | Jules Marcou and John Belknap Marcou | [Survey design] |

Washington | government printing office | 1884

Paper cover bearing title as above; advertisement of the publications of the survey, 1 unpaged leaf; general title as above, verso blank; special title as above, verso blank; contents, p. v. verso blank; contractions used in references, pp. [7]-8; introduction (signed Jules Marcou, Cambridge, Mass., September, 1882), pp. 9-17, verso blank; the catalogue, pp. 19-171, a supplement beginning on p. 159; index of authors and places, pp. 173-184; notice as to numbering and binding, outside of back cover. 8°. A volume pagination, in parentheses, appears at the foot of the pages.

The catalogue is arranged geographically, from Arctic America to Tierra del Fuego, and chronologically under each division.

3,000 copies published, being the number required by the law relating to these bulletins. Price 10 cents.

BULLETIN 8.

Cover title: Department of the interior | Bulletin | of the | United States | geological survey | no. 8 | On secondary enlargements of mineral fragments | in certain rocks. |

Washington | government printing office | 1884

General title: Department of the interior | Bulletin | of the | United States | geological survey | no. 8 | [Seal of the department of the interior] |

Washington | government printing office | 1884

Special title: United States geological survey | J. W. Powell director | On | secondary enlargements | of | mineral fragments | in | certain rocks | by | R. D. Irving and C. R. Van Hise | [Survey design] |

Washington | government printing office | 1884

Paper cover bearing title as above; advertisement of the publications of the survey, 1 unpaged leaf; general title as above, verso blank; special title as above, verso blank; letter of transmittal by Irving to the director, p. 5, verso blank; contents, p. 7, verso blank; illustrations, pp. 9-10; text, pp. 11-52 (195-236 of the volume); index, pp. 53-56; notice as to numbering and binding, outside of back cover. 8⁵. Plates 1-V1; figs. 1-4.

CONTENTS OF BULLETIN 8.

•	Page.
Letter of transmittal.	5
Contents	7
List of illustrations	9
Part 1Enlargements of quartz fragments and genesis of quartzites, by R. D. Irving and C.	
R. Van Hise	11
General considerations	11
List of localities of rocks examined, with brief descriptive notes	23
For Huronian rocks	23
In the typical Huronian of lake Huron	23
In the iron-bearing scries of Marquette, Mich	27
In the iron-bearing series of the Penokee region of Wisconsin	30
In the slates of the saint Louis river, Minnesota	32
In the quartzite formation of the Baraboo region of Wisconsin	2 3

MAN.]

: IEnlargements of quartz fragments and genesis of quartzites-continued.	
	Pa
In the quartisite formation of southern Minnesots	
In the Animikie series of northern Minnesota and the Thunder bay region of lake	
Superior	
In the folded schists of the national boundary line north of lake Superior	
For Keweenswan sandstones	
For Cambrian rocks	
In the Grand canon group of the Colorado river	
In the Potedam sandstone of the Missisaippi valley	
In the Eastern sandstone of lake Superior	
In the Western sandstone of lake Superior	
For Silurian rocks	
In the saint Peter's sandstone of Wisconsin	
In the Eureka quartzite of Nevada	
For Devonian rocks.	
For Carboniferous rocks	
For Triassic rocks	
For Cretaceous rocks	
t IIEnlargements of feldspar fragments in certain Kewconawan saudstones, by C. R. Van	
lse	
t IIISummary of general conclusions, by R. D. Irving	

,000 copies published, the number required by the law relating to these bulletins. ce 10 cents.

BULLETIN 9.

Corer title: Department of the interior | Bulletin | of the | United tes | geological survey | no. 9 | A report of work done in the Washlaboratory | during the fiscal year 1883-'84 |

Vashington | government printing office | 1884

'eneral title: Department of the interior | Bulletin | of the | United tes | geological survey | no. 9 | [Seal of the department of the inor] |

Zashington | government printing office | 1884

pecial title: United States geological survey | J. W. Powell director
report of work done | in the | Washington laboratory | during
fiscal year 1883-'84 | F. W. Clark chief chemist | T. M. Chatard
stant chemist | [Survey design] |

Tashington | government printing office | 1884

per cover bearing title as above; advertisement of the publications of the surunpaged leaf; general title as above, verso blank; special title as above, verso k; contents, p. 5, verso blank; introductory, by Clarke, p. 7, verso blank; pp. 9-37 (249-277 of the volume), verso blank; index, pp. 39-40; notice as to

bering and binding, outside of back cover. 8°.

CONTENTS OF BULLETIN 9.

•	Pa
ductory	
eral, rock, and ore analyses	
Gahnite, from Montgomery county, Maryland	· · · · · · · · · · · · · · · · · · ·
Jade and pectolite, from Alaska	• • • • • • • • • • • • • • •
Saussurite, from Shasta county, California	· · · · · · · · · · · · · · · · · · ·
Allanite, from Topsham, Maine	
Beryl, from Greene county, Tennessee	
Damourite, from Stoucham, Maine	
Margarite	•••••
Cimolite, from Norway, Maine	

.

134 PUBLICATIONS OF THE U. S. GEOLOGICAL SURVEY. [NULL IN.

Mineral, rock, and ore analysis-continued.	Page.
Halloysite, from California	12
Prochlorite	13
Alum rock, from Grant county, New Mexico	13
Scoriaceous Obsidian, from Mono valley, California	14
Powder, from Truckes river, N+vada	14
Mafl, from Pyramid lake, Nevada	14
Clays, from Mill City, Nevada	15
Basalt, from mount Thielson, Oregon	
Basalt, from Pit river, California	16
Dacites, from Lassen's peak, California	
Limestones, from Moundsville, West Virginia	17
Magnetite, from near Bozeman, Montana	17
Limonite, from Canaan mountain. West Virginia	18
Coal. from Cranston, Rhode Island	18
Water analyses	19
Pyramid lake, Nevada	19
Winnemucca lake, Nevada	21
Walker lake, Novada	27
Walker river	23
Humboldt river, Nevada	2
Hot spring, foot of Granite mountain, Nevada	24
Hot spring, Hot spring station, Nevada	24
Larger Soda laké, Ragtown, Nevada	25
Mono lake, California	26
Spring on Tufa crag in Mono lake, California	21
Warm spring, Mono basin, California	21
Boiling spring, Honey lake valley, California	28
Lake Tahoe, California	23 23
Abert lake, Oregon	25 29
Utah lake, Utah	· 29
City creek, Utah	
Bear river, Utab	. 3
Bear river, Utah Utah hot springs	. 1
Livingston warm springs, Montana	
Warm springs, Emigrant gulch, Montana	
Helena hot springs, Montana	
Mill creek cold springs, Montana	•
Virginia hot springs, Bath county, Virginia	
The estimation of alkalies in silicates, by T. M. Chatard	
0.170 set a sublit had 0.000 m set of 1. Also have a share built day	

3,150 copies published-3,000 required by the law relating to these bulletins, ar 150 extras ordered by the author. Price, 5 cents.

BULLETIN 10.

Cover title : Department of the interior | Bulletin | of the | Unite States | geological survey | no. 10 | On the Cambrian faunas of North America |

Washington | government printing office | 1884

General title : Department of the interior | Bulletin | of the | United ¹ States | geological survey | no. 10 | [Seal of the department of the interior] |

Washington | government printing office | 1884

Special title: United States geological survey | J. W. Powell director | On | the Cambrian faunas | of | North America | preliminary studies | by | Charles Doolittle Walcott | [Survey design] |

Washington | government printing office | 1884

Paper cover bearing title as above; advertisement of the publications of the survey, 1 unpaged leaf; general title as above, verso blank; special title as above,

verso blank; letter of transmittal, p. 5, verso blank; contents and illustrations, p. 7, verso blank; text, pp. 9-51 (289-331 of the volume), verso blank; index, pp. 53-55; explanation of plate I, p. 56 (plate I facing); explanations of the remaining plates, pp. 58, 60, 62, 64, 66, 68, 70, 72, and 74 (rectos blank, plates facing explanations); notice as to numbering and binding, outside of back cover. 8°. Plates I-X (IX being folded.)

CONTENTS OF BULLETIN 10.

· ·	Page.
Letter of transmittal	. 5
Review of the fauna of the saint John formation, contained in the Hartt collection	. 9
Fauna of the Braintree argillites	- 43
On a new genus and species of Phyllopoda from the middle Cambrian	

3,100 copies published—3,000 required by the law relating to these bulletins, and 100 extras ordered by the author. Price, 5 cents.

BULLETIN 11.

Cover title: Department of the interior | Bulletin | of the | United States | geological survey | no. 11 | On the Quaternary and recent Mollusca of the | Great basin, with descriptions of new forms |

Washington | government printing office | 1884

General title: Department of the interior | Bulletin | of the | United States | geological survey | no. 11 | [Seal of the department of the interior] |

Washington | government printing office | 1884

Special title: United States geological survey | J. W. Powell direcor | On the | Quaternary and recent Mollusca of the | Great basin | ith descriptions of new forms | by | R. Ellsworth Call | Introduced by | sketch of the Quaternary lakes of the Great basin | by | G. K. Gil-

ert | [Survey design] |

Washington | government printing office | 1884

Paper cover bearing title as above; advertisement of the publications of the sur- **5**, 1 unpaged leaf; general title as above, verso blank; special title as above, **1** where the second se

CONTENTS OF BULLETIN 11.

trock actory sketch of the Quaternary lakes of the Great basin, by G. K. Gilbert	9
• the Quaternary and recent Mollusca of the Great basin, with descriptions of new forms, by	•
R. Flaworth Call	13
*ate mastic catalogue of the recent and Quaternary shells of the Great basin	13
In troduction	13
Catalogué	14
Lamellibrauchiata	14
Gasteropoda	16
Ostracoda	23
Distribution and environment	26
600graphic and chronologic distribution	26
Depenperation versus salinity	30
Depeuperation versus temperature	38
Ay Psometric distribution	41
Conclusions.	

Papa

	Page.
Descriptions of new forms	
Valvatidæ	
Valvata sincera var. utahensis	
Rissoida	
Amnicola dalli	43
Limnæidæ	
Radix ampla var. utahensis	
Limnophysa bonnerillensis	
3.200 copies published—3.000 required by the law r	celating to these bulletins, and

3,200 copies phonsned—3,000 required by the law relating to these bulletins, and 200 extras ordered by the author. Price, 5 cents.

BULLETIN 12.

Cover title: Department of the interior | Bulletin | of the | United States | geological survey | no. 12 | A crystallographic study of the thinolite of lake Lahontan. |

Washington | government printing office | 1884

General title: Department of the interior | Bulletin | of the | United States | geological survey | no. 12 | [Seal of the department of the interior | |

Washington | government printing office | 1884

Special title: United States geological survey | J. W. Powell director | Λ | crystallographic study | of the | thinolite of lake Lahontan | by | Edward S. Dana | [Survey design] |

Washington | government printing office | 1884

Paper cover bearing title as above; advertisement of the publications of the survey, 1 unpaged leaf; general title as above, verso blank; special title as above, verso blank; letter of transmittal by G. K. Gilbert, geologist in charge of the division, to the director, p. 5, verso blank; contents and illustrations, p. 7, verso blank; text, pp. 9–28 (429–448 of the volume); index, p. "29–30." verso blank; explanations of plates, pp. 32 and 34 (rectos blank, plates facing the explanations); notice as to numbering and binding, outside of back cover. 89. Plates 1-111; fig. 1.

CONTENTS OF BULLETIN 12.

Letter of transmittal	
Introductory statement	
Varieties of tufa	
Succession of tufa deposits	
Crystallographic study	
General aspect of the thinolite	
Thinolite from Pyramid lake	••
Examination of sections of crystals	
Thinolite from Mono lake	
Thinolite from Walker lake and from Black rock and Smoke creek deserts	
Original crystalline form of the thinolite	
Chemical nature of the original mineral	
Relation of the thinolite to the so-called Gaylussite pseudomorphs of Sangerhausen and oth localities	
\$ 100 carries multished	• • •

BULLETIN 13.

Cover title: Department of the interior | Bulletin | of the | United States | geological survey | no. 13 | Boundaries of the United States

and of the several | states and territories, with a historical | sketch of the territorial changes |

Washington | government printing office | 1885

General title: Department of the interior | Bulletin | of the | United States | geological survey | no. 13 | [Seal of the department of the interior] |

Washington | government printing office | 1885

Special title: United States geological survey | J. W. Powell director | Boundaries | of | the United States | and of the | several states and territories | with a | historical sketch of the territorial changes | by | Henry Gannett | chief geographer | [Survey design] |

Washington | government printing office | 1885

Paper cover bearing title as above; advertisement of the publications of the survey, 1 unpaged leaf; general title as above, verso blank; special title as above, verso blank; letter of transmittal, p. 5, verso blank; contents, pp. 7-8; text, pp. 9-129 (465-585 of the volume), verso blank; index, pp. 131-135; notice as to numbering and binding, outside of back cover. 8°.

CONTENTS OF BULLETIN 13.

•	Page.
Boundaries of the United States and additions to its territory	9
Boundaries of the United States	9
Additions to the territory of the United States	19
Louisiana purchase	. 19
Florida	21
Texas	21
First Mexican cossion	• 22
Gadsden purchase	22
Alaska	23
The public domain and an outline of the history of the changes made therein	24
Cessions by the states	24
Territory northwest of the river Ohio	27
Territory south of the river Ohio	29
Louisiana and the territory acquired from Mexico	30
Boundary lines of the states and territories (in usual geographical order, from Maine to Cali-	
fornia)	32

3,000 copies published, the number required by the law relating to these bulletins. Price, 10 cents.

BULLETIN 14.

Cover title: Department of the interior | Bulletin | of the | United States | geological survey | no. 14 | On the physical characteristics of the iron-carburets | more particularly on the galvanic thermo-electric | and magnetic properties of wrought iron steel | and cast iron in different states of hardness | together with a physical diagram for | the classification of iron-carburets |

Washington | government printing office | 1885

General title: Department of the interior | Bulletin | of the | United States | geological survey | no. 14 | [Seal of the department of the interior | |

Washington | government printing office | 1885

Special title: United States geological survey | J. W. Powell di-

138 PUBLICATIONS OF THE U. S. GEOLOGICAL SURVEY. [BILL 100.

rector | The | electrical and magnetic properties | of the | iron-carburets | by | Carl Barus and Vincent Strouhal | [Survey design] |

Washington | government printing office | 1885

Paper cover bearing title as above; advertisement of the publications of the survey, 2 unpaged leaves, verso of last one blank; general title as above, verso blank; special title as above, recto [sic] blank; preface, pp. 5-8; contents, pp. 9-10; illustrations, p. 11, verso blank; introduction, pp. 13-14; text, pp. 15-226 (607-818 of the volume); index, pp. 227-238; title for vol. II (see below), verso blank; contents for vol. II, p. iii, verso blank; illustrations for vol. II, pp. v-vi; notice as to numbering and binding, outside of back cover. 8⁵. Figures 1-31.

CONTENTS OF BULLETIN 14.

	Page.
Introduction	
The relation between electrical conductivity and temperature in case of steel in different states	
of hardness, of wrought iron, and of cast iron	15
Steel	15
Wrought iron	20
Cast iron	22
Deductions	
Addendum: Statement of a resistance method for the measurement of heat conduct.vity	25
The conditions which in the case of steel essentially determine the efficacy of the operation of	
tempering; the measurement of the state of hardness of steel	- 28
Introductory remarks	28
Apparatus for imparting glass-hardness to steel	
Measurement of thermo-electric power	31
Measurement of electrical conductivity	36
The operation of sudden cooling. Glass hardness	38
Behavior of hard steel rods annealed in hot oil baths	
On the bearing of the time of exposure on the efficacy of annealing	
Behavior of hard steel annealed in vapor of boiling methyl alcohol (66°)	47
Behavior of hard steel annealed in steam (100°)	49
Behavior of hard steel annealed in vapor of boiling aniline (185°)	51
Behavior of hard steel annealed in molten lead (330-)	53
General discussion of the results of this annealing .	54
The effect of higher and of lower temperatures on the temper of steel originally annealed at	
a given intermediate tomperature	
Behavior of soft steel rods	60
The relation existing between the thermo-electric power and the specific resistance of steel.	62
Sources of error	68
Concluding remarks	
Addendum: On a simple method for the galvanic calibration of a wire	72
The nature of the phenomenon of temper, as observed in steel, discussed from an electrical stand-	
point, particularly in reference to the analogous behavior of malleable cast iron and of alloys	
of silver	76
Introduction	76
Experiments with alloys	80
The general phenomenon of temper regarded from the chemical and from the mechanical	
standpoint	88
The phenomenon of glass hardness discussed from the chemical and from the mechanical	
standpoint	-98
Experiments with malleable cast iron	190
The thermo-electric effect of magnetization	
The influence of hardness on the maximum of magnetization which thin cylindrical stoel rods	
of different dimensions permanently rotain	111
Plan and purpose of the present experiments	111
The material used	115
Method of magnetization	
Measurement of magnetic moment	
Determination of the degree of hardness	
Method of annealing	
Magnetic results for rods of large dimension-ratio.	
Results with rods of smaller dimensional ratio	128

.

BULLETIN 14.

of hardness on the maximum of magnetization, etc.—continued.	Page. 136
n	
n: Density-effect of incipient annealing of hard steel	
g of steel considered in its bearing on the power of magnetic retention, and on the	,
f magnetic stability of this material	
ion	
uess as regards variation of temperature	
retentiveness as regards the effects of percussion, etc	
n: Results of H. Wild, of St. Petersburg, with magnets tempered and magnetized aethod proposed in this chapter	
finition of steel based on the electrical behavior of iron with gradually increasing	
arburation	
ion	
iron	176
•••••••••••••••••••••••••••••••••••••••	177
	178
1	
al or impure iron carburets	
eralization	
y of the principal data	194
in the relation between the thermo-electric properties, the specific resistance, and s of steel (1879)	
ory remarks	
s for hardening thin steel wire	204
f measuring the hardness of steel electrically	205
tion of thermo-electric hardness. Apparatus	208
tion of specific resistance	210
atal results	211
and thermo-electric properties of steel: deductions and supplementary experi-	
	217
and specific resistance of steel: deductions.	223
on the above considered as auxiliary to the determination of the relation between a and magnetic moment	
and magnetic moment	225

es published—the 3,000 required by the law relating to these bulletins, as ordered by the author. The latter have a leaf of dedication. Price, ee bulletins 27 and 35.

7-14 form vol. 11, as follows:

nent of the interior | Bulletins | of the | United States | georvey | Vol. II. | [Seal of the department of the interior] | gton | government printing office | 1885

bove, verso blank; contents of the volume, p. iii, verso blank; illustravolume, pp. v-vi; the eight bulletins, pp. 1-830. 8°. 25 plates and 39

cary edition of vol. II as follows:

Igress, | 2d session. | House of representatives | Mis.doc. | no. rtment of the interior | Bulletins | of the | United States | survey | Vol. II. | [Seal of the department of the interior] | gton | government printing office | 1885

bove on white paper; then follow contents, illustrations, and remainder s in the other edition.

es published, being the "usual number" edition. A portion of these were delivered unbound, as described above; the remainder were printed und in sheep, in which form they constitute the greater part of vol. 16 of laneous documents of the house of representatives for the second session eighth congress."

BULLETIN 15.

Cover title: Department of the interior | Bulletin | of the | United States | geological survey | no. 15 | Notes on the Mesozoic and Cenozoic paleontology | of California |

Washington | government printing office | 1885

General title: Department of the interior | Bulletin | of the | United States | geological survey | no. 15. | [Seal of the department of the interior] |

Washington | government printing office | 1885

Special title: United States geological survey | J. W. Powell director | On the | Mesozoic and Cenozoic paleontology | of | California | by | Charles A. White m. d. | [Survey design] |

Washington | government printing office | 1885

Paper cover bearing title as above; advertisement of the publications of the survey, 2 unpaged leaves, verso of last one blank; general title as above, verso blank; special title as above, verso blank; contents, p. 5, verso blank; text, pp. 7-32; index, p. 33, verso blank; notice as to numbering and binding, verso of back cover. 8°.

CONTENTS OF BULLETIN 15.

	Page.
General remarks	. 7
The Chico-Téjon series	. 1
The Shasta group	. 15
Relations of the Shasta group to strata beyond the limits of California	. 22
Relations of the fauna of the auriferous slates to that of the Shasta group	. 2-3
The geological age of the Ancella-bearing strata of California	. >
Certain Cretaceous strata which apparently belong between the Shasta and the Chico groups	. 23
Remarks on certain ('alifornian fossils which have been identified with eastern species	. 2.
On the separation of contemporaneous Cretaceous faunas in western North America	. 34
Conclusion	. 14
Index	. 3=
3 100 conies published - 3 000 required by the law relating to these bulleting	ant

3,100 copies published.-3,009 required by the law relating to these bulletins, and 100 extras ordered by the author. Price, 5 cents.

BULLETIN 16.

Cover title: Department of the interior | Bulletin | of the | United States | geological survey | no. 16 | On the higher Devonian faunas of Ontario | county, New York.]

Washington | government printing office | 1885

General title: Department of the interior | Bulletin | of the | United States | geological survey | no. 16 | [Seal of the department of the . interior] |

Washington | government printing office | 1885

Special title: United States geological survey | J. W. Powell director | On | the higher Devonian faunas | of | Ontario county New York | by | John M. Clarke | [Survey design] |

Washington | government printing office | 1885

Paper cover bearing title as above; advertisement of the publications of the survey, 2 unpaged leaves, verso of last one blank; general title as above, verso blank; special title as above, verso blank; letter of transmittal from Charles D. Walcott,

į,

. /

paleontologist, to the director, p. 5, verso blank; contents and illustrations, p. 7, verso blank; text, pp. 9-76 (43-110 of the volume); index, pp. 77-80; explanations of plates, pp. 82, 84, 86 (versos), rectos blank, each explanation facing its plate; notice as to numbering and binding, outside of back cover. 8°. Plates 1-111.

CONTENTS OF BULLETIN 16.

	rage.
Letter of transmittal	5
Introductory remarks	់ទ
•Bibliography of the formations	9
Petrographic and paleontologic characters of the Genesee beds	13
Review of the fossils of the Genessee shales of New York	17
Petrographic and paleontologic characters of the Naples beds	35
Boview of fauna and flora of the Naples beds	40
Petrographic and paleontologic characters of the Portage beds	67
Fauna of Chemung beds at High point	72

3,100 copies published—3,000 required by the law relating to these bulletins, and 100 ordered by the author. Price, 5 cents.

BULLETIN 17.

Cover title: Department of the interior | Bulletin | of the | United States | geological survey | no. 17 | On the development of crystallization in the igneous | rocks of Washoe Nevada with notes on | the geology of the district |

Washington | government printing office | 1885

General title: Department of the interior | Bulletin | of the | United States | geological survey | no. 17 | [Seal of the department of the interior] |

Washington | government printing office | 1885

Special title: United States geological survey | J. W. Powell director | On the | development of crystallization | in the | igneous rocks of Washoe Nevada | with | notes on the geology of the district | by | Arnold Hague and Joseph P. Iddings | [Survey design] |

Washington | government printing office | 1885

Paper cover bearing title as above; advertisement of the publications of the survey, 2 unpaged leaves, verso of last one blank; general title as above, verso blank; special title as above, verso blank; contents, p. 5, verso blank; letter of transmittal by Arnold Hague to the director, p. 7, verso blank; text, pp. 9-41 (129-161 of the volume), verso blank; index, pp. 43-44; notice as to numbering and binding, outside of back cover. 8°.

CONTENTS OF BULLETIN 17.

Page. Letter of transmittal Introductory 9 Diabase and angite-andesite 12 Granular diorite..... 21 Porphyritic diorite and earlier hornblende-andesite 22 Mica diorite and later hornblende-andesite 92 Geological and chemical evidence..... Conclusions..... 39 Index..... 43 3,200 copies published -3,000 required by the law relating to these bulletins, and

200 extras ordered by the authors. Price, 5 cents.

BULLETIN 18.

Cover title: Department of the interior | Bulletin | of the | United States | geological survey | no. 18 | On marine Eocene fresh water Miocene and other | fossil Mollusca of western North America |

Washington | government printing office | 1885

General title : Department of the interior | Bulletin | of the | United States | geological survey | no. 18 | [Seal of the department of the interior] |

Washington | government printing office | 1885

Special title: United States geological survey | J. W. Powell director | On | marine Eocene fresh water Miocene | and other fossil Mollusca | of | western North America | by | Charles A. White m. d. | [Survey design] |

Washington | government printing office | 1885

Paper cover bearing title as above; advertisement of the publications of the survey, 2 unpaged leaves, verso of last one blank; general title as above, verso blank; special title as above, verso blank; contents and illustrations, p. 5; verso blank; text, pp. 7-19 (171-183 of the volume), verso blank; index, p. 21; explanation of plate 1, p. 22 (facing plate 1); explanation of plate 11, p. 24 (facing plate 11), rectoblank; explafiation of plate 111, p. 26 (facing plate 111), recto blank; notice as to numbering and binding, outside of back cover. 8°. Plates 1-111; figs. 1-3 and 3a_

3,050 copies published—3,000 required by the law relating to these bulletins, and 50 extras ordered by the author. Price, 5 cents.

CONTENTS OF BULLITIN 18.

	Page_
The occurrence of Cardita planicosta Lamarck in western Oregon	
Fossil Mollusca from the John Day group in eastern Oregon	1
, Unionidæ	1
Helicidæ	1 🔳
Supplementary notes on the non-marine fossil Mollusca of North America	1
Additions	1 🕿
Corrections	1. 🎞
Index	

BULLETIN 19.

Cover title: Department of the interior | Bulletin | of the | United States | geological survey | no. 19 | Notes on the stratigraphy of California |

Washington | government printing office | 1885

General title: Department of the interior | Bulletin | of the | United States | geological survey | no. 19 | [Seal of the department of the interior] |

Washington | government printing office | 1885

Special title: United States geological survey | J. W. Powell director | Notes | on the | stratigraphy of California | by | George F. Becker | |Survey design] |

Washington | government printing office | 1885

Paper cover bearing title as above; advertisement of the publications of the survey, 2 unpaged leaves, verso of last one blank; general title as above, verso

blank; special title as above, verso blank; contents, p. 5, verso blank; text, pp. 7-25 (197-215 of the volume), verso blank; index, pp. 27-28; notice as to numbering and binding, outside of back cover. 8°.

CONTENTS OF BULLETIN 19.

	rage.
Introductory	7
Matamorphic rooks of the Coast ranges	7
Age of the metamorphic rucks of the Coast ranges	8
Nonconformity between the Knoxville beds and the Chico	12
Identity of the Mariposa and Knoxville beds	18
Relation of the Cascades to the Sierra and the Coast ranges of California	20
Other Mesozolo beds	20
Paleozoic rocks of California	21
The Coast ranges members of the western cordillers system	23 -
Index	

3,150 copies published—3,000 required by the law relating to these bulletins, and 150 extras ordered by the author. Price, 5 cents.

BULLETIN 20.

Cover title: Department of the interior | Bulletin | of the | United States | geological survey | no. 20 | Contributions to the mineralogy of the | Rocky mountains |

Washington | government printing office | 1885

General title: Department of the interior | Bulletin | of the | United States | geological survey | no. 20 | [Seal of the department of the interior] |

Washington | government printing office | 1885

Special title: United States geological survey | J. W. Powell director | Contributions | to the | mineralogy of the Rocky mountains | by | Whitman Cross and W. F. Hillebrand | [Survey design] |

Washington | government printing office | 1885

Paper cover bearing title as above; advertisement of the publications of the survey, 2 unpaged leaves, verso of last one blank; general title as above, verso blank;
special title as above, verso blank; letter of transmittal by S. F. Emmons, geologist in charge, to the director, p. 5, yerso blank; contents and illustrations. pp. 7-9, verso blank; introductory remarks. pp. 11-12; text, pp. 13-109 (231-327 of the volume), verso blank; index, pp. 111-113; explauation of plate, p. 114 (facing the plate); notice as to numbering and binding, outside of back cover. 8³. Plate I, consisting of 21 figures.

CONTENTS OF BULLETIN 20

Page.

Introductory remarks	11
IMinerals from the basalt of Table mountain, Golden, Colorado, by Whitman Cross and W.	
F. Hillebrand	13
Description of Table mountain	13
Manner of occurrence of the minerals	14
Order of deposition	15
Zeolites. First group	15
General	15
Leumontite	16
Description	16
Chemical composition	16
Mixed scolites	17
General description	17

10.00

144 PUBLICATIONS OF THE U. S. GEOLOGICAL SURVEY. [BULL 109.

• •

•

	ites—continued.
	Lixed zeolites - continued.
	Chemical composition
	Thomsonite spherules
	Chemical identification
Zeol	ites. Second group
	Stilbite. ("Desmin" German.)
	General
•	
	Crystal form and optical properties
	Analysis
•	Chabazite
	General
	Chemical composition
	Thomsonite
	Occurrence and general description
	Chemical composition
	Discussion of analyses
	Relation to "mesole"
	Analeite
	General description
	Optical behavior
	Chemical composition
	Apophyllite
	General description
	Optical properties
	Chemical composition
	Alteration
,	Mcsolite
	General description
	•
_	Chemical composition
2	Natrolite
	Description and analysis
1	Scolecite
	Description and analysis
· 1	evynite
	(jeneral description
	Chemical composition
	r minerals
1	3ole
	Description and analysis
	Calcite
	Occurrence and description
TT	erals from the neighborhood of Pike's peak, by Whitman Cross and W. F. Hi'lebraud,
11	grans from the heighborhood of Tike's peak, by with an closes and w. F. Iff febrand.
(Jeneral
	List of species known
	Mode of occurrence
4	Cryolite
	Locality
•	
	Occurrence and association
	Occurrence and association Purely scientific value of the discovery
·	Occurrence and association Purely scientific value of the discovery Recent literature of cryolite and its alteration pro lucts
	Occurrence and association Purely scientific value of the discovery Recent literature of cryolite and its alteration pro lucts
	Occurrence and association Purely scientific value of the discovery Recent literature of cryolite and its alteration pro lucts. General description. Twin structure
	Occurrence and association Purely scientific value of the discovery Recent literature of cryolite and its alteration pro lucts. General description. Twin structure
	Occurrence and association Purely scientific value of the discovery Recent literature of cryolite and its alteration pro lucts. General description. Twin structure Chemical composition.
	Occurrence and association Purely scientific value of the discovery Recent literature of cryolite and its alteration pro lucts. General description. Twin structure Chemical composition. Alteration of cryolite
	Occurrence and association Purely acientific value of the discovery Recent literature of cryolite and its alteration pro lucts. (ceneral description Twin structure Chemical composition Alteration of cryolite Pachnolite
	Occurrence and association Purely actentific value of the discovery Recent literature of cryolite and its alteration pro lucts. General description. Twin structure Chemical composition. Alteration of cryolite. Pachnolite. From the thin walls.
	Occurrence and association Purely scientific value of the discovery Recent literature of cryolite and its alteration pro lucts. (icneral description. Twin structure Chemical composition. Alteration of cryolite Pachnolite From the thin walls From the bluish massive alteration product
	Occurrence and association Purely scientific value of the discovery Recent literature of cryolite and its alteration pro lucts General description. Twin structure Chemical composition Alteration of cryolite Pachnolite From the thin walls From the bluish massive alteration product Crystallographical determinations.
	Occurrence and association . Purely scientific value of the discovery . Recent literature of cryolite and its alteration pro lucts . General description . Twin structure . Chemical composition . Alteration of cryolite . Pachnolite . From the thin walls . From the bluish massive alteration product . Crystallographical determinations . Chemical investigation .
1	Occurrence and association . Purely actentific value of the discovery . Becent literature of cryolite and its alteration products . General description . Twin structure . Chemical composition . Alteration of cryolite . Pachnolite . From the thin walls . From the bluish massive alteration product . Crystallographical determinations . Chemical investigation . Other forms of pachnolite .
1	Occurrence and association Purely actentific value of the discovery Recent literature of cryolite and its alteration pro lucts. General description. Twin structure Chemical composition. Alteration of cryolite. Pachnolite. From the thin walls From the bluish massive alteration product Crystallographical determinations. Chemical investigation Other forms of pachnolite.
1	Occurrence and association Purely actentific value of the discovery Recent literature of cryolite and its alteration pro lucts. General description. Twin structure Chemical composition. Alteration of cryolite. Pachnolite. From the thin walls From the bluish massive alteration product Crystallographical determinations. Chemical investigation Other forms of pachnolite.
1	Occurrence and association Purely actentific value of the discovery Becent literature of cryolite and its alteration products. General description. Twin structure. Chemical composition. Alteration of cryolite. Pachnolite. From the thin walls. From the bluish massive alteration product. Crystallographical determinations. Chemical investigation. Other forms of pachnolite.

L.-Minerals from the baselt of Table mountain Golden Colorado ate - continued

•

II.—Minerals from the neighborhood of Pike's peak, etccontinued. Elpasolite, a new mineral	Раде.
Gearksutite	
General description	
Chemical investigation	
Evigtokite.	
Prosopite	
Occurrence	
Crystalling form and physical properties	
Chemical investigation	
Zircon	
General occurrence	
Zircon from the Eureka tunnel	
Kaolinite	
Phonacite	
From Crystal park	
Phenacite from near Florissant	
Topaz	
Crystal park	
Florissant	
· Topaz from Devil's head mountain	
Appendix	
Notes upon the occurrence of topaz at Devil's head mountain, by W.	B. Smith
Topaz	
Microcline	
Cassiterite	
Fluorite	
IIIOn the lustre exhibited by sanidine in certain rhyolites, by Whitman C	
Sanidine in rhyolite from Chalk mountain	
Sanidine in rhyolite from Ragged mountain	
Previous description of lustre in feldspar	
Lustre upon other sanidines	
Conclusion	
IV An unusual occurrence of topaz, by Whitman Cross	
VAssociated rare minerals from Utah, by W. F. Hillebrand	
Olivenitø	
Conichalcite	
Chenevizito	
🛦 hydrous cupri calcium arseniate	
Jarosite	
The massive ore	
VIMiscellaneous mineral notes, by W. F. Hillebrand	
Löllingite	
Occurrence.	
Description	89
Chemical composition	
Zinckenite	
Cosalite	
Hübnerite	
Bindheimite	
Kaolinite	
Chemical composition	
A chromiferous pseudomorph	
Native lead	
♥IINew mineral species from Colorado, by W. F. Hillebrand	
Zunyite	
Guitermanite	
A probably new mineral	

3,200 copies published—3,000 required by the law relating to these bulletins, and 200 extras ordered by the authors. Price, 10 cents.

BULLETIN 21.

Cover title: Department of the interior | Bulletin | of the | United States | geological survey | no. 21 | The lignites of the great Sioux res-Bull, 100-10

1

146 PUBLICATIONS OF THE U.S. GEOLOGICAL SURVEY. [BULL 100.

ervation—a | report on the region between the Grand | and Moreau rivers Dakota |

Washington | government printing office | 1885

General title: Department of the interior | Bulletin | of the | United States | geological survey | no. 21 | [Seal of the department of the interior] |

Washington | government printing office | 1885

Special title : United States geological survey | J. W. Powell director | The lignites | of the | great Sioux reservation | a report on the region between the Grand | and Moreau rivers Dakota | by | Bailey Willis | [Survey design] |

Washington | government printing office | 1885

۰.

Paper cover bearing title as above; advertisement of the publications of the survey. 2 unpaged leaves, verso of last one blank; general title as above, verso blank; special title as above, verso blank; letter of transmittal, p. 5, verso blank; contents and illustrations, p. 7, verso blank; text, pp. 9–14 (341–346 of the volume); index, pp. 15–16. 8. Plates 1-V (III being double and IV and V folded maps).

3,000 copies published, the number required by the law relating to these bulletins. Price, 5 cents.

BULLETIN 22.

Corer title: Department of the interior | Bulletin | of the | United States | geological survey | no. 22 | On new Cretaceous fossils from California |

Washington | government printing office | 1885

General title: Department of the interior | Bulletin | of the | United States | geological survey | no. 22 | [Seal of the department of the interior] |

Washington | government printing office | 1885

Special title: United States geological survey | J. W. Powell director | On | new Cretaceous fossils | from | California | by | Charles A. White m. d. | [Survey design] |

Washington | government printing office | 1885

Paper cover bearing title as above; advertisement of the publications of the survey, 2 unpaged leaves, verso of last one blank; general title as above, verso blank; special title as above, verso blank; contents and illustrations, p. 5, verso blank; text pp. 7-14 (355-362 of the volume); plate explanations, pp. 14 [bis], 16, 18, 20, 22, (versos), rectos blank, each explanation facing its plate; index, p. 25, verso blank; notice as to numbering and binding, outside of back cover. 8°. Plates I-V.

CONTENTS OF BULLETIN 22.

	Page.
General remarks	. 7
Chamidæ	. 9
Trochid#	. 13
Neritidæ	. 12
Cerithiidæ	17
Soliriidæ	. 14
Index	15
3,050 copies published—3,000 required by the law relating to these bulleting	s, and
50 extras ordered by the author. Price, 5 cents.	

WABMAN.]

BULLETIN 23.

Cover title: Department of the interior | Bulletin | of the | United States | geological survey | no. 23 | Observations on the junction between the Eastern | sandstone and the Keweenaw series on | Keweenaw point, | lake Superior |

Washington | government printing office | 1885

General title: Department of the interior | Bulletin | of the | United States | geological survey | no. 23 | [Seal of the department of the interior] |

Washington | government printing office | 1885

Special title: United States geological survey | J. W. Powell director | Observations | on the | junction between the Eastern sandstone | and the | Keweenaw series | on | Keweenaw point, lake Superior | by | R. D. Irving and T. C. Chamberlin | [Survey design] |

Washington | government printing office | 1885

Paper cover bearing title as above; advertisement of the publications of the snrvey, 2 unpaged leaves, verso of last one blank; general title as above, verso blank; special title as above, verso blank; contents, p. 5, verso blank; illustrations, pp. 7-8; letter of transmittal by Irving to the director, p. 9, verso blank; text, pp. 11-119 (385-193 of the volume), verso blank; index pp. 121-124; title for vol. III (see below), verso blank; contents for vol. III, p. iii, verso blank; illustrations for vol. III, pp. v-vii; notice as to numbering and binding, outside of back cover. 8°. Plates 1-XVII; figs. 1-26.

CONTENTS OF BULLETIN 23.

PART I. LOCAL DESCRIPTIONS.

Introductory	11
Bête grise bay	12
Wall ravine	23
Saint Louis ravine	27
Douglass Houghton ravine	30
Torch lake quarry	49
Hungarian ravine	
The contact at other points	

PART II. DISCUSSION OF VIEWS; CONCLUSIONS.

The Jackson view	71
The Foster and Whitney view	73
The Agassiz view	80
The Rominger view	
The Credner view	91
Conclusions of the authors	98
Index 1	21

3,000 copies published, the number required by the law relating to these bulletins. Price, 15 cents.

Bulletins 15-23 form vol. III, as follows:

Department of the interior | Bulletins | of the | United States | geological survey | Vol. III | [Seal of the department of the interior] |

Washington | government printing office | 1885

Title as above, verso blank; contents of the volume, p. iii, verso blank; illustrations of the volume, pp. v-vii, verso blank; the nine bulletins, pp. 1-498. 8°. 34 plates and 34 figures,

Pago

148 PUBLICATIONS OF THE U. S. GEOLOGICAL SURVEY. [BULL 100.

Documentary edition of vol. III as follows:

49th congress, | 1st session. | House of representatives. | Mis. doc. | no. 33. | Department of the interior | Bulletins | of the | United States

| geological survey | Vol. III | [Seal of the department of the interior] | Washington | government printing office | 1885

Title as above on white paper, verso blank; contents, illustrations, and remainder of collation as in the other edition.

1,900 copies published, being the "usual number" edition. A portion of the edition (about 800 copies) were delivered unbound, as described above; the remainder were printed later and bound in sheep, in which form they constitute a portion of vol. 1 of the "Miscellaneous documents of the house of representatives for the first session of the forty-ninth congress."

BULLETIN 24.

Cover title: Department of the interior | Bulletin | of the | United States | geological survey | no. 24 | List of marine Mollusca comprising the Quaternary | fossils and recent forms from American local- | ities between cape Hatteras and cape | Roque including the Bermudas |

Washington | government printing office | 1885 -

General title: Department of the interior | Bulletin | of the | United States | geological survey | no. 24 | [Seal of the department of the interior] |

Washington | government printing office | 1885

Special title: United States geological survey | J. W. Powell director | List | of | marine Mollusca | comprising the | Quaternary fossils and recent forms | from | American localities between cape Hatteras and cape Roque | including the Bermudas | by | William Healey Dall | [Survey design] |

Washington | government printing office | 1885

Paper cover bearing title as above; advertisement of the publications of the survey, 2 unpaged leaves, verso of last one blank; general title as above, verso blank; special title as above, verso blank; contents, p. "5-6", verso blank; introductory, pp. 7-8; bibliography, pp. 9-17; abbreviations for localities, p. 18; list of marine Mollusca, pp. 19-336; notice as to numbering and binding, outside of back cover. 8°.

3,000 copies published, the number required by the law relating to these bulletins. Price, 25 cents.

BULLETIN 25.

Cover title: Department of the interior | Bulletin | of the | United States | geological survey | no. 25 | The present technical condition of the steel | industry of the United States |

Washington | government printing office | 1885

General title: Department of the interior | Bulletin | of the | United States | geological survey | no. 25 | [Seal of the department of the interior] |

Washington | government printing office | 1885

WARMAR.j

h--

Special title: United States geological survey | J. W. Powell director | The present technical condition | of the | steel industry | of the | United States | by | Phineas Barnes | [Survey design] |

Washington | government printing office | 1885

Paper cover bearing title as above; advertisement of the publications of the survey, 2 unpaged leaves, verso of last one blank; general title as above, verso blank; special title as above, verso blank; contents, p. [5], verso blank; letter of transmittal by Albert Williams, jr., geologist in charge, to the director, p. 7, verso blank; text, pp. [9]-82 (345-418 of the volume); index, pp. 83-85; notice as to numbering and binding, verso of back cover. 8° .

CONTENTS OF BULLETIN 25.

Letter of transmittal	Page
Letter of transmittal	
Rew ma@rial	
Carbon	
Silicon	
Manganese	
Sulphur	
Phosphorus	
Rare metals in combination	
Processes	
Crucible process	
Beasemer process	
Open hearth process	
Furnaces	
Fuels	
Refractories	
Converting methods	
Basic process	
Apparatus	
Steam machinery	40
Hydraulic machinery	
Finishing machinery	
Steel castings	65
Steel plates	
General methods and requirements in testing	
Recent applications of steel	
Index	
2 000 conics publicled the number required by the law roled	time to those bulleting

3,000 copies published, the number required by the law relating to these bulletins. Price, 10 cents.

BULLETIN 26.

Cover title: Department of the interior | Bulletin | of the | United States | geological survey | no. 26 | Copper smelting |

Washington | government printing office | 1885

General title: Department of the interior | Bulletin | of the | United States | geological survey | no. 26 | [Seal of the department of the interior] |

Washington | government printing office | 1885

Special title: United States geological survey | J. W. Powell, director | Copper smelting | by | Henry M. Howe | [Survey design] | Washington | government printing office | 1885

Paper cover bearing title as above; advertisement of the publications of the survey, 2 unpaged leaves, verso of last one blank; general title as above, verso blank;

n- ---

150 PUBLICATIONS OF THE U. S. GEOLOGICAL SURVEY. [BULL 100.

special title as above, verso blank; contents, pp. 5-7, verso blank; letter of transmittal by Albert Williams, jr., geologist in charge, to the director, p. 9, verso blank; text, pp. 11-104 (433-526 of the volume); index, pp. 105-107; notice as to numbering and binding, outside of back cover. 8°.

CONTENTS OF BULLETIN 26.

Letter of transmittal	
Antivuuctivu	. 11
I. .	
Reverberatory method for sulphureted ores	. 15
1. Ore roasting	
Roasting in heaps or piles	
Roasting in stalls	
Kiln roasting	
Furnaces for fine ore	
Hasenclever and Helbig's	
Gerstenhöfer's	
Maletra's	
Spence's	
Revolving cylinders	
The Stetafeldt furnace	
Reverberatory furnaces	
Open reverberatories	
Muffles	. 24
Mechanical reverboratories	. 24
Objects of the roasting	. 25
a. Oxidation of the iron, and incidentally of the sulphur	
b. The expulsion of arsenic and antimony	
Pile and stall roasting	
Roasting in reverberatories	
Comparison of heap and reverberatory reasting	
2. Smelting the roasted ore in reverberatories	
Furnace construction	
Fire box	. 28
Fire bridge	. 29
Binding.	
Erection of binding	. 33
The masonry	. 32
The bottom or hearth	
Size and shape of hearth	. 84
Chimneys.	
Draft	. 35
Separate chimneys.	
Central chimneys	
Shape	. 37
Stability	
Iron vs. brick chimneys	
Linings	
Batter	
Gas furnaces	
Smelting operation	. 44
The matte	
The slag	
In general	
Classification	
Fusibility, simple silicates	
Multiple silicates	
Specific gravity	
Corrosiveness	
Liquidity	
Scorification	
Chemical reactions	
In general	
Arsenic and antimony.	

,

-

×.

.

Reverberatory method for sulphureted ores-continued.	Page.
3. Reasting the first matte (coarse metal)	54
The aim	. 54
The operation	56
4. Smelting reasted coarse metal for white metal	58
The sim	58
The operation	60
Chemical reactions	61
4 a. Smelting roasted coarse metal for blue metal	62
The furnaces	62
The operation	63
4 b. Roasting-smelting the raw blue metal for regule and bottoms	63
The sim	63
The operation	63
Chemical reactions	64
5. Roasting smelting the raw white metal and regule for blistered copper	66
The aim	66
	66
The operation	
Classification of eres and slags	70
- Ores	70
Slags	72

п.

Reverberatory method for oxidized ores and native copper	73
Reducing-smelting with carbon	73
Smelting without carbon	74
Comparison of the two methods	74

ш.

III.	
Shaft furnace process for sulphureted ores	74
General plan	74
1. Ore roasting	76
2. Ore smelting	76
In general	76
The deuxidizing effect	80
The average temperature of the ore	80
The proportion of fuel to burden	80
The prosity of the fuel.	80
The porosity of the ore	80
The intimacy of mixture.	80
The basicity of the mixture.	80
	80
The infusibility of the mixture	80 80
The prependerance of iron oxide	81
Height vs. width	
Sulphides	82
Arsenic and antimony	82
Volume of furnace	83
Raschette furnaces	85
Disposition of crucible	86
Internal crucibles	86
Crucibles, partly internal, partly external	87
External crucibles	87
Water-jacketed vs. brick walls	88
Cast vs. wrought-iron jackets	90
Blast, tuyeres, etc	91
Hot blast	92
Products	92
Matto	92
Slag	93
Details of working	94
Mechanical charging	94
Changing tuyeres	95
Filter charging	95
Fine ore	95
3. Reasting the first matte	96

152 PUBLICATIONS OF THE U. S. GEOLOGICAL SURVEY. [BULL 100.

Shaft furnace process for sulphureted ores—continued.	Page.
4. Smelting the roasted first matte	. 96
Products	
Black copper	. 98
Matte	. 98
Slags	. 93
IV.	
Shaft furnace process for oxidized ores and native copper	. SO
v.`	
Comparison of the reverberatory and shaft furnace methods	. 99
Composition of charge	. 99
Labor and fuel	. C9
Arsonic and autimony	. 100
Technical skill	. 101 ,
The first cost of construction	. 101
Repairs	. 101
The loss of copper	. 101
Fines	. 101
Salamanders	101
Rapidity	. 101
Size of establishment	. 102
Bringing forward	. 102
VI.	
Résumé	. 102
ADDENDUM.	
Matte roasting in reverberatory furnaces at the Oxford copper and sulphur works	:. 10
2 000 sector multipled the second sector is at the term relation to these built	

3,000 copies published, the number required by the law relating to these bulletins. Price, 10 cents.

BULLETIN 27.

Cover title: Department of the interior | Bulletin | of the | United States | geological survey | no. 27 | Work done in the division of chemistry and physics | mainly during the fiscal year 1884–785 |

Washington | government printing office | 1886

General title: Department of the interior | Bulletin | of the | United States | geological survey | no. 27 | [Seal of the department of the interior |]

Washington | government printing office | 1886

Special title: United States geological survey | J. W. Powell, director | Report of work done | in the | division of chemistry and physics | mainly during the | fiscal year 1884–'85 | [Survey design] |

Washington | government printing office | 1886

Paper cover bearing title as above; advertisement of the publications of the survey, 2 unpaged leaves, verso of last one blank; general title as above, verso blank; special title as above, verso blank; contents, p. 5, verso blank; preface by F. W. Clarke, chief chemist, p. 7, verso blank; text, pp. 9-76 (539-606 of the volume); index, pp. 77-80; notice as to numbering and binding, outside of back cover. 8⁵.

CONTENTS OF BULLETIN 27.

Preface	Page.
Topaz from Stoneham, Me.: by F.W. Clarke	
On the separation of titanium and aluminum, with a note on the separation of titanium and	
irou; by F. A. Gooch	16

BULLETINS 27 AND 28.

153

MISCELLANEOUS ANALYSES.

Minerals from Washington, D. C	62
Fayalite from the Yellowstone park	63
Serpentine from Newburyport, Mass	63
Kaolin from Aiken, S. C.	63
Hornblende andesite from Bogusloff island, Alaska	63
Eruptive rocks from New Mexico	64
Dacite from Washee, Nev	65
Rhyolite from Washoe, Nev	66
Blue Ohio sandstone	66
Sandstone from Stony point, Mich	66
Clays from Henry county, Illinois	66
Residuary clays from Wisconsin	67
Maritime soils from Massachusetts?.	68
Ofilitic sand from Great salt lake	69
Two incrustations from Nevada	69
Marl from Wa Keeney, Kans	71
Incrustation from a gas well, Armstrong county, Pennsylvania	71
Two porcelain clays from China	71
Ancient Mexican comont	72
Brown iron ore from Timonium, Md	72
Brown iron ore from Randolph county, West Virginia	73
Coal from Randolph county, West Virginia	72
Coal and limestone from Randolph county, West Virginia	74
Lignite from Turtle mountains, Dakota	74
Coal from Arizona	74
Water from Matthews' warm springs, Montana	75
Water from White sulphur springe, Montana	75
Water from near Santa F6, N. Mex.	75

3,000 copies published, the number required by the law relating to these bulletins. Price, 10 cents.

BULLETIN 28.

- Cover title: Department of the interior | Bulletin | of the | United States | geological survey | no. 28 | The gabbros and associated hornblende rocks | occurring in the neighborhood | of Baltimore, Md. |

Washington | government printing office | 1886

General title: Department of the interior | Bulletin | of the | United States | geological survey | no. 28 | [Seal of the department of the interior] |

Washington | government printing office | 1886

Special title: United States geological survey | J. W. Powell, director | The gabbros | and | associated hornblende rocks | occurring in the | neighborhood of Baltimore, Md. | by | George Huntington Williams, ph. d. | associate professor in the Johns Hopkins university. | [Survey design] |

Washington | government printing office | 1886

Paper cover bearing title as above; advertisement of the publications of the survey, 2 unpaged leaves, verso of last one blank; general title as above, verso blank; special title as above, verso blank; contents, p. 5, verso blank; illustrations, pp.

154 PUBLICATIONS OF THE U.S. GEOLOGICAL SURVEY. (BULL. 100.

7-8; text, pp. 9-59 (619-669 of the volume); explanation of plate 1, p. 60 (plate 1 facing); explanation of plate 11, p. 64, of plate 111, p. 68, of plate 119, p. 72, recto of each blank, each explanation facing its plate; index, pp. 75-78; notice as to numbering and binding, outside of back cover. 8°. Plates 1-1V, the last one being a geological map.

CONTENTS OF BULLETIN 28.

D---

	age.
Introduction	9
Summary	11
The limits of the gabbro area near Baltimore and the general character of the rocks composing it.	13
Petrographical description of the hypersthene-gabbro	18
Petrographical description of the gabbro-diorite	27
Genetic relations of the hypersthene gabbro and the gabbro-diorite	34
1. Geological relations of the gabbro and diorite to each other and to the surrounding rocks.	34
2. Chemical relations of the gabbro and diorite	87
3. Microscopical relations of the gabbro and diorite	40
4. General conclusions	45
The olivine-bronzite-gabbro, peridotites, and associated serpentines and amphibols rocks of the	
Baltimoro region	50
Index	75

3,000 copies published, the number required by the law relating to these bulletins. Price, 10 cents.

BULLETIN 29.

Cover title: Department of the interior | Bulletin | of the | United States | geological survey | no. 29 | On the fresh-water invertebrates of the | North American Jurassic |

Washington | government printing office | 1886

General title: Department of the interior | Bulletin | of the | United States | geological survey | no. 29 | [Seal of the department of the interior] |

Washington | government printing office | 1886

Special title: United States geological survey | J. W. Powell, director | On the | fresh-water invertebrates | of the | North American Jurassic | by | Charles A. White, m. d. | [Survey design] |

Washington | government printing office | 1886

Paper cover bearing title as above; advertisement of the publications of the survey, 2 unpaged leaves, verso of last one blank; general title as above, verso blank; special title as above, verso blank; contents, p. 5, verso blank; illustrations, p. 7, verso blank; text, pp. 9–24 (697–712 of the volume); plate explanations, pp. 26, 30, 34, 38 (versos), rectos blank, each explanation facing its plate; index, p. 41, verso blank; notice as to numbering and binding, outside of back cover. 8°. Plates I-IV.

CONTENTS OF BULLETIN 29.

	. n	ige.
General remarks		9
Description and citation of species		14
Mollusca		15
Crustacea		23
Index		41

3,000 copies published, the number required by the law relating to these bulletins. Price, 5 cents.

BULLETIN 30.

Cover title: Department of the interior | Bulletin | of the | United States | geological survey | no. 30 | Second contribution to the studies of the Cambrian | faunas of North America |

Washington | government printing office | 1886

General title: Department of the interior | Bulletin | of the | United States | geological survey | no. 30 | [Seal of the department of the interior] |

Washington | government printing office | 1886

Special title: United States geological survey | J. W. Powell, director | Second contribution | to the | studies of the Cambrian faunas | of | North America | by | Charles Doolittle Walcott | [Survey design] |

Washington | government printing office | 1886

Paper cover bearing title as above; advertisement of the publications of the survey, 2 unpaged leaves, verso of last one blank; general title as above, verso blank; special title as above, verso blank; contents and note, p. 5, verso blank; illustrations, p. 7, verso blank; text, pp. 11–225 (737–951 of the volume); explanation of plate 1, p. 226 (facing plate 1); explanations of the remaining plates, pp. 230, 234, 238, and every fourth page thereafter to and including 354 (versos). rectos blank; each explanation facing its plate; index, pp. 357–369, verso blank; title for vol. IV, verso blank; contents for vol. IV, p. 1ii, verso blank; illustrations for vol. IV, pp. v-vii, verso blank; notice as to numbering and binding, outside of back cover. 8° . Plates 1–XXXIII; figs. 1–10.

CONTENTS OF BULLETIN 30.

CONTENTS OF DULLETIN 30,	
	Page.
Letter of transmittal	. 7
Introductory observations	. 11
Review of the strata and faunas referred to the middle Cambrian or Georgia horizon	. 12
Summary of the Cambrian faunas of North America	. 59
On the use of the name Taconic	. 65
Acknowledgments	. 71
Description of the middle Cambrian fauna	. 72
Fucoidal remains, trails of annelids, etc	. 72
Spongiæ	. 72
Echinodermata	. 94
Brachiopoda	. 95
Lamellibranchiata	. 123
Gasteropola	. 125
Pteropoda	. 131
Pæcilopoda	. 149
lescription of a pteropol from the upper Cambrian or Potsdam horizon	. 223
ndex	. 357
3,000 copies published, the number required by the law relating to these bull Price, 25 cents.	letins.

Bulletins 24-30 form vol. 1V, as follows:

Department of the interior | Bulletins | of the | United States | geological survey | Vol. 1V | [Seal of the department of the interior] | Washington | government printing office | 1886

Title as above, verso blank; contents, p. iii, verso blank; illustrations, pp. v-vii, verso blank; the seven bulletins, pp. 1-1095. 84. 41 plates and 14 figures.

Documentary edition of vol. IV as follows:

156 PUBLICATIONS OF THE U. S. GEOLOGICAL SURVEY.

(BULL. 100.

De

49th congress, | 2d session. | House of representatives. | Mis. doc. | no. 163. | Department of the interior | Bulletins | of the | United States | geological survey | Vol. 1V | [Seal of the department of the interior] |

Washington | government printing office | 1887

'Title as above, verso blank; contents, illustrations, and remainder of collation as in the other edition.

1.734 copies, the "usual number," about 600 of which were delivered unbound; the remainder were printed later and bound in sheep, in which form they constitute a portion of volume 8 of the "Miscellaneous documents of the house of representatives for the second session of the forty-ninth congress."

BULLETIN 31.

Cover title: Department of the interior | Bulletin | of the | United States | geological survey | no. 31 | Systematic review of our present knowledge of fossil | insects, including myriapods and arachnids |

Washington | government printing office | 1886

General title: Department of the interior | Bulletin | of the | United States | geological survey | no. 31 | [Seal of the department of the interior] |

Washington | government printing office | 1886

Special title: United States geological survey | J. W. Powell, director | Systematic review | of our | present knowledge of fossil insects | including | myriapods and arachnids | by | Samuel Hubbard Scudder | [Survey design] |

Washington | government printing office | 1886

Paper cover bearing title as above; advertisement of the publications of the survey, 2 unpaged leaves, verso of last one blank; general title as above, verso blank; special title as above, verso blank; contents, pp. 5-6; letter of transmittal, p. 7, verso blank; text, pp. 9-113, verso blank; index of names, pp. 115-128; notice as to numbering and binding, outside of back cover; 8°. See bulletin no. 71.

CONTENTS OF BULLETIN 31.

T share of designed likes	rage.
Letter of transmittal	
Myriapoda	
Bibliography	. 9
Characteristics and phylogeny	. 9
Table showing geological distribution	. 13
1. Order Protosynguatha Scudder	
2. Order Chilopoda Latreille	
3. Order Archipolypoda Scudder	
4. Order Diplopoda Gervais	
Arachnida	
Bibliography	. 19
Characteristics and geological history	. 19
Table showing geological distribution	. 22
1. Order Acari Leach	. 22
2. Order Chelonethi Thorell	. 23
3. Order Anthracomarti Karsch	. 23
4. Order Pedipalpi Latreille	. 25
5. Order Scorpiones Thorell	. 26
6. Order Opiliones Sundevall	. 29
7. Order Araneze Sundevall	. 29

	Page.
Insecta	
Bibliography	
Characteristics and development	34 🛰
A. Palæodictyoptera Goldenberg	36
Bibliography	36
1. Section Orthopteroidea Scudder	38
2. Section Neuropteroidea Scudder	41
3. Section Hemipteroidea Scudder	45
4. Soction Coleopteroidea Scudder	45
B. Heterometabola Packard	46
1. Order Orthopters Olivier	46
Bibliography	46
2. Order Neuroptera Linné	51
Bibliography	51
3. Order Hemiptera Linné	58
Bibliography	58
4. Order Colcoptera Linné	65
Bibliography	65
C. Metabola Packard	85
5. Order Diptera Linné	85
Bibliography	85
6. Order Lepidoptera Linné	94
Bibliography	94
7. Order Hymenoptera Linné	96
Bibliography	96
History and distribution of fossil insects	102
Tables showing the geological distribution of insects,	110
Table of comparative distribution of extinct and existing orders	111
Comparative histories of Myriapoda, Arachnida, and Hexapoda	111
Table indicating the chronological range of presumed ancestral and extinct stocks	113
Index	115
2 000 contra multiplied the sumber required by the law relating to these bulls	4:

3,000 copies published, the number required by the law relating to these bulletins. Price, 15 cents.

BULLETIN 32.

Cover title: Department of the interior | Bulletin | of the | United States | geological survey | no. 32 | Mineral springs of the United States |

Washington | government printing office | 1886

General title: Department of the interior | Bulletin | of the | United States | geological survey | no. 32 | [Seal of the department of the interior] |

Washington | government printing office | 1886

Special title: United States geological survey | J. W. Powell, director | Lists and analyses | of the | mineral springs | of the | United States | (a preliminary study) | by | Albert C. Peale, m. d. | [Survey design] |

Washington | government printing office | 1886

Paper cover bearing title as above; advertisement of the publications of the survey, 2 unpaged leaves, verso of last one blank; general title as above, verso blank; special title as above, verso blank; contents, pp. 5-8; text, pp. 9-220 (137-348 of the volume); index, pp. 221-235, verso blank; notice as to numbering and binding, outside of back cover. 8°.

Arranged geographically by statcs, and under each state alphabetically by names of springs,

158 PUBLICATIONS OF THE U. S. GEOLOGICAL SURVEY. [BULL 100.

BULLETIN 33.

. Cover title: Department of the interior | Bulletin | of the | United States | geological survey | no. 33 | Notes on the geology of northern California |

Washington | government printing office | 1886

General title: Department of the interior | Bulletin | of the | United States | geological survey | no. 33 | [Seal of the department of the interior] |

Washington | government printing office | 1886

Special title: United States geological survey | J. W. Powell, director | Notes | on the | geology | of | northern California | by | J. S. Diller | [Survey design] |

Washington | government printing office | 1886

Paper cover bearing title as above; advertisement of the publications of the survey, 2 unpaged leaves, verso of last one blank; general title as above, verso blank; special title as above, verso blank; contents, p. 5, verso blank; letter of transmittal by C. E. Dutton to the director, p. 7, verso blank; text, pp. 9-21 (373-385 of the volume), verso blank;-index, p. [23], verso blank; notice as to numbering and binding, outside of back cover. 8⁻.

CONTENTS OF BULLETIN 33.

•	Page.
Letter of transmittal	. 7
Introductory	. 9
General topographic divisions of northern California and Oregon	. 9
Character and distribution of the carboniferous limestone	. 10
Structure of the Sierra novada range	12
Age of the faulting of the Sierra nevada range	
Age of the auriferous slates	
General distribution of the metamorphic, volcanic, and Cretaceous rocks	
Relation of the Sierra, Coast, and Cascade ranges	
Conclusions	
Index	

3,000 copies published, the number required by the law relating to these bulletins. Price, 5 cents.

BULLETIN 34.

Cover title: Department of the interior | Bulletin | of the | United States | geological survey | no. 34. | On the relation of the Laramie Molluscan fauna | to that of the succeeding fresh-water | Eocene and other groups |

Washington | government printing office | 1886

General title: Department of the interior | Bulletin | of the | United States | geological survey | no. 34 | [Seal of the department of the interior] |

Washington | government printing office | 1886

Special title: United States geological survey | J. W. Powell, director | On the relation | of the | Laramie Molluscan fauna | to that of

the | succeeding fresh-water Eccene | and other groups | by | Charles A. White, m. d. | [Survey design] |

Washington | government printing office | 1886

Paper cover bearing title as above; advertisement of the publications of the survey, 2 unpaged leaves, verso of last one blank; general title as above, verso blank; special title as above, verso blank; contents, p. 5, verso blank; illustrations, p. 7, verso blank; text, pp. 9-32 (397-420 of the volume); half-title "Plate 1," p. 33; explanation of plate 1, p. 34 (the plate facing); half-title "Plate 11," p. 37; explanation of plate 1, p. 38 (the plate facing); half-title "Plate 11," p. 41; explanation of plate 11, p. 42 (the plate facing); half-title "Velate 10," p. 45; explanation of plate

of back cover. 8°. Plates I-V.

CONTENTS OF BULLETIN 34.

iv, p. 46 (the plate facing); half-title "Plate v," p. 49; explanation of plate v, p. 50 (the plate facing); index, pp. 53-54; notice as to numbering and binding, outside

•	Page.
General remarks	9
Description of species	20
Mollusca	20
Unionidæ	20
Cyrenidæ	21
Limnæidæ	22
Physidæ	24
Ancylidæ	26
Helicidae	
Pupidæ	27
Ceriphasiide	28
Rissoidæ	30
Viviparidas	31
Crustacea	32
Cypridæ	32
Index	
2,000 series multiplied the number manined by the law solution to them	b

3,000 copies published, the number required by the law relating to these bulletins. Price, 10 cents.

BULLETIN 35.

Cover title: Department of the interior | Bulletin | of the | United States | geological survey | no. 35 | Physical properties of the ironcarburets |

Washington | government printing office | 1886

General title: Department of the interior | Bulletin | of the | United States | geological survey | no. 35 | [Seal of the department of the interior] |

Washington | government printing office | 1886

Special title: United States geological survey | J. W. Powell, director | Physical properties | of | the iron-carburets | third paper | (preceding papers on the iron-carburets in bulletins 14 and 27) | by | Carl Barus and Vincent Strouhal | [Survey design] |

Washington | government printing office | 1886

Paper cover bearing title as above; advertisement of the publications of the survey, 2 unpaged leaves, verso of last one blank; general title as above, verso blank; special title as above, verso blank; contents, p. 5, verso blank; illustrations, p. 7, verso blank; letter of transmittal, p. 9, verso blank; text, pp. 11-60 (453-502 of the volume); index, pp. 61-62; notice as to numbering and binding, verso of back cover. 8°. Figures 1-10.

160

CONTENTS OF BULLETIN 35. 4

•	Page.
Letter of transmittal	
The internal structure of tempered steel	11
Introduction	
Apparatus	12
Experimental results	
Discussion	
Conclusion	50
The color effect produced by slow exidation of iron-carburets	
Data for high temperature	
Data for low temperature	
Index	61
3 000 copies published, the number required by the law relating t	o these bulletins.

3,000 copies published, the number required by the law relating to these bulletins. Price, 10 cents.

BULLETIN 36.

Cover title: Department of the interior | Bulletin | of the | United States | geological survey | no. 36 | Subsidence of fine solid particles in liquids |

Washington | government printing office | 1886

General title: Department of the interior | Bulletin | of the | United States | geological survey | no. 36 | [Seal of the department of the interior] |

Washington | government printing office | 1886

Special title: United States geological survey | J. W. Powell, director | Subsidence | of | fine solid particles in liquids | by | Carl Barus | [Survey design] |

Washington | government printing office | 1886

Paper cover bearing title as above; advertisement of the publications of the survey, 2 unpaged leaves, verso of last one blank; general title as above, verso blank; special title as above, verso blank; contents, p. 5, verso blank; illustrations, p. 7, verso blank; letter of transmittal, p. 9, verso blank; text, pp. 11-51 (515-555 of the volume), verso blank; index, pp. 53-54; title for vol. v, verso blank; contents for vol. v, p. iii, verso blank; illustrations for vol. v, p. verso blank; notice as to numbering and binding, outside of back cover. 8³. Figures 1-4. See bulletin 60.

CONTENTS OF BULLETIN 36.

	T age.
neral relations of the phenomenon of subsidence	
Introductory	11
General inferences	13
Analogics	13
The physical variables	14
Stratification	
Analogies	
Descriptive equation	
Effect of density of mixture	
Sharp demarkation	
Temperature	
Chemical effect	
Physical effect	
Precipitants	
Chemical effect	24
Physical effect	
Experimental results	26
Discussion	33
	40

Page.

General relations of the phenomenen of subsidence-continued.	Page
Mechanical relations	3
Electrical relations	3
Particles of larger dimensions	
Subsidence and viscosity	3
Conclusion	3
The dependence of rate of subsidence on order of surface, concentration, and-turbidity	
Experimental results	4
Introductory	4
Data	4
Deductions	
Surfaces of different orders	4
Concentration	
Turbidity	5
Sedimentation battery	5

Price, 10 cents.

Bulletins 31-36 form vol. v, as follows:

Department of the interior | Bulletins | of the | United States | geological survey | Vol. v | [Seal of the department of the interior] |

Washington | government printing office | 1887

Title as above, verso blank; contents, p. iii, verso blank; illustrations, p. v, verso blank; the six bulletius, pp. 1-558. 80. 5 plates and 14 figures.

Documentary edition of vol. v as follows:

49th congress, | 2d session. | House of representatives. | Mis. doc. | no. 164. | Department of the interior | Bulletins | of the | United States

| geological survey | Vol. v | [Seal of the department of the interior] | Washington | government printing office | 1887

Title as above, verso blank; contents, illustrations, etc., as in the other edition.

1,734 copies published, the "usual number," about 600 of which were delivered unbound; the remainder were printed later and bound in sheep as a portion of vol. 8 of the "Miscellaneous documents of the House of representatives for the second session of the forty-ninth Congress."

BULLETIN 37.

Cover title: Department of the interior | Bulletin | of the | United States | geological survey | no. 37 | Types of the Laramie flora |

Washington | government printing office | 1887

General title: Department of the interior | Bulletin | of the | United States | geological survey | no. 37 | Seal of the department of the interior ||

Washington | government printing office | 1887

Special title: United States geological survey | J. W. Powell, director | Types | of the | Laramie flora | by | Lester F. Ward | |Survey design] |

Washington | government printing office | 1887

Paper cover bearing title as above; advertisement of the publications of the survey, 2 unpaged leaves, verso of last one blank; general title as above, verso blank; special title as above, verso blank; contents, pp. 5-6; illustrations, pp. 7-8; text, pp. 9-115, verso blank; half-title, "Plates," p. 117, verso blank; (plates I-LVII, all folded;) index, pp. 347-354; notice as to numbering and binding, outside of back cover. 8°. Plates I-LVII. The hiatus of 228 pages in the pagination (from 119 to

۰.

162 PUBLICATIONS OF THE U. S. GEOLOGICAL SURVEY. [BULL 100.

346 inclusive) was evidently an allowance by the printer for 57 leaves of plates and 57 accompanying leaves of plate explanations, but the plates were not provided with explanations on separate leaves.

CONTENTS OF BULLETIN 37.

	CONTINUES OF DUMBERIN ST.	Page.
Expl	lanatory remarks.	. 9
Desc	ription of the species	. 13
	CRYPTOGAMS.	
Alga	8	. 13
Ĵ	Fuens	. 13
8	Spiraxis	. 14
	PHANEROGANS.	
Gym	nosperms	. 14
Ē.	Coniferæ	. 14
	Ginkgo	
	Sequoia	
	iosperms	
]	Monocotyledons	
	Gramineæ	
	Phragmites	
	Lemnaceæ	
1	Lemna	
	Typhacea	
	Sparganium	
1	Dicotyledons	
	Apetalæ	
	Salicineæ	
	Populus	
	Cupuliferse	
	Quercus	
	Dryophyllum	
	Corylus	
	Alnus	
	Betula	
	Myricacea	
	Myrica.	. 32

Juglandaree.....

Platanaceæ

Urticacere

Laurineæ

Juglans.....

Carya.....

Platanus

Ficus

Ulmus

Laurus

Litera.....

Cinnamomum.....

Daphnogene

Monimiopsis.....

N vesa

Cornus.....

Nedera

Тгара.....

Hamamelideze

Monimiaces

Согдасею.....

Araliacem

Polypetalæ

33

33

34

34

34

37

37

44

4G

46

48

49

51

51

51

52

52

52

54

56

56 50

68

63

64

Angiosperms—continued.	Page.
Hamamelites	64
Leguminosæ	65
Leguminosites	65
Sapindaceæ	65
Acer	. 65
Sapindus	66
Ampelide#	69
Vitie	69
Bhamnes.	72
Berchemia	. 72
Zizyphus	73
Paliurus	75
Celastrineæ	77
Celastrus	77
Euonymus	82
Elæodendron	83
Tiliacen	85
Grewia	. 85
Grewlopsis	88
Sterenliace	93
Pterospermites	93
Credneriacem	. 96
Credueria	96
Monispermace20	100
Cocculus	100
Magnoliace#	. 102
Liriodendron	102
- Magnolia	103
Gamopetala	104
_ Ebenacom	104
Diospyros	. 104
Caprifoliace#	106
Viburnum	106
Index	847

3,000 copies published, the number required by the law relating to these bulletins. Price, 25 cents.

BULLETIN 38.

Cover title: Department of the interior | Bulletin | of the | United States | geological survey | no. 38 | Peridotite of Elliott county, Kentucky |

Washington | government printing office | 1887

General title: Department of the interior | Bulletin | of the | United States | geological survey | no. 38 | [Seal of the department of the interior] | .

Washington | government printing office | 1887

Special title: United States geological survey | J. W. Powell, director | Peridotite | of | Elliott county, Kentucky | by | J. S. Diller | [Survey design] |

Washington | government printing office | 1887

Paper cover bearing title as above; advertisement of the publications of the survey, 2 unpaged leaves, verso of last one blank; general title as above, verso blank; special title as above, verso blank; contents, p. 5, verso blank; illustrations, p. 7, verso blank; text, pp. 9-29 (363-383 of the volume), verso blank; index, p. 31, verso blank; notice as to numbering and binding, verso of back cover. 8°. Plate I; figs. 1-8.

164 PUBLICATIONS OF THE U. S. GEOLOGICAL SURVEY.

[BULL 100.

CONTENTS OF BULLETIN 38.

	l'age.
Introduction	9
Distribution and mode of occurrence	9
Mineralogical composition and structure	10
Relations and origin of the peridotite	20
Chemical composition	24
Loose fragments of feldspathic rocks found with the peridotite	25
Age of the peridotite	28
Summary	29
Index	31
· · · · · · · · · · · · · · · · · · ·	

3,000 copies published, the number required by the law relating to these bulletins. Price, 5 cents.

BULLETIN 39.

Cover title: Department of the interior | Bulletin | of the | United States | geological survey | no. 39 | The upper beaches and deltas of the | glacial lake Agassiz |

Washington | government printing office | 1887

General title: Department of the interior | Bulletin | of the | United States | geological survey | no. 39 | [Seal of the department of the interior] |

Washington | government printing office | 1887

Special title: United States geological survey | J. W. Powell, director | The | upper beaches and deltas | of the | glacial lake Agassiz | by | Warren Upham | [Survey design] |

Washington | government printing office | 1887

Paper cover bearing title as above; advertisement of the publications of the survey, 2 unpaged leaves, verso of last one blank; general title as above, verso blank; special title as above, verso blank; contents and illustrations, p. 5, verso blank; letter of transmittal to the director by T. C. Chamberlin, geologist in charge of glacial division, p. 7, verso blank; text, pp. 9-79 (395-465 of the volume), verso blank; index, pp. 81-84; notice as to numbering and binding, ontside of back cover. 8°. Plate 1; figs. 1 and 2.

CONTENTS OF BULLETIN 39.

Introduction:	Page.
The upper or Herman beach	. 10
The Norcross beach	. 13
The Campbell beach	. 12
The McCauleyville beach	12
The Red river valley	. 12
The outlet of lake Agassiz	
The northern barrier	15
Area and depth of lake Agassiz	. 19
Elevations of the crests of the beaches of lake Agassiz	20
The upper or Herman beach in Minnesota:	
From lake Traverse east to Herman	21
From Herman north to the Red river	
From the Red river north to Muskoda	
Delta of the Buffalo river	
From Muskoda north to the Wild rice river	. 30
From the Wild rice river north to Maple lake	34
The upper or Herman boach in Dakota:	
From lake Traverse northwest to Milnor	38
From Milnor north to Sheldon	42
From Sheldon north to the northern Pacific railroad	45
· · · · · · · · · · · · · · · · · · ·	• •7

The upper or Herman beach in Dakota—continued.	Page.
From the northern Pacific railroad north to (ialesburg	. 48
From Galesburg north to Larimore	. 51
Shore west of the Blk and Golden valleys	. 57
Beaches and islands east of the Elk and Golden valleys	. 64
From Garder north to the Tongue river	
Delta of the Pembina river	
3 000 conjes published the number required by the law relating to these l	مالس

3,000 copies published, the number required by the law relating to these bulletins. Price, 10 cents.

BULLETIN 40.

Cover title: Department of the interior | Bulletin | of the | United States | geological survey | no. 40 | Changes in river courses in Washington territory | due to glaciation |

Washington | government printing office | 1887

General title: Department of the interior | Bulletin | of the | United States | geological survey | no. 40 | [Seal of the department of the interior | |

Washington | government printing office | 1887

Special title: United States geological survey | J. W. Powell, director | Changes in river courses | in | Washington territory | due to glaciation | by | Bailey Willis | [Survey design] |

Washington | government printing office | 1887

Paper cover bearing title as above; advertisement of the publications of the survey, 2 unpaged leaves; general title as above, verso blank; special title as above, verso blank; illustrations, p. 5, verso blank; text, pp. 7-10 (477-480 of the volume); notice as to numbering and binding, outside of back cover. 8°. Plates I-IV.

3,000 copies published, the number required by the law relating to these bulletins. Price, 5 cents.

BULLETIN 41.

Cover title: Department of the interior | Bulletin | of the | United States | geological survey | no. 41 | On the fossil faunas of the upper Devonian—the | Genesce section, New York. |

Washington | government printing office | 1887

General title: Department of the interior | Bulletin | of the | United States | geological survey | no. 41 | [Seal of the department of the interior] |

Washington | government printing office | 1887

Special title: United States geological survey | J. W. Powell, director | On | the fossil faunas | of the | upper Devonian | the Genescee section, New York | by | Henry S. Williams | [Survey design] | Weakington | gevernment printing office | 1887

Washington | government printing office | 1887

Paper cover bearing title as above; advertisement of the publications of the survey, 2 unpaged leaves; general title as above, verso blank; special title as above, verso blank; contents, p. [5], verso blank; illustrations, p. 7, verso blank; letter of transmittal, pp. 9-10; introduction, pp. 11-13, verso blank; text, pp. 15-104 (495-584 of the volume); half-title "Plates," p. 105, verso blank; plates I and II, pp.

1

BULL. 100.

[107-110]; explanation of plate IM, p. 112, recto blank; plate III, pp. [113-114]; explanation of plate IV, p. 116, recto blank; plate IV, pp. [117-118]; index, pp. 119-123, verso blank; title for vol. VI, verso blank; contents for vol. VI, p.-iii, verso blank; illustrations for vol. VI, pp. V-VII, verso blank; notice as to numbering and binding, outside of back cover. 8°. Plates I-IV.

CONTENTS OF BULLETIN 41.

Page. Introduction..... 11 Review of opinions; the bearings of these investigations upon the classification of the upper Devonian rocks and faunas..... 15 Prof. James Hall's views 16 Prof. A. Winchell's views..... 17 Views on the relation of the Waverly to the New York scries..... 17 Views of the Pennsylvania geologists..... 19 The Allegany county section 20 Order of deposits in Ohio..... 20 Geographical and chronological relations of the faunas 21 List of the fannas 22 Relation of the faunas to the character of the deposits...... 23 Relation of the black shales to the upper faunas 24 Place of the Venaugo oil group..... 25 Strata following the Chemung faunas 25 The interpretation of the facts 27 Faunas of the Genesce shale and the Portage groups..... 31 Description of two new lamellibranchs..... 35 Description of Lunulicardium levis 39 Description of two new Lucinas..... 44 Description of worm tracks..... 46 The Portage sandstones and the faunas of the Chemung group..... 51 Description of fish remains 62 The upper Chemung—the sands and the conglomerates..... 83 Description of Rhynchonella Allegania..... 87 Conclusions..... -----103

3,000 copies published, the number required by the law relating to these bulletins. Price, 15 cents.

Bulletins 37-41 form vol. vI, as follows:

Department of the interior | Bulletins | of the | United States | geological survey | Vol. VI | [Seal of the department of the interior] | Washington | government printing office | 1887

Title as above, verso blank; contents, p. iii, verso blank; illustrations, pp. v-vii, verso blank; the five bulletins, pp. 1-603. 8°. 67 plates and 10 figures.

Documentary edition of vol. VI as follows:

50th congress, | 1st session. | House of representatives. | Mis. doc. | no. 375. | Department of the interior | Bulletins | of the | United States | geological survey | Vol. VI | [Seal of the department of the interior | |

Washington | government printing office | 1887

Title as above on white paper, verso blank; contents, illustrations, and remainder of volume as in the other edition.

1,734 copies, the "usual number" edition, a portion of which (about 600 copies) were delivered unbound, as described above; the remainder were printed later and bound in sheep as a part of vol. 2 of the "Miscellaneous documents of the house of representatives for the first session of the fiftieth congress."

BULLETIN 42.

Cover title: Department of the interior | Bulletin | of the | United States | geological survey | no. 42 | Report of work done in the division of chemistry | and physics mainly during the fiscal year 1885–286 |

Washington | government printing office | 1887

General title: Department of the interior | Bulletin | of the | United States | geological survey | no. 42 | [Seal of the department of the interior] |

Washington | government printing office | 1887

Special title: United States geological survey | J. W. Powell, director | Report of work done | in the | division of chemistry and physics | mainly during the | fiscal year 1885–'86 | F. W. Clarke, chief chemist | [Survey design] |

Washington | government printing office | 1887

Paper cover bearing title as above; advertisement of the publications of the survey, 2 unpaged leaves; general title as above, verso blank; special title as above, verso blank; contents, pp. 5-6; illustrations, p. 7, verso blank; preface, p. 9, verso blank; text, pp. 11-149, verso blank; index, pp. 151-152; notice as to numbering and binding, outside of back cover. 8°. Plate I; figs. 1-10.

CONTENTS OF BULLETIN 42.

SCIENTIFIC PAPERS.

•	ago.
Researches on the lithia micas. By F. W. Clarke	11
I. The lepidolites of Maine	11
II. The iron lithia micas of cape Anu	21
The minerals of Litchfield, Maine. By F. W. Clarke	28
Elæolite	28
Cancrinite	29
Sodalite	30
Hydronephelite	81
Albite and leuidomelane	34
Discussion of formula	35
Turquoise from New Mexico. By F. W. Clarke and J. S. Diller	39
The gneiss dunyte contacts of Corundum hill, North Carolina, in relation to the origin of corun-	
dum. By Thomas M. Chatard	45
The localities	46
Description of the sections	48
Analytical results	49
Conclusion	61
A method for the separation and estimation of boric acid, with an account of a convenient form	
of apparatus for quantitative distillations. By F. A. Gooch	64
A method for the separation of sodium and potassium from lithium by the action of anyl alcohol	
on the chlorides, with some reference to a similar separation of the same from magnesium	
and calcium. By F. A. Gouch	73
The indirect estimation of chlorine, bromine, and iodine by the electrolysis of their silver salts,	
with experiments on the convertibility of the silver salts by the action of alkaline haloids.	
By J. Edward Whitfield	89
On two new meteoric irons and an iron of doubtful nature. By R. B. Riggs	94
The Grand rapids meteorite	94
The A bert iron	95
An iron of doubtful nature	96
The effect of sudden cooling exhibited by glass and by steel. Dry C. Barus and V. Strouhal	98
	98
§ I. The sthain imparted by sudden cooling, and its relations to temperature	
§II. The strain imparted by sudden cooling, and its structural relations	112
§III. The hydro-electric effect of temper	121
Retrospective remarks	129
The specific gravity of lampblack. By William Hallock	131

D...

MISCELLANEOUS ANALYSES.

	Page.
The peridotite of Elliott County, Kentucky	136
Trenton limestone from Lexington, Virginia	
Residual deposit from the subaërial decay of chloritic schist from eight miles west of Cary,	
North Carolina	
Decomposed trap from North Carolina	138
Altered feldspar from Laurel creek, Georgia	138
Ferruginous rock from Penokee iron range, Wisconsin	138
Two rocks from Kakabikka falls, Kaministiquia river, Ontario	139
Mica andesite from a cañon on the cast side of San Mateo mountain, New Mexico	
Hypersthene andesite from San Francisco mountains, Arizona	139
Basalt from six miles northeast of Grant, New Mexico	140
Fulgnrite from Whiteside county, Illinois	140
Blue and buff limestones from Bedford, Indiana	140
Yellow sandstone from Armejo quarry. Colorado	141
Eight samples of volcanic dust	
Loess and clays	142
Iron ores from Louisiana	
"Natural coke" from Midlothian, Virginia	146
Coal from Jefferson county, West Virginia	
Three coals from Gulf, North Carolina	
Coal from Walnut cove. North Carolina	
"Natural coke" from Purgatory cañon, New Mexico	
Two springs.one mile from Farmwell station, Londoun county, Virginia	
Two artesian wells, Story city, Iowa	
Beck's hot springs, near Salt lake city, Utah	
Water of Mono lake. California	

3,000 copies published, the number required by the law relating to these bulletins. Price, 15 cents.

BULLETIN 43.

Cover title: Department of the interior | Bulletin | of the | United States | geological survey | no. 43 | On the Tertiary and Cretaceous strata of the Tuscaloosa, Tombigbee, and Alabama rivers |

Washington | government printing office | 1887

General title: Department of the interior | Bulletin | of the | United States | geological survey | no. 43 | [Seal of the department of the interior] |

Washington | government printing office | 1887

Special title: United States geological survey | J. W. Powell, director | Tertiary and Cretaceous strata | of the | Tuscaloosa, Tombigbee, and Alabama rivers | by | Eugene A. Smith | and | Lawrence C. Johnson | [Survey design] |

Washington | government printing office | 1887

Paper cover bearing title as above; advertisement of the publications of the survey, 2 unpaged leaves; general title as above, verso blank; special title as above, verso blank; contents, pp. 5-8; illustrations, p. 9, verso blank; letter of transmittal, by Eugene A. Smith, state geologist of Alabama, p. 11, verso blank; preface, signed Eugene A. Smith, pp. 13-14; text, pp. 15-138 (167-290 of the volume); half-title "Plates XII-XXI, with explanations," p. 139, verso blank; plates XII-XXI, with explanations on separate leaves, pp. 141-184; index, pp. 185-189, verso blank; notice as to numbering and binding, outside of back cover. 8°. Plates I-XXI; fig. 1.

BULLETINS 43, 44, AND 45.

CONTENTS OF BULLETIN 43.

	Page.
Preface	13
Introduction	15
Tertiary strata:	
The white limestone	19
The Claiborne	25
The buhrstone	34
The lignific	38
Summary of the leading features of the Tertiary strata of Alabama	68
Cretaceous strata :	
The Ripley formation	71
The rotten limestone	83
The Rutaw formation	86
Other Mesozoic strate, probably Cretaceous:	
The Tascaloosa formation	95
Summary of the leading features of the Crotaceous strata of Alabama:	
Cretaceons strata	116
Strata of undetermined age, probably Cretaceous	
Undulations and faults in the Tertiary and Cretaceous strata of Alabama:	
Tertiary strata	117
Cretaceous strata	131
Résumé :	
The formations	133
The genesis of the formations	136

3,000 copies published, the number required by the law relating to these bulletins. Price, 15 cents.

BULLETIN 44. *

Cover title: Department of the interior | Bulletin | of the | United States | geological survey | no. 44 | Bibliography of North American geology for 1886 |

Washington | government printing office | 1887

General title: Department of the interior | Bulletin | of the | United States | geological survey | no. 44 | [Seal of the department of the interior] |

Washington | government printing office | 1887

Special title: United States geological survey | J. W. Powell, director | Bibliography | of | North American geology for 1886 | by | Nelson H. Darton | [Survey design] |

Washington | government printing office | 1887

Paper cover bearing title as above; advertisement of the publications of the survey, 2 unpaged leaves; general title as above, verso blank; special title as above, verso blank; introduction, pp. 5-6; text, pp. 7-35 (349-377 of volume), verso blank;
notice as to numbering and binding, outside of back cover. 8^c.

3,000 copies published, the number required by the law relating to these bulletins. Price, 5 cents.

BULLETIN 45.

Cover title: Department of the interior | Bulletin | of the | United States | geological survey | no. 45 | Present condition of knowledge of the | geology of Texas |

Washington | government printing office | 1887

170 PUBLICATIONS OF THE U. S. GEOLOGICAL SURVEY. [BULL 100.

General title: Department of the interior | Bulletin | of the | United States | geological survey | no. 45 | [Seal of the department of the interior] |

Washington | government printing office | 1887

Special title: United States geological survey | J. W. Powell, director | The | present condition of knowledge | of the | geology of . Texas | by | Robert T. Hill | [Survey design] |

Washington | government printing office | 1887

Paper cover bearing title as above; advertisement of the publications of the survey; 2 unpaged leaves; general title as above, verso blank; special title as above, verso blank; contents, pp. 5-6; prefatory note, p. 7, verso blank; text, pp. 9-89 (387-467 of the volume), verso blank; index, pp. 91-95, verso blank; notice as to numbering and binding, outside of back cover. 8° .

CONTENTS OF BULLETIN 45.

Page.

I. HISTORIC STATEMENT OF GEOLOGIC INVESTIGATIONS.

Prefatory note.....

Anglo American adventurers and colonists	
Philip Nolan	
American colonization period	
European investigators	
William Kennedy	
G. A. Scherpf	
Prince Carl Solms Braunfels	
Victor Bracht	
Ferdinand Roemer	
United States military reconusissances and explorations	
Reconnaissances	
Explorations	
Exploration of the Red river of Louisiana	
United States and Mexican boundary survey	
Pacific railroad survey	
Thirty fifth parallel survey	
Thirty-second parallel survey	
Artesian well experiment	
Jeologic surveys conducted by the state	
The Texas land office	
First geological survey (Shumard)	
Organization and equipment	
Field labors	
Methods of survey	
Маря	
Operations of 1860	
Official results	
Indirect results	
Expense	
Second geological survey (Glenn Buckley)	
Operations of 1874	
Operations of 1875	
Recent miscellaneous investigations	
Individual contributors	
Work of the United States geological survey	
Succession of scientific explorations	

II. SUMMARY OF RESULTS.

Topography	49
Classification of topography of Texas	8.9
Chart illustrating progressive classification of topographic features	53

.

.

-

II. SUMMARY OF RESULTS-continued.

Table of geologic formations of Texas, with authorities 54 So-called Archean and earlier Paleozoic 55 Carboniferous system 57 Central Carboniferous area 58 Trans-Pecos Carboniferous area 59 General conclusions respecting the Texas Carboniferous 62 So-called Permian or Permo-Carboniferous 62 Trans-Pecos region of Shunard 63 Permian of Cope and his assistants 65 Jura-Trias or gypeum strata 66 So-called Jurassic 70 Cretaceous 71 So-called Laramie 64 Tertiary 84 Quaternary and other post-Tertiary strata 66 Geological deductions 87	Pa	g0.
So-called Archean and earlier Paleozoic 55 Carboniferous system 57 Central Carboniferous area 58 Trans-Pecos Carboniferous area 59 General conclusions respecting the Texas Carboniferous 62 So-called Permian or Permo Carboniferous 62 Trans-Pecos region of Shunard 63 Permian of Cope and his assistants 65 Jura-Trias or gypsum strata 66 So-called Jurassic 70 Cretaceous 71 So-called Laramie 84 Tertiary 84 Quaternary and other post-Tertiary strata 86	Historic geology and stratigraphy	53
Carboniforous system. 57 Central Carboniforous area. 58 Trans-Pecos Carboniferous area. 59 General conclusions respecting the Texas Carboniferous. 62 So-called Permian or Permo-Carboniferous. 62 Trans-Pecos region of Shumard. 63 Permian of Cope and his assistants. 65 Jura-Trias or gypsum strata. 69 So-called Jurassic 70 Cretaceous 71 So-called Laramie 84 Tertiary. 84 Quaternary and other post-Tertiary strata. 66 Geological deductions. 87	Table of geologic formations of Texas, with authorities	54
Cantral Carboniferous area 58 Central Carboniferous area 59 General conclusions respecting the Texas Carboniferous 62 So-called Permian or Permo Carboniferous 62 Trans-Pecos region of Shumard 63 Permian of Cope and his assistants 65 Jura-Trias or gypsum strata 66 So-called Jurassic 70 Cretaceous 71 So-called Laramie 84 Tertiary 84 Quaternary and other post-Tertiary strata 66	So-called Archean and earlier Paleozoic	55
Central Carboniferous area. 58 Trans-Pecos Carboniferous area. 50 General conclusions respecting the Texas Carboniferous. 62 So-called Permian or Permo Carboniferous. 62 Trans-Pecos region of Shumard. 63 Permian of Cope and his assistants 65 Jura-Trias or gypsum strata. 69 So-called Jurassic 70 Cretaceous 71 So-called Laramie 84 Tertiary. 84 Quaternary and other post-Tertiary strata. 66 Geological deductions. 87	Carboniferous system	57
General conclusions respecting the Texas Carboniferous. 62 So-called Permian or Permo-Carboniferous. 62 Trans-Pecces region of Shumard. 63 Permian of Cope and his assistants 65 Jura-Trias or gypsum strata. 66 So-called Jurassic 70 Cretaceous 71 So-called Laramie 84 Tertiary 84 Quaternary and other post-Tertiary strata. 86 Geological deductions 87	Central Carboniferous area	58
So-called Permian or Permo Carboniferons 62 Trans-Pecos region of Shumard 63 Permian of Cope and his assistants 65 Jura-Trias or gypsum strata 66 So-called Jurassic 70 Cretaceous 71 So-called Laramie 84 Tertiary 84 Guaternary and other post-Tertiary strata 86 Geological deductions 87	Trans-Pecos Carboniferous area	59
So-called Permian or Permo Carboniferons 62 Trans-Pecos region of Shumard 63 Permian of Cope and his assistants 65 Jura-Trias or gypsum strata 66 So-called Jurassic 70 Cretaceous 71 So-called Laramie 84 Tertiary 84 Guaternary and other post-Tertiary strata 86 Geological deductions 87	General conclusions respecting the Texas Carboniferous	62
Permian of Cope and his assistants 65 Jura-Trias or gypsum strata 66 So-called Jurassic 70 Cretaceous 71 So-called Laramie 84 Tertiary 84 Quaternary and other post-Tertiary strata 86 Geological deductions 87	So-called Permian or Permo Carboniferons	62
Jura-Trias or gypsum strata	Trans-Pecos region of Shumard	63
So-called Jurassic 70 Crotaceous 71 So-called Laramie 84 Tortiary 84 Quaternary and other post-Tertiary strata 86 Geological deductions 87	Permian of Cope and his assistants	65
So-called Jurassic 70 Crotaceous 71 So-called Laramie 84 Tortiary 84 Quaternary and other post-Tertiary strata 86 Geological deductions 87	Jura-Trias or gypsum strata	69
So-called Laramie		70
Tertiary	Cretaceous	71
Quaternary and other post-Tertiary strata	So-called Laramie	84
Geological deductions	Tertiary	84
	Quaternary and other post Tertiary strata	86
	Geological deductions	87
		88

3,000 copies published, the number required by the law relating to these bulletins. Price, 10 cents.

BULLETIN 46.

Cover title: Department of the interior | Bulletin | of the | United States | geological survey | no. 46 | The nature and origin of deposits of | phosphate of lime |

Washington | government printing office | 1888

General title: Department of the interior | Bulletin | of the | United States | geological survey | no. 46 | [seal of the department of the interior] |

Washington | government printing office | 1888.

Special title: United States geological survey | J. W. Powell, director | Nature and origin | of | deposits of phosphate of lime | by | R. A. F. Penrose, jr. | with an | introduction by N. S. Shaler | [Survey design] |

Washington | government printing office | 1888

Paper cover bearing title as above; advertisement of the publications of the survey, 2 unpaged leaves; general title as above, verso blank; special title as above, verso blank; contents, p. 5, verso blank; illustrations, pp. 7-8; introduction, by N. S. Shaler, pp. 9-20; text, pp. 21-127, (495-601 of the volume), verso blank; bibliography, pp. 129-140; index, pp. 141-143, verso blank; title for volume VII, verso blank; contents for vol., VII, p. iii, verso blank; illustrations for vol. VII. pp. v-vii, verso blank; notice as to numbering and binding, outside of back cover. 8°. Plates 1-111; figs. 1-36.

CONTENTS OF BULLETIN 46.

Page. Introduction by N. S. Shaler a Importance of phosphate of lime in nature..... 21 Classification of deposits of phosphate of lime 21 Mineral phosphates..... 22 Apatites..... 22 Apatites of Canada 23 Apatites of Norway 42 Apatites of Spain 45

172 PUBLICATIONS OF THE U. S. GEOLOGICAL SURVEY. (BULL 100.

Mineral phosphates—continued.	Page.
Phosphorites	46
Phosphorites of Nassau	46
Phosphorites of southwestern France	48
Phosphorites of Spain	53
Rock phosphates	59
Amorphous nodular phosphates	GO
Amorphons nodular phosphates of South Carolina	60
Amorphous nodular phosphates of North Carolina	
Amorphous nodular phosphates of Alabama	
Amorphous nodular phosphates of Martha's vineyard	
Amorphous nodular phosphates of Florida	
Amorphous nodular phosphate deposits of north Wales	
Amorphous nodular phosphate deposits of England	
Phosphate beds of Cretaceous upper greensand	
Phosphato beds of Cretaceous lower greensand	
Tertiary phosphato beds	
History of the rock phosphates of England	
Phosphates of Belgium	102
Phosphates of northern France	107
Phosphates of central France	111
Phosphates of Russia	112
Phosphatic limestone beds	
Phosphatic limestones of Kentucky	116
Guanos	117
Soluble guanos	117
Leached guanes	122
Bone beds	
Cave deposits	
Lacustrine deposits	127
Bibliography	129

3,000 copies published, the number required by the law relating to these bulletins. Price, 15 cents.

Bulletins 42-46 form vol. VII, as follows:

Department of the interior | Bulletins | of the | United States | geological survey | Vol. VII | [Seal of the department of the interior] |

Washington | government printing office | 1888

Title as above, verse blank; contents, p. iii, verse blank; illustrations, pp. v-vii, verse blank; the five bulletins, pp. 1-617. 8°. 25 plates and 47 figures.

Documentary edition of vol. VII as follows:

50th Congress, | 2d session. | House of representatives. | Mis. doc. | no. 137. | Department of the interior | Bulletins | of the | United States | geological survey | Vol. VII | [Seal of the department of the interior] |

Washington | government printing office | 1888

Title as above on white paper, verso blank; contents, illustrations, and remainder of volume as in the other edition.

1,734 copies, the "usual number" edition, about 600 copies of which were, as is customary, delivered unbound, as described above; the remainder were printed later and bound as a part of vol. 11 of the "Miscellaneous documents of the house of representatives for the second session of the fiftieth congress."

BULLETIN 47.

Cover title: Department of the interior | Bulletin | of the | United States | geological survey | no. 47 | Analyses of waters of the Yellow-

12 1

stone national | park, with an account of the methods | of analysis. employed |

Washington | government printing office | 1888

General title: Department of the interior | Bulletin | of the | United States | geological survey | no. 47 | [Seal of the department of the interior] |

Washington | government printing office | 1888

Special title: United States geological survey | J. W. Powell, director | Analyses of waters | of the | Yellowstone national park | with an account of the methods of analysis employed | by | Frank Austin -Gooch | and | James Edward Whitfield | [Survey design] |

Washington | government printing office | 1888

Paper cover bearing title as above; advertisement of the publications of the survey, 2 unpaged leaves; general title as above, verso blank; special title as above, verso blank; contents and illustrations, pp. 5-6; letter of transmittal, by F. W. Clarke, chief chemist, p. 7, verso blank; text, pp. 9-81, verso blank; folded table containing a "Summary of analyses;" index, pp. 83-84; notice as to numbering and binding, outside of back cover. 8^c. Figures 1 and 2.

CONTENTS OF BULLETIN 47.

Letter of transmittal	rag
Letter of transmitial	
Operations in the field	
Operations in the laboratory	
Creatment of natural waters	
Specific gravity	
Hydrogen sulphide and free sulphur	
Sulphurous acid	
Sulphuric acid	
Nitric and nitrous acids	
Carbonic acid	
Arsenious acid and boric acid	
Chlorine (with bromine and iodine)	
Silica, iron and aluminum, calcium, and magnesium	
Sodium, potassium, and lithium	
Ammonia and albuminoid ammonia	
- matment of concentrated waters	
Strength of the concentrated waters	
Treatment of the residue	
Finoripo	
Barium and strontium	
Phosphoric acid	
Manganese	
Iren	
Titanic acid	
Teatment of the squeous solution	
Indine and bromine.	
Lithium	
Casium, rubidium, and thallium	
Arsenic, antimony, tin, copper, and lead	
Boric acid	
Statement of the results of analysis.	
Analyses	
Cleopatra spring	
Orange spring	
Hot river	
Gardiner river	
Gardiner river	
Water supply at Manmoth hot springs	
Soda spring	

174 PUBLICATIONS OF THE U.S. GEOLOGICAL SURVEY. [BUIL 100.

Analyses—continued.	Page.
Fearless geyser	. 44
Pearl geyser	. 46
Constant geyser	48
Coral spring	
Coral spring	50
Echinus spring.,	- 51
Schlammkessel	52
Fountain geyser	53
Great fountain geyser	. 54
Hygeia spring	55
Madison spring	56
Firehole river	57
Excelsior geyser	58
Old faithful geyser	60
Splendid geyser	62
Splendid geyser	64
Giantess geyser	65
Brehive geyser	66
Brehivo geyser	67
Turban and Grand geysers	
Artemisia geyser	. 69
Taurus geyser	. 70
Asta spring	
Bench spring	. 72
Firehole river	. 73
Yellowstone lake	. 74
Alum creek	. 75
Chrome spring	. 76
Mush pot spring	. 78
Devil's ink pot	. 80
Soda butte spring	
Summary of analyses	. 82
Index	. 83

3,000 copies published, the number required by the law relating to these bulletins. Price, 10 cents.

BULLETIN 48.

Cover title: Department of the interior | Bulletin | of the | United States | geological survey | no. 48 | On the form and position of the sea level |

Washington | government printing office | 1888

General title: Department of the interior | Bulletin | of the | United States | geological survey | no. 48 | [Seal of the department of the interior | |

Washington | government printing office | 1888

Special title: United States geological survey | J. W. Powell, director | On the form and position | of | the sea level | with special reference to its dependence on superficial | masses symmetrically disposed about a normal | to the earth's surface | by | Robert Simpson Woodward | [Survey design] |

Washington | government printing office | 1888

Paper cover bearing title as above; advertisements of the publications of the survey, 2 unpaged leaves; general title as above, verso blank; special title as above, verso blank; contents, pp. 5-7, verso blank; key to mathematical symbols, pp. 9-11, verso blank; letter of transmittal, p. 13, verso blank; text pp. 15-86 (99-170 of the volume); index, pp. 87-88; notice as to numbering and binding, outside of back cover. 8° .

· •

	A uges
Key to mathematical symbols	9
Letter of transmittal	13
I.—Introduction	15
 Form and dimensions of sea level surface of earth. Close approximation of oblate spheroid. Relation of actual sea surface or geoid to spheroidal surface. A knowl- edge required of form of geoid by geodesy, of variations in form and position by 	
geology. Difficulties in way of improved theory	15
2. Class of problems discussed in this paper	16
3. Résumé of results attained	17

A. THEORY.

IIMathematical statement of problem	18
4. Fundamental principle and equation	18
- 5. Dimensions of earth's ellipsoid and sphere of equal volume	19
6. Derivation of equation of disturbed surface	19
III. – Evaluation of potential of disturbing mass of uniform thickness	21
7. Determination of potential in terms of rectangular and polar coordinates	21
8. Transformation and reduction to single integration of elliptic forms	22
9. Discussion and further transformation	24
10. Special values of the integrals and corresponding values of the potential	25
- (a) For a point of the disturbed surface at the center of the disturbing mass	25
(b) For a point of the disturbed surface at the border of the disturbing mass	25
(c) For a point of the disturbed surface 180° from the center of the disturbing mass.	26
(d) Potential of a spherical shell	26 -
IV.—Degree of approximation of the expressions for the potential of the disturbing mass	26
11. Exact expression for potential of complete spherical shell	26
12. Degree of approximation of expression for potential at center of disturbing mass	27
13. Degree of approximation of expression for potential at border of disturbing mass	28
14. Legree of approximation of expression for potential at point 180° from center of dis-	
turbing mass	30
V.—Development of potential of disturbing mass in series of spherical harmonics	30
15. Remarks on expressions for potential previously derived and on those to be consid-	
ered	30
16. Expansion of potential function in series and integration of separate terms	31
17. Discussion and derivation of approximate forms. Harmonic development of elliptic	
integrals I and I.	34
VI.—Effect of rearranged free water	35
18. Remark on difficulty of obtaining exact expression for effect of rearranged free	
water. Derivation of expression for an effect which will exceed probable actual	
effect	35
VII. —Evaluation of constants V_0 and U_0 in equation to disturbed surface	37
19. Statement of principle involved in determination of constants V_0 and U_0 and their	•••
evaluation	37
(a) Values of V_0 and U_0 found by means of property of spherical harmonics	38
(b) Value of V _a found by direct integration	38
VIIIEquations of disturbed surface	40
20. Equations of disturbed surface when effect of rearranged water is neglected and	40
when that effect is considered	40
21. Discussion of equations	41
22. Special values of the elevation of the disturbed surface at the center, at the border,	
and 180° from the center of the disturbing mass	41
23. Angular radial extent of masses of uniform thickness requisite to produce maxi-	41
mum elevation of disturbed surface	42
24. Effect of rearranged free water	42
IX.—Evaluation of the definite integrals I, and I,	
	43
 25. Expansion of I₁ in series 26. Expansion of I₂ in series 	43 45
20. Expansion of I ₂ in series	40
	40
mass	46
X.—Slope of disturbed surface	47
28. Derivation of expressions for slope of disturbed surface	47 47
29. Failure of these expressions in special case of slope at border of disturbing mass	41
20. Derivation of expression for slope at border of disturbing mass	-
/	

Page.

.

176 PUBLICATIONS OF THE U. S. GEOLOGICAL SURVEY. [BULL 100.

.

A. THEORY-continued.

P	Page.
XI.—Disturbed center of gravity of earth	51
31. Centers of surfaces of reference appropriate for different purposes; derivation of	
modifications of preceding formulas when disturbed center of gravity is center of	
surface of reference	51
XIIEquations of disturbed surface when disturbing mass is of variable thickness	52
32. Desirability of extending the investigation to more complex disturbing masses	52
33. Derivation of expression for effect of any mass symmetrically disposed about a	
radial axis, and application to a class of mass-forms	53
34. Evaluation of a definite integral needed in applications of sequel	55
35. Elevation of disturbed surface at the center, at the border, and at the point 180 ⁵	
from the center of the disturbing mass in the case of the above class of mass-forms	56
36. Slope of disturbed surface	56
37. Effect of rearranged free water	56
38. Remark on a property of certain formulas of this article	- 58

B. APPLICATIONS.

•

۰

•

-

XIIIRelative positions of lovel or equipotential surfaces in a lake basin	58
39. Solution of problem stated in section 2 (a)	58
40. Illustrative numerical example	59
41. Inference from preceding solution	60
XIVVariations in sea level attributable to continental glaciers or ice caps	60
42. Statement of problem, and brief consideration of the first of two difficulties	60 🕳
43. Consideration of second difficulty	61
44. Data assumed for calculation	6
45. Definition of forms of assumed masses	6
46. Information as to actual forms of the ice caps, and reasons for considering assumed	-
forms adequate	
47. Computation of the volumes of the assumed masses and equivalent lowering of sea	
level	
Table of results	•
48. Remark on the magnitudes of the masses of the assumed ice caps in comparison with	
the earth's mass	
49. Computation of position and slope of disturbed surface	6
Table of results	0 (1
50. Estimate of the effect of the rearranged free water and discussion of results	67
51. Minimum thicknesses of ice masses of varying radial extent requisite to produce	
average slopes of 5 feet per mile within 1° of their borders	64
• Table of results	68
52. Variations in sea level due to alternation of glaciation at the poles	69
Table of results	70
Graphical representation	70
XV Historical note	71
53. Reference to discussions and investigations of previous writers on the effect of the	-
glacial accumulation in disturbing the sea level	71
54. Investigations of Archdeacon Pratt	71
55. Numerical calculations of Pratt	72
56. Test of the correctness of Pratt's formula	73
57. Investigations of Mr. D. D. Heath	74
58. Verification of a numerical example in Heath's work	75
59. Heath's criticism of Croll and Pratt	75
60. Contribution of Sir William Thomson; proofs of Thomson's formula	76
61. Verification of his numerical example	76
62. Remarks on the results obtained by different writers and tabular statement of the	
data employed by them	78
Table of da ta used	79
XVI.—Variations in sea level attributable to continental masses	79
63. Two hypotheses relative to the nature of the earth's crust	79
64. Assumptions adopted in accordance with first hypothesis	79
65. Data for and methods of computation	80
Table of results	81
66. Graphical representation of results	H2
67. Elevation of disturbed surface at the border of the continent	83

	Page.
XVI.—Variations in sea level attributable to continental masses—continued.	
69. Deflections of the plumb-line along the border of the continent	. 83
70. Consideration of the effect on the sea level of the continents under the conditions of	f
the second hypothesis	. 83
71. Deflection of the plumb-line	
XVII.—List of authors consulted	. 85
72. Authors, titles of their works, and dates of publication	. 85, 86

3,000 copies published, the number required by the law relating to these bulletins. Price, 10 cents.

BULLETIN 49.

Cover title: Department of the interior | Bulletin | of the | United States | geological survey | no. 49 | Latitudes and longitudes of certain points in Missouri, | Kansas, and New Mexico |

Washington | government printing office | 1889

General title: Department of the interior | Bulletin | of the | United States | geological survey | no. 49 | [Seal of the department of the interior] |

Washington | government printing office | 1889

Special title: #United States geological survey | J. W. Powell, director | Latitudes and longitudes | of | certain points in Missouri, Kansas, and New Mexico | by | Robert Simpson Woodward | [Survey design] |

Washington | government printing office | 1889

Paper cover bearing title as above; sample library catalogue slips, verso blank, 1 l.; advertisement of the publications of the survey, pp. i-iv; general title as above, verso blank; special title as above, verso blank; contents, p. [5], verso blank; letter of transmittal, p. [7], verso blank; text, pp. 9-133 (181-305 of the wolume); notice as to numbering and binding, outside of back cover. 8°.

CONTENTS OF BULLETIN 49.

Page.

Descriptions of stations	9
Oswego, Elk Falls, and Fort Scott, Kans.; Springfield and Bolivar, Mo.; Albuquerque, N.	
Mex	9
Enstruments and instrumental constants	11
Instruments used at Saint Louis and their constants	11
Instruments used at the field stations and their constants	11
Principal details of determination of constants of field instruments	12
	20
Methods of observation; selection of stars; table of results	20
Combination of results from different pairs of stars by weights; table of definitive results	32
-Ongitudes	39
Program for time determination	39
Method of reduction	39
Weights	41
Details of time work	42
Personal equation	43
Time-piece corrections and rates	112
Apparent differences of longitude	115
Relations of apparent and true differences of longitude and systematic errors	120
Derivation of longitude differences uncorrected for personal and instrumental equation	121
Corrections for personal equation	123
Transmission times; arrangement of circuits; instrumental equation	128
Adopted corrections for personal and instrumental equation	130
Adopted longitudes	130
Cable of geographical positions	132
Derivation of geographical positions	132

Bull. 100-12

178 PUBLICATIONS OF THE U. S. GEOLOGICAL SURVEY. (BULL. 100.

3,000 copies published, the number required by the law relating to these bulletins. Price, 15 cents.

BULLETIN 50.

Cover title: Department of the interior | Bulletin | of the | United States | geological survey | no. 50 | Formulas and tables to facilitate the construction | and use of maps. |

Washington | government printing office | 1889

General title: Department of the interior | Bulletin | of the | United States | geological survey | no. 50 | [Seal of the department of the interior] |

Washington | government printing office | 1889

Special title: United States geological survey | J. W. Powell, director | Formulas and tables | to | facilitate the construction and use of maps | by | Robert Simpson Woodward | [Survey design] |

Washington | government printing office | 1889

Paper cover bearing title as above; sample library catalogue slips, verso blank, 1 l.; advertisement of the publications of the survey, pp. i-iv; errata slip; general title as above, verso blank; special title as above, verso blank; contents, p. 5, verso blank; letter of transmittal, p. 7, verso blank; text, pp. 9-124 (315-430 of the volume); notice as to numbering and binding, outside of back cover. 8°.

CONTENTS OF BULLETIN 50.

Para

Theory of the tables	9 9
Principal radii of curvature	٩
	9
Lengths of arcs of meridian	11
Lengths of arcs of parallels	- 14
Coördinates for the polyconic projection of maps	15
Areas of zones and quadrilaterals of the earth's surface	18
Explanation of use of tables	20
Tables	25
Table 1, logarithms of radius of curvature of meridian	25
Table II, logarithms of radius of curvature of normal section	28
Table III, lengths of arcs of meridian	81
Table IV, lengths of arcs of parallels	32
Table V, co-ordinates for map projection on scale 1:250000	33
Table VI, co-ordinates for map projection on scale 1:126720	36
Table VII, co-ordinates for map projection on scale 1:125000	39
Table VIII, co-ordinates for map projection on scale 1:63360	43
Table 1X, co-ordinates for map projection on scale 1:62500	47
Table x, co-ordinates for map projection on scale 1:31680	53
Table XI, co-ordinates for map projection on scale 1:30000	78
Table XII, areas of quadrilaterals of the earth's surface of 1° extent in latitude and longi-	
tude	103
Table XIII, areas of quadrilaterals of the earth's surface of 30' extent in latitude and longi-	
	105
Table XIV, areas of quadrilaterals of the earth's surface of 15' extent in latitude and longi- tude	109
Table XV, areas of quadrilaterals of the earth's surface of 10' extent in latitude and longi-	
	117
Table XVI, actual intervals corresponding to 0.01 inch on maps of various scales	123 124

3,500 copies published—the 3,000 required by the law relating to these bulletins, and 500 extras ordered by the department. Price, 15 cents.

BULLETIN 51.

Cover title: Department of the interior | Bulletin | of the | United States | geological survey | no. 51 | On invertebrate fossils from the Pacific-coast |

Washington | government printing office | 1889

General title: Department of the interior | Bulletin | of the | United States | geological survey | no. 51 | [Seal of the department of the interior] |

Washington | government printing office | 1889

Special title: United States geological survey | J. W. Powell, director | On | invertebrate fossils | from | the Pacific coast | by | Charles A. White | [Survey design] |

Washington | government printing office | 1889

Paper cover bearing title as above; sample library catalogue slips, verso blank, 11.; advertisement of the publications of the survey, pp. i-iv; general title as above, verso blank; special title as above, verso blank; contents, pp. 5-6; illustrations, p. 7, verso blank; letter of transmittal, p. 9, verso blank; text pp. 11-70 (441-500 of the volume); half-title "Plates," p. 71, verso blank; half-titles of individual plates (on rectos) and explanations of the same (on versos), 14 leaves paged 73-100, each plate facing its explanation; index, pp. 101-102; notice as to numbering and binding, outside of back cover. 8°. Plates I-XIV.

CONTENTS OF BULLETIN 51.

	Page.
Letter of transmittal	
Part I. New fossil Mollusca from the Chico Téjon series of California	
General remarks	
Description of species	
Conchifera	
Ostreidæ	
Pholadidæ	
Gasteropoda	
Acteonide	
, Fiseurellidæ	
Stomatellidæ	17
Trochidæ	17
Naticidæ	. 19
A porrhaidæ	. 19
Turritellide	20
Melanopaidæ	. 20
Rissoids	. 21
Muricidæ	21
Buccinidæ	. 22
Faeciolariidæ	. 22
Volntidæ	. 23
Cancellariidæ	. 25
Pleurotomidæ	25
Cephalopoda	. 26
Ammonitide	27
Part n. Equivalents of the Chico-Téjon series in Oregon and Washington	
General remarks.	
Localities in southern, central, and eastern Oregon	
Locality near Dwamish river, in Washington.	
Locality near Astoria. Oregon	
Part III. Creteceous fossils from Vancouver island region	
General remarks.	

180 PUBLICATIONS OF THE U. S. GEOLOGICAL SURVEY. [BUIL 1]

.

•

.

	•••••
Brachiopoda	•••••
Rhynchonellida	
Conchifera	
Ostreiday	
Anomiidæ	
Aviculidæ	
Mytilidæ	
Arcidæ	
Trigonidæ	
Crassatellidæ	
Lucinidæ	•••••
Veneriidæ	
Mactridæ	
Pholadomyidæ	
Anstinide	
Teredinidæ	•••••
Gasteropoda	
Dentaliidæ	
Ringiculidæ	••••
Trochida	
Scalariidæ	· · · <i>•</i> · · · · · · · · · · · · · · · ·
Naticidæ	
Neritopsidæ	
Fasciolariidæ	
Volutidæ	
Cephalopoda	
Baculitidæ.	
Ammonitidæ	
t IV. Molluscan fauna of the Puget group	
General remarks on the geology of the group	
Description of species	
Conchifera.	
Cardiidæ	
Cyrenidæ	
Tellinidæ	••••••
Teredinida	•••••
Gasteropoda	
- · · · · · · · · · · · · · · · · · · ·	
Neritidæ	••••••
Cerithiidæ	
Concluding remarks on the fauna	
t v. Mesozoic Mollusca from the southern coast of the Alaskan peninsula	
General remarks	
Description of species.	
Conchifers	
Arcidæ	
Saxicavida	
Cephalopoda	
Belemnitidæ	
Ammonitida	

3,000 copies published, the number required by the law relating to these bulletin Price, 15 cents.

BULLETIN 52.

Cover title: Department of the interior | Bulletin | of the | Unite States | geological survey | no. 52 | Subaërial decay of rocks and orig of the | red color of certain formations |

Washington | government printing office | 1889

•

General title: Department of the interior | Bulletin | of the | Unit States | geological survey | no. 52 | [Seal of the department of the i terior] |

Washington | government printing office | 1889

Special title: United States geological survey | J. W. Powell, director | Subaërial decay of rocks | and | origin of the red color of certain formations | by | Israel Cook Russell | [Survey design] |

Washington | government printing office | 1889

Paper cover bearing title as above; sample library catalogue slips, verso blank, 11.; advertisement of the publications of the survey, pp. i-iv; general title as above, verso blank; special title as above, verso blank; contents, p. 5, verso blank; illustrations, p. 7, verso blank; letter of transmittal, pp. 9-10; introduction, p. 11; text, pp. 12-56 (544-588 of the volume); bibliography, pp. 57-61, verso blank; index, pp. 63-65; notice as to numbering and binding, outside of back cover. 8°. Plates I-V.

CONTENTS OF BULLETIN 52.

	Page.
Introduction	- 11
Subserial decay of rocks	12
Decay of the crystalline rocks of the Piedmont region	12
Decay of the rocks of the Newark system	15
Decay of the rocks of the southern Appalachians	18
Decay of the rocks of the great Appalachian valley	20
Absence of decayed rocks in the arid region of the far West	26
Subaërial decay in other countries	28
Conditions favoring the decay of rocks	30
Effects of geologically recent orographic movement on the distribution of residual deposits	
in the Appalachian region	34
The soluble portions of rocks	37
Characteristics of residual clays	39
Reconomic products of residual clays	
The set of the red color of certain formations	
A hypothesis proposed	44
Previous hypotheses	47
Exceptions	55
• • • • • • • • • • • • • • • • • • •	
bljography	57

3,000 copies published, the number required by the law relating to these bulletins.

BULLETIN 53.

Cover title: Department of the interior | Bulletin | of the | United tates | geological survey | no. 53 | The geology of Nantucket |

Washington | government printing office | 1889

General title: Department of the interior | Bulletin | of the | United States | geological survey | no. 53 | [Seal of the department of the interior] |

Washington | government printing office | 1889

Special title: United States geological survey | J. W. Powell, director | The | geology of Nantucket | by | Nathaniel Southgate Shaler | [Survey design] |

Washington | government printing office | 1889

Paper cover bearing title as above; sample library catalogue slips, verso blank, 1 k; advertisement of the publications of the survey, pp. i-iv; general title as above, verso blank; special title as above, verso blank; contents, p. 5, verso blank; illustrations, p. 7, verso blank; letter of transmittal, p. 9, verso blank; text, pp. 11-54 (609-652 of the volume); index, p. 55; notice as to numbering and binding, ontside of back cover. 8°. Plates I-x; figs. 1-16.

CONTENTS OF BULLETIN 53.

	rage.
Prefatory note	. 11
General form of Nantucket	. 11
General geological structure	. 15
Origin of the detrital materials	. 26
Fossiliferons deposits	. 28
Fossiliferous deposits of Sankaty head	. 30
Succession of geological events	. 42
Post glacial changes of Nantucket	
Recent changes on the coast of Nantucket	
Vegetation of Nantucket	
3,000 copies published, the number required by the law relating to these bulk	
Price, 10 cents.	

BULLETIN 54.

Cover title: Department of the interior | Bulletin | of the | United States | geological survey | no. 54 | On the thermo-electric measurement of high | temperatures |

Washington | government printing office | 1889

General title: Department of the interior | Bulletin | of the | United States | geological survey | no. 54 | [Seal of the department of the interior] |

Washington | government printing office | 1889

Special title: United States geological survey | J. W. Powell, director | On the | thermo-electric measurement | of | high temperatures | by | Carl Barus | [Survey design] |

Washington | government printing office | 1889

Paper cover bearing title as above; sample library catalogue slips, verso blank, 1 1., advertisement of the publications of the survey, pp. i-iv; general title as above, verso blank; special title as above, verso blank; contents, pp. 5-8; illustrations, pp. 9-10; list of tables, pp. 11-13, verso blank; letter of transmittal, by F. W. Clarke, chief chemist, p. 15, verso blank; preface, pp. 17-22; introduction, pp. 23-55; text, pp. 56-306 (710-960 of the volume); index, pp. 307-313, verso blank; title for vol. VIII, verso blank; contents for vol. VIII, p. iii, verso blank; illustrations for vol. VIII, pp. v-vii; notice as to numbering and binding, outside of back cover. 8°. Figures 1-55, 10a, 11a, 14a, 35a, 36a, 47a, and a frontispiece unnumbered.

CONTENTS OF BULLETIN 54.

- · · · · · · · · · · · · · · · · · · ·	Pa.
Letter of transmittal	
Preface	
ntroduction	·····
General account of methods of pyrometry	
Earlier digests	
Character of the measurements	•••••••
Classification of pyrometers	
Dilatation of solids	
Dilatation of liquids	
Dilatation of gases (manometric methods)	
Dilatation of gases (displacement methods)	
Vapor tension	
Dissociation	
Fusion	
Specific heat	•• •••••
Ebullition	
Heat conduction	
Radiation	

Dama

Dem

.

. .

BULLETIN 54.

•

Introduction-continued.	
General account of methods of pyrometrycontinued.	Page.
Viscosity	
Acoustics	
Thermo-electrics	. 48
Electrical conductivity	. 50
Magnetism	
Interpolation methods	
Advantages of thermo-electric pyrometry	. 52
Chapter I The degree of constant high temperature attained in metallic vapor baths of larg	
dimensions; by C. Barus and W. Hallock	
Explanation	
Apparatus	
Remarks	
Low boiling points	
Boiling points between 100° and 303°	
Apparatus for mercury	
Boiling point of zinc	
Experimental results	
Methods of measurement	
List of thermo-couples	
Data for mercury vapor baths	
Data for sinc vapor baths	
Inferences relative to low percentage alloys	
Reduction of data	
· Series of alloys	
Chapter II.—The calibration of electrical pyrometers by the aid of fixed thermal data	
Explanation	
Apparatus for low boiling points (100° to 500°)	
Original forms of boiling tubes	
Perfected forms of boiling tubes	
Boiling point tubes for pressure work	
Dr. Gibbe's ring burner	
Apparatus for high boiling points	
Original forms of boiling-point crucible	
Perfected forms of boiling-point crucible	
Insulators	
Method of measurement	. 97
Thermo-element	. 97
Standards of electromotive force	. 99
Method of computation	
Experimental results	
Exploration for constancy of temperature; water, auiline	
Exploration for constancy of temperature, mercury	
Exploration for constancy of temperature, sulphur	
Exploration for constancy of temperature, zinc	
Practical calibration	
Investigation of data	
Discussion of data.	
Time-variation of thermo-electric data	
Duration of continued ebullition, constant high temperature	
Duration of continued ebullition, constant low temperature	
Available substances for boiling points	
Points of volatilization	121
Subsidiary data: antimony; bismuth: cadmium	122
Thermo-electric datum for the melting point of platinum	
Chapter III Certain pyro-electric properties of the alloys of platinum	
Explanation	
Fusion and mechanical treatment of the alloys	
Fusion and rolling.	
Preliminary data, density	
Preliminary data, electrical resistance of rods	
Experimental data	
Further mechanical treatment; resistance of wires	
Thermo-electrics of wires	
Temperature coefficient.	
•	

184 PUBLICATIONS OF THE U. S. GEOLOGICAL SURVEY. [BULL 100.

•

•

General digest. Discussion and inferences Earlier results. Resistance and density Resistance and temperature coefficient. Other relevant results. General resistance and temperature coefficient. Other relevant results. General remarks. der IV.—The calibration of electrical pyrometers by direct comparison with the air ther mometer. Displacement methods of thermometry. Donstant volume thermometers. Manometer . Metallic capillary tubes Porcelain air thermometer bulbs Machine for soldering porcelain Rewarks regarding apparatus and manipulation The general equation. The equation simplified Errors of the approximations. Compensator Errors of measurgment in general. Displacement in thermometry—apparatus. Displacement of thermometry—method of computation. The equation simplified Errors of measurgement in general. Constant volume air thermometry—apparatus. Constant pressure air thermometry—method of computation. The equation simplified Errors of the approximations. Compensator Errors of the approximations. Compensator Constant pressure air thermometry—apparatus. Constant pressure air thermometry—apparatus. Constant pressure air thermometry—apparatus. Compensator Compensator Compensator Compensator Compensator Compensator Compensator Compensator Compensator Constant pressure air thermometer—discussion The general equation. The general equation. Compensator Compensator Compensator Compensator Constant pressure air thermometer—discussion Errors of measurements made, group 1 Accuracy of the measurements made, group 1 Accurac
Earlier results
Resistance and density
Resistance and thermo-electrics. Electrical tests for purity Electrical resistance and temperature coefficient. Other relevant results. General remarks ter IV.—The calibration of electrical pyrometers by direct comparison with the air ther mometer. Displacement methods of thermometry. Osostant volume thermometers. Manometer Forcelain air thermometers bulbs Machine for soldering porcelain Remarks regarding apparatus and manipulation Sonstant volume air thermometer – method of computation The general equation. The general equation. The general equation. Errors of the approximations. Compensator Compensator Constant volume air thermometer — experimental results. Earlier results. Later results. Later results. Digression. Sonstant pressure air thermometry—method of computation. The general equation. The general equation. The general equation. Sonstant pressure air thermometry—apparatus. Sonstant pressure air thermometry—method of computation. The general equation. The general equation. Compensator Compensator is thermometer—experimental results. Manipulation. Experimental data. Graphic digests . Sonstant pressure air thermometer—discussion Experimental data
Electrical tests for purity
Electrical tests for purity
Electrical resistance and temperature coefficient. Other relevant results General remarks ter IV.—The calibration of electrical pyrometers by direct comparison with the air ther mometer bisplacement methods of thermometry. Constant volume thermometers. Manometer Metallic capillary tubes Porcelain air thermometer bulbs Machine for soldering porcelain Recolving muffle Remarks regarding apparatus and manipulation Constant volume air thermometer—method of computation The general equation. The equation simplified Errors of the approximations Constant volume air thermometer—experimental results. Earlier results Digression Constant pressure air thermometry—apparatus Constant pressure air thermometry—method of computation. The general equations Constant pressure air thermometry—apparatus Constant pressure air thermometry—method of computation. The general equation Constant pressure air thermometry—apparatus Constant pressure air thermometry—method of computation. The general equation Computers of the approximations Compensator Errors of the approximations Compensator Compensator in thermometry—apparatus Constant pressure air thermometry—method of computation. The general equation Errors of the approximations Compensator Constant pressure air thermometer—experimental results Manipulation Experimental data Graphic digests Constant pressure air thermometer—discussion Errors of the measurements made, group 1 Accuracy of the measurements made, group 1 Accuracy of the measurements made, group 1 Boiling point of zinc. Coefficient of heat expansion of porcelain Remarks Literature.
Other relevant results Genoral remarks iter IV.—The calibration of electrical pyrometers by direct comparison with the air thermometer. Jisplacement methods of thermometry. constant volume thermometers. Manometer Mathing to a point of thermometery. constant volume thermometers. Mathing to a soldering porcelain. Revolving muffle Remarks rogarding apparatus and manipulation constant volume air thermometer - method of computation The general equation. The general equation. The equation simplified Errors of the approximations. Compensator Constant volume air thermometry - experimental results. Barlier results. Digression. constant on simplified. The general equation. Compensator Constant volume air thermometry - apparatus. Constant pressure air thermometer - experimental results. Compensator Constant pressure air thermometer - experimental results. Marinuation.
General remarks. ter IV.—The calibration of electrical pyrometers by direct comparison with the air ther mometer. Displacement methods of thermometry. Sonstant volume thermometers. Manometer . Matallie capillary tubes Porcelain air thermometer bulbs Machine for soldering porcelain. Recolving muffle Remarks rogarding apparatus and manipulation Sonstant volume air thermometer—method of computation. The equation simplified Errors of the approximations. Compensator Compensator Sonstant pressure air thermometer—experimental results. Earlier results. Later results. Digression. Sonstant pressure air thermometer—method of computation. The general equation. The general equation. The general equation. Sonstant pressure air thermometer—experimental results. Earlier results. Later results. Digression. Sonstant pressure air thermometer—experimental results. Earlier computer of bulbs. Errors of the approximations Compensator. Sonstant pressure air thermometer—experimental results. Sonstant pressure air thermometer—discussion. Experimental data. Graphic digests. Sonstant pressure air thermometer—discussion. Errors of measurement, in general. Accuracy of the measurements made, group 1 Accuracy of the measurements made, group 1 Boiling point of zine. Cooficient of heat expansion of porcelain. Remarks. Literature.
tter IV.—The calibration of electrical pyrometers by direct comparison with the air ther mometer
mometer Displacement methods of thermometry Constant volume thermometers Manometer Metallic capillary tubes Porcelain air-thermometer bulbs Machine for soldering porcelain Revolving muffle Remarks regarding apparatus and manipulation Constant volume air thermometer — method of computation The general equation The equation simplified Errors of the approximations. Compensator Errors of measurgement in general Constant volume air thermometer — oxperimental results. Earlier results Digreesion Constant pressure air thermometer — oxperimental results. Later results Digreesion Constant pressure air thermometer — method of computation The general equation The general equation The general equation The general equation Somstant pressure air thermometer — method of computation The general equation The general equation The general equation Errors of the approximations Compensator Somstant pressure air thermometer — experimental results Manipulation Errors of the approximations Compensator Constant pressure air thermometer — experimental results Manipulation Experimental data Graphic digests Constant pressure air thermometer — discussion Errors of measurement, in general Accuracy of the measurements made, group 1 Accuracy of the measurements made, group 1 Boiling point of zine Coefficient of heat expansion of porcelain Remarks der V. — The pyrometric use of the principle of viscosity utroduction Remarks
Displacement methods of thermometry Jonstant volume thermometers Manometer Metallic capillary tubes Porcelain air-thermometer bulbs Machine for soldering porcelain Revolving muffle Remarks regariling apparatus and manipulation Constant volume air thermometer - method of computation The general equation. The equation simplified Errors of the approximations. Compensator Errors of measurgement in general. Constant volume air thermometer - experimental results. Earlier results. Later results. Later results. Digreesion Sonstant pressure air thermometryapparatus Constant pressure air thermometry-method of computation. The general equation. The general equation. Sonstant pressure air thermometerexperimental results. Earlier results. Digreesion Compensator Sonstant pressure air thermometerexperimental results. Errors of the approximations Compensator Sonstant pressure air thermometerexperimental results. Errors of the approximations Compensator Sonstant pressure air thermometerexperimental results Manipulation. Experimental data Graphic digests Sonstant pressure air thermometer-discussion Errors of measurement, in general. Accuracy of the measurements made, group 1 Accuracy of the measurements made, group 1 Accuracy of the measurements made, group 1 Boiling point of zinc. Coefficient of heat expansion of porcelain. Remarks ter V.—The pyrometric use of the principle of viscosity utroduction. Remarks . Literature.
Sonstant volume thermometers. Matallic capillary tubes Porcelain air-thermometer bulbs Machine for soldering porcelain Revolving muffle Remarks regarding apparatus and manipulation Constant volume air thermometer – method of computation The general equation. The general equation. The general equation. Compensator Errors of the approximations. Compensator Errors of measurgement in general. Constant volume air thermometer — oxperimental results. Earlier results. Later results. Digreesion. Constant pressure air thermometry—spparatus. Constant pressure air thermometry—method of computation. The general equation. The general equation. The general equation. Compensator Constant pressure air thermometer — experimental results. Manipulation. Errors of the approximations Compensator Constant pressure air thermometer — experimental results. Manipulation. Errors of measurements made, group 1 Accuracy of the measurements made, group 1
Manometer Metallic capillary tubes Porcelain air-thermometer bulbs Machine for soldering porcolain Revolving muffle Remarks regarding apparatus and manipulation Sonstant volume air thermometer – method of computation The general equation The general equation The equation simplified Errors of the approximations Compensator Errors of measurgement in general Constant volume air thermometer — orperimental results Barlier results Later results Digression Constant pressure air thermometry—apparatus Constant pressure air thermometry—mothod of computation The equation simplified Volumetry of bulbs Errors of the approximations Compensator Constant pressure air thermometer — experimental results Manipulation Experimental data Graphic digests Constant pressure air thermometer—discussion Errors of measurement, in general Accuracy of the measurements made, group 1 Accuracy of the measurements made, group 11 Accuracy of the measurements made, group 11
Metallic capillary tubes Porcelain air-thermometer bulbs Machine for soldering porcelain Revolving muffle Remarks regarding apparatus and manipulation Sonstant volume air thermometer - method of computation The general equation. The general equation. The equation simplified Errors of the approximations. Compensator Frors of measurgement in general Sonstant volume air thermometer - orperimental results. Earlier results. Digression. Sonstant pressure air thermometry—apparatus Sonstant pressure air thermometry—method of computation. The general equation. The general equation. The general equation. The general equation. Compensator Sonstant pressure air thermometer - experimental results. Earrors of the approximations Compensator Sonstant pressure air thermometer - experimental results. Manipulation. Experimental data Graphic digests Sonstant pressure air thermometerdiscussion Errors of measurement, in general. Accuracy of the measurements made, group 1 Accuracy of the measurements made, group 1 Accuracy of the measurements made, group 1 Boiling point of zinc. Coefficient of heat expansion of porcelain. Remarks. der V.—The pyrometric use of the principle of viscosity unreduction. Remarks. Literature.
Porcelain air-thermometer bulbs Machine for soldering porcelain Revolving muffle Remarks segariling apparatus and manipulation Constant volume air thermometer - method of computation The equation simplified Errors of the approximations. Compensator Froros of meanagement in general Constant volume air thermometer - oxperimental results. Earlier results Digression Constant pressure air thermometry—apparatus Constant pressure air thermometry—method of computation. The equation simplified Volumetry of bulbs Errors of the approximations Compensator Compensator Compensator Sonstant pressure air thermometry—method of computation. The general equation The equation simplified Volumetry of bulbs Errors of the approximations Compensator Compensator Compensator Constant pressure air thermometer—experimental results Manipulation. Experimental data Graphic digests Constant pressure air thermometer—discussion Errors of measurement, in general. Coefficient of hemeasurements made, group 1 Accuracy of the measurements made, group 1 Boiling point of zine Coefficient of heat expansion of porcelain Remarks Literature
Machine for soldering porcelain Revolving mufile Remarks regarding apparatus and manipulation Sonatant volume air thermometer - method of computation The equation simplified Errors of the approximations Compensator Errors of measurgement in general Sonstant volume air thermometer - oxporimental results. Earlier results Digression Sonstant pressure air thermometry-apparatus Sonstant pressure air thermometry-method of computation. The equation simplified Volumetry of bulbs Errors of the approximations Compensator Sonstant pressure air thermometer - experimental results Digression Sonstant pressure air thermometer - experimental results Sonstant pressure air thermometer - experimental results Manipulation. Experimental data Graphic digests Sonstant pressure air thermometer - experimental results Manipulation. Experimental data Graphic digests Sonstant pressure air thermometer - discussion Errors of measurement, in general Accuracy of the measurements made, group 1 Accuracy of the measurements made, group 1 Boiling point of zinc Coefficient of heat expansion of porcelain Remarks Literature.
Revolving mufile
Remarks regarding apparatus and manipulation Sonstant volume air thermometer - method of computation The general equation The equation simplified Errors of the approximations Compensator Errors of measugement in general Sonstant volume air thermometer - experimental results Later results Later results Digression Sonstant pressure air thermometry—apparatus Sonstant pressure air thermometry—mothod of computation. The equation simplified Volumetry of bulbs Errors of the approximations Compensator Constant pressure air thermometer - experimental results Errors of the approximations Compensator Sonstant pressure air thermometer - experimental results Manipulation Errors of measurement, in general. Áccuracy of the measurements made, group 1 Accuracy of the measurements made, group 1 Menjang point of zinc. Coefficient of heat expansion of porcelain Remarks. Literature.
Sonstant volume air thermometer - method of computation The general equation The equation simplified Errors of the approximations Compensator Errors of measurement in general Sonstant volume air thermometer - experimental results Earlier results Later results Digression Sonstant pressure air thermometry—apparatus Sonstant pressure air thermometry—method of computation The general equation Compensator Constant pressure air thermometer experimental results Manipulation Experimental data Graphic digests Constant pressure air thermometerdiscussion Errors of measurements made, group 1 Accuracy of the measurements
The general equation. The equation simplified Errors of the approximations Compensator Errors of measugement in general. Constant volume air thermometer—experimental results. Earlier results. Later results. Digression. Constant pressure air thermometry—apparatus. Constant pressure air thermometry—mothod of computation. The general equation. The equation simplified. Volumetry of bulbs. Errors of the approximations Compensator Constant pressure air thermometer—experimental results. Manipulation. Experimental data. Graphic digests . Constant pressure air thermometer—discussion. Errors of measurement, in general. Accuracy of the measurements made, group 1 Accuracy of the measurements made. group 1 Manipulation. Errors of heat expansion of porcelain. Remarks . Literature.
The equation simplified Errors of the approximations. Compensator Errors of measngement in general. Constant volume air thermometer—experimental results. Earlier results. Later results Digression Constant pressure air thermometry—apparatus Constant pressure air thermometry—method of computation. The general equation. The equation simplified. Volumetry of bulbs Errors of the approximations Compensator Constant pressure air thermometer—experimental results. Manipulation Errors of measurements made. group 1 Accuracy of the measurements made. group 1 Boiling point of zinc. Coefficient of heat expansion of porcelain Remarks Literature.
Errors of the approximations. Compensator Errors of measurement in general. Sonstant volume air thermometer—oxperimental results. Earlier results. Later results. Digression. Sonstant pressure air thermometry—apparatus. Sonstant pressure air thermometry—mothod of computation. The general equation. The equation simplified. Volumetry of bulbs Errors of the approximations Compensator Constant pressure air thermometer—experimental results. Manipulation. Experimental data Graphic digests Sonstant pressure air thermometer—discussion. Errors of measurement, in general. Accuracy of the measurements made, group 1 Accuracy of the measurements made, group 1 Manipulation Errors of measurement of porcelain Remarks. Literature.
Compensator Errors of measugement in general constant volume air thermometer — experimental results. Earlier results Digression constant pressure air thermometry—apparatus constant pressure air thermometry—mothod of computation. The general equation. The equation simplified. Volumetry of bulbs Errors of the approximations Compensator Compensator Compensator Constant pressure air thermometer—experimental results Manipulation. Experimental data Graphic digests Constant pressure air thermometer—discussion Errors of measurement, in general. Àccuracy of the measurements made, group 1 Accuracy of the measurements made, group 1 Accuracy of the measurements made, group 1 Boiling point of zinc. Coefficient of heat expansion of porcelain Remarks Literature.
Errors of measurement in general Constant volumes air thermometer—experimental results Earlier results Later results Digression Constant pressure air thermometry—apparatus Constant pressure air thermometry—method of computation The general equation The general equation The organized simplified Volumetry of bulbs Errors of the approximations Compensator Compensator Compensator Constant pressure air thermometer—experimental results Manipulation Experimental data Graphic digests Constant pressure air thermometer—discussion Errors of measurement, in general Accuracy of the measurements made, group 1 Accuracy of the measurements made, group 1 Accuracy of the approximation of porcelain Remarks Coefficient of heat expansion of porcelain Remarks Literature
Constant volume air thermometer—experimental results
Earlier results Later results Digression Constant pressure air thermometry—apparatus Constant pressure air thermometry—method of computation The general equation The equation simplified Volumetry of bulbs Errors of the approximations Compensator Constant pressure air thermometer - experimental results Manipulation Errors of measurement - discussion Errors of measurement, in general. Áccuracy of the measurements made, group 1 Accuracy of the measurements made, group 1 Manipulation Errors of measurements made, group 1 Accuracy of the measurements made, group 1 Accuracy of the measurements made, group 1 Manipulation Remarks Literature.
Later results Digression Constant pressure air thermometry—apparatus Sonstant pressure air thermometry—method of computation. The general equation. The equation simplified. Volumetry of bulbs Errors of the approximations Compensator Constant pressure air thermometer—experimental results Manipulation Experimental data Graphic digests Sonstant pressure air thermometer—discussion Errors of measurement, in general. Áccuracy of the measurements made, group 1 Accuracy of the measurements made, group 1 Accuracy of the measurements made, group 1 Boiling point of zinc. Coefficient of heat expansion of porcelain Remarks Literature.
Digression Constant pressure air thermometry—apparatus Constant pressure air thermometry—method of computation. The general equation. The opnation simplified. Volumetry of bulbs. Errors of the approximations Compensator Compensator Compensator Compensator Constant pressure air thermometer—experimental results Manipulation. Experimental data Graphic digests Constant pressure air thermometer—discussion Errors of measurement, in general Àccuracy of the measurements made, group 1 Accuracy of the measurements made, group 1 Remarks ther V.—The pyrometric use of the principle of viscosity Remarks Literature.
Sonstant pressure air thermometry—method of computation. The general equation. The opnation simplified. Volumetry of bulbs. Errors of the approximations Compensator Sonstant pressure air thermometerexperimental results. Manipulation Experimental data Graphic digests Sonstant pressure air thermometer—discussion Errors of measurement, in general Accuracy of the measurements made, group 1 Accuracy of the measurements made, group 1 Boiling point of zinc. Coefficient of heat expansion of porcelain Remarks Literature.
Constant pressure air thermometry—method of computation
The general equation. The equation simplified. Volumetry of bulbs Errors of the approximations Compensator Constant pressure air thermometer—experimental results Manipulation Experimental data Graphic digests . Constant pressure air thermometer—discussion Errors of measurement, in general. Áccuracy of the measurements made, group 1 Accuracy of the measurements made, group 1 Boiling point of zinc. Coefficient of heat expansion of porcelain Remarks Neter V.—The pyrometric use of the principle of viscosity . ntroduction Remarks Literature
The equation simplified. Volumetry of bulbs Errors of the approximations Compensator Constant pressure air thermometer—experimental results Manipulation Experimental data Graphic digests Sonstant pressure air thermometer—discussion Errors of measurement, in general. Àccuracy of the measurements made, group 1 Accuracy of the measurements made, group 1 Accuracy of the measurements made, group 1 Coefficient of heat expansion of porcelain Remarks ter V.—The pyrometric use of the principle of viscosity . mtroduction Remarks Literature
Volumetry of bulbs Errors of the approximations Compensator Sonstant pressure air thermometer—experimental results Manipulation Experimental data Graphic digests Sonstant pressure air thermometer—discussion Errors of measurement, in general Àccuracy of the measurments made, group 1 Accuracy of the measurements made, group 1 Boiling point of zinc. Coefficient of heat expansion of porcelain Remarks Literature.
Errors of the approximations Compensator Sonstaut pressure air thermometer—experimental results Manipulation Experimental data Graphic digests Sonstant pressure air thermometer—discussion Errors of measurement, in general Àccuracy of the measurements made, group 1 Accuracy of the measurements made, group 1 Accuracy of the measurements made, group 1 Coefficient of heat expansion of porcelain Reynarks ter V.—The pyrometric use of the principle of viscosity ntroduction. Remarks Literature.
Compensator Constant pressure air thermometer experimental results
Sonstant pressure air thermometer experimental results Manipulation Experimental data Graphic digests Sonstant pressure air thermometer—discussion Errors of measurement, in general. Áccuracy of the measurements made, group 1 Accuracy of the measurements made, group 1 Boiling point of zinc. Coefficient of heat expansion of porcelain Remarks Method the principle of viscosity Accuracy Literature
Manipulation Experimental data Graphic digests Sonstant pressure air thermometer—discussion Errors of measurement, in general. Accuracy of the measurements made, group 1 Accuracy of the measurements made, group 1 Boiling point of zinc. Coefficient of heat expansion of porcelain Remarks ter V.—The pyrometric use of the principle of viscosity
Experimental data Graphic digests .
Graphic digests . Sonstant pressure air thermometer—discussion . Errors of measurement, in general . Àccuracy of the measurements made, group 1 . Accuracy of the measurements made, group 1 . Boiling point of zinc. Coefficient of heat expansion of porcelain . Remarks . ther V.—The pyrometric use of the principle of viscosity . ntroduction . Remarks . Literature.
Constant pressure air thermometer—discussion Errors of measurement, in general Àccuracy of the measurements made, group 1 Accuracy of the measurements made, group 11 Boiling point of zinc Coefficient of heat expansion of porcelain Remarks ter V.—The pyrometric use of the principle of viscosity ntroduction Remarks Literature
Errors of measurement, in general. Àccuracy of the measurements made, group 1 Accuracy of the measurements made, group 1 Boiling point of zinc. Coefficient of heat expansion of porcelain. Remarks ter V.—The pyrometric use of the principle of viscosity
Accuracy of the measurements made, group 1 Accuracy of the measurements made, group 1 Boiling point of zinc. Coefficient of heat expansion of porcelain. Remarks ter V.—The pyrometric use of the principle of viscosity
Accuracy of the measurements made, group 1 Accuracy of the measurements made, group 1 Boiling point of zinc. Coefficient of heat expansion of porcelain. Remarks ter V.—The pyrometric use of the principle of viscosity
Accuracy of the measurements made, group II Boiling point of zinc Coefficient of heat expansion of porcelain. Remarks ter V.—The pyrometric use of the principle of viscosity itroduction. Remarks Literature.
Boiling point of zinc. Coefficient of heat expansion of porcelain. Remarks ter V.—The pyrometric use of the principle of viscosity
Coefficient of heat expansion of porcelain. Remarks .
Remarks
ter V.—The pyrometric use of the principle of viscosity ntroduction Remarks Literature
ntroduction Remarks Literature
Remarks
Literature
ranspiration subject to the Poiseuille-Meyer law
Apparatus.
General disposition of parts
Apparatus for constant pressure
The capillary apparatus.
Differential apparatus.
Method of heating
fethods of computation
The general equation
Case of two cold ends, absolute apparatus
Case of two cold ends, differential apparatas

Experimental results—continued.	Pa
Nomenclature	
Data	
Discussion	
Viscosity at zero	
Viscosity at high temperatures, kinetic inferences	
Sources of error	
Diffusion	
Sliding coefficient	
Advantages of an exponential law	
Effect of imperfect gaseity	
The new method of pyrometry	
Methods of computation	
Results	••••••
Franspiration not subject to the Poisenille-Meyer law	
Objects of the investigation	
Hoffman's researches	
Experimental results	
Transpiration under variable pressure	
Transpiration under constant pressure	
Transpirations compared differentially	· · · · · · · · · · · · · · · · · · ·
Discussion	
Apparent viscosity and pressure	
Apparent viscosity and temperature	
Obliquity of the linear loci	
Supplementary results	
General remarks	
The new method of pyrometry	
Practical remarks	
Appur:enances	

3. ,000 copies published, the number required by the law relating to these bulletins. 🐂 🖬 ce, 25 cents.

Bulletins 47-54 form vol. VIII, as follows:

Department of the interior | Bulletins | of the | United States | geo-* Sical survey | Vol. VIII | [Seal of the department of the interior] | Washington | government printing office | 1889

The as above, verso blank; contents of the volume, p. iii, verso blank; list of E astrations in the volume, pp. v-vii, verso blank; the eight bulletins, pp. 1-960 * = <1 961-967, being the index to bulletin 54). 8°. 29 plates and 80 figures. Cocumentary edition of vol. VIII as follows:

Soth congress, | 2d session. | House of representatives. | Mis. doc. | •-138. | Department of the interior | Bulletins | of the | United tes | geological survey | Vol. VIII | |Seal of the department of the terior]|

Washington | government printing office | 1889

>aper cover bearing title as above; inner title same, verso blank; then follow tents, list of illustrations, and the eight bulletins, as in the other edition.

, 734 copies, the "usual number" edition, about 600 of which were issued in paper 'ors, as just described; the remainder were printed later and bound in sheep as a t of vol. 11 of the "Miscellaneous documents of the house of representatives for

Second session of the fiftieth congress."

BULLETIN 55.

Cover title: Department of the interior | Bulletin | of the | United States | geological survey | no.55 | Report of work done in the division of chemistry and | physics, mainly during the fiscal year 1886–987 |

Washington | government printing office | 1889

General title: Department of the interior | Bulletin | of the | United States | geological survey | no. 55 | [Seal of the department of the interior] |

Washington | government printing office | 1889

Special itle: United States geological survey | J. W. Powell, director | Report of work done | in the | division of chemistry and physics | mainly during the | fiscal year 1886-'87 | Frank Wigglesworth Clarke, chief chemist | [Survey design] |

Washington | government printing office | 1889

Paper cover bearing title as above; sample library catalogue slips, verso blank, 1 l.; advertisement of the publications of the survey, pp. i-iv; general title as above, verso blank; special title as above, verso blank; contents, p. 5, verso blank; illustrations, p. 7, verso blank; letter of transmittal, p. 9, verso blank; half-title "Scientific papers," p. 11, verso blank; text, pp. 13-75, verso blank; half-title "Miscellaneous analyses," p. 77, verso blank; the analyses, pp. 79-93, verso blank; index, pp. 95-96. 8°. Plate I; figs. 1-16.

This bulletin and subsequent ones have no volume pagination, the combining of them into volumes having been discontinued.

CONTENTS OF BULLETIN 65.

SCIENTIFIC PAPERS.

Page. Studies in the mica groups. F. W. Clarke. (See bulletin 64) 12 The analysis and composition of tourmaline. By R. B. Riggs 10 Notes on certain rare copper minerals from Utah. By W. F. Hillebrand and H. S. Washington. 38 48 56 On the Johnson county, Ark., and Allen county, Ky., meteorites. By J. Edward Whitfield.... 63 Scorodite from the Yellowstone park. By J. Edward Whitfield 65 Flow of solids, or behavior of solids under high pressure. By William Hallock 67

MISCELLANEOUS ANALYSES.

Feldspar from the Hoosac tunnel	79
Two feldspars from Greylock mountain, Massachusetts	79
Three feldspars from Delaware	79
Triassic sandstone from Maryland	80
Limestone from the Auglaize river, Ohio	80
Twelve rocks from the Menomonee river	81
Rocks from Pigeon point, Minnesota	81
Two rocks from Montana	83
Fifteen rocks from California	84
Ores of iron and manganese	85
Coals	87
Iron and steel	87
Nitre from Utah	88
Salt from Warsaw, N. Y	89
Two clays from Owen's lake, California	89
Clay, sand, etc., from Martha's vineyard	89
	91
Waters from Savannah, Ga	91
	91

-	
Water from Arkansas	92
Water from a spring near fort Wingate, N. Mex	92
Water from Owen's lake, California	93
3 000 conies published, the number required by the law relating to these bullet	line

s,000 copies published, the number required by the law relating to these building. Price, 10 conts.

BULLETIN 56.

Cover title: Department of the interior | Bulletin | of the | United States | geological survey | no. 56 | Fossil wood and lignite of the Potomac | formation |

Washington | government printing office | 1889 .

General title: Department of the interior | Bulletin | of the | United States | geological survey | no. 56 | [Seal of the department of the interior] |

Washington | government printing office | 1889

Special title: United States geological survey | J. W. Powell, director | Fossil wood and lignite | of the | Potomac formation | by | Frank Hall Knowlton | [Survey design] |

Washington | government printing office | 1889

Paper cover bearing title as above; sample library catalogue slips, verso blank, 11.; advertisement of the publications of the survey, pp. i-iv; general title as above, verso blank; special title as above, verso blank; contents, p. 5, verso blank; illustrations, p. 7, verso blank; letter of transmittal, by Lester F. Ward, geologist in charge, p. 9, verso blank; text, pp. 11-52; half-title "Plates," p. 53, verso blank; half-titles of individual plates (on rectos) and explanations of the same (on versos), seven leaves paged 55-68, each plate facing its explanation; index, pp. 69-72. 8°. Plates I-VII.

CONTENTS OF BULLETIN 56.

•	T BEG.
Introduction	11
Value of the study of internal structure, with brief review of its progress	11
Geologic and geographic distribution of the Potomac formation	38
The organic remains and their mode of occurrence	39
Systematic description of lignite	41
Systematic description of silicified species	
Cupressinoxylou Göppert	43
Cupressinoxylon pulchellum, n. sp	45
Cupressinoxylon McGeei, n. sp	46
Cupressinoxylon Wardi, n. sp.	48
Cupressinoxylon Columbianum, n. sp	
Araucarioxylon Kraus	50
Araucarioxylon Virginianum, n. sp	50
3,000 copies published, the number required by the law relating to these bu	lletins.

3,000 copies published, the number required by the law relating to these bulletins **Price**, 10 cents.

BULLETIN 57.

Cover title: Department of the interior | Bulletin | of the | United States | geological survey | no. 57 | A geological reconnaissance in Southwestern | Kansas |

Washington | government printing office | 1890

General title: Department of the interior | Bulletin | of the | United States | geological survey | no. 57 | [Seal of the department of the Interior] |

Washington | government printing office | 1890

Page

188 PUBLICATIONS OF THE U. S. GEOLOGICAL SURVEY. [BUIL 100.

Special title: United States geological survey | J. W. Powell, director | A geological reconnaissance | in | southwestern Kansas | by | Robert Hay | [Survey design] |

Washington | government printing office | 1890

Paper cover bearing title as above; sample library catalogue slips, verso blank, 1 l.; advertisement of the publications of the survey, pp. i-iv; general title as above, verso blank; special title as above, verso blank; contents, p. 5, verso blank; illustrations, p. 7, verso blank; letter of trausmittal, p. 9, verso blank; introduction, by W J McGee, pp. 11-14; text, pp. 15-48; index, p. 49. 8^o. Plates 1 and 11; figs. 1-21.

CONTENTS OF BULLETIN 57.

	Page.	
Introduction by W J McGee		
General statement	. 15	
The geologic formations	. 18	
Carboniferous	. 19	
Jura Trias	. 20	
Cretaceous	. 27	
The Dakota	. 27	
The fort Benton	. 27	-
The Niobrara	. 30	
The post-Cretaceous erosion	. 31	
Tertiary	. 31	1
The Tertiary grit	. 32	\leq
The Tertiary marl		7
The Tertiary erosion		æ
Quaternary		E
The gumbo		
The earlier gravel		1
The locas		1
The later gravel		
The alluvium		4
Conclusion		
The general results		
The source of the Tertiary conglomerates		
The question of Tertiary shores		
The tripartite erosion		
Economic geology	. 48	

3,000 copies published, the number required by the law relating to these bulletins. Price, 5 cents.

BULLETIN 58.

Cover title: Department of the interior | Bulletin | of the | United States | geological survey | no. 58 | The glacial boundary in western Pennsylvania, | Ohio, Kentucky, Indiana, and Illinois |

Washington | government printing office | 1890

General title: Department of the interior | Bulletin | of the | United States | geological survey | no. 58 | [Seal of the department of the interior] |

Washington | government printing office | 1890

Special title: United States geological survey | J. W. Powell, director | The | glacial boundary | in | western Pennsylvania, Ohio, Kentucky, | Indiana, and Ilhnois | by | George Frederick Wright | with an introduction by Thomas Chrowder Chamberlin | [Survey design] |

Washington | government printing office | 1890

Paper cover bearing title as above; sample library catalogue slips, verso blank, 11.; advertisement of the publications of the survey, pp. i-v; general title as above, verso blank; special title as above, verso blank; contents, [pp. 5-7, verso blank; illustrations, p. 9, verso blank; letter of transmittal by T. C. Chamberlin, geologist in charge, p. 11, verso blank; introduction by T. C. Chamberlin, pp. 13-38; text, pp. 39-110; index, pp. 111-112. 8^o. Plates I-VIII; figs. 1-10.

CONTENTS OF BULLETIN 58.

Page. INTRODUCTION BY T. C. CHANDERLIN 13 Terraces of the upper Ohio river district 22 The high horizontal terraces 23 The higher river terraces..... 24 The lower river or morain-headed terraces 32 General remarks on the two systems 33 The slender horizontal terraces..... 37 The structural terraces..... 38 Summation 38 THE GLACIAL BOUNDARY IN WESTERN PENNSYLVANIA, OHIO, KENTUCKY, INDIANA, AND ILLINOI3, BY G. F. WRIGHT 39 mtroduction..... 39 Griated surfaces of rocks in place..... 39 mmmary of facts concerning the unstratified deposit called "till"..... 42 Preliminary remarks 42 General distribution of till and its relations to buried chanuels 43 Character of the material composing the till..... 45 Source of bowlders in the till 50 egularity of distribution of till near the margin..... 52 Distribution of the till east of the Alleghanics New England 52 52 New Jersey 55 Pennsylvania 55 New York 56 Distribution of the till west of the Alleghanies..... 57 General remarks..... 57 Pennsylvania 58 Ohio 59 Kentucky..... 63 Indiana 65 Tllinois 70 Missouri 72 General remarks..... 73 pothesis of a glacial dam at Cincinnati 76 Introduction 76 The lower terraces of the Ohio and its tributaries 76 The upper terraces of the Ohio and its tributaries..... 80 Theoretical explanations 82 The upper terraces the remnants of a distinct glacial epoch earlier than that producing the lower 82 Facts adverse to this theory..... 83 Terraces on the Monongahela..... 83 River deposits in Teazes valley, W. Va 86 Terraces on the Big Sandy..... 88 Terraces on the Elk river 88 Terraces in Bath county, Ky..... 90 Beach flats, Pike county, Ohio 92 Freshness of the vegetable remains near the glacial margin 96 Summary..... 100 The loess and its relation to the glacial drift 101 Gold near the glacial margin 104 Interglacial man in Ohio..... 105

3,000 copies published, the number required by the law relating to these bulletins. Price, 15 cents.

General conclusions

108

BULLETIN 59.

Cover title: Department of the interior | Bulletin | of the | United States | geological survey | no. 59 | The gabbros and associated rocks in Delaware |

Washington | government printing office | 1890

General title: Department of the interior | Bulletin | of the | United States | geological survey | no. 59 | [Seal of the department of the interior] |

Washington | government printing office | 1890

Special title: United States geological survey | J. W. Powell, director | The gabbros | and | associated rocks in Delaware | by | Frederick D. Chester | [Survey design] |

Washington | government printing office | 1890

Paper cover bearing title as above; sample library catalogue slips, verso blank, 1 l.; advertisement of the publications of the survey, pp. i-iv; general title as above, verso blank; special title as above, verso blank; contents and illustrations, p. 5, verso blank; text, pp. 7-43, verso blank; index, p. 45. 8°. Plate 1; figs. 1-5.

CONTENTS OF BULLETIN 59.

	Р
Introduction	-
General petrographical considerations	•
Hypersthene-gabbro	•
Gabbro-diorite	
Series illustrating transformations	
Gabbro-granite	
Series illustrating transformations	
Norite	
The iron hill gabbros and gabbro-diorites	•
Diorite	
Series illustrating transformations	
Gabbro-diorite and hornblende gneiss	
Structural relations	
The gabbro belt	
Stratigraphy	•
The origin and genetic relationship of the gabbros and their associated hornblende rocks	

3,000 copies published, the number required by the law relating to these bulletins. Price, 10 cents.

BULLETIN 60.

Cover title: Bulletin | of the | United States | geological survey | no. 60 | Report of work done in the division of chemistry and | physics, mainly during the fiscal year 1887-'88 |

Washington | government printing office | 1890

General title: Department of the interior | Bulletin | of the | United States | geological survey | no. 60 | [Seal of the department of the interior] |

Washington | government printing office | 1890

Special title: United States geological survey | J.W. Powell, director | Report of work done | in the | division of chemistry and physics |

D

mainly during the | fiscal year 1887-'88 | F. W. Clarke, chief chemist | [Survey design] |

Washington | government printing office | 1890

Paper cover bearing title as above; sample library catalogue slips, verso blank, 1 l.; advertisement of the publications of the survey, pp. i-iv; general title as above, verso blank; special title as above, verso blank; contents, pp. 5-7, verso blank; illustrations, p. 9, verso blank; preface, p. 11, verso blank; text, pp. 13-174. 8°. Figures 1-9.

CONTENTS OF BULLETIN 60.

Preface 11 The chemical structure of the natural silicates. By F. W. Clarke 13 Some nickel ores from Oregon. By F. W. Clarke 13 Natural soda: Its occurrence and utilization. By Thomas Marcan Chatard 21 Natural soda: Its occurrence and utilization. By Thomas Marcan Chatard 22 Sodium sulphate. 29 Sodium carbonate 30 Sodium bicarbonate 31 Sodium becquicarbonate 35 Localities and mode of occurrence 36 Hungary 36 Egypt 39 Venezuela 40 North America 41 Wyoming. 42 Ragtown lakes, Nevada. 46 Ragtown lake, Californis. 53 Abert lake, Oregon. 53
Some nickel ores from Oregon. By F. W. Clarke. 21 Natural soda: Its occurrence and utilization. By Thomas Marcan Chatard. 27 Composition 28 Sodium sulphate. 29 Sodium chloride 30 Sodium bicarbonate 31 Sodium sequicarbonate 34 Sodium sequicarbonate 36 Hungary 36 Egypt 38 Armenia 39 Venezuela 40 North America 41 Wyoming 42 Ragtown iskes, Nevada 49 Mono lake, California 53 Abert lake, Oregon 53
Natural soda: Its occurrence and utilization. By Thomas Marean Chatard. 27 Composition 28 Sodium sulphate. 29 Sodium chloride 30 Sodium carbonate 31 Sodium bicarbonate 34 Sodium sequicarbonate 35 Localities and mode of occurrence 36 Hungary 36 Egypt 38 Armenia 39 Venezuela 40 North America 41 Wyoming 42 Ragtown soda works 49 Mono lake, California 53 Abert lake, Oregon 53
Composition 28 Sodium sulphate 29 Sodium carbonate 30 Sodium carbonate 31 Sodium carbonate 31 Sodium bicarbonate 34 Sodium sequicarbonate 35 Localities and mode of occurrence 36 Hungary 38 Armenia 39 Venezuela 40 North America 41 Wyoming 42 Ragtown lakes, Nevada 49 Mono lake, California 53 Abert lake, Oregon 53
Sodium sulphate. 29 Sodium carbonate. 30 Sodium carbonate. 31 Sodium bicarbonate. 34 Sodium bicarbonate. 35 Localities and mode of occurrence. 36 Hungary 36 Egypt. 38 Armenia. 39 Venezuela. 40 North America. 41 Wyoming. 42 Ragtown lakes, Nevata. 46 Ragtown soda works. 49 Mono lake, California. 53 Abert lake, Oregon. 53
Sodium chloride 30 Sodium carbonate 31 Sodium bicarbonate 34 Sodium seequicarbonate 34 Sodium seequicarbonate 35 Localities and mode of occurrence 36 Hungary 38 Armenia 39 Venezuela 40 North America 41 Wyoming 42 Ragtown lakes, Nevada 46 Ragtown lake, California 53 Abert lake, Oregon 53
Sodium carbonate 31 Sodium bicarbonate 34 Sodium seequicarbonate 35 Localities and mode of occurrence 36 Hungary 36 Egypt 38 Armenia 39 Venezuela 40 North America 41 Wyoming 42 Ragtown lakes, Nevata 46 Ragtown lake, California 53 Abert lake, Oregon 53
Sodium bicarbonate
Sodium seequicarbonate 35 Localities and mode of occurrence 36 Hungary 36 Egypt 38 Armenia 39 Venezuela 40 North America 41 Wyoming 42 Ragtown lakes, Nevaria 46 Ragtown soda works 49 Mono lake, California 53 Abert lake, Oregon 53
Localities and mode of occurrence
Hungary 36 Egypt 38 Armenia 39 Venezuela 40 North America 41 Wyoming 42 Ragtown lakes, Nevata 46 Ragtown soda works 49 Mono lake, California 53 Abert lake, Oregon 53
Egypt 38 Armenia. 39 Venezuela 40 North America. 41 Wyoming. 42 Ragtown lakes, Neva/a. 46 Ragtown soda works. 49 Mono lake, California. 53 Abert lake, Oregon. 53
Armenia
Venezuela 40 North America 41 Wyoming 42 Ragtown lakes, Nevada 46 Ragtown soda works 49 Mono lake, California 53 Abert lake, Oregon 53
Venezuela 40 North America 41 Wyoming 42 Ragtown lakes, Nevada 46 Ragtown soda works 49 Mono lake, California 53 Abert lake, Oregon 53
North America 41 W yoming. 42 Ragtown lakes, Nevala. 46 Ragtown soda works. 49 Mono lake, California. 53 Abert lake, Oregon 53
W yoming 42 Ragtown lakes, Nevasia 46 Ragtown soda works 49 Mono lake, California. 53 Abert lake, Oregon 53
Ragtown lakes, Nevala 46 Ragtown soda works 49 Mono lake, California 53 Abert lake, Oregon 53
Ragtown soda works 49 Mono lake, California. 53 Abert lake, Oregon. 53
Mono lake, California
Abert lake, Oregon
Dry deposits
Owen's lake, California
Owen's lake soda works
Experiments on the evaporation and fractional crystallization of the water of Owen's lake. 59
- Evaporation
Native urao from Egypt
True character of Trona, or the native seequicarbonate
Artificial production of sesquicarbonate
Urao from Owen's lake
Artificial production of urao; experiments and discussion of results
Analytical methods
Origin of natural soda
Cause of the red color of alkaline brines
Leaching of alkaline soils and clays
Conclusions
Analyses of six new meteorites. By J. E. Whitfield
The Rockwood meteorite
Chattooga county meteorite
Taney county meteorite
Linnville mountain meteorite 107
Fayette county meteorite 107
San Bernardino county meteorite
Two sulphantimonites from Colorado. By L. G. Eakins
Coefficients of volatility for aqueous chlorhydrio acid. By Robert B. Warder
Experimental method
Calculation of results
Discussion of results

192 PUBLICATIONS OF THE U. S. GEOLOGICAL SURVEY. [BULL 1

Dee

	- z wi
Analyses of jade. By F. W. Clarke	. 1
Mineralogical notes :	
1. Petalite from Peru, Me. By F. W. Clarke	
2. Spessartite from Amelia county, Va. By F. W. Clarke	
3. Oligoolase from Bakersville, N. C. By F. W. Clarke	
4. Willemite from Franklin, N.J. By F. W. Clarke	
5. Descloizite from Beaverhead county, Mont. By W. F. Hillebrand	
6. Preliminary remarks on North American uraninites. By W. F. Hillebrand	. :
7. Dumortierite from New York and Arizona. By J. E. Whitfield	. :
8. Xanthitane from North Carolina. By L. G. Eakins	. :
9. Triplite from the Black hills. By L. G. Eakins	. :
10. Kaolin from Gunnison county, Colo. By L. G. Eakins	. :
11. Native gold from Persia. By C. Catlett	. 1
12. Pyroxene and serpentine from Montville, N. J. By C. Catlett	. :
The subsidence of fine solid particles in liquids. Second paper (see bulletin 36). By Carl Baru	
A new method of making alloys. By William Hallock	. :
Miscellaneous analyses:	
Rocks collected by R. D. Irving	. :
Novaculite from Marquette, Mich	
Brick clay from New Ulm, Minn	. :
Rocks from Montana	. :
Eruptive rock from the Henry mountains, Utah	. :
Bocks from New Mexico	. :
Lavas from near Lassen peak, California	
Basalt from Mytilene	. :
Inclusion in diorite from Cruger's station, N.Y	
White earth from Talladega, Ala	
Sandstone from Berea, Ohio	. :
Knox dolomite and residual clay, from Alabama	
Dolomite from Tuckahoe, N. Y	
Dolomite marble from Cockeysville, Md.	
Marble from Louisiana	
Limestones from Ohio and Indiana	
Coquina, coral, coral rocks, etc	
Iron and manganese ores	
Coal and coke	
Efflorescence from Cliff creek, Colu	
Salt from Hutchinson, Kaus	
Water from Lincoln county, N.C.	
Water from St. Augustine, Fla	
Water from McLeansborough, 111	
Water from Lebanon, Mo.	
Water from Hominy bill, Ark	
Water from near Denver, Colo	
Water from Matilija hot springs, California	

3,000 copies published, the number required by the law relating to these bul tins. Price, 15 cents.

BULLETIN 61.

Cover title: Department of the interior | Bulletin | of the | Unit States | geological survey | no. 61 | Contributions to the mineralogy the | Pacific coast |

Washington | government printing office | 1890

General title: Department of the interior | Bulletin | of the | Unit States | geological survey | no. 61 | [Seal of the department of the i terior] |

Washington | government printing office | 1890

Special title: United States geological survey | J. W. Powell, direct

| Contributions | to the | mineralogy of the Pacific coast | by | William Harlow Melville | and | Waldemar Lindgren | [Survey design] | Washington | government printing office | 1890

Paper cover bearing title as above; sample library catalogue slips, verso blank, 11.; advertisement of the publications of the survey, pp. i-iv; general title as above, verso blank; special title as above, verso blank; contents, p. 5, verso blank; illustrations, p. 7, verso blank; letter of transmittal, p. 9, verso blank; text, pp. 11-30; note, p. 31, verso blank; half-title "Plates," p. 33, verso blank; half-titles of individual plates (on rectos) and explanations of the same (on versos), three leaves, paged 35-40, each plate facing its explanation. 8°. Plates I-III.

CONTENTS OF BULLETIN 61.

	Page.
Cinnabar crystals from New Idria, Freeno county, California	11
Cinnabar crystals from Sulphur bank, Lake county, California	21
Cinnabar crystals from Knoxville, Napa county, California	22
- Cinnabar crystals from New Almaden, Santa Clara county, California	22
Metacinnabarite from Knoxville, Napa county, California	22
Metacinnabarite from Cerro Gordo mine, near Panoche, Fresuo co., Cal	23
Sulphates from the Redington quicksilver mine, Knoxville, Napa co., Cal	23
Copiapite from Redington mine, Knoxville, California	25
Copiapite from Sulphur bank, Lake county, California	25
Stromeyerite from Calico, San Bernardino county, California.	27
Chromiforous chlorite-Kotschubsite	27
Uwarowite	30
· Scarodite	
Note	
Plates	83

3,000 copies published, the number required by the law relating to these bulletins. **Price**, 5 cents.

With vol. VIII (ending with bulletin 54) the volume feature was discontinued by the survey, but of the subsequent bulletins the documentary edition required by was gotten out by throwing together bodily as many as might be convenient. alletins 55-61 form a volume with the following title:

51st congress, | 1st session. | House of representatives. | Mis. doc. | 244. | Bulletins | of the | United States | geological survey | nos. 55 61 |

Washington | government printing office | 1890

The covers; title as above, verse blank; followed by the seven bulletins, without a cir covers.

34,734 copies, the "usual number" edition, about 600 of which were issued unbound,
 described above; the remainder were printed later and bound in sheep as vol. 32
 the "Miscellaneous documents of the house of representatives for the first session
 the fifty-first congress."

BULLETIN 62.

Cover title: Department of the interior | Bulletin | of the | United States | geological survey | no. 62 | The greenstone schist areas of the Menominee and | Marquette regions of Michigan |

Washington | government printing office | 1890

General title: Department of the interior | Bulletin | of the | United States | geological survey | no. 62 | [Seal of the department of the interior] |

Washington | government printing office | 1890

Bull. 100-13

194 PUBLICATIONS OF THE U. S. GEOLOGICAL SURVEY. [BUIL 100.

Special title: United States geological survey | J. W. Powell, director | The greenstone schist areas | of the | Menominee and Marquette regions of Michigan | a contribution to the subject of dynamic metamorphism | in eruptive rocks | by | George Huntington Williams | with an introduction by | Roland Duer Irving | [Survey design] |

Washington | government printing office | 1890

Paper cover hearing title as above; sample library catalogue slips, verso blank, 1 l.; advertisement of the publications of the survey, pp. i-iv; general title as above, verso blank; special title as above, verso blank; contents, pp. 5-6; illustrations, pp. 7-8; letter of transmittal, by R. D. Irving, geologist in charge, p. 9, verso blank; explanatory and historical note, by Roland Duer Irving, pp. 11-30; text, pp. 31-217, verso blank; half-title "Plates," p. 219, verso blank; half-titles of individual plates viii-xvi (on rectos) and explanations of the same (on versos), nine leaves paged 221-238, each plate facing its explanation and covered with tissue paper; index, pp. 239-241. 8°. Plates I-xvi; figs. 1-29.

CONTENTS OF BULLETIN 62.

CONTENTS OF BULLETIN 62.	Dama
	Page.
Letter of transmittal, by R. D. Irving	
Explanatory and historical note, by R. D. Irving.	
Introduction	34
Chapter I. Present state of our knowledge regarding the metamorphism of eruptive rocks	••
Value of the microscope in the study of metamorphism	
Historical outline of studies on the metamorphism of eruptive rocks	40 64
Chapter II. Greenstone belts of the Menominee iron district	64 64
Introductory and historical	67
Sturgeon falls.	0/ 77
Lower, or Little Quinnesso falls	97 95
Chapter III. Greenstone belts of the Menominee iron district (continued)	96
Upper, or Big Quinnessec falls	- 57
The dark colored greenstones of the basin	108
The light colored greenstones at Upper Quinnesce falls	106
The coarse grained diorites of the Horse race	110
The acid rocks of the Upper Quinnessec falls and Horse race	123
Four foot falls	127
The Twin falls	121
Lower Twin falls	132
Upper Twin falls	134
Chapter IV. Greenstone belts of the Marquette district	134
Introductory	134
Rocks of the northern portion of the Marquette area	138
Basic intrusives	146
Acid intrusives.	154
Banded greenstone schista.	163
Chapter V. Greenstone belts of the Marquette district (continued)	163
Rocks of the southern portion of the marquette area	163
The aphanitic greensiones	166
Coarse grained dike rocks	170
Greenstones south of the quartitie	171
ROCES OF the Negaunee Bres.	in _
A phannic greenstones	173
Coarsely crystatume greenstones	175
The stretched fragmental rocks on the Carp river	178
A cid rocks.	179
Rocks of the northern area	189
Unaltered basic intrusives	180
Altered coarse grained rocks	184
Banded greenstones	185
Green schists and agglomerates of Deer lake	-
Chapter VI. General results and conclusions	192
Original character of the Menomineo and Marquette greenstone areas	192
Evidence of ernptive character	192

	201
Managhered and the second through companying foulting on employ	
Macrostructural metamorphism through compression, faulting, or crushing	202
Macrostructural metamorphism through stretching	204
Microstructural metamorphism of the Menominee and Marquette massive rocks	204
Effects of dynamic action on individual minerals	205
New structures produced by dynamic action	206
Mineralogical (chemical) metamorphism of the Menomines and Marquette massive rocks	208
Secondary minerals and their origin	209
Progress of alteration in the original minerals	214

3,000 copies published, the number required by the law relating to these bulletins. **Price**, 30 cents.

BULLETIN 63.

Cover title: Department of the interior | Bulletin | of the | United States | geological survey | no. 63 | A bibliography of Paleozoic Crustacea | from 1698 to 1889 |

Washington | government printing office | 1890

General title : Department of the interior | Bulletin | of the | United States | geological survey | no. 63 | [Seal of the department of the interior | |

Washington | government printing office | 1890

Special title: United States geological survey | J. W. Powell, director | A bibliography | of | Paleozoic Crustacea | from | 1698 to 1889 | including a list of North American species and a | systematic arrangement of genera | by | Anthony W. Vodges | [Survey design] |

Washington | government printing office | 1890

Paper cover bearing title as above; sample library catalogue slips, verso blank, 11.; advertisement of the publications of the survey, pp. i-iv; general title as above, verso blank; special title as above, verso blank; contents, p. 5, verso blank; letter of transmittal, p. 7, verso blank; introduction, p. 9, verso blank; half-title "Part I, list of authors." p. 11, verso blank; text, pp. 13-78; half-title "Part II, catalogue of trilobites," p. 79, verso blank; text, pp. 81-148; half-title "Part II, catalogue of non-trilobites," p. 149, verso blank; text, pp. 151-177. 8°.

3,000 copies published, the number required by the law relating to these bulletins. **Price**, 15 cents.

BULLETIN 64.

Cover title: Department of the interior | Bulletin | of the | United States | geological survey | no. 64 | A report of work done in the division. of chemistry and | physics, mainly during the fiscal year 1888-'89 |

Washington | government printing office | 1890

General title: Department of the interior | Bulletin | of the | United States | geological survey | no. 64 | [Seal of the department of the interior] | ;

Washington | government printing office | 1890

Special title: United States geological survey | J. W. Powell, director | A report of work done | in the | division of chemistry and physics

Page.

197

199

[BULL 100.

| mainly during the | fiscal year 1888-'89 | F. W. Clarke, chief chemist | [Survey design] |

Washington | government printing office | 1890

Paper cover hearing title as above; sample library catalogue slips, verso blank, 1 l.; advertisement of the publications of the survey, pp. i-iv; general title as above, verso blank; special title as above, verso blank; contents, p. 5, verso blank; preface, p. 7, verso blank; text, pp. 9-60. 8°.

CONTENTS OF BULLETIN 64.

•	rage.
A theory of the mica group, by F. W. Clarke. (See bulletin 55)	9–19
A platiniferous nickel ore from Canada, by F. W. Clarke and Charles Catlett	2 0–21
A new occurrence of gyrolite, by F. W. Clarke	23–23
Analyses of three descloizites from new localities, by W. F. Hillebrand	
A new meteorite from Mexico, by J. Edward Whitfield	29–30
Dumortierite from Harlem, N. Y., and Clip, Ariz., by J. S. Diller and J. E. Whitfield	31–33
Chemical action between solids, by William Hallock	34-37
The flow of solids: a note, by William Hallock	
Miscellaneous analyses (by Hillebrand, Eakins, Whitfield, Chatard, Catlett, Clarke, a	ad E. L.
Howard)	40-60

3,000 copies published, the number required by the law relating to these bulletins. Price, 10 cents.

BULLETIN 65.

Cover title: Department of the interior | Bulletin | of the | United States | geological survey | no. 65 | Stratigraphy of the bituminous coal field in | Pennsylvania, Ohio, and West Virginia |

Washington | government printing office | 1891

General title: Department of the interior | Bulletin | of the | United States | geological survey | no. 65 | [Seal of the department of the interior] |

Washington | government printing office | 1891

Special title: United States geological survey | J. W. Powell, director | Stratigraphy | of the | bituminous coal field | of | Pennsylvania, Ohio and West Virginia | by | Israel C. White | [Survey design] |

Washington | government printing office | 1891

Paper cover bearing title as above; sample library catalogue slips, verso blank, 1 l.; advertisement of the publications of the survey, pp. i-v, verso blank; general title as above, verso blank; special title as above, verso blank; contents, pp. 5-10; illustrations, pp. 11-14; letter of transmittal, p. 15, verso blank; text, pp. 17-205, verso blank; index, pp. 207-212. 8°. Plates I-XI; figs. 1-152, plate I being's map showing the general distribution of the Carboniferous in Pennsylvania, West Virginia, and Ohio.

CONTENTS OF BULLETIN 65.

	Fage.
Area, structure, and classification of the bituminous coal rocks	17
The Permo-Carboniferous or Dunkard creek measures	20
The upper coal measures, or Monongahela river series	43
The barren measures, or Elk river series	70
The lower coal measures, or Alleghany river series	
The Pottsville conglomerate series	
	. 179

3,000 copies published, the number required by the law relating to these bulletins. Price, 20 cents.

A documentary edition of bulletins 62-65 in a single volume was issued as follows:

51st congress, | 2d session. | House of representatives. | Mis. doc. | no. 136. | Department of the interior | Bulletins | of the | United States | geological survey | nos. 62 to 65 |

Washington | government printing office | 1891

No cover; title as above, verso blank, followed by the four bulletins, without their covers.

1,734 copies, the "usual number" edition, about 600 of which were issued unbound, as described above; the remainder were printed later and bound in sheep as vol. 15 of the "Miscellaneous documents of the house of representatives for the second session of the fifty-first congress."

BULLETIN 66.

Cover title: Department of the interior | Bulletin | of the | United States | geological survey | no. 66 | On a group of volcanic rocks from the Tewau | mountains, New Mexico, and on the | occurrence of primary quartz | in certain basalts. |

Washington | government printing office | 1890

General title: Department of the interior | Bulletin | of the | United States | geological survey | no. 66. | [Seal of the department of the interior] |

Washington | government printing office | 1890

Special title: United States geological survey | J. W. Powell, director | On | a group of volcanic rocks | from the | Tewan mountains, New Mexico, | and on | the occurrence of primary quartz in certain basalts | by | Joseph Paxson Iddings | [Survey design] |

Washington | government printing office | 1890

Paper cover bearing title as above; sample library catalogue slips, verso blank, 11.; advertisement of the publications of the survey, pp. i-iv; general title as above, verso blank; special title as above, verso blank; contents, p. 5, verso blank; letter of transmittal, by Arnold Hague, p. 7, verso blank; text, pp. 9-32; index, pp. 33-34. 8°.

CONTENTS OF BULLETIN 66.

Introduction	9
Petrographical description	10
Rhyolites	10
Normal porphyritic varieties	10
Obsidian	11
Lithoidite	11
Mica-bearing rhyolite	11
Tufa	12
Ash	12
Andesites	12
General characteristics	12
Class I. Mica-andesite	13
Class IL Hornblende mica andesite	13
Class III. Hornblende pyroxene andesite	14
Class IV. Pyroxene-andesite	15
Basalts	16
Normal basalts	16
Quartz-bearing basalt	16
Mineralogical gradations.	17

Page.

	Page
he occurrence of primary quartz grains in basalts	. 2
Basalt from rio Grande cafion	. 2
Basalt from Arizona	. 2
Basalt from Colorado	. 3
Possible origin of porphyritical quartz.	. :
Its exceptional occurronce	
Variation of conditions	
Influence of absorbed water	
Cemparison of exceptional occurrences	
Changes of physical conditions	
Influence of water vapor	
Application to quartz bearing basalts	
Confirmatory observations	
Porphyritical quartz in other volcanic rocks	
Chemical similarity of basalts with and without quartz	
Chemical differences between basalts with quartz	
Different mineral development of chemically similar magmas	
ammary	

3,000 copies published, the number required by the law relating to these bullet rice, 5 cents.

BULLETIN 67.

Cover title: Department of the interior | Bulletin | of the | Un i States | geological survey | no. 67 | The relations of the traps of Newark system | in the New Jersey region |

Washington | government printing office | 1890

General title: Department of the interior | Bulletin | of the | Uni States | geological survey | no. 67 | [Seal of the department of the terior] |

Washington | government printing office | 1890

Special title: United States geological survey | J. W. Powell, rector | The relations | of the | traps of the Newark system | the | New Jersey region | by | Nelson Horatio Darton | [Survdesign] |

Washington | government printing office | 1890

Paper cover bearing title as above; sample library catalogue slips, verso blan 1 l.; advertisement of the publications of the survey, pp. i-iv and [v], verso blan general title as above, verso blank; special title as above, verso blank; content pp. 5-6; illustrations, pp. 7-9, verso blank; letter of transmittal, by G. K. Gilber geologist in charge, p. 11, verso blank; text, pp. 13-74; bibliography, pp. 74-72 verso blank; index, pp. 81-82. 8°. Plates 1-V1; figs. 1-49.

CONTENTS OF BULLETIN 67.

Introduction
Watchung trap sheets
Structural relations in the Watchung region
Mutual relations of the Watchung traps
First and second Watchung traps
General relations
Thickness—Faults
Columnar structure
Succession of sheets
The surface of the trap sheets and their contact relations with the inclosing strata

BULLETINS 67 AND 68.	199
ontinued.	Page.
)	
· · · · · · · · · · · · · · · · · · ·	
······································	
·····	
ssociated sedimentary rocks	· · · · · · · · · · · · · · · · · · ·
•	
5	
ng strata	
	ontinued.

BUILT FITTING 67 AND 69

199

· `

WARMAW 1

3,000 copies published, the number required by the law relating to these bulletins. Price, 10 cents.

BULLETIN 68.

Cover title: Department of the interior | Bulletin | of the | United States | geological survey | no. 68 | Earthquakes in California in 1889 | Washington | government printing office | 1890

General title: Department of the interior | Bulletin | of the | United States | geological survey | no. 68 | [Seal of the department of the inteiror] |

Washington | government printing office | 1890

Special title: United States geological survey | J. W. Powell, director | Earthquakes in California | in | 1889 | by | James Edward Keeler | astronomer in charge of earthquake observations, Lick | observatory | [Survey design] |

Washington | government printing office | 1890

Paper cover bearing title as above; sample library catalogue slips, verso blank, 11.; advertisement of the publications of the survey, pp. i-v, verso blank; general title as above, verso blank; special title as above, verso blank; contents, p. 5, verso blank; text, pp. 7-24; index, p. 25. 8^o. See bulletin 95.

	Page.
Introduction	. 7
Scale of measurements	. 7
Differences of intensity	. 8
Chronologic record	. 10
-	

CONTENTS OF BULLETIN 68

3,000 copies published, the number required by the law relating to these bulletins. Price, 5 cents.

BULLETIN 69.

Cover title: Department of the interior | Bulletin | of the | United States | geological survey | no. 69 | A classed and annotated bibliography | of fossil insects |

Washington | government printing office | 1890

General title: Department of the interior | Bulletin | of the | United States | geological survey | no. 69 | [Seal of the department of the interior] |

Washington | government printing office | 1890

Special title: United States geological survey | J. W. Powell, director | A | classed and annotated | bibliography of fossil insects | by | Samuel Hubbard Scudder | [Survey design] |

Washington | government printing office | 1890

Paper cover bearing title as above; sample library catalogue slips, verso blank, 1 l.; advertisement of the publications of the survey, pp. i-v, verso blank; general title as above, verso blank; special title as above, verso blank; contents, p. 5, verso blank; preface, pp. 7-8; the bibliography, pp. 9-98; index of authors, pp. 99-101. 8°.

CONTENTS OF BULLETIN 69.

Page Preface General for all geological times, or without regard to times, or miscellaneous General for Paleozoic time..... Special for Paleozoic time..... Myriapoda..... 4 4 A 11 11 Arachnida..... Neuropteroidea..... Orthopteroides Hemipteroldea..... **4**7 Coleopteroidea..... -18 General for Mesozoic time..... **5**3 Special for Mesozoic time..... **5**3 Myriapoda..... 53 Arachnida 54 Neuroptera..... **5**6 Orthoptera..... 67 Hemiptera 57 Coleoptera..... **5**9 Diptera..... **5**9 Lepidoptera 59 Hymenoptera..... 59 General for Cenozoic time **£**0 Special for Cenozoic time 80 Myriapoda..... **8**0 **S**1 Neuroptera **B**5 Orthoptera..... හර Hemiptera..... 86 Coleoptera..... 92 Diptera..... 94 Lepidoptera 96 Hymenoptera..... 98 Copal insects

3,000 copies published, the number required by the law relating to these bulle tire. Price, 15 cents.

BULLETIN 70.

Cover title: Department of the interior | Bulletin | of the | United. States | geological survey | no. 70 | Report on astronomical work of 1889 and 1890 |

Washington | government printing office | 1890

General title: Department of the interior | Bulletin | of the | United States | geological survey | no. 70 | [Seal of the department of the interior] |

Washington | government printing office | 1890

Special title: United States geological survey | J. W. Powell, director | Report | on | astronomical work | of | 1889 and 1880 | by | Robert Simpson Woodward | [Survey design] |

Washington | government printing office | 1890

Paper cover bearing title as above; sample library catalogue slips, verso blank, 1 1.; advertisement of the publications of the survey, pp. i-v, verso blank; general title as above, verso blank; special title as above, verso blank; contents, p. 5, verso blank; illustration p. 7, verso blank; letter of transmittal, p. 9, verso blank; text, pp. 11-79. 8°. 1 figure.

CONTENTS OF BULLETIN 70.

	Pa
tronomical positions determined in 1889 and 1890	
Description of stations	-
Spearville, Kansas; Boisé city, Idaho; Cisco, Texas; Sierra Blanca, Texas	
Instruments and instrumental constants	
Instruments used at St. Louis and in field, and their constants	
Latitudes	•
Methods of observation and computation; tables of results	•
Longitudes	
Methods of observation and computation; tables of results	
Personal equation work	
Time piece corrections and rates	
Record of clock comparisons and apparent differences of longitude	
Longitude differences uncorrected for personal and instrumental equation	
Corrections for personal and instrumental equation, 1889	
Corrections for personal and instrumental equation, 1890	•
Arrangement of telegraphic circuits, transmission times, etc	•
Adopted longitudes	
Geographical positions of piers	
Fixation of the one hundred and fifth meridian in El Paso county, Texas	
Method adopted to fix meridian	
Measurement of base-line	
Angles of triangulation	
Connection with base of Texas geological survey	
Asimuth of base-line	
Geodetic position of points in triangulation	
Positions of stones marking the one hundred and fifth meridian	
Probable error of position of meridian as defined by marking stones	

3,000 copies published, the number required by the law relating to these bulletins. Price, 10 cents.

A documentary edition of bulletins 66-70 in a single volume was issued as follows:

52d congress, | 1st session. | House of representatives. | Mis. doc. | no.21. | Department of the interior | Bulletins | of the | United States |

Seological survey | nos. 66 to 70 |

Washington | government printing office | 1892

`

[BULL 100.

No covers; title as above, verso blank; followed by the five bulletins, without their covers.

1,734 copies, the "usual number" edition, about 600 of which were issued unbound, as described above; the remainder were printed later and bound in sheep as the larger portion of vol. 17 of the "Miscellaneous documents of the house of representatives for the first session of the fifty-second congress.

BULLETIN 71.

Cover title: Department of the interior | Bulletin | of the | United States | geological survey | no. 71 | Index to the known fossil insects of the world, | including myriapods and arachnids |

Washington | government printing office | 1891

General title: Department of the interior | Bulletin | of the | United States | geological survey | no. 71 | [Seal of the department of the interior] |

Washington | government printing office | 1891

Special title: United States geological survey | J. W. Powell, di rector | Index | to the known | fossil insects of the world | including | myriapods and arachnids | by | Samuel Hubbard Scudder | [Survey design] |

Washington | government printing office | 1891

Paper cover bearing title as above; sample library catalogue slips, verso blank 🗩 1 l.; advertisement of the publications of the survey, pp. i-v, verso blank; genera III. title as above, verso blank; special title as above, verso blank; contents, p. 5, verse===== blank; letter of transmittal to the director, pp. 7-8; text, pp. 9-734; index of gen____ eric names, pp. 735-744. 80. See bulletiu no. 31.

CONTENTS OF BULLETIN 71.

	Page 🗲 🗲
Paleozoic fosaila	•
Myriapoda	
Arachnida	
Palæodictyoptera	
The orthopteroid series	
The neuropteroid series	70 -
The hemipteroid series	
The coleopteroid series	
Others	
Mesozoic fossils	8
Myriapoda	
Arachnida	. 80
Hexapoda	100
Orthopters	101
Neuroptera	130
Непірсега	165
Coleopte:ra	
Diptera	221
Løyidoptera	227
Hymenoptera	228
Tracks and toot prints	233
Cenozoic fussile	237
Myriapoda	237
Arachuida	344
Нехарода	301
Orthopters	
Neuroptera	
Hemiptera	380
_	

Cenozoic fossils-continued.

. Hexapoda—continued.	Pag
Coleoptera	
Diptera	
Lepidoptera	
Hymenoptera	
Index of genera	
2 000	1

3,000 copies published, the number required by the law relating to these bulletins. Price, 50 cents.

A documentary edition of bulletin 71 alone was published, as follows:

52d congress, | 1st session. | House of representatives. | Mis. doc. | no.22. | Department of the interior | Bulletins | of the | United States | geological survey | no. 71 |

Washington | government printing office | 1892

Title as above, verso blank; followed by the leaf bearing sample catalogue slips, the advertisement, and the remainder of the volume as detailed above for the other edition.

1,734 copies, the "usual number" edition, about 600 of which were issued unbound, as just described; the remainder were printed later and bound in sheep as a portion of vol. 17 of the "Miscellaneous documents of the house of representatives for the first session of the fifty-second congress."

BULLETIN 72.

Cover title: Department of the interior | Bulletin | of the | United States | geological survey | no. 72 | Altitudes between lake Superior and the | Rocky mountains |

Washington | government printing office | 1891

General title: Department of the interior | Bulletin | of the | United States | geological survey | no. 72 | [Scal of the department of the Interior] |

Washington | government printing office | 1891

Special title: United States geological survey | J. W. Powell, di- **Tector** | Altitudes | between | lake Superior and the Rocky moun**tains** | by | Warren Upham | [Survey design] |

Washington | government printing office | 1891

Paper cover bearing title as above; sample library catalogue slips, verso blank, 1.; advertisement of the publications of the survey, pp. i-v, verso blank; general title as above, verso blank; special title as above, verso blank; contents, pp. 5-10; Letter of transmittal to the director by T. C. Chamberlin, geologist in charge, p. 11, verso blank; introduction, pp. 13-17; text, pp. 18-193, verso blank; indexes (of hills and mountains, lakes, and towns and stations), pp. 195-229. 8³.

CONTENTS OF BULLETIN 72.

	r.
introduction	
Inctuations of lake Superior, November, 1870, to January, 1888	
Utitudes of railroads	·····
Northern Pacific railroad system	· · · · · · · · · · · · · · · · · · ·
Canadian Pacific railroad system	· · · · · · · · · · · · · · · · · · ·
Winnipeg and Hudson bay railway	· · · · · · · · · · · · · · · · · · ·
Manitoba and northwestern railway	· · · · · · · · · · · · · · · · · · ·
Northwest coal and navigation company's railway	· · · · · · · · · · · · · · · · · · ·
Regina and Long lake railway	· · · · · · · · · · · · · · · · · · ·
St. Paul and Duluth railway	·····
Duluth and Iron range railroad	· · · · · · · · · · · · · · · · · · ·
_	•

Dage

204 PUBLICATIONS OF THE U. S. GEOLOGICAL SURVEY. [BUIL 100.

ì

۱

Altitudes of railroads—continued.	Page.
Wisconsin central railroad (the part in Minnesota)	. 63
Chicago, Burlington and northern railroad (the part in Minnesota)	. 63
Minneapolis, Sault Ste. Marie and Atlantic railway	. 63
Minneapolis and Pacific railway	. 66
Great northern (formerly St. Paul, Minneapolis and Manitoba) railway system	. 68
Chicago, Milwaukee and St. Paul railway system	. 95
Chicago and northwestorn railway	. 116
Chicago, St. Paul, Minneapolis and Omaha railway	. 122
Chicago, St. Paul and Kansas city railway	. 129
Minneapolis and St. Louis railway	. 135
Burlington, Cedar rapids and northern railway	. 140
Fremont, Elkhorn and Missouri valley railroad	145
Altitudes of rivers	
St. Lawrence river system	. 147
Mississippi river system	
Minnesots river system	
Missouri river system	
Streams and lakes on the cance route from lake Superior to the Lake of the woods, by way	,
of the Kaministiquia, Dog, Sturgeon, and Rainy rivers	170
System of the Rainy and Winnipeg rivers	
System of the Red river of the north	173
Saskatchewan river	. 181
Nelson river	
Altitudes of watersheds, hills, mountains, lakes, and streams, on routes of geological or other	
surveys	182
Additional notes from railroad surveys in Minnesota	
Chains of lakes in Martin county	182
St. Paul and vicinity	183
Minneapolis and vicinity	
Northeastern Minnesota	184
Various topographic districts in Minnesota	
Morainic belts in Iowa	
Plateaus, hills, and lakes in South and North Dakota	
On the international boundary	188
Manitoba and adjoining parts of British America	
Index of hills and mountains	
Index of lakes	
Index of towns and stations	204

3,000 copies published, the number required by the law relating to these bulletins. Price, 20 cents.

BULLETIN 73.

Cover title: Department of the interior | Bulletin | of the | United States | geological survey | no. 73 | The viscosity of solids |

Washington | government printing office | 1891.

General title: Department of the interior | Bulletin | of the | United States | geological survey | no. 73 | [Seal of the department of the interior] |

Washington | government printing office | 1891

Special title: United States geological survey | J. W. Powell, director | The | viscosity of solids | by | Carl Barus. | [Survey design] |

Washington | government printing office | 1891

.

Paper cover bearing title as above; sample library catalogue slips, verso blank, 1 l.; advertisement of the publications of the survey, pp. i-v, verso blank; general title as above, verso blank; special title as above, verso blank; contents, pp. v-vii,

. 1

verso blank; illustrations, pp. ix-x; preface, pp. xi-xii; text, pp. 1-135, verso blank; index, pp. 137-139. 8°. Plates I-VI; figs. 1-28. Chapter I (pp. 1-52) is "by Carl Barus and Vincent Strouhal."

CONTENTS OF BULLETIN 73.

Page.

1

face	
pter I. The viscosity of steel and its relations to temper, by C. Barus and V. Strouhal	
Introduction	
Literary notes	
Plan of research	
Method of experiment	
Apparatus	
Biflar apparatus.	
Tubular apparatus	
Unifilar apparatus	
Method of observing	
Method of tempering	
Quenching	
Annealing	
Elimination of errors	
Experimental data	
Notation.	
Introductory explanations	
Experiments proper	
Notation	
Rods annealed at 25° and 100°.	
Rods annealed at 190 ^o	
Rods annealed at 860°.	
Rods annealed at 450°	
Soft rods	
Remarks on the tables	
Miscellaneous experiments	
Glass fibers	
Iron, soft and drawn	
Nickel and copper	
Steels annealed at 450° and 1000°	
Quadrifilar arrangement	
Tubular apparatus	••
Discussion	
Interpretation of ($\phi - \phi'$)	
Viscosity and temper	
Graphic digest	
Immediate results	••
Viscosity and electrics of steel	•••
Viscosity and hardness	
Residual phenomenon	
Sectional areas of the bifilar wires	
Viscosity and strain	
Steel and glass	
Steel and iron	••
Effect of quenching	••
Steel and cast-iron	• •
Stress intensity estimated	
Magnetic relations	
Viscosity and magnetic intensity	••
Magnetic and viscous maxima in steel	
Steel and iron	
Remarks	
pter II. The viscosity of steel and its relations to temperature	
Introduction	
Method of measurement	
Apparatus	
Apparatus	

206 PUBLICATION'S OF THE U. S. GEOLOGICAL SURVEY. [BULL 100.

.

٠

•

Chapter IIThe viscosity of steel and its relations to temperature-continued.	Page.
Experimental results	58
Residual twist.	58
Torsional viscosity and temperature	59
Notation :	59
Viscosity at 100°	60
Viscosity at 190°	64
Viscosity at 360°	66
Remarks on the tables	68.
Deductions	68
Viscosity and temperature	6
Behavior of other metals	7
Viscosity and pressure	7 -
Sudden and gradual deformation	
Chapter III. Maxwell's theory of the viscosity of solids and its physical verification	
Introduction	\sim
Historical sketch of the theories of solid viscosity	-
O. E. Meyer's theory	
Boltzmann's theory	
Necsen's theory	
Warburg's theory.	
Nissen's theory	
- Maxwell's theory	-
Experimental results	7 נכל
Apparatus	79 79
Measurements with steel	79
Viscous behavior of the rods	79
Mean values deduced	60
Data of the measurements with platinum alloys	82
Deductions from platinum alloys	83
Viscous effect of alloying	- 86
Effect of annealing and hardening platinum	- 80
	- 87 - 88
Deductions for steel	
"Accommodation" in glass-hard steel	- 88
The phenomena proper	
Motional effects estimated	
"Accommodation" and hysteresis	
Viscous and electrical behavior compared	
Viscosity at mean atmospheric temperature	
Viscosiły at 100°	
Viscosity at higher temperatures	
Annealing and viscous deformations superposed	
Viscosity and stress	
The phenomenon of glass-hardness	
The temper-strain in other substances	
Extremes of complex and of simple molecular structure	
Thermal stability of magnetic configuration	
Intensity of magnetic configuration	
Summary	
Clausius's and Maxwell's theories compared	104
Chapter IV. The effect of magnetization on the viscosity and on the rigidity of iron and stees	1 105
Introduction	105
Viscosity of magnetized steel and iron	106
Apparatus and method	
Results	
Rigidity of magnetized iron.	
Definitions and results	110
Deductions	. 113
Constant fields Intermittent fields	
Rigidity of magnetized steel.	118
Chapter V. The change of the order of absolute viscosity encountered on passing from finid	0
solid	130

.

hapter VThe change of the order of absolute viscosity, etccontinued.	Page
Introduction	
Gases and vapors	
Liquide	
Viscous fluids	12
Apparatus	
Computation. Example: glycerine	12
Data for marine glue	12
Results for paraffine	12
Solids	12
Method of comparison	12
Discussion of results	12
Errors encountered	
General remarks on solid viscosity	
Apparatus for direct method	
Method of computation	12
Data obtained	12
Discussion	
Retrospective	13
Spontaneous breaking	
Time variation of absolute viscosity	
Solidity of the three states of aggregation	

3,000 copies published, the number required by the law relating to these bulletins. Price, 15 cents.

BULLETIN 74.

Cover title: Department of the interior | Bulletin | of the | United States | geological survey | no. 74 | The minerals of North Carolina | Washington | government printing office | 1891

General title: Department of the interior | Bulletin | of the | United States | geological survey | no. 74 | [Seal of the department of the interior] |

Washington | government printing office | 1891

Special title: United States geological survey | J. W. Powell, director | The | minerals of North Carolina | by | Frederick Augustus Genth | [Survey design] |

Washington | government printing office | 1891

Paper cover bearing title as above; sample library catalogue slips, verso blank, 1 L; advertisement of the publications of the survey, pp. i-v, verso blank; general title as above, verso blank; special title as above, verso blank; contents, pp. 5-8; letter of transmittal to the director, by F. W. Clark, chief chemist, p. 9, verso blank; preface, pp. 11-12; text, pp. 13-116; index, pp. 117-119. 8°.

CONTENTS OF BULLETIN 74.

•	Page.
Letter of transmittal	
Preface	11
Native elements	13
Gold	13
Silver	14
Platinum	14
- Palladium	14
Соррег	14
Iron, including meteorites	
Lead	20
Aptimopy	20
Salphar	21
Diamond	21
Graphite	22

208 PUBLICATIONS OF THE U. S. GEOLOGICAL SURVEY. [WILL 100.

	Page.
phides, etc	
Sulphides and tellurides of metals of the sulphur and arsenic groups	
Stibnite	
Bismothinite	
Tetradymite	🟛
Nolydenite	33
Salphides, etc., of the iron, gold, and tin groups	31
Argentite	
Galenite	
Altaite	
Bornite	-
Sphalerite or zinc blende	
Chalcocile	
Troilite	
Pyrrhotite	
Schreibersite	••
Pyrito	•
Chalcopyrite	
Barnhardtite	
Marrasite	
Leucopyrite	
Arsenopyrite	
Nagyagite	
Covellite	·- 1
Sulpharsenides, sulphantimonides. etc	- 27
Proustite	. 27
Aikinite	
Tetrahedrite	
pounds of chlorine, etc	
Halito	
	-
Cerargyrite	
Ferrous chloride	
rine compounds	
Fluorite	
Yttrocerite	
gen compounds	- 28
Oxidea	
Caprite	. 28
Melaconite	. 29
Corundum	
Rematite	
	31
Menaccanite	
Spinel	34
Gahnite	
Magnetite	
Chromite	\$5
Cassiterite	35
Uraninite	🖁
Rutile	11
Anatase	-
Brookite	- 57
Pyrolusite	
•	- 38
Braunite.	
Hausmannite	- 38
Diaspore	- 38
Göthite	
Limonite	38
Gummite	- 3
Psilomelane	
Waul.	-
Senarmontito or valentinit	
Bismite.	
Molybdite	
Quartz	
Opal	••

.

IMAN.]

BULLETIN 74.

209

1

	y oxygen compounds-silicates	
	ydrous silicates	
	statito,,,	
Ру	roxen8,	
Sp	odnmene,,,,,,,	
	aphibole	
Sm	aragdite	
۸ı	fvedsonite	
Cr	ocidolite	
Be	ryl	
Ср	rysolite	
Ga	rnet,	
Zir	сов,	
Ve	suvianite	
Er	idote ,	
Ā	lanite	
Zo	site	
Pb	logopite	
Bi	ptite	
M	uscovite	
La	bradorite	
Ar	desite	
	goclase	
A 1	bite	
Ör	boclase	
To	urmaline	
Fi	prolite	
	anite	
	Daz	
	clase	
Ti	anite	
	urolite	
	ous silicates	
	rysocolla	
	lamine	
	le	
	rophyllite	
	Ipnomelane	
	auconite	
	weylito	
	rolite	
	nthite	
	olinite	
	ponite	
	lloysite	
	nite	
	ragonite	
	singerite	
	lageeite	
	rite	
	conite	
	casite	
	nninite	
	ochlorite and chlorite	
-	loritoid	
	llçoxite	
	rgarite	
	dleyito	
	anotil	
	orite	
Ατ	erlite	
At Xa	erlite nthitane ates, columbates	

210 PUBLICATIONS OF THE U. S. GEOLOGICAL SURVEY. (BULL. 100.

,

•

.

•

intalates, columbates—continued.	1
Hatchettolite	•••••
Tantalite	
Columbite	
Yttrotantalite	
Samarskite	
Rutherfordite	
Fergusonite	
Polycrase	
Rogersite	
hosphates, arsenates, etc	
Xenotime	
Apatite	
Pyromorphite	
Monazite	
Vivianite	
Olivenite.	
Pseudomalachite	
Lazulite	
Scorodite	
Wavellite	
Pharmacosiderite	
Dufrenite	
Phosphuranylite	
Autunite	
Niter	
ungstates, molybdates, etc	
Wolframite	
Rhombic tungstate of lime	
Scheelite	
Cuproscheelite	
Stolzite	
ulphates, chromates, etc	
Barite	
Anglesite	
Crocoite	
Melantorite	
Goslarite	
Chalcanthito	
Alunogen	
Misy.	
Montanite	
arlionates	
Calcite	
Dolomite	
Magnesite	
Siderite	
Rhodochrosite	
Cerussite	
Malachito	
Azurite	
Bismutite	
ral coal	
nthraoite	
lituminous coal	
.ignite	
nio compounds	
mber	
psis of minerals and mineral localities by counties	

3,000 copies published, the number required by the law relating to these bulletine. Price, 15 cents.

-

BULLETIN 75.

Cover title: Department of the interior | Bulletin | of the | United States | geological survey | no. 75 | Record of North American geology for 1887 to 1889 | inclusive |

Washington | government printing office | 1891

General title: Department of the interior | Bulletin | of the | United States | geological survey | no. 75 | [Seal of the department of the interior] |

Washington | government printing office | 1891

Special title: United States geological survey | J. W. Powell, director | Record | of | North American geology for 1887 to 1889 inclusive | by | Nelson Horatio Darton | [Survey design] |

Washington | government printing office | 1891

Paper cover bearing title as above; sample library catalogue slips, verso blank, L 1; advertisement of the publications of the survey, pp. i-v, verso blank; general itle as above, verso blank; special title as above, verso blank; letter of transmittal to the director, p. 5, verso blank; introductory, p. 7; key to the subject "efferences, p. 8; list of publications examined, pp. 9-11, verso blank; text, pp. .3-173. 8°.

3,000 copies published, the number required by the law relating to these bulletins. Price, 15 cents.

A documentary edition of bulletins 72-75 in a single volume was issued as follows:

52d congress, | 1st session. | House of representatives. | Mis. doc. | 10.23. | Department of the interior | Bulletins | of the | United States | 5cological survey | nos. 72 to 75 |

Washington | government printing office | 1892

No covers; title as above, verso blank; followed by the four bulletins, without heir covers.

BULLETIN 76.

Cover title: Department of the interior | Bulletin | of the | United tates | geological survey | no. 76 | A dictionary of altitudes in the Finited States | (second edition) |

Washington | government printing office | 1891

General title: Department of the interior | Bulletin | of the | United tates | geological survey | no. 76 | [Seal of the department of the inerior] |

Washington | government printing office | 1891

Special title: United States geological survey | J. W. Powell, director | A | dictionary of altitudes | in | the United States | (second ellition) | compiled by | Henry Gannett | chief topographer | [Survey design] |

Washington | government printing office | 1891

212 PUBLICATIONS OF THE U. S. GEOLOGICAL SURVEY. [DTLL 100.

Paper cover bearing title as above; sample library catalogue slips, verso blank, 1 1.; advertisement of the publications of the survey, pp. i-v, verso blank; general title as above, verso blank; special title as above, verso blank; letter of transmittal to the director, p. 5, verso blank; schedule of authorities, pp. 7-14; abbreviations of names of railroads, pp. 15-19, verso blank; the dictionary, pp. 21-393. 8⁵. Arranged alphabetically by railroad stations. See bulletin no. 5.

3,500 copies published, the 3,000 required by the law relating to these bulletins and 500 copies ordered by the department for gratuitous distribution. These 500 were bound in dark marcon cloth. Price, 25 cents.

BULLETIN 77.

Cover title: Department of the interior | Bulletin | of the | United States | geological survey | no..77 | The Texan Permian and its Mesozoic types of fossils |

Washington | government printing office | 1891

General title: Department of the interior | Bulletin | of the | United. States | geological survey | no. 77 | [Seal of the department of the interior] |

Washington | government printing office | 1891

Special title: United States geological survey | J. W. Powell, director | The Texan Permian | and its | Mesozoic types of fossils | by | Charles A. White | [Survey design] |

Washington | government printing office | 1891

Paper cover bearing title as above; sample library catalogue slips, verso blank, 1 1; advertisement of the publications of the survey, pp. i-v, verso blank; general title as above, verso blank; special title as above, verso blank; contents and illustrations. p. 5, verso blank; letter of transmittal to the director, p. 7, verso blank; synopsis of results, p. 8; text, pp. 9-39, verso blank; half-title "Plates," p. 41, verso blank; descriptions of plates, pp. 44, 46, 48, and 50 (versos), the recto in each case containing the word "Plate" and its number as a half-title; index, p. 51. $8^{>}$ _ Plates I-IV; fig. 1.

CONTENTS OF BULLETIN 77.

		, <u> </u>	_	-
Synopsis of results				
Introduction		•		
Description of species			1	F
General discussion				
	-			

Deer

3,000 copies published, the number required by the law relating to these bulletins. \Leftarrow Price, 10 cents.

BULLETIN 78.

Cover title: Department of the interior | Bulletin | of the | United States | geological survey | no. 78 | Report of work done in the division of chemistry and | physics, mainly during the fiscal year 1889–'90 |

Washington | government printing office | 1891

General title: Department of the interior | Bulletin | of the | Unite States | geological survey | no. 78 | [Seal of the department of the interior] |

Washington | government printing office | 1891

le: United States geological survey | J. W. Powell, dirt of work done | in the | division of chemistry and inly during the | fiscal year 1889-'90 | Frank Wiggles-, chief chemist | [Survey design] |

n | government printing office | 1891

earing title as above; sample library catalogue slips, verso blank, nent of the publications of the survey, pp. i-v, verso blank; general verso blank; special title as above, verso blank; contents, pp. 5-6; . 7, verso blank; preface, p. 9, verso blank; text, pp. 11-129, verso . 131. 8^o. Figs. 1-9.

CONTENTS OF BULLETIN 78.

CONTENTS OF BULLETIN 78.	Page.
the constitution of the natural silicates, by F. W. Clarke and E. A. Schneider.	
roup	
ies	
ations	. 31
lance of the chemical elements, by F. W. Clarke	
of nitrogen in uraninite, and on the composition of uraninite in general; by	
rand	
actory remarks	
samples for analysis	
lysis	
oxamination of nitrogen	
nitrogen	
aninite	
and Saxon uraninite	
nalyses	
aents relating to the nitrogen in uraninite	
eating in air	
eating in carbonic acid gas	
sating in hydrogen	
·····	
om New Almaden, California, by W. H. Melville	
he determination of water in mineral analysis, by Thomas M. Chatard	
titanium, chromium, aluminum, iron, barium and phosphoric acid in rock	
10mas M. Chatard	
tes, by L. G. Eakins	
e from Texas	
rom North Carolina	
Kansas.	
rom Texas	
rom Chili	
· Iowa	
meteorite	
in Cuba, by H. N. Stokes	
tty hydrocarbons.	
ocarbons	
and made for the second second second second second second	
eral resin from Livingston, Montana, by H. N. Stokes	
on the coefficients of thermal expansion of certain rocks, by William Hallock.	
yses	
nde	
nde	
•••••	120

214 PUBLICATIONS OF THE U. S. GEOLOGICAL SURVEY. [BULL 100.

cellaneous analyses—continued.	Pag
Lielenorite?	. 1
Kaolin	1
Picrallumogene	. 1
Brochantito	
Keratophyr from Marblehead neck, Massachusetts	1
Websterite from North Carolina and Maryland	. 1
Feldspars from Minnesota gabbros	. 1
Eruptive rock from Montana	1
Rocks from California	
Sandstone from Arizona	. 1
Limestone from Kansas	1
Five Cherokee limestones	. 1
Ores of iron	1
Ores of manganese	
Two coals from West Virginia	1
Water from Webster grove, Missouri	1
Brass	

3,000 copies published, the number required by the law relating to these bulletins. Price, 15 cents.

BULLETIN 79.

Corer title: Department of the interior | Bulletin | of the | United States | geological survey | no. 79 | A late volcanic eruption in northern California | and its peculiar lava |

Washington | government printing office | 1891

General title: Department of the interior | Bulletin | of the | United States | geological survey | no. 79 | [Seal of the department of the interior | |

Washington | government printing office | 1891

Special fitle: United States geological survey | J. W. Powell, director | A late volcanic eruption | in | northern California | and | its peculiar lava | by | Joseph Silas Diller | [Survey design] |

Washington | government printing office | 1891

Paper cover bearing title as above; sample library catalogue slips, verso blank, 1.; advertisement of the publications of the survey, pp. i-iv, verso blank; generatitle as above, verso blank; special title as above, verso blank; contents, p. 5, versoblank; illustrations, p. 7; synopsis of contents, p. 8; text, pp. 9-33. 8°. Plate-I-XVII; figs. 1-4.

CONTENTS OF BULLETIN 79.

	1 Contraction
Synopsis of contents	
ntroduction	••
Jeneral view of the scene	••
The cinder cone	·· 1
Che ash field	
The lava field	- 40
Ancient lake bed	
listory of the eruption	
Age of the eruption	
'he lava-quartz basalt	
The quartz of the quartz basalt	
Distribution of quartz basalt	-
Distribution of quarter basance	- ev

3,000 copies published, the number required by the law relating to these bulletins. Price, 10 cents. r title: Department of the interior | Bulletin | of the | United | geological survey | no. 80 | Correlation papers—Devonian and uiferous |

hington | government printing office | 1891

ral title: Department of the interior | Bulletin | of the | United | geological survey | no. 80 | [Seal of the department of the r] |

hington | government printing office | 1891

al title: United States geological survey | J. W. Powell, direcprelation papers | Devonian and Carboniferous | by | Henry Williams | [Survey design] |

hington | government printing office | 1891

cover bearing title as above; sample library catalogue slips, verso blank, vertisement of the publications of the survey, pp. i-v, verso blank; general bove, verso blank; special title as above, verso blank; contents, p. 5, verso etter of transmittal to the director by G. K. Gilbert, geologist in charge, ; outline of the paper, pp. 11-12; text, pp. 13-269, verso blank; index, pp. 8° .

CONTENTS OF BULLETIN 80.

· · · · ·
transmittal by Mr. G. K. Gilbort
on. The state of opinion at the beginning of the present century regarding the classi- and naming of geologic formations
The history and development of opinion regarding the classification of rocks in ed States, from the time of William Maclure to the completion of the geological sur- he state of New York (1809-1843)
I. The general application of the nomenclature of the New York system as a of correlation in other parts of the United States (1840-1851)
II. Miscellaneous discussions regarding the correlation of Devonian and Carbonifer- ations in the central part of the United States (1846-1837)
V. The differentiation of the Carboniferous system
71. The conglomorates and lower Carboniferous formations of the Appalachian
II. The Chemung Catskill problem: The history of the discussions concerning the on of the Chemung Catskill formations in the northern part of the Appalachian
'III. The lower Carboniferous or Mississippian series: The development of the ature and classification of the lower Carboniferous formations of the Mississippian
 (1821-1874) X. The Waverly problem: The history of the discussion concerning the correlation Yaverly, Marshall, Goniatite limestone, Kinderhook, and Choteau formations (1838-
•••••••••••••••••••••••••••••••••••••••
C. The Permian problem: Discussions relative to the correlation of the Permian in and Nebraska and other parts of the United States (1858-1886)
I. Devonian and Carboniferous correlations in the western and northern provinces America
II. The Acadian province: The correlations and classifications of the upper Pale- mations in the Acadian province
opies published, the 3,000 required by the law relating to these bulle

ordered by the department for free distribution. Price, 20 cents.

Deee

. .

216 PUBLICATIONS OF THE U. S. GEOLOGICAL SURVEY.

(BULL. 100,

A documentary edition of bulletins 76-80 in a single volume was issued as follows:

52d congress, 1st session. | House of representatives. | Mis. doc. | no. 24. | Department of the interior | Bulletins | of the | United States |

geological survey | nos. 76 to 80 |

Washington | government printing office | 1892

No covers; title as above, verso blank; followed by the five bulletins, without their covers.

1,734 copies, the "usual number" edition, about 600 of which were issued unbound, as just described; the remainder were printed later and bound in sheep as vol. 19 of the "Miscellaneous documents of the house of representatives for the first session of the fifty-second congress."

BULLETIN 81.

Cover title: Department of the interior | Bulletin | of the | United States | geological survey | no. 81 | Correlation papers—Cambrian |

Washington | government printing office | 1891

General title: Department of the interior | Bulletin | of the | United States | geological survey | no. 81 | [Seal of the department of the interior] |

Washington | government printing office | 1891

Special title: United States geological survey | J. W. Powell, director | Correlation papers | Cambrian | by | Charles Doolittle Walcott | [Survey design] |

Washington | government printing office | 1891

Paper cover bearing title as above; sample library catalogue slips, verso blank, 1 l.; advertisement of the publications of the survey, pp. i-v, verso blank; general title as above, verso blank; special title as above, verso blank; contents, pp. 5-9, verso blank; illustrations, p. 11, verso blank; letter of transmittal to the director by G. K. Gilbert, geologist in charge, p. 13, verso blank; outline of the paper, pp. 15-16; text, pp. 17-434; index, pp. 435-447. 8°. Plates I-III; figs. 1-5.

CONTENTS OF BULLETIN 81.

	Page.
Letter of transmittal	. 13
Outline of this paper	15
Chapter I. Introductory	. 17
Literature	19
List of authors and year of publication	
List of papers by dates	22
Chapter II. Historical review of the geologic and paleontologic work	
Atlantic coast province	. 50
Newfoundland	
Nova Scotia	56
New Brunswick and Cape Breton	. 50
Maine	
New Hampshire	
Eastern Massachusetts	. 72
Paleontology	
Newfoundland	
New Brunswick and Cape Breton	
Eastern Massachusetts	
Appalachian province	
Northern Appälachian district	91
Granular quartz	
Red sandrock	

WARMAN.]

Chapter II .- Historical review of the geologic and paleontologic work-continued. Appalachian provinces-continued. Northern Appalachian district-continued. Page. Georgia slates 98 Potsdam sandstone 113 Canadian extension..... 114 Southern Appalachian district 122 New Jersey..... 122 Delaware 123 Pennsylvania..... 124 Maryland..... 133 Virginia 133 North Carolina 138 Теплезее 139 Georgia..... 144 Alabama..... 146 Paleontology 148 Northern Appalachian district 148 Southern Appalachian district 154 New Jersey, etc..... 154 Tennessee 154 Georgia..... 155 Cocky mountain province 155 Utab and Nevada 155 Idaho 161 Montana..... 162 Canadian extension..... 163 Paleontology 165 Terior continental province..... 171 Upper Mississippi area..... 171 Wisconsin 171 Minnesota 181 Towa 187 Lake Superior sandstone 188 Missouri..... 199 Eastern border or Adirondack sub-province 201 Canadian extension..... 207 Western border or Rocky mountain sub-province 209 209 Colorado Wyoming..... 211 Dakota 214 Southwestern sub-province..... 216 Texas..... 216 Arizona 219 Paleontology 221 Upper Mississippi area..... 221 Red sandstone of lake Superior 228 Missouri..... 229 Eastern border or Adirondack sub-province..... 229 Western border or Rocky mountain sub-province 233 Техаз..... 234 Arizona..... 235 bepter III. Nomenclature employed in the description of the formations..... 236 Cambrian..... 237 Taconio 212 Taconian 243 Primordial..... 243 Potsdam 244 St. Croix 245 Madison 245 Mendota..... 245 Tonto..... 245 Hamburg..... 246 Secret canon 246 Katemcy 246 Riley 248

.

218 PUBLICATIONS OF THE U. S. GEOLOGICAL SURVEY. [BUIL 100.

.

	kory
Co	nnasauga
Ma	ntevallo
Ch	pecolocro
Co)6â
Ro	me sandstone
Br	otonian
∆c	adian
St.	John's
	1annian
Ge	orgia
	anular quartz
	1 sandrock
	mal
	ilhowee
	lisner
	же
	sepect
	stern and western sandstone
_	ke Superior sandstone
	tadamic
	or IV. Summary of the present knowledge of the formations
	lantic coast province
	Newfoundland and the adjoining coast of Labrador.
	Northwestern Newfoundland
	Southwestern Newfoundiand
	Eastern and southeastern Newfoundland
	Nova Scotia
	New Brunswick and Cape Breton
	•
	Maine
	New Hampshire
	Eastern Massachusetts
	Résumé
A]	palachian province
	Northern Appalachian district
	Canadian extension
	Southern Appalachian district.
	New Jersey
	Delaware
	Ponnsylvania
	Maryland
	Virginia
	North Carolina
	Терпеввее
	Ococe conglomerate
	Chilhowee sandstone
	Knox sandstone and shale
	Georgia
	Alabama
	Résumé
Ro	cky mountain provinco
	Utah and Nevada
	Idaho
	Montana
	Canadian extension
	Résumé
In	terior continental province
	Upper Mississippi valley
	Canadian extension
	Lake Superior sandstone
	Canadian extension
	Missouri
	Restern border or Adirondack sub-province and its Canadian extension
	Area astion at Potsdam

Inverses.

:

MAN.]

.

۰.

٠

Eastern border or Adirondack sub-province and its Canadian extension-continued.	Pa
Section at Hemmingford	
Section at Keeseville and in Au Sable chasm	
Section at Whitehall	
Section at Saratoga	
Western border or Rocky mountain sub-province	
South Dakota	
Wyoming Colorado	
Sonthwestern sub-province	
Teras	
Arizona	
Résumé	
opsis of the Cambrian group	
Base of Cambrian	
Summit of Cambrian	
Sedimentation of the Cambrian group	
Subdivision of the Cambrian	
aparison with the Cambrian rocks of other countries	
Europe	
Scotland	
Ireland	
China	
India	
Australia	
South America	
r V. Problems for investigation and settlement	
ai problems	
New Scotia	
New Brunswick	
Maine and New Hampshiro.	
Rastern Massachusetts	
New York	
Adirondack sub-province	
Vermont	
Canadian extension	•••
New Jersey	•••
Pennsylvania	
Virginia	
North Carolina	
Tennessee	
Georgia and Alabama	
Utah and Nevada	
Colorado	
Arizona	
Upper Mississippi valley	
Miasouri	
Texas	
blems affecting our knowledge of the Cambrian group as a whole or in large parts	
blems of nomenclature and classification	
The name	
The limit of the group	
r VI. The criteria and principles used by authors in the correlation of the various pa	
osing the group, with observations on some methods of correlation	
torical notes	
America	
Maclure	
Eaton	••••
Bigsby	
Bigsby	••••

Americacontinued.	Pag
Eaton	
Conrad	
Hall	
Emmons	•••••••••••••••••••••••••••••••••••••••
Rogers	
Safford	
Canada	
Logan	
Newfoundland	
Dana	
Mississippi valley	
Hall	
Winchell	
Meek	
Rocky mountains	
Whitney	
Bradley	
Fortieth parallel survey	
Explorations and surveys west of one hundredth meri	dian
Geological surveys of the territories	
U. S. geological survey	
Correlations with European formations	
De Verneuil	
Hall	
Barrande	
Rogers	
Bigsby	
A gassiz	
Matthew	
fethods of correlation	
Superposition	
Organic remains	
Life zones	
Stage of evolution	

426

427

428

428

429

432

432

434

Chapter VI.-The criteria and principles used by authors, etc.-continued. Historic

3,500 copies published, the 3,000 required by the law relating to these bulletins, and 500 extras ordered by the department for free distribution. Price, 25 cents.

Life history.....

Contemporaneity and homotaxis Percentage of species.....

Homogeny

Topographic features

Lithologic character

Unconformity

Miscellaneous

BULLETIN 82.

Cover title: Department of the interior | Bulletin | of the | United States | geological survey | no. 82 | Correlation papers-Cretaceous | Washington | government printing office | 1891

General title: Department of the interior | Bulletin | of the | United States | geological survey | no. 82 | [Seal of the department of the interior] |

Washington | government printing office | 1891

Special title: United States geological survey | J. W. Powell, director (Correlation papers | Cretaceous | by | Charles A. White | [Survey design] |

Washington | government printing office | 1891

WARMAN.]

Paper cover bearing title as above; sample library catalogue slips, verso blank, 1 l.; advertisement of the publications of the survey, pp. i-v, verso blank; general title as above, verso blank; special title as above, verso blank; contents, pp. 5-6; illustrations, p. 7, verso blank; letter of transmittel to the director by G. K. Gilbert, geologist in charge, pp. 9-10; outline of the paper, pp. 11-12; preface, pp. 13-14; text, pp. 15-268; index, pp. 269-273. 8°. Plates I-III; figs. 1-7.

CONTENTS OF BULLETIN 82.

Letter of transmittal	1
Outline of this paper	
Preface	
Introduction.	
Scope	
Taxonomy and the criteria of correlation	
The literature of the North American Cretaceous.	
List of publications consulted	
Historical sketch.	
Discussion of the formation by regions.	
Explanation of terms and methods	
Atlantic border region	
New Jersey	
The non-marine division	
The marine division	
Staten island and Long island	
Martha's vineyard.	
Pennsylvania and Delaware	
Maryland and District of Columbia	
Virginia	
North Carolina	
South Carolina	
Concluding remarks on the Atlantic border region	
Gulf border region	
Texan region	
North Mexican region	
Great interior area	
South interior region	
North interior region	
The lower Cretaceous	
The upper Cretaceous	
Pacific border region.	
The lower Cretaceons	
The upper Cretaceous	
- the regional districts	
Destan and texanomy illustrated by tables	
Lation and taxonomy, illustrated by tables	••••
Potomac horizon	• • • •
Comanche horizon	
Rootanie horizon	
Shasta horizon	
Dakota horizon.	
Maritime and interior horizon	
Colorado aubhorizon	
Montana subhorizon	
Laramie horizon	
Chico-Téjon horizon	· • • ·
* At displacements of and volcanic material in the North American Cretaceous	
Cupinor of and the second of t	
Theo. Tejon Borizon	

3,500 copies published, the 3,000 required by the law relating to these bulletins, . and 500 extras ordered by the department for free distribution. Price, 20 cents. A documentary edition of bulletins 81-82, together, was issued as follows:

222 PUBLICATIONS OF THE U. S. GEOLOGICAL SURVEY.

[BULL. 100.

52d congress, | 1st session. | House of representatives. | Mis. doc. | no. 25. | Department of the interior | Bulletins | of the | United States | geological survey | nos. 81 and 82 |

Washington | government printing office | 1892

No cover; title as above, verso blank; followed by the two bulletins, without their covers.

1,734 copies, the "usual number" edition, about 600 of which were issued unbound, as just described; the remainder were printed later and bound in sheep as a portion of vol. 20 of the "Miscellaneous documents of the house of representatives for the first session of the fifty-second congress."

BULLETIN 83.

Cover title: Department of the interior | Bulletin | of the | United States | geological survey | no. 83 | Correlation papers—Eocene. |

Washington | government printing office | 1891

General title: Department of the interior | Bulletin | of the | United States | geological survey | no. 83 | [Seal of the department of the interior] |

Washington | government printing office | 1891

Special title: United States geological survey | J.W. Powell, director | Correlation papers | Eocene | by | William Bullock Clark | [Survey design] |

Washington | government printing office | 1891.

Paper cover bearing title as above; sample library catalogue slips, verso blank, 1 1.; advertisement of the publications of the survey, pp. i-v, verso blank; general title as above, verso blank; special title as above, verso blank; contents, pp. 5-6; illustrations, p. 7, verso blank; letter of transmittal to the director by G. K. Gilbert, geologist in charge, pp. 9-10; outline of the paper, pp. 11-12; preface, p. 13, verso blank; text, pp. 15-146; explanation of the map, p. 147; bibliography, pp. 148-159, verso blank; index, pp. 161-173. 8°. Plates I and II. The plate which bears the number I is placed at p. 146 and is listed as "Plate II," while the plate which bears the number II is placed at p. 60 and is listed as "Plate I."

CONTENTS OF BULLETIN 83.

		1'age.
•	Letter of transmittal	. 9
	Outline of this paper	. 11
	Preface	. 13
	Introduction	. 15
	Atlantic and Gulf coast region	. 17
	Preliminary remarks	. 17
	Historical sketch	
	General boundaries	
	Stratigraphical and paleontological characteristics	
	Goneral remarks	
	New Jersey	
	Delaware	
	Maryland	
	Virginia	
•	North Carolina	
	South Carolina	. 50
	Georgia	. 54
	Florida	. 55
	Alabama	. 57

WARMAN.]

	igraphical and paleontological characteristics—continued.
	Lississippi
1	Cennessee
	Kentucky
	llinois
	Lissonri
	Arkansas
I	ouisiana
1	Cexas
	elation of deposits
	New Jersey
3	Maryland
	Virginia
	North Carolina
	South Carolina
	Jeorgia
_	Florida
-	Alab a ma
	Lisaissippi
	dississippi embayment
	couisiana
	Coxas
3	Cabular representation of the geological range of the Eccene in the Atlantic and Gul
_	coast region
	isional division into provinces
	New Jersey province
	faryland Virginia province
	Carolina Georgia province
	Julf province
	parisons with European deposits
	eudix
1	Che Brandon formation Vermont
	Pennsylvania
Dealfa	Georgia
	minary romarks
	orical sketch
	igraphical and paleontological characteristics
	Reion group
	Puget group
	inds for the reference of the Tejon and Puget groups to the Eccene
	region
	minary remarks
	orical sketch
	igraphical and paleontological characteristics
	Jeneral remarks
G	Laramie group
G	
G	φ -
G	Fort Union beds
G	Fort Union beds Bear river estuary beds
G	Fort Union beds Bear river estuary beds Arapahe beds
G	Fort Union beds Bear river estuary beds Arapahe beds Denver beds
G	Fort Union beds Bear river estuary beds Arapahe beds Denver beds Middle park beds
G	Fort Union beds. Bear river estuary beds Arapalse beds. Denver beds Middle park beds Puerco beds
G	Fort Union beds. Bear river estuary beds
G	Fort Union beds Bear river estnary beds Arapalso beds Denver beds Middle park beds Puerco beds Wasstch group Green river group
G	Fort Union beds. Bear river estuary beds Arapalse beds. Denver beds Middle park beds Puerco beds. Wasatch group. Green river group Wind river group
G	Fort Union beds. Bear river estuary beds. Arapalle beds. Denver beds. Middle park beds. Puerco beds. Wasstch group. Green river group. Mindti beds.
G	Fort Union beds. Bear river estuary beds. Arapabe beds. Denver beds. Middle park beds. Puerco beds. Wasatch group. Green river group Wind river group Manti beds.
	Fort Union beds. Bear river estuary beds Arapalse beds. Denver beds Middle park beds Puerco beds. Wasatch group. Green river group Wind river group Manti beds. Amyson beds. Bridger group.
	Fort Union beds. Bear river estuary beds Arapalse beds Denver beds Middle park beds Puerco beds Wasatch group. Green river group Wind river group Manti beds Amyson beds. Bridger group. Huerfano beds.

•

.

224 PUBLICATIONS OF THE U. S. GEOLOGICAL SURVEY. (BUIL 100.

	Page.
Bibliography	148
Atlantic and Gulf coast region	148
Pacific coast region	155
Interior region	156
Index	161

3,500 copies published, the 3,000 required by the law relating to these bulletins, and 500 extras ordered by the department for free distribution. Price, 15 cents.

A documentary edition of bulletin 83 was issued as follows:

52d congress. | 1st session. | House of representatives. | Mis. doc. | no. 336. | Department of the interior | Bulletins | of the | United States | geological survey | no. 83 |

Washington | government printing office | 1892

Outer title as above on white paper, verso blank; catalogue slips, advertisement, special title, contents, illustrations, letter of transmittal, outline of paper, preface, text, bibliography, index, and plates as in the other edition.

1,734 copies, the "usual number" edition, about 600 of which were issued unbound, as just described; the remainder were printed later and bound in sheep as a portion of vol. 20 of the "Miscellaneous documents of the house of representatives for the first session of the fifty-second congress."

BULLETIN 84.

Cover title: Department of the interior | Bulletin | of the | United States | geological survey | ño. 84 | Correlation papers-Neocene |

Washington | government printing office | 1892

General title: Department of the interior | Bulletin | of the | United States | geological survey | no. 84 | [Seal of the department of the interior] |

Washington | government printing office | 1892

Special title: United States geological survey | J. W. Powell, director | Correlation papers | Neocene | by | William Healey Dall | and | Gilbert Dennison Harris | [Survey design] |

Washington | government printing office | 1892

Paper cover bearing title as above; errata slip; sample library catalogue slips, verso blank, 1 l.; advertisement of the publications of the survey, pp. i-v, verso blank; general title as above, verso blank; special title as above, verso blank; contents, pp. 5-8; illustrations, pp. 9-10; letter of transmittal to the director by G. K. Gilbert, geologist in charge, pp. 11-12; outline of paper, p. 13, verso blank; introduction, pp. 15-17; text, pp. 18-338; index, pp. 339-349. 8°. Plates I-III; figs. 1-43.

CONTENTS OF BULLETIN 84.

	rage.
Letter of transmittal, by G. K. Gilbert.	. 11
Outline of this paper	. 13
Introduction	. 15
Chapter I. General considerations	. 18
Early classification of American Conozoic bods	. 18
Boundaries of the subdivisions of the Cenozoic	. 20
Eocene	. 20
Miocene	. 21
Plioceno	. 22
Geographic provinces of American Neocene	22
Principles of classification	. 23

Dom

WARMAR.]

BULLETIN 84.

Chapter I. General considerations-continued.	
Geographic provinces of American Neocone—continued.	Page.
Table of zones with census of fauna	
Conclusions from the table	. 27
Difficulties in correlating faunas	
Conclusions .	
Chapter II Summary of our knowledge of the Neocene of the Atlantic and Gulf coasts of the	
United States, considered by states	. 32
Submarine strata off Newfoundland and southward to cape Cod	
Maino	
New Hampshire	
Vermont	
Rhode Island	
Massachusetts.	
Mainland Deposits on the islands off the mainland	
Nantucket.	
Marthas vineyard	
Naushon	
New York	
Long island	
New Jersey	
The Miocene marls	
Cenozoic sands	
Pennsylvania	
Delaware	
Maryland	
Eastern-shore Miocene.	. 49
Western shore Miocene	
Post. Miocene deposits	. 55
Virginia	. 55
River soctions	
General considerations	65
Pliocene rocks	
Lafayette formation	. 66
North Carolina	. 68
Miocene rooks	
Pliocene rocks	. 74
Bouth Carolina	74
Neocene marls	
Pliocene rocks	. 80
Georgia	. 81
Miocene rocks	. 81 . 84
Pliocene rocks	. 85
Florida Introductory	. 85
Topography of the Florida peninsula	. 86
Origin, character and decay of rocks	. 87
Profiles from lines of railway levels	. 89
Central lake region	93
Northwestern Florida	. 95
Southweatern Florida	. 95
Eastern coast of Florida.	. 97
Perezonal formations	. 98
The Provelades	. 99
The Keys	. 101
Stratigraphy of Florida	. 101
Kocene rocks	. 101
Migene rocka	. 105
General distribution of the Floridian Miocene	. 126
Plicene deposifs	. 127
Phosphatic denosits	. 134
Marine Pliocene beds	. 140
Pleistopene and recent deposits	. 149
Recent rock formation	. 152

Bull. 100-----15

.

.

226 PUBLICATIONS OF THE U. S. GEOLOGICAL SURVEY. (BULL 100.

Stratigraphy of Florida—continued.	Page.
Scheme of the Floridian Cenozoic rocks	157
Thickness and dip of the strata	
Alabania.	
(irand gulf group	
Lafayette formation	
Mississippi	
Grand gulf group Lafayette formation	
Louisiana.	
Grand gulf group	
Lafavette formation	
Tennessee	
Lagrange group	
Kentucky	
Lagrange group	
Illinois	
Missouri	
Техан	· ·
Grand gulf group	
Lake beds of the interior	
apter III. General considerations on the later Atlantic Tertiaries	
Correlation of American and exotic Neocene	
Classification by Lyell and Deshayes	
Growth of the continental border	· ·
The Eccene island of Florida	
The great Carolina ridge	
Warm and cold water Miocene	
Grand gulf perezone	•••
Lafayette perezone	
Pliocene deposits	
Table showing the vertical range of the Neocene formations of the Atlantic const	
apter IV. Summary of our knowledge of the Neocene of the Pacific coast of the Un	
States and Canada, considered by states	
California	
The Great valley of California	
The Livermore valle.	
Stratigraphy. Coast ranges	
Division north of the Golden gate	
Division south of the Golden gate	
The Sierra nevada	
The auriferous gravels Human remains in the auriferous gravels	
Oregon	
Pacific border	
Columbia river	
Willamette river	²
Washington	
Pacific border	
Central basin	
British Columbia	3
Neocene of the coast	
Neocene of the region east from the Coast ranges	
Alaska	
General notes on the rocks	
Miocene of the Kenai group	;
Lignitic beds of the Alcutian islands	1
Cape Beaufort coal-measures	
Correlation of the Kenai series	
Cape Beaufort coal-measures Correlation of the Kenai series Miocene of the Astoria group Table showing distribution of the fauna of the Astoria group	

•

•

Chapter II. Summary of our knowledge of the Neocene of the Atlantic and Gulf coasts of the United States, etc.-continued.

•

٠

•

.

.

.

timued. Pa of marine origin Ground ice formation Kowak clays. in of the ice and clay formations. phenomena the map	ummary of our knowledge of the Neocene of the Pacific coast of the United	
of marine origin	continued.	D.
of marine origin		I. N
Ground ice formation. Kowak clays. In of the ice and clay formations. phenomena the map. ne real considerations on the Cenozoic epoch on the Pacific coast of North America regon, and Washington. mbia ting conditions existing during Cenozoic time in regard to changes of level and me of volcanic emissions on the northwest coast. mmary of our knowledge of the supposed Neocene of the interior region of the considered by states. Iter Tertifices hake beds. group. group. group. k group. k group. s of White and Niobrara rivers. k group. Supposed. k and White river groups. beds. ter refer group. k tory. k and White river groups. beds. ter creck group. t gro		
Kowak clays		
<pre>ibution of fossil vertebrates</pre>		
n of the ice and clay formations. phenomena the map. ne		
phenomena the map		
the map. me. rel considerations on the Cenozoic epoch on the Pacific coast of North America regon, and Washington ubia ting conditions existing during Cenozoic time in regard to changes of level and me of volcanic emissions on the northwest coast ity of the vertical range of the Neocene formations of the Pacific coast mmary of our knowledge of the supposed Neocene of the interior region of the considered by states ter Tertiaries lake beds a. ver group k group Equues beds ory terptives ter Piloreno considered program t group t		
ne		
eral considerations on the Cenozoic epoch on the Pacific coast of North America regon, and Washington mbia		
mbia ting conditions existing during Cenoxole time in regard to changes of level and meco of volcanic emissions on the northwest coast. ug the vertical range of the Neuceno formations of the Pacific coast. mmary of our knowledge of the supposed Neocene of the interior region of the considered by states. iter Tertiaries lake beds group group group a of White and Niobrars rivers. k group equation beds ogy tory tory conglomerate group tory a of White and Niobrars rivers. k group eruptives tory cory eruptives tory eruptives ter Plioceno group t group group eruptives ter Plioceno group group group group group group group group group	eral considerations on the Cenozoic epoch on the Pacific coast of North America	
ting conditions existing during Cenozoic time in regard to changes of level and moco of volcanic emissions on the northwest coast	Dregon, and Washington	
ting conditions existing during Cenozoic time in regard to changes of level and mee of volcanic emissions on the northwest coast		
nec of volcanic emissions on the northwest coast		
considered by states	ing the vertical range of the Neocene formations of the Pacific coast	
tter Tertiaries lake beds group group lake beds a	unimary of our knowledge of the supposed Neocene of the interior region of the	
<pre>ter Tertiaries</pre>	, considered by states	
lake beds group group lake beds a. ver bods a. ver group k group a of White and Niobrara rivers k group Equus beds ogy tory		
group group group lake beds a	ater Tertiaries	
group group group lake beds a	lake beda	
group lake beds a		
lake beds a. ver bods a. ver group k group s of White and Niobrara rivers k group Equus beds ogy tory k and White river groups beds nt creek group eruptives ter Plioreno z conglomerate ver group z group map	group	
lake beds a. ver bods a. ver group k group k group Equus beds ogy tory k and White river groups beds nt creek group eruptives ter Pliorene z conglomerate ver group t group z conglomerate group group z group z group z onglomerate map	group	
a		
<pre>ver bods. a. ver group. k group. s of White and Niobrara rivers. k group. Equus beds. ogy. tory. k and White river groups. beds. nt creek group. eruptives. ter Plioreno. g conglomerate. ver group. t group. t group. g to vertical range of the Neocene formations of the interior region</pre>	lake beds	
a	ta	
ver group k group s of White and Niobrara rivers k group Equus beds ogy tory k and White river groups beds nt creek group eruptives ter Plioreno z conglomerate ver group group z group g conglomerate ver group z group <	iver bods	
k group s of White and Niobrara rivers k group Equus beds ogy tory k and White river groups beds nt creek group eruptives ter Pliorene g conglomerate ver group t group g conglomerate t group t group	a	
s of White and Niobrara rivers k group Equus beds ogy tory k and White river groups beds nt creek group eruptives ter Plioreno g conglomerate ver group t group t group g to vertical range of the Neocene formations of the interior region	iver group	
s of White and Niobrara rivers k group Equus beds ogy tory k and White river groups beds nt creek group eruptives ter Plioreno g conglomerate rer group t group t group g to vertical range of the Neocene formations of the interior region	k group	
k group Equus beds ogy tory k and White river groups beds nt creek group eruptives ter Plioreno z conglomerate ver group t group g conglomerate regroup g conglomerate t group g conglomerate t group g conglomerate t group	······	
Equus beds	es of White and Niobrara rivers	
orgy	k group	
orgy	Equus beds	
k and White river groups. beds		
tory		
k and White river groups. beds	•	
k and White river groups. beds. nt creek group		
k and White river groups		
beds		
nt creek group		
eruptives		
eruptives ter Plioreno		
ter Pliorene		
z conglomerate	•	
t group g conglomerate		
t group g conglomerate		
t group		
g conglomerate gronp t gronp g the vertical range of the Neocene formations of the interior region map		
group t group g the vertical range of the Neocene formations of the interior region map	•	
group t group g the vertical range of the Newcene formations of the interior region map		
t group		
g the vertical range of the Neocene formations of the interior region		
map		
t of names applied to Cenozoic beds and formations of the United States ex-	map	•
	st of names applied to Cenozoic beds and formations of the United States, ex-	
	1ramie	

es published, the 3,000 required by the law relating to these bulletius ras ordered by the department for free distribution. [•]Price, 25 cents. riting the documentary edition of bulletin 84 and of subsequent ones has ed.

BULLETIN 85.

Corer title: Department of the interior | Bulletin | of the | United States | geological survey | no. 85 | Correlation papers—the Newark system |

Washington | government printing office | 1892

General title: Department of the interior | Bulletin | of the | United States | geological survey | no. 85 | [Seal of the department of the interior] |

Washington | government printing office | 1892

Special title: United States geological survey | J. W. Powell, director | Correlation papers | the Newark system | by | Israel Cook Russell | [Survey design] |

Washington | government printing office | 1892

Paper cover bearing title as above; sample library catalogue slips, verso blank, 1 l.; advertisement of the publications of the survey, pp. i-v, verso blank; general title as above, verso blank; special title as above, verso blank; contents, pp. 5-7, verso blank; illustrations, p. 9, verso blank; letter of transmittal to the director by G. K. Gilbert, geologist in charge, pp. 11-12; outline of paper, pp. 13-14; text, pp. 15-132; index to the literature of the Newark system, pp. 133-339, verso blank; index to volume, pp. 341-344. 8°. Plates I-XIII; figs. 1-4.

CONTENTS OF BULLETIN 85.

- · · · · ·	Page
Letter of transmittal	- 1
Outline of this paper	
Chapter I. Nomenclature	
Table of names and correlations	
Chapter II. Area occupied by the Newark system	
Acadian area	
Connecticut valley area	
Southbury area	
New York-Virginia area	
Barboursville area	
Scottsville area	
Danville area	3
Dan river area	2
Taylorsville area	2
Richmond area	2
Farmville area	21
Deep river area	21
Wadesboro area	23
Summary—areas of distribution	24
Chapter III. Presence or absence of Newark rocks on Prince Edward island	25
Historical	25
Discussion of the evidence	27
Planta	28
Animals	30
Other indications of geological position	30
Conclusions	31
hapter IV. Lithology and stratigraphy	32
Conglomerates and browcias	32
Sandstones, shales, and slates	35
Limestones	35
Coel	36
Quality of coal	36
Natural coke	37
Richmond area	38



WARMAN.]

.

.

Chapter IV. Lithology and stratigraphy-continued.	
Coal-continued.	Page.
Farmville area	40
Deep river area	(1
Dan river area	42
Commercial development	42
Thickness of the Newark rocks	43
Chapter V. Conditions of deposition	45
Physical conditions	45
Previous interpretations	45
Climatic conditions	46 47
Glacial hypothesis	47
Preservation of glacial records.	49
Weight of the evidence of glaciation	50
Indications of a mild climate	53
Conclusions	53
Résumé	53
Chapter VI. Life records	54
Mammals	54
Batrachians and reptiles	54
Fishes	56
Insects	58
Crustaceans	59
Mollusks	60
Footprints	61
Plants.	62
Chapter VII. Associated igneous rocks	66
Mineralogical composition	66
Chemical composition	68
Characteristics of trap dikes	. 69
Characteristics of trap sheets Geographical distribution	69 70
Trap dikes outside the Newark areas	70
Trap rocks of the Acadian area	72
Trap rocks of the Connecticut valley area	73
Trap rocks of the New York-Virginia area	74
Trap rocks of the Newark areas south of the New York Virginia area	76
Summary respecting the distribution and age of the trap rocks	76
Chapter VIII. Deformation	78
Introduction	78
Structure of the Acadian area	80
Structure of the Connecticut valley area	80
Structure of the Southbury area	81
Structure of the New York-Virginia area	83
Structure of the Barboursville, Scottsville, Danville, and Dan river areas	85
Structure of the Farmville area	88
Structure of the Richmond area Previous observations	89
Personal observations	89 90
Section along the James river.	90
West border of the area	91
East border of the area	92
Failures in mining due to geological structure	93
Absence of all and gas	94
Structure of the Deep river area	94
Structure of the Wadesboro area	95
Sammary	97
Origin of fault structure	98
Chapter IX. Former extent.	101
The local basin hypothesis stated	101
The broad-terrane hypothesis stated	103
Evidence favoring the local-basin hypothesis	104
Evidence favoring the broad-terrane hypothesis	104
Objections to the broad-terrane hypothesis.	106 107
	101

.

.

-

230 PUBLICATIONS OF THE U. S. GEOLOGICAL SURVEY. [BULL 100.

	Page.
Chapter X. Correlation	108
General principles	108
Physical phenomena as a basis of correlation	108
Superposition	108
Contained fragments	108
Relation to systems of folds, faults, and dikes	108
Relation to uncomformities	108
Relation to glaciation	109
Lithological similarity	109
Summary concerning physical phenomena	110
Chemical phenomena considered	110
Life records as a basis of correlation	110
Imperfections of the geological record	111
Imperfections of our knowledge of the geological record	111
Influence of distribution on the life records	
The life record continuous	113
The European standard	113
Principles on which widely separated terranes may be correlated	116
Manner in which American terranes have been correlated	118
Correlation of the Newark system	120
Relation to terranes in the western part of the United States	121
Relation to European terranes	122
Testimony of the vertebrates	
Testimony of the crustaceans	125
Testimony of the plants	
Summary	129
Relation of terranes in Asia and Central America	131
Literature of the Newark system	133

3,500 copies published, the 3,000 required by the law relating to these bulletins and 500 extras ordered by the department for free distribution. Price, 25 cents.

BULLETIN 86.

Cover title: Department of the interior | Bulletin | of the | United States | geological survey | no. 86 | Correlation papers—Archean and Algonkian |

Washington | government printing office | 1892

General title: Department of the interior | Bulletin | of the | United States | geological survey | no. 86 | [Seal of the department of the interior] |

Washington | government printing office | 1892

Special title: United States geological survey | J. W. Powell, director | Correlation papers | Archean and Algonkian | by | Charles Richard Van Hise | [Survey design] |

Washington | government printing office | 1892

Paper cover bearing title as above; sample library catalogue slips, verso blank, 11.; advertisement of survey publications, pp. i-v, verso blank; general title as above, verso blank; special title as above, verso blank; contents, pp. 5-8; illustrations, p. 9, verso blank; letter of transmittal to the director by G. K. Gilbert, geologist in charge, pp. 11-12; outline of the paper, pp. 13-14; preface, pp. 15-18; introduction, pp. 19-22; text, pp. 23-529, verso blank; index, pp. 531-549. 8°. Plates I-XII.

CONTENTS OF BULLETIN 86.

	rage.
Letter of transmittal	. 11
Outline of this paper	
Preface	

WARMAN.]

BULLETIN 86.

	Page.
Introduction	
Chapter I. The original Laurentian and Huronian areas	23
Section I. Eastern Untario and western Quebec	23
Literature	
Summary of realits	
Section II. From north channel of lake Huron to lake Temiscaming	
Literature	
Summary of results	•••
Notes.,	48
CB spier II. Lake Superior region	
Section 1. Work of the official geologists of the Canadian survey and associates	
Section II. Work of the early United States geologists and associates	72
Section III. Work of the Michigan geologists and associates	88
Section IV. Work of the Wisconsin geologists and associates	
Section V. Work of the Minnesota geologists and associates	
Section VI. Work of the later United States geologists and associates	
Section VII. Summary of results	
Lake Superior sandstone	
The character of the Kewcenaw series	
Relations of Koweenaw and underlying series	
General succession according to different writers	
Lithological characters of Azoic, Laurentian, Huronian, etc	
Origin of the iron ores	
The basic eruptives and stratigraphy	
Unconformity at base of clastic series	174
Unconformity within clastic series	179
Correlation; general considerations	
Equivalents of the original Huronian series	
Equivalents of the Sioux quartzites, St. Louis slates, etc	
Succession and equivalents of the Penokee and Animikie districts series	
Succession and equivalents of the Margnette district series	
Succession and equivalents of the Monominee and Felch mountain districts series	
Equivalents of the Black river falls series.	
Succession and equivalents of western Ontario and northeastern Minnesota series	
Nomenclature	
Lake Superior basin	
Conclusion	
Notes.	
Chapter III. The great northern area	209
Section I. The region about Hudson bay	209
Literature	209
Summary of results	212
Section II. Northern Canada	213
Literature	
Summary of results from Dawson	
Section III. The lower St. Lawrence river and westward to lakes St. John and Misstassin	
Literature.	-
Sammary of results	
Notes	
Chapter IV. Eastern Canada and Newfoundland	-
Section I. The eastern townships	
Literature	
Summary of results	
Section II. Gaspé peninsula	
Literature	227
Section III. Central New Brunswick	227
Literature	227
Snmmary of results	229
Section IV. Southern New Brauswick	
Literature	
Summary of results	
Section V. Nova Scotia and Cape Breton	
Literature	
Summary of results	411

231

232 PUBLICATIONS OF THE U. S. GEOLOGICAL SURVEY. [BURLEL 100.

•

.

-

-

Chapter IV. Eastern Canada and Newfoundland- continued. Section VI. Newfoundland	
Literature	
Summary of results	
Notes	
Chapter V. Isolated areas of the Mississippi valley	
Section I. The Black hills	
Literature	
Summary of results	
Section II. Missouri	
Literature	
Summary of results	
Section III. Texas	
Literature	
Summary of results	· · · · · · · · · · · · · · · · ·
Notes	
Chapter VI. The Cordilleras	
Section I. Laramie, Medicine bow, and Park ranges in southern Wyoming	
Literature	
Summary of results	
Section II. Central and western Wyoming	
Literature of the Big horn mountains	
Literature of the Rattleenake mountains	
Literature of the Sweetwater and adjacent mountains	
Literature of the Wind river mountains	
Literature of the Gros ventre and Wyoming ranges	
Literature of the Teton range	
Summary of results	
Section III. Central and southwestern Montana, with adjacent parts of	_
	• •
Idabo	
Summary of results.	
Section IV. Utah and southeastern Nevada	
Literature of the Uinta mountains	
Literature of the Wasatch mountains	
Literature of the Promontory ridge, Fremont island and Antelope island	
Literature of the Oquirrh mountains	
Literature of the Aqui mountains	
Literature of the Raft river range	
Literature of southern Utah and southeastern Nevads	
Summary of results	· · · · · · · · · · · · · · · · · · ·
Section V. Nevada. north of parallel 39° 30'	
Literature	
Summary G results	· · · · · · · · · · · · · · · · · -
Section VI. Colorado and northern New Mexico	
Literature of the Front range, north and east of the Arkansas	
Literature of the West and Sangre de Cristo mountains	
Literature of the Front range of southern Colorado and northern New M	
Literature of the Park range	
Literature of the Sawatch mountains	· · · · · · · · · · · · · · · · · · ·
Literature of the Elk monntains	
Literature of the Grand and Gunnison rivers	
Literature of the Quartzite mountains.	
•	
Literature of the La Plata mountains	
Summary of results	
Section VII. Arizona and western New Mexico	
Literature	
Summary of results	
Section VIII. California, Washington, and British Columbia	•••••
Literature of California, with adjacent parts of Nevada and Arizona	•••••
Literature of Washington	
Literature of British Columbia	
Summary of results	

.

RMAN.]

BULLETIN 86.

Page. pter VII. Eastern United States..... 348 Section I. The New England states 348 Literature of Maine 348 Literature of New Hampshire 350 Literature of Vermont..... 355 Literature of Massachusetts..... 361 Literature of Rhode Island 377 Literature of Connecticut..... 377 General literature 379 Summary of results 882 Section II. The middle Atlantic states 386 Literature of New York..... 386 399 Literature of New Jersey..... Literature of Pennsylvania..... 404 Literature of Maryland..... 410 Literature of Delaware..... 412 General literature..... 413 Summary of results.... 413 Section III. The southern Atlantic states 416 Literature of the Virginias..... 416 Literature of North Carolina..... 418 Literature of Tennessee 422 Literature of South Carolina..... 423 Literature of Georgia..... 425 Literature of Alabama..... 426 General literature..... 427 Summary of results 427 Notes 429 pter VIII. General successions and discussions of principles..... 440 Section.I. Literature 440 Section II. General discussion -470 Names applied to pre-Cambrian rocks..... 470 The character of the Archean 475 Origin of the Archean 478 Delimitations of Archean..... 484 Stratigraphy of Archean 487 Necessity for a group between Cambrian and Archean 491 Delimitations of the Algonkian..... 493 Difficulties in Algonkian stratigraphy..... 496 The original Laurentian and associated areas..... 407 The original Huronian 498 Lake Superior region 400 The region about Hudson bay 500 Other regions of northern Canada 501 The eastern townships 501 Southern New Brunswick 502 Nova Scotia and Cape Breton..... 502 Newfoundland 503 The Black hills..... 503 Missouri 504 Texas..... 504 Medicine bow range 504 Southwestern Montana 504 The Uinta mountains..... 505 The Wasatch mountains..... 505 Promontory ridge, Antelope and Fremont islands 506 The Aqui moustains..... 506 Schell creek, Egan, Pogonip or White pine, and Piñon ranges..... 504 Front range of Colorado..... 506 The Quartzite mountains 507 Grand canyon of the Colorado 507 British Columbia 507 The Adirondscks..... 508 Other Algonkian areas..... 503

Chapter VIII. General successions and discussions of principles-continued.	
Section II. General discussion—continued.	Page
Subdivisions of Algonkian	. 50
Comparison with other classifications	. 50
Principles applicable to Algonkian stratigraphy	. 51
Results in America and Europe compared	. 52
Notes	. 52
Index	. 53

3,000 copies published, the number required by the law relating to these bulletins. Price, 25 cents.

Nos. 87, 88, and 89 of the series of bulletins were assigned to certain correlation essays, but the essays have not yet been submitted for publication.

BULLETIN 90.

Cover title: Department of the interior | Bulletin | of the | United States | geological survey | no. 90 | Report of work done in the division of chemistry and | physics, mainly during the fiscal year 1890– '91 |

Washington | government printing office | 1892

General title: Department of the interior | Bulletin | of the | United States | geological survey | no. 90 | [Seal of the department of the interior] |

Washington | government printing office | 1892

Special title: United States geological survey | J. W. Powell, director | Report of work done | in the | division of chemistry and physics | mainly during the | fiscal year 1890-'91 | Frank Wigglesworth Clarke, chief chemist | [Survey design] |

Washington | government printing office | 1892

Paper cover bearing title as above; sample library catalogue slips, verso blank, 1 1.; advertisement of the publications of the survey, pp. i-v, verso blank; general title as above, verso blank; special title as above, verso blank; contents, p. 5, verso blank; illustrations, p. 7, verso blank; letter of transmittal, p. 9, verso blank; text, pp. 11-75, verso blank; index, p. 77. 8°. Figs. 1-3.

CONTENTS OF BULLETIN 90.

F	age.
On the constitution of certain micas, vermiculites, and chlorites. By F. W. Clarke and E. A. Schneider.	n
New analyses of uraninite. By W. F. Hillebrand	22
On the isomorphism and composition of thorium and uranous sulphates	28
I. Chemical discussion. By W. F. Hillebrand.	28
II. Crystallographic discussion. By W. H. Melville	31
Powellite-calcium molybdate: a new mineral species. By W. H. Melville	- 34
Mineralogical notes. By W. H. Melville	38
Natrolite from Magnet covo, Arkansas	38
Tourmaline from Nevada county, California	29
Spessartite garnet from Llano county, Texas	39
Bismuthinite from Sinaloa, Mexico	40
New analyses of astrophyllite and tscheffkinite. By L. G. Eakins	41
Two new meteorites. By L. G. Fakins	45
I. Meteoric iron from Pulaski county, Virginia	4
II. Stone from Washington county, Kansas	4
On the action of phosphorus oxychloride on the others and chlorhydrines of silicic acid. By II. N. Stokes	4
On the colloidal sulphides of gold. By E. A. Schneider	l l

BULLETINS 90 AND 91.

	Page.
Miscellaneous analyses	62
Three minerals from Colorado	62
Yellow smithsonite from Arkansas	62
Rocks and clays from the zinc region of Missouri and Kansas	63
Two feldspars	
Six sandstones	65
Seven marbles and dolomites	66
Nine rocks from Maryland	66
Eruptive rock from Kentucky	
Four granites from Missouri	
Three rocks from Minnesota	
Rocks from Colorado	
Rocks from Montana	
Rocks from Arizona	
Rocks from Eureks. Nevada	
Rocks from California	
Sinter from Queensland	
Two clays from Florida	
Iron ores from West Virginia	
Coal and coke from West Virginia.	
Two coals from Utah	
	15

3,000 copies published, the number required by law. Price, 10 cents.

BULLETIN 91.

Cover title: Department of the interior | Bulletin | of the | United States | geological survey | no. 91 | Record of North American geology for 1890 |

Washington | government printing office | 1891

General title: Department of the interior | Bulletin | of the | United States | geological survey | no. 91 | [Seal of the department of the interior] |

Washington | government printing office | 1891

Special title: Record | of | North American geology for 1890 | by | Nelson Horatio Darton | [Survey design] |

Washington | government printing office | 1891

Paper cover bearing title as above; sample library catalogue slips, verso blank, 11.; advertisement of the publications of the survey, pp. i-v, verso blank; general title as above, verso blank; special title as above, verso blank; introductory, p. 5; classified key to the subject entries, pp. 6-8; list of publications examined, pp. 9-10; text, pp. 11-88. 8° .

3,000 copies published, the number required by law. Price, 10 cents.

BULLETIN 92.

Cover title: Department of the interior | Bulletin | of the | United States | geological survey | no. 92 | The compressibility of liquids |

Washington | government printing office | 1892

General title: Department of the interior | Bulletin | of the | United States | geological survey | no. 92 | [Seal of the department of the interior] |

Washington | government printing office | 1892

236 PUBLICATIONS OF THE U. S. GEOLOGICAL SURVEY. [BUIL 100.

Special title: United States geological survey | J. W. Powell, director | The | compressibility of liquids | by | Carl Barus | [Survey design] |

Washington | government printing office | 1892

Paper cover bearing title as above; sample library catalogue slips, verso blank, 1 l.; advertisement of the publications of the survey, pp. i-v, verso blank; general title as above, verso blank; special title as above, verso blank; contents, pp. 5-7, verso blank; tables, pp. 9-10; illustrations, pp. 11-12; letter of transmittal to the director by F. W. Clarke, chief chemist, p. 13, verso blank; preface, pp. 15-16; text, pp. 17-94; index, pp. 95-96. 8°. Plates I-XXIX.

CONTENTS OF BULLETIN 92.

.

ter of transmittal	 Pa
face	
pter I. Fluid volume: its dependence on pressure and temperature	. .
Introduction	
Literature of compressibility	
Literature of heat expansion	
Remarks on the literature	
Apparatus.	
Force pump and appurtenances	
Pressure tube and appurtenances	
Method of charging the tube	
Method of heating	
Pressure measurement.	
Volume changes of the glass tubes	
Mercury tests	
Isothermals and adiabatics	
Thermal expansion	
Experimental results	• •
Explanation	
Ether	
A lcohoi	
Palmitic acid	
Para-toluidine	
Diphenylamine	
Caprinic acid	
Benzoic acid	
Paraffin	
Thymol	
Naphthalene	
Method of discussion	
Plan pursued	
Quadratic constants	
Compressibility increasing inversely as the pressure binomial	
Transition to exponential constants	
Properties of the exponential equation	
Exponential constants computed	
Mean exponential constants derived	
•	
Subsidiary results	
Isothermals computed	
Isometrics	
Digression on thermal expansion	
Exponential equation proposed	
Observed contractions due to cooling under pressure	
Compressibility increasing inversely as the second power of the pressure binomial	
Properties of the hyperbolic equation	
Presumptive character of the isometrics	
Hyperbolic constants computed	
Mean hyperbolic constants derived	
The isothermal band	
Conclusion	

WARMAN.]

.

BULLETINS 92 AND 93.

	Page.
Chapter II. The effect of pressure on the electrical conductivity of mercury	68
Introductory	68
Purposes of the work	68
Literature	69
Simple methods and results	69
Cailletet's tubes described	69
Electrical apparatus	70
Preliminary data	70
Correction for volume changes of tube	71
Preliminary result stated	71
Piesometer methods and results	72
Tubular piezometer described	72
Results	73
Deductions	
Purely thermal variation of resistance	74
	74
Comparison with J. J. Thomson's equation	75
Zero of resistance	75
Electrical pressure measurement	75
Measurement of melting point and pressure	76
Conclusion	76
Chapter III. The compressibility of water above 100° and its solvent action on glass	78 ·
Introduction	78
Behavior of water	78
Literature. Compressibility of water	78
Literature. Solvent action of water	79
Method of measurement and results	79
Apparatus	79 ·
Low temperature data	
	80
High temperature data	80
Discussion of these results	81
Migh temperature measurement repeated	82
Discussion of these results	82
Conclusion	83
Chapter IV. The solution of vulcanized india rubber	85
The present application	85
Solution in carbon disulphide	86
Solution in liquids of the paraffin series	87
Solution in turpentine	87
Solution in chloroform and carbon tetrachloride	87
Solution in aniline	88
Solution in animal oils	88
Treatment with glycerin	88
Solution in benzol and higher aromatic hydrocarbons	88
Solutions in ethylic and higher ethers	
	88
Treatment with alcohols	88
Treatment with ketones	88
Treatment with water and mineral acids	88
Treatment for vulcanization. Liquid ebonite	89
Solution in mixtures of solvents, and solution of mixed gums	89
Direct devulcanization	90
Fusion of impregnated rubber	90
Behavior of reagents and solvents	92
Summary of the results	93
Presumable conditions regarding the solution of carbon, etc	93
Index	95
• • • • • • • • • •	

3,000 copies published, the number required by law. Price, 10 cents.

BULLETIN 93.

Cover title: Department of the interior | Bulletin | of the | United States | geological survey | no. 93 | Some insects of special interest from Florissant, | Colorado, and other points in the Ter- | tiaries of Colorado and Utah |

Washington | government printing office | 1892

237

238 PUBLICATIONS OF THE U. S. GEOLOGICAL SURVEY (see 100.

General title: Department of the interior | Bulletin | of the | United States | geological survey | no. 93 | [Seal of the department of the interior] |

Washington | government printing office | 1892

Special title: United States geological survey | J. W. Powell, director | Some insects of special interest | from | Florissant, Colorado | and other points in the | Tertiaries of Colorado and Utah | by | Samuel Hubbard Scudder | [Survey design] |

Washington | government printing office | 1892

Paper cover bearing title as above; sample library catalogue slips, verso blank 1 l; advertisement, pp. i-v, verso blank; general title as above, verso blank; special title as above, verso blank; contents, p. 5, verso blank; illustrations, p. 7, verso blank; letter of transmittal to the director, p. 9, verso blank; text, pp. 11-25, verso blank; half title "Plates," p. 27, verso blank; half-title "Plate i," p. 29; explanation of same, p. 30 (followed by the plate); half-title "Plate II," p. 31; explanation of same, p. 32 (followed by the plate); half-title "Plate III," p. 33; explanation of same, p. 34 (followed by the plate); not same, p. 38, explanation of same, p. 34 (followed by the plate); half-title "Plate III," p. 33; explanation of same, p. 34 (followed by the plate); not same, p. 35. 8°. Plates I-III.

CONTENTS OF BULLETIN 93.

•	P
etter of transmittal	••
ntroduction	•
Genera and species	
Neuroptera—Odonata	
Trichoenemis Selys	
Trichornemia aliena	
Stenogomphus, gen. nov	
Stenogouphus carletoni	••
Nemiptera—Cicadidæ	-
Cicada Linné	
Cicada grandiosa	
Coleoptera - By rrhidæ	
Nosotetocus, gen. nov	
Nosotetocus marcovi	••
Coleopters – Carabidæ	
Carabites Heer	
('arabites examinus	
Diptera- (Estridæ	
Palcestrus, gen. nov	
Palostrus oligocenus.	
Diptera - Mycetophilida	
Mycetophatina	
Mycetophætus, gen. nov	
Mycetophætus intermedius.	
Lepidoptera Nymphalidæ	
Liby the inas	
Barbarothea, gen. nov	
Barbarothea florissanti	
HymenopteraTenthredinidæ	
Atocus, gen. nov	
A torus defessus	

3,000 copies published, the number required by law. Price, 5 cents.

BULLETIN 94.

Cover title: Department of the interior | Bulletin | of the | United States | geological survey | no. 94 | The mechanism of solid viscosity. | Washington | government printing office | 1892 WARMAN.]

General title: Department of the interior | Bulletin | of the | United States | geological survey | no. 94 | [Seal of the department of the interior] |

Washington | government printing office | 1892

Special title: United States geological survey | J. W. Powell, director | The | mechanism of solid viscosity | by | Carl Barus | [Survey design] |

Washington | government printing office | 1892

Paper cover bearing title as above; sample library catalogue slips, verso blank, 1 l.; advertisement of the publications of the survey, pp. i-v, verso blank; general title as above, verso blank; special title as above, verso blank; contents, pp. 5-7, verso blank; illustrations, p. 9, verso blank; tables, pp. 11-12; letter of transmittal to the director by F. W. Clarke, chief chemist, p. 13, verso blank; preface, p. 15, verso blank; text, pp. 17-135, verso blank; index, pp. 137-138. 8⁵. Figs. 1-24.

CONTENTS OF BULLETIN 94.

Page. Letter of transmittal. 13 Proface 15 Chapter I. Tensile, drawn, and other strains in their bearing on Maxwell's theory of viscosity. 17 Introductory..... 17 Apparatus..... 18 Data for drawn wires..... 18 Date for stretched wires..... 24 Inferences 26 Chapter II. The two species of molecular break-up which promote viscous deformation 30 Introductory..... 30 Motional annealing defined 30 Strain, electric resistance, and viscosity..... 31 Temper, electric resistance, and viscosity..... 31 Data relative to temper, electric resistance, and viscosity..... 31 Discussion of results..... 33 Data for cyclic twisting 33 Discussion of results of cyclic twisting..... 37 The marked feature..... 37 Analogy with thermal annealing..... 38 Chapter III. The effect of mechanical strain on the carburation of steel 40 Introductory...... 40 Drowne's experiments..... 40 The present method 40 Method of experiment 41 Results obtained..... 41 Tables 42 Discussion 44 44 Errors of the method 45 Temperature..... 45 45 45 Rate of solution..... 46 Structural density..... 46 Summary 46 Osmond's a and β iron 47 Chapter IV. The effect of strain on the rate of solution of steel..... 48 Introductory 48 Method 48 Tables..... 49 Discussion..... 57 Incidental errors..... 57 Effect of surface..... 58 Effect of diffusion..... 58

240 PUBLICATIONS OF THE U. S. GEOLOGICAL SURVEY. [BULL 100-

•

	age -
Wires originally soft	3
Relation to Drowne's inferences	
Summary	
hapter V. The hydroelectric effect of changes of molecular configuration	
Introductory	
Apparatus	•
Experiments	•
Zero method	
Results for iron	
Discussion of results	
Data for divers metals	
Effects classified	
Discussion of errors	
Variable capacity	
Single wires	
Summary	
hapter VI. Secular annealing of cold hard steel	
Introductory	
Results for homogeneity of rods	
Mass constants of rods	
Electrical constants of rods:	
Summary	
hapter VII. The viscosity of electrolyzing glass	
Apparatus	
Resulta	
Inferences	
hapter VIII. The electrical resistance of stressed glass	
Introductory	
Apparatus	
Experiments	
Data for 350°	
Data for 100 ²	
Data for 1857	
Results of twisting	
Differential apparatus.	
Results for torsion	
Character of traction effects	4
Results for traction at 1907	1
Discussion of these results	5
Traction at 100°	1
Further results at 100°	
Dimensional change due to torsion	£
Effect of temperature	Ð
Traction at 360°	S 7
Summary	9
Degree of molecular instability of glass	9
hapter IX. The energy potentialized in permanent changes of molecular configuration	10
Introductory	LOI
Apparatus	10
Results	10
Discussion of errors.	10
Successive stretching	10
Results of improved methods	10
Summary	101
hapter X. The chemical equilibrium of solids in its relation to pressure and to temperature.	10
Earlier researches	10
2/01/101 100/01/100	110
Apparatus.	110
	110
Compressor.	110
Vapor baths	
Vapor baths Insulation	111
Vapor baths Insulation The resistance tube	-
Vapor baths Insulation	111

.

•

Apparatus-continued.	•	Page
Galvanometer		
Other adjustments		
Observations		11
Tables explained		11
Remarks on the table		
Electromotive force		11
Remarks on the table		
Pressure coefficient of sperm oil		
Pressure coefficient of gasoline	•••••••••••••••••••••••••••••••••••••••	11
Pressure coefficient of petroleum		11
Pressure coefficient of thin machine oil.		
Pressure coefficient of thick machine oil		12:
Digest		
Deductions		124
Effect of Dicssure		
Temporary and permanent effects		
Chart		
Pressure and chemical equilibrium		
Effect of temperature		
Molecular effects of stress		
Hysteresis		
Magnetic hysteresis		
Mechanism of viscosity		
Electrical effects of solotropic stress		130
Unavoidable errors		
Polarization		
Insulators		
Shifting isothermal planes		
Electromotive force		13
Short-circuiting		
Electromotive force and pressure		
Graphic representation		
Electric instability of hydrocarbon oils .		

Sonclusion

BULLETIN 95.

Zover title : Department of the interior | Bulletin | of the | United .tes | geological survey | no. 95 | Earthquakes in California in 1890 | 1891 |

Vashington | government printing office | 1892

Veneral title: Department of the interior | Bulletin | of the | United tes | geological survey | no. 95 | [Seal of the department of the prior] |

Vashington | government printing office | 1892

Ipecial title: United States geological survey | J. W. Powell, ditor | Earthquakes in California | in 1890 and 1891 | by | Edward gleton Holden | [Survey design] |

Vashington | government printing office | 1892

aper cover bearing title as above; sample library catalogue slips, verso blank, advertisement of the publications of the survey, pp. i-v, verso blank; general
as above, verso blank; special title as above, verso blank; contents, p. 5, verso
ak; letter of transmittal to the director by G.K. Gilbert, chief geologist, p. 7,
b blank; text, pp. 9-29, verso blank; index to places, p. 31. 8°. See bulletin 68.

Bull. 100—16

135

CONTENTS OF BULLETIN 95.

-	rage.
Introduction	9
Instruments	
Scale of measurements	
Differences of intensity	
Stations	
Chronological record, 1890	
Chronological record. 1891	
	. .

3,000 copies published, the number required by law. Price, 5 cents.

BULLETIN 96.

Cover title: Department of the interior | Bulletin | of the | United States | geological survey | no. 96 | The volume thermodynamics of liquids |

Washington | government printing office | 1892

General title: Department of the interior | Bulletin | of the | United States | geological survey | no. 96 | [Seal of the department of the interior] |

Washington | government printing office | 1892

Special title : United States geological survey | J. W. Powell, director | The | volume thermodynamics | of | liquids | by | Carl Barus | [Survey design] |

Washington | government printing office | 1892

F

Paper cover bearing title as above; sample library catalogue slips, verso blank, 1 1.; advertisement of the publications of the survey, pp. i-v, verso blank; general title as above, verso blank; special title as above, verso blank; contents, pp. 5-7, verso blank; illustrations, p. 9, verso blank; list of tables in the text, p. 11, verso blank; letter of transmittal to the director by F. W. Clarke, chief chemist, p. 13, verso blank; preface, p. 15, verso blank; erratum slip; text, pp. 17-97, verso blank; index, pp. 99-100. 8⁵. Plates I-VIII; figs. 1-13.

CONTENTS OF BULLETIN 96.

	Pa	Ng
Letter of transmittal		
reface		2
hapter I. Method of obtaining and of measuring very high pressures		1
Introduction		1
The screw compressor		1
General method		1
Special devices		1
Steel screw		1
Barrel. Head		1
Barrel. Head, improved	••••••	1
Barrel. Body		2
Barrel. End with piezometer tube		1
Piezometer tube. Vapor bath	· · · · · · · · · · · · · · ·	
Method of filling		2
Case for protection		5
Vertical piezometer		1
Pressure measurement	•	1
Tait gauge. Adjustment	· · · · · · · · · · · · ·	5
Tait gauge. Graduation		3
Tail gauge. Volume increase measured and computed		1
Direct reading, Bourdon gauge		1
Concluding remarks	· · · · · · · · · · · · · · · · · · ·	-
apter II. The isometrics of liquids		
Introduction		1
Apparatus		-
Constant volume tube		3

WARMAN.]

.

•

.

.

•

A	
Apparatus—continued.	Page
Manipulation	
Method of filling	
Vapor baths	
Method of cooling piezometer	
Method of temperature measurement	
Method of pressure measurement	
Preliminary results	
Data for ether	
Discussion	
Definite results	
Apparatus improved	
•• •	
Notation	-
Data for ether	
Method of purifying	
Observations for ether	
Observations for alcohol	
Observations for thyrool, para-toluidine, and diphenylamine	
Temperatures corrected	
Behavior of the torsion galvanometer	
Air thermometer comparisons. Apparatus	
Air thermometer comparisons. Observations	
Isometrics corrected as to temperature	
Correction for the thermal and elastic volume changes of the glass tubes	
Thermal expansion of glass	
Compressibility of glass	5
Compressibility of the above liquids	
Deductions	
Curvature and slope of the isometrics	
Final interpretation	
Isometrics of solid glass	
Conclusion	
hapter III. A comparison of the Bourdon, the Tait, and the Amagat high-pressure ;	
Historical	
The earlier work	
Amagat's manometer	
Bourdon gauge	
Discussion of results	
Multiplying mechanism	
Fraunhofer micrometer	
Tait gange	
Summary	
hapter IV. The continuity of solid and liquid	
Introductory	
Scope of the work	
Other methods tested	
Advantages of the present method	
Apparatns	
Temperature	
Pressure	
The volume tube	
Method of measurement.	
Constants of the tube	
Volume of the charge	
Correction for expansion and compressibility of envelopes	
Resistance measurement	
Calibration.	
Electrolytic resistance and temperature	
Volume in terms of resistance	
Pressure coefficient of the electrolyte	
Results of the measurements	
Arrangement of the tables	
Solid isothermal. 637	
The sold soll down the second solution of the solution of the second solution of the solution	
Liquid solid isothermals, 80°	
Liquid-solid isothermials, 80°	8
Liquid solid isothermals, 90	

Results of the measurements-continued.	Page
Liquid-solid isothermals, 130°	
Deductions	1
Graphic construction	1
Hysterosis	1
James Thomson's double inflections	1
The characteristic specific volumes	!
Critical points	1
Solidifying points and melting points.	1
Transitional point	
Solubility and pressure	1
Conclusion	

3,000 copies published, the number required by the law relating to these bulletins. Price, 10 cents.

BULLETIN 97.

Cover title: Department of the interior | Bulletin | of the | United States | geological survey | no. 97 | The Mesozoic Echinodermata of the United States |

Washington | government printing office | 1893

General title: Department of the interior | Bulletin | of the | United States | geological survey | no. 97 | [Seal of the department of the interior] |

Washington | government printing office | 1893

Special title: United States geological survey | J. W. Powell, director | The | Mesozoic Echinodermata | of the | United States | by | William Bullock Clark | [Survey design] |

Washington | government printing office | 1893

Paper cover bearing title as above; sample library catalogue slips, verso blank, 1 l.; advertisement of the publications of the survey, pp. i-v, verso blank; general title as above, verso blank; special title as above, verso blank; contents, p. 5, verso blank; illustrations, pp. 7-8; letter of transmittal to the director by C. A. White, geologist in charge, p. 9, verso blank; preface, p. 11, verso blank; introduction, pp. 13-14; bibliography, pp. 15-20; text, pp. 21-101, verso blank; half-title "Plates," p. 103, verso blank; half-title "Plate I," p. 105; explanation of plate I, p. 106, followed by the plate; etc., consecutively with half-titles on odd pages and plate explanations on even pages to "Plate L" as a half-title on p. 203; explanation of plate L, p. 204, followed by the plate; index, pp. 205-207. 8°.. Plates I-L.

CONTENTS OF BULLETIN 97.	Page.
Letter of transmittal	
Preface	11
Introduction	
Bibliography	
Systematic review	
Crinoidea	
Uintacrinidæ	21
Apiocrinida	
Pentacrinida [.]	
Asteroidea	
Ophiuridæ	
Stelleridæ	
Echinoidea	
Euechinoidea	
Regulares	
Cidaridæ	
Salenidæ	
Diadematidæ	
Echinidae	

'iew-continued.	
L-continued.	Page.
lares	58
noconidæ	58
idulidæ	59
steridæ	74
angida	78
and unrecognized species	92
tribution	94
specific names employed by writers upon the Mesozoic Echinodermats of the	
t8	95
	103
	205

es published, the number required by law.

riting bulletin 97 has not been delivered by the printer. The foregoing has been made up from final page proofs, and may not be without error. It be 20 cents.

BULLETIN 98.

tle: Department of the interior | Bulletin | of the | United eological survey | no. 98 | Flora of the outlying Carbonifer-1 | of southwestern Missouri |

gton | government printing office | 1893

title: Department of the interior | Bulletin | of the | United eological survey | no. 98 | [Seal of the department of the in-

gton | government printing office | 1893

title: United States geological survey | J. W. Powell, dilora | of the | outlying Carboniferous basins | of | southwesturi | by | David White | [Survey design] |

gton | government printing office | 1893

er bearing title as above; sample library catalogue slips, verso blank, 1 sment of the publications of the survey, pp. i-vi; general title as above, ; special title as above, verso blank; contents, p. 5, verso blank; illus-7, verso blank; letter of transmittal, p. 9; outline of the bulletin, p. 10; 1, pp. 11-16; text, pp. 17-121, verso blank; half-title "Plates," p. 123, ; half-title "Plate 1," p. 125; explanation of plate 1, p. 126, followed by tc., consecutively with half-titles on odd pages and plate explanations es to "Plate v" as a half-title on p. 133; explanation of plate v, p. 134, the plate; index, pp. 135-139. 8°. Plates I-v; fig. 1.

CONTENTS OF BULLETIN 98.	Page
mittal	
paper	. 1
•	
· · · · · · · · · · · · · · · · · · ·	. 1
.ies	. 1
of occurrence	. 1
gical	. 1
species	. 1
r cryptogams	. 1
stinea	. 1
limariæ	. 1
Calamites	. 1
Annularia	. 2
Sphenophyllum	. 8
Pinnularia (Hydatica)	. (

I. Vascular cryptogams—continued.	Pag
Filicinea	
Sphenopteridea	
Diplothmemæ	· · · · · · · · · · · · · · · · · · ·
Diplothmema	
Mariopteris	
Sphenopteris	
Pecopterideæ	
Pecopteris	
Nouropteridea	-
Neuropteris	
Dictyopteris.	
Anomalous forms	
Aphlebia	
Lycopodineæ	
Sigillariæ	
Sigillaria	
II. Phanerogams	1
Gymnospermæ	
Cordaitea	
Cordaites	
Cordaiant hus	1
Cordaicarpus	
esults	
Difficulties in correlation of western terranes with eastern series by	means of fossil plants. 1
Distribution of the species	
Summary table	
Age of the outliers as determined by the distribution and facies of t	he flora
onclusions	
ates with descriptions	

3,000 copies published, the number required by law.

At this writing bulletin 98 has not been delivered by the printer; the foregoing description of it has been made up from final page proofs, and may not be errorless. Its price will be 15 cents.

BULLETIN 99.

Cover title: Department of the interior | Bulletin | of the | United States | geological survey | no. 99 | Record of North American geology for 1891 |

Washington | government printing office | 1892

General title: Department of the interior | Bulletin | of the | United States | geological survey | no. 99 | [Seal of the department of the interior | |

Washington | government printing office | 1892

Special title: United States geological survey | J. W. Powell, director. | Record | of | North American geology for 1891 | by | Nelson Horatio Darton | [Survey design] |

Washington | government printing office | 1892

Paper cover bearing title as above; sample library catalogue slips, verso blank, 1 l.; advertisement of the publications of the survey, pp. i-v, verso blank; general title as above, verso blank; special title as above, verso blank; introductory, p. 5; classified key to the subject entries, pp. 6-9; list of publications examined, pp. 10-11, verso blank; the record, pp. 13-73. 8^o.

3,000 copies published, the number required by the law relating to these bulletins. Price, 10 cents.

REPORTS ON MINERAL RESOURCES.

MINERAL RESOURCES 1882.

Department of the interior | United States geological survey | J.W. Powell director | Mineral resources | of the | United States | [calendar year 1882] Albert Williams, jr. | chief of division of mining statistics and technology | [Survey design] |

Washington | government printing office | 1883

Advertisement of the publications of the survey, pp. i-ii; title as above, verso **blank**; contents, pp. iii-iv; letter of transmittal, p. v, verso blank; acknowledgments, pp. vii-x; summary, pp. xi-xvii, verso blank; text, pp. 1-775, verso blank; appendix, pp. 777-787, verso blank; index pp. 789-813. 8°.

CONTENTS.

n- ---

	Page
Summary	
General view of the coal-mining industry	
Anthracite	
Description and production of the anthracite coal fields of Pennsylvania, by Chas. A Aabburner.	
Bituminous coal	. 33-10
Analyses and calorific values of some Utah coals, by Ellsworth Daggett	
fron	
Iron ore and its products, by James M. Swank	. 108 14
Iron in the Rocky mountain division	. 144-14
Iron on the Pacific coast	
The iron ores of Alabama in their geological relations, by Eugene A. Smith	
Utilization of blast furnace slag	
The Bower Bart process, by A.S. Bower	
Gold and silver	
Petroleum	. 186-21
Petroleum, by S. H. Stowell	. 186 21
Petroleum in the Rocky mountain division	. 211-21
Copper	. 213-30
The copper industry of the United States, by C. Kirchhoff, jr	. 213 25
The metallurgy of copper, by James Douglas, jr	. 257-28
The reasting of copper ores and furnace products, by Edward D. Peters, jr	
Bluestone	. 297-30
The manufacture of bluestone at the Lyon mill, Dayton, Nevada, by J. E. Gignoux	. 297-30
Leed	. 306-34
The lead industry of the United States, by C. Kirchhoff, jr	. 306-32
The smelting of argentiferous lead in the far west, by O. H. Hahn	. 324-34
Zine	. 346-38
The sinc industry of the United States, by C. Kirchhoff, jr	. 346-35
The mining and metallurgy of zinc in the United States, by F. L. Clerc	. 358-38
Quicksilver	. 387-39
Nickel, by W. P. Blake	. 399-42
Cobalt, by F. W. Taylor	. 421-42
Manganese, by David T. Day	. 424-42
Chromium, by David T. Day	. 428-43
24	

	gaten, by David T. Day	
Anti	mony	4
Bisn	nuth	
A rse	nic	
Plat	inum	4
Iridi	um, by F. W. Clarke	
Alur	ninum, by R. L. Packard	
	rbdenum	
-	arium	
	ium	
	adium	
	ctural materials	
	8	
	Fire-clay in the eastern division, by F. A. Wilbor.	
	•	
	Pottery clay and kaolin in the eastern division	
	Clays of the Rocky mountain division	
	Ulays of the Pacific coast	
	asive materials	
	Corundum and emery, by Henry Ganaett	
	Buhrstones	
	Berea grit, by M. C. Read	
	Grindstones	
	Infusorial earth	
J	Pumico-stone	
	Carbons	4
Prec	ious stones	4
	American gems and precious stones, by Géo. F. Kunz	4
	The discovery of emeralds in North Carolina, by W. E. Hidden	5
	Hiddenite, the new emerald green gem, by W. E. Hidden	
	ilizers	
T OLL		
	The phosphate deposits of South Carolina, by Otto A. Morea	54
	The phosphate deposits of South Carolina, by Otto A. Moses	
	Apatite, by F. A. Wilber	
	Apatite, by F. A. Wilber Marls, by F. A. Wilber	53
	Apatite, by F. A. Wilber Marls, by F. A. Wilber Gypsum	50 50
	Apatite, by F. A. Wilber Marls, by F. A. Wilber Gypsum Commercial fertilizers	50 50
J J Salt	Apatite, by F. A. Wilber Marls, by F. A. Wilber Gypsum Commercial fertilizers	50 50 50
] Salt	A patite, by F. A. Wilber Marls, by F. A. Wilber Gypsum Commercial fertilizers The salines of Louisiana, by E. W. Hilgard	54 54 54
Salt Bore	Apatite, by F. A. Wilber Marls, by F. A. Wilber Gypsum Commercial fertilizers The salines of Louisiana, by E. W. Hilgard	54 54 54 54 54
Salt Bore Sulp	Apatite, by F. A. Wilber Marls, by F. A. Wilber Gypsum Commercial fertilizers The salines of Louisiana, by E. W. Hilgard M	50 50 51 51 51 51 51
Salt Bore Sulp Bary	Apatite, by F. A. Wilber Marls, by F. A. Wilber Commercial fertilizers The salines of Louisiana, by E. W. Hilgard XX.	83 55 55 55 55 56
Salt Bore Sulp Bary Stro	A patite, by F. A. Wilber Marls, by F. A. Wilber Gypsum Commercial fertilizers The salines of Louisiana, by E. W. Hilgard M. Shur tee	51 51 51 51 51 51 51 51
Salt Born Sulp Bary Stro Mice	A patite, by F. A. Wilber Marls, by F. A. Wilber Gypsum Commercial fertilizers The salines of Louisiana, by E. W. Hilgard xx 	55 55 55 56 57 56 57
Salt Salt Bore Sulp Bary Stro Mice Talo	A patite, by F. A. Wilber Marls, by F. A. Wilber Gypsum Commercial fertilizers The salines of Louisiana, by E. W. Hilgard 	55 55 55 55 55 55 55
Salt Salt Bore Sulp Bary Stro Mice Talc Quar	Apatite, by F. A. Wilber Marls, by F. A. Wilber Gypsum Commercial fertilizers The salines of Louisiana, by E. W. Hilgard DX bur rtee ntia	53 53 54 54 54 54
Salt Bore Sulp Bary Stro Mice Talc Quar Fluc	Apatite, by F. A. Wilber Marls, by F. A. Wilber Gypsum Commercial fortilizers The salines of Louisiana, by E. W. Hilgard X ohur rtee ntia A triz prspar	53 55 55 55 56 51
Salt Bors Sulp Bary Stro Mics Talc Quar Fluc Asb	A patite, by F. A. Wilber Marls, by F. A. Wilber Gypsum Commercial fertilizers The salines of Louisiana, by E. W. Hilgard XX whur rizes ntia	83 55 55 55 55 55 55 55 55 55 55 55 55 55
Salt Salt Bore Sulp Bary Stro Mice Talc Qua Fluc Asb Graj	A patite, by F. A. Wilber Marls, by F. A. Wilber Gypsum Commercial fertilizers The salines of Louisiana, by E. W. Hilgard tx ty tes ntia tia tr tz tz tz tz tz tz tz tz tz tz	50 50 50 50 50 50 50 50 50 50 50 50 50 5
Salt Salt Bore Sulp Bary Stro Mice Talc Qua Fluc Asb Graj	A patite, by F. A. Wilber Marls, by F. A. Wilber Gypsum Commercial fertilizers The salines of Louisiana, by E. W. Hilgard XX whur rizes ntia	53 53 54 54 54 54 54 54
Salt Bors Sulp Bary Stro Mice Talc Quan Fluc Asb Graj Lith	A patite, by F. A. Wilber Marls, by F. A. Wilber Gypsum Commercial fertilizers The salines of Louisiana, by E. W. Hilgard tx ty tes ntia tia tr tz tz tz tz tz tz tz tz tz tz	835 535 55 55 55 55 55 55 55 55 55 55 55
Salt Bors Sulp Bary Stro Mice Talc Quan Fluc Asb Graj Lith Nite	A patite, by F. A. Wilber Marls, by F. A. Wilber Gypsum Commercial fertilizers The salines of Louisiana, by E. W. Hilgard tr tr tr tr tr tr tr tr tr tr	53 53 54 54 54 54 54 54 54 54 54 54 54 54 54
Salt Borr Sulp Bary Stro Mice Talc Qua Fino Asb Graj Lith Nite Nite	A patite, by F. A. Wilber Marls, by F. A. Wilber Gypsum Commercial fertilizers The salines of Louisiana, by E. W. Hilgard thur tes thur tres ntia A A A A A A A A A A A A A	
Salt Borr Sulp Bary Stro Mice Talc Quas Fino Asb Graj Lith Nite Nitr Carl	A patite, by F. A. Wilber Marls, by F. A. Wilber Gypsum Commercial fertilizers The salines of Louisiana, by E. W. Hilgard x 	
Salt Sult Bore Sulg Bary Stroc Talc Quas Fluc Asb Graj Lith Nite Nitr Cart Sulp	A patite, by F. A. Wilber Marls, by F. A. Wilber Gypsum Commercial fertilizers The salines of Louisiana, by E. W. Hilgard v. tes thur rtz. rtz. rtz. repar estua phite, by John A. Walkor ographic stone r ate of soda obnate of soda	
Salt Bore Sulp Bary Stroo Mice Talc Quas Finc Asb Graj Lith Nite Niter Sulp Asp	A patite, by F. A. Wilber Marls, by F. A. Wilber Gypsum Commercial fertilizers The salines of Louisiana, by E. W. Hilgard ty ty ty ty tr tr tr tr tr tr tr tr tr tr	
Salt Bore Sulp Bary Siro Mice Talc Quas Fluc Asb Graj Lithe Nitr Cart Sulp Asp Alun	A patite, by F. A. Wilber Marls, by F. A. Wilber Gypsum Commercial fertilizers The salines of Louisians, by E. W. Hilgard bur true hur rtes ntia 	
Salt Salt Bors Sulp Bary Siro Mice Talc Quas Fluc Asb Grag Lith Nite Cart Sulp Asp Alun Copy	A patite, by F. A. Wilber Marls, by F. A. Wilber Gypsum Commercial fertilizers The salines of Louisiana, by E. W. Hilgard X Shur 	
Salt Bore Sulp Bary Stro Mice Talc Qua Find Asb Graj Lith Nite Nitr Carl Sulp Asp Alum Copp Cryc	A patite, by F. A. Wilber Marls, by F. A. Wilber Gypsum Commercial fertilizers The salines of Louisiana, by E. W. Hilgard v. tres tres tria t	
Salt Bors Sulp Bary Stroo Micer Taic Quaa Fluo Asb Grap Lith Nite Sulp Asp Alum Copy Ozoo	A patite, by F. A. Wilber Marls, by F. A. Wilber Gypsum Commercial fertilizers The salines of Louisiana, by E. W. Hilgard tr tr tr tr tr tr tr tr tr tr	
Salt Bors Sulp Bary Stroo Qua Fluc Asb Grag Lith Nite Sulp Asp Alun Copy Cryco Ozoo Mise	Apatite, by F. A. Wilber Marls, by F. A. Wilber Gypsum Commercial fertilizers The salines of Louisiana, by R. W. Hilgard ux shur state of soda sonate of soda haltum m peras bilte peras bilte peras bilte peras	
Salt Sult Borr Sulp Bary Siro Mice Talc Qua Asb Grag Lith Nite Cart Asb Sulp Alun Copp Cryc Ozoo Miss	A patite, by F. A. Wilber Marls, by F. A. Wilber Gypsum Commercial fertilizers The salines of Louisiana, by E. W. Hilgard Martin Shur 	
Salt Bors Sulp Bary Stro Micc Quai Finc Asb Graj Lith Nite Sulp Asb Ora Cart Sulp Cart Sulp Cart Sulp Graj Cart Sulp Finc Asb Graj Stro Micc Cart Sulp Finc Stro Micc Cart Cart Stro Micc Cart Cart Stro Micc Cart Stro Micc Cart Cart Stro Micc Cart Stro Micc Cart Stro Micc Cart Stro Micc Cart Stro Micc Cart Stro Micc Cart Stro Micc Cart Stro Micc Cart Stro Micc Cart Stro Micc Stro Micc Stro Micc Stro Micc Stro Micc Micc Stro Micc Stro Micc Stro Micc Stro Micc Stro Micc Stro Micc Stro Micc Stro Micc Stro Micc Stro Micc Stro Micc Stro Micc Stro Micc Stro Micc Stro Micc Micc Stro Micc Stro Micc Stro Micc Stro Micc Stro Micc Stro Micc Stro Micc Stro Micc Stro Micc Stro Micc Stro Micc Stro Micc Stro Micc Stro Micc Micc Micc Micc Stro Micc Micc Micc Micc Micc Micc Micc Mic	A patite, by F. A. Wilber Marls, by F. A. Wilber Gypeum Commercial fertilizers The salines of Louisiana, by E. W. Hilgard X 	
Salt Bore Sulp Bary Stro Micc Quas Fluc Asb Graj Lith Nite Cart Sulp Asp Alun Copy Cozo Ozoo Miss	A patite, by F. A. Wilber Marls, by F. A. Wilber Gypeum Commercial fertilizers The salines of Louisiana, by E. W. Hilgard X. The salines of Louisiana, by E. W. Hilgard X. Tres. Itia. A. Tres. Itia. A. Tres. Itia. A. Tres. Itia. A. The of soda. Sonate of sod	
Salt Bore Sulp Bary Stro Mice Talc Quas Fluc Asb Graj Lith Nite Carl Sulp Asp Alun Copy Ozoo Mise	A patite, by F. A. Wilber Marls, by F. A. Wilber Gypeum Commercial fertilizers The salines of Louisiana, by E. W. Hilgard X 	

•

248 PUBLICATIONS OF THE U. S. GEOLOGICAL SURVEY. [BULL 100.

•

.

WARMAR.]

6,000 copies published—3,000 under the law relating to survey publications and 3,000 hy order of the secretary of the interior. Sold by the director of the survey at 50 cents a copy.

Documentary edition as follows:

48th congress, | 1st session. | House of representatives. | Mis. doc. | no. 75. | Department of the interior | United States geological survey | J. W. Powell director | Mineral resources | of the | United States | [calendar year 1882] Albert Williams, jr. | chief of division of mining statistics and technology | [Survey design] |

Washington | government printing office | 1883

Title as above, verso blank; contents. letter of transmittal, acknowledgments, and remainder of collation, and the contents, same as in the other edition.

1,900 copies published, the "usual number" edition, about 800 of which were delivered unbound, as described above; the refininder (about 1,100) were printed later and bound in sheep, in which form they constitute vol. 40 of the "Miscellaneous documents of the house of representatives for the first session of the forty-eighth congress." In these sheep-bound copies the leaf of advertisement is found preceding the title.

Of the "Summary" and the article on "American gems and precious stones" in this volume I have seen separates, as follows:

SEPARATES FROM MINERAL RESOURCES 1882.

[A summary of the] Mineral products of the United | States.

No title; heading as above; pp. [1]-7. 8.

Following the heading is this note, within brackets:

Abstract from a report entitled "The mineral resources of the United States," by Albert Williams, jr., chief of division of mining statistics and technology, United States geological survey, for the calendar year 1882 and the first six months of 1883.

Cover title: Department of the interior | American gems | and | precions stones | by | George F. Kunz | [Seal of the department of the interior] |

Washington | government printing office | 1883

Last title: United States geological survey | J. W. Powell director | American gems | and | precious stones | by | George F. Kunz | Extract from "The mineral resources of the United States" by Albert Williams jr. | chief of the division of mining statistics and technology 1883 | [Survey design] |

Washington | government printing office | 1883

Paper cover bearing title as given above; the same title repeated, verso blank; last title as given above, verso beginning of text; text, pp. 482-499. 8°. 500 copies **issued by the department for gratuitous distribution.**

MINERAL RESOURCES 1883-1884.

[Survey design] | Department of the interior | United States geological survey | J. W. Powell, director | Mineral products of the United States | calendar years 1882, 1883, and 1884.

Colophon: Washington, D. C., | June 9, 1885. | Albert Williams, jr., | chief of division of mining statistics.

One sheet, folio. A tabulation of the quantities and values of the various mineral products of the country for the years named. 2,000 copies issued by the department.

Department of the interior | United States geological survey | J. W. Powell director | Mineral resources | of the | United States | calendar years | 1883 and 1884 | Albert Williams jr. | chief of division of mining statistics and technology | [Survey design]]

Washington | government printing office | 1885

Advertisement of the publications of the survey, two unpaged leaves, verso of last one blank; title as above, verso notice; contents, pp. bii-v, verso blank; illustrations, p. vii, verso blank; letter of transmittal, p. ix, verso blank; introductory, pp. xi-xiv; summary, pp. 1-10; text, pp. 11-1004; index, pp. 1005-1016. 8^o. Figs. 1-8.

CONTENTS.

CONTENTS.	-
- ·	Page
Summary	1-10
Coal	
Anthracite coal mining, by H. M. Chance	
Coal mining in the Kanawha valley of West Virginia, by Stuart M. Buck	
The manufacture of coke, by Joseph D. Weeks	
Petroleum, by S. H. Stowell.	
Natoral gas	
Iron	
The manufacture of iron and steel in the United States, by James M. Swank	246-257
Iron ores in the United States, by James M. Swank	257-281
Iron in the Rocky mountain division, by F. F. Chisolm	
Iron on the Pacific coast, by C. G. Yale	
American blast furnace progress, by John Birkinbine	
Gold and silver	
Copper	322-410
The copper industry of the United States, by C. Kirchhoff, jr	
The mines and reduction works of Butte city, Montana, by E. D. Peters, jr	
The cupola smelting of copper in Arizona, by James Douglas, jr	397-410
Lead	
The lead industry of the United States, by C. Kirchhoff, jr	
Lead slags, by Malvern W. Iles	
Recent improvements in desilverizing lead in the United States, by H. O. Hofman	462-473
Zinc. The zinc industry of the United States, by C. Kirchhoff, jr	474-491
Quicksilver	
Quicksilver reduction at New Almaden, by Samuel B. Christy	503-534
Nickel, by W. P. Blake	537-543
Cobalt, by David T. Day	544-549
Manganese, by David T. Day	550-566
Chromium, by David T. Day	567-573
Tungsten, by David T. Day	574-575
Platinum	576-580
Iridium, by William L. Dudley	581-591
Tin, by W. P. Blake	592-640
Antimony, by W. P. Blake	641-653
Bismuth	654-655
Arsenic	656- 6 57
Aluminum, by R. L. Packard	658-660
Zirconium, by David T. Day	
Structural materials	
Building stone	
Building sand	
Lime	
Cement	
Clays, by F. A. Wilber.	
Clays, by F. A. whoer	VIU-111

MINERAL RESOURCES 1883 AND 1884.

	Page.
Abrasive materials	
Buhrstones	
Grindstones	
Corundum and emery, by T. M. Chatard	
Infuerial earth	
Pumice stone	721
Rottenstone	722
Precious stones, by George F. Kunz	723-782
Fertilizers.	783-826
Phosphate rock, by David T. Day	783-805
Alabama, by W. C. Stubba	794-803
Apatite	805-808
Marls, by F. A. Wilber	808
Gypsum, by F. A. Wilber	809-815
Manufactured fertilizers, by David T. Day	815-826
Salt	
Bromine, by David T. Day	851-853
Iodine, by David T. Day	
Borax	859-863
Sulphur, by David T. Day	864-876
Pyrites, by William Martyn	877-905
Mica, by F. W. Clarke	906-912
Asbestus	913-914
Graphite, by John A. Walker	915-919
Mineral paints	920-929
Chalk	930-932
Feldspar, by David T. Day	933, 934
Lithographic stone	935, 936
Asphaltum	937-948
The asphaltum deposits of California, by E. W. Hilgard	938-948
Alam	949, 950
Bluestons	951
Сористая	952, 953
Cryolite	954
Ozocerite	955-957
Glass materials, by Joseph D. Weeks	958-977
Mineral waters, by A. C. Peale.	
Historical sketch of mining law, by Rossiter W. Raymond	

6,000 copies published—3,000 under the law relating to survey publications and 3,000 by order of the secretary of the interior. Sold by the director of the survey at 60 cents a copy.

Documentary edition as follows:

WARNAN.]

- 49th congress, | 1st session. | House of representatives. | Mis. doc. | no. 36. | Department of the interior | United States geological survey | J. W. Powell, director | Mineral resources | of the | United States | calendar years | 1883 and 1884 | Albert Williams, jr. | chief of division of mining statistics and technology | [Survey design] |

Washington | government printing office | 1885

Title as above, verso blank; advertisement of the publications of the survey, 2 unpaged leaves, verso of last one blank; contents, illustrations, letter of transmittal, and remainder of collation, and the contents, same as the other edition.

1,900 copies published, the "usual number" edition, about 800 of which were issued unbound, as described above; the remainder were printed later and bound in sheep, in which form they constitute vol. 9 of the "Miscellaneous documents of the house of representatives for the first session of the forty-ninth congress."

Of most of the papers composing this volume, 100 copies were issued separately by the department for gratuitous distribution, as follows:

251

Colophon: Washington, D. C., | June 9, 1885. | Albert Williams, jr., | chief of division of mining statistics.

One sheet, folio. A tabulation of the quantities and values of the various mineral products of the country for the years named. 2,000 copies issued by the department.

Department of the interior | United States geological survey | J.W. Powell director | Mineral resources | of the | United States | calendar years | 1883 and 1884 | Albert Williams jr. | chief of division of mining statistics and technology | [Survey design]]

Washington | government printing office | 1885

Advertisement of the publications of the survey, two unpaged leaves, verso of last one blank; title as above, verso notice; contents, pp. iii-v, verso blank; illustrations, p. vii, verso blank; letter of transmittal, p. ix, verso blank; introductory, pp. xi-xiv; summary, pp. 1-10; text, pp. 11-1004; index, pp. 1005-1016. 8°. Figs. 1-8.

CONTENTS.

	Page
Summary	1-10
Coal	11-213
Anthracite coal mining, by H. M. Chance	104-131
Coal mining in the Kanawha valley of West Virginia, by Stuart M. Buck	131-143
The manufacture of coke, by Joseph D. Weeks	144-213
Petroleum, by S. H. Stowell	
Natural gas	233-245
Iron	246-311
The manufacture of iron and steel in the United States, by James M. Swank	246-257
Iron ores in the United States, by James M. Swank	257-281
Iron in the Rocky mountain division, by F. F. Chisolm	
Iron on the Pacific coast, by C. G. Yale	
A merican blast furnace progress, by John Birkinbine	
Gold and silver	
Copper	
The copper industry of the United States, by C. Kirchhoff, jr	
The mines and reduction works of Butte city, Montana, by E. D. Peters, jr	
The cupola smelting of copper in Arizona, by James Douglas, jr	
Lead	
The lead industry of the United States, by C. Kirchhoff, jr	
Lead slags, by Malvern W. lles	
Recent improvements in desilverizing lead in the United States, by H. O. Hofman	462-473
Zinc. The zinc industry of the United States, by C. Kirchhoff, jr	
Quickailver	
Quicksilver reduction at New Almaden, by Samuel B. Christy	
Nickel, by W. P. Blake	
Cobalt, by David T. Day	544-549
Manganese, by David T. Day	
Chromium, by David T. Day	
Tungsten, by David T. Day	
Platinum	576-580
Iridium, by William L. Dudley	581-591
Tin, by W. P. Blake	592-640
Antimony, by W. P. Blake	641-653
Bismuth	
Arsenic	656-657
Aluminum, by R. L. Packard	658-660
Zirconium, by David T. Day	661
Structural materials	662-711
Building stone	
Building sand	
Lime	
Cement	
Clays, by F. A. Wilber.	676-711

MINERAL RESOURCES 1883 AND 1884.

	Page.
Abrasive materials	
Buhrstones	
Grindstones	
Corundum and emery, by T. M. Chatard	714 -720
Infosorial earth	
Pumice stone	721
Rottenstone	
Precious stones, by George F. Kunz	723-782
Fertilisors	
Phosphate rock, by David T. Day	783-805
Alabama, by W. C. Stubbs	
Apatile	
Marle, by F. A. Wilber	
Gypsum, by F. A. Wilber	
Manufactured fertilizers, by David T. Day	
Selt	
Bromine, by David T. Day	
Iodine, by David T. Day	
Borar	
Salphur, by David T. Day	
Pyrites, by William Martyn	
Mica, by F. W. Clarke	
Asbestas	
Graphite, by John A. Walker	
Mineral paints	
Chalk	
Feldspar, by David T. Day	
Lithographic stone	
Asphaltum	
The asphaltum deposits of California, by E. W. Hilgard	
Alum	,
Binestoue	
Соррегия	
Cryolite	
Osocerite	
Glass materials, by Joseph D. Weeks	
Mineral waters, by A. C. Peale.	
Historical sketch of mining law, by Rossiter W. Raymond	988-1004

Documentary edition as follows:

49th congress, | 1st session. | House of representatives. | Mis. doc. |
 no. 36. | Department of the interior | United States geological survey |
 J. W. Powell, director | Mineral resources | of the | United States |
 calendar years | 1883 and 1884 | Albert Williams, jr. | chief of division of mining statistics and technology | [Survey design] |

Washington | government printing office | 1885

Title as above, verso blank; advertisement of the publications of the survey, 2 unpaged leaves, verso of last one blank; contents, illustrations, letter of transmittal, and remainder of collation, and the contents, same as the other edition.

1,900 copies published, the "usual number" edition, about 800 of which were issued unbound, as described above; the remainder were printed later and bound in sheep, in which form they constitute vol. 9 of the "Miscellaneous documents of the house of representatives for the first session of the forty-ninth congress."

Of most of the papers composing this volume, 100 copies were issued separately by the department for gratuitous distribution, as follows: 252

SEPARATES FROM MINERAL RESOURCES 1883-1884.

Department of the interior | United States geological survey | J. W. Powell director | Coal | Abstract from "Mineral resources of the United States, | calendar years 1883 and 1884"—Albert Williams, jr., | chief of division of mining statistics | [Survey design] |

Washington | government printing office | 1885

Paper cover bearing title as above; inner title same, verso blank; text, pp. 11-104. 8^o. 100 copies.

Department of the interior | United States geological survey | J. W. Powell director | Anthracite coal mining | by | H. M. Chance | Abstract from "Mineral resources of the United States, | calendar years 1883 and 1884"—Albert Williams, jr., | chief of division of mining statistics | [Survey design] |

Washington | government printing office | 1885

Paper cover bearing title as above; inner title same, verso blank; text, pp. 104-131. 8°. 100 copies.

Department of the interior | United States geological survey | J. W. Powell director | Coal mining | in the | Kanawha valley of West Virginia | by | Stuart M. Buck | Abstract from "Mineral resources of the United States, | calendar years 1883 and 1884"—Albert Williams, jr., | chief of division of mining statistics | [Survey design] |

Washington | government printing office | 1885

Paper cover bearing title as above; inner title same, verso blank; text, pp. 131-143. 8°. 100 copies.

Department of the interior | United States geological survey | J. W. Powell director | The | manufacture of coke | by | Joseph D. Weeks | Abstract from "Mineral resources of the United States, | calendar years 1883 and 1884"—Albert Williams, jr., | chief of division of mining statistics | [Survey design] |

Washington | government printing office | 1885

Paper cover bearing title as above; inner title same, verso blank; text, pp. 144–213. 8° . 600 copies—the regular edition of 100, and 500 extras ordered by the author.

Department of the interior | United States geological survey | J. W. Powell director | Petroleum | by | S. H. Stowell | Abstract from "Mineral resources of the United States, | calendar years 1883 and 1884"—Albert Williams, jr., | chief of division of mining statistics | [Survey design] |

Washington | government printing office | 1885

Paper cover bearing title as above; inner title same, verso blank; text, pp. 214-232. 8°. 100 copies.

Department of the interior | United States geological survey | J. W. Powell director | Natural gas | Abstract from "Mineral resources of the United States, | calendar years 1883 and 1884"—Albert Williams, jr., | chief of division of mining statistics | [Survey design] |

Washington | government printing office | 1885

Paper cover bearing title as above; inner title same, verso blank; text pp. 233-245. 8°. 100 copies.

Department of the interior | United States geological survey | J. W. Powell director | The | manufacture of iron and steel | in the | United States | by | James M. Swank | vice-president American iron and steel association | Abstract from "Mineral resources of the United States, | calendar years 1883 and 1884"—Albert Williams, jr., | chief of division of mining statistics | [Survey design] |

Washington | government printing office | 1885

Paper cover bearing title as above; inner title same, verso blank; text, pp. 246-257. 8°. 1 figure (fig. 1 of the volume). 100 copies.

Department of the interior | United States geological survey | J. W. Powell director | Iron ores of the United States | by | James M. Swank | vice-president American iron and steel association | Abstract from "Mineral resources of the United States, | calendar years 1883 and 1884"—Albert Williams, jr., | chief of division of mining statistics | [Survey design] |

Washington | government printing office | 1885

Paper cover bearing title as above; inner title same, verso blank; text pp. 257-281. 8°. 100 copies.

Department of the interior | United States geological survey | J. W. Powell director | American | blast-furnace progress | by | John Birkinbine | Abstract from" Mineral resources of the United States, | calendar years 1883 and 1884 "—Albert Williams, jr., | chief of division of mining statistics | [Survey design] |

Washington | government printing office | 1885

Paper cover bearing title as above; inner title same, verso blank; text, pp. 290-311. 8°. 100 copies.

Department of the interior | United States geological survey | J. W. Powell director | Gold and silver | by | Albert Williams, jr., | Abstract from "Mineral resources of the United States, | calendar years 1883 and 1884"—Albert Williams, jr., | chief of division of mining statistics | [Survey design] |

Washington | government printing office | 1885

Paper cover bearing title as above; inner title same, verso blank; text, pp. 312-321. 8°. 1 figure (fig. 2 of the volume). 100 copies.

Department of the interior | United States geological survey | J. W. Powell director | The | copper industry | of the | United States | by | C. Kirchhoff, jr., | Abstract from "Mineral resources of the United

253

States, | calendar years 1883 and 1884"—Albert Williams, jr., | chief of division of mining statistics | [Survey design] |

Washington | government printing office | 1885

Paper cover bearing title as above; inner title same, verso blank; text, pp. 322– 374. 8^o. 1 figure (fig. 3 of the volume). 175 copies—the regular 100, and 75 extras ordered by the author.

Department of the interior | United States geological survey | J. W. Powell director | The | mines and reduction works | of | Butte city, Montana | by | Edward D. Peters, jr. | Abstract from "Mineral resources of the United States, | calendar years 1883 and 1884"—Albert Williams, jr., | chief of division of mining statistics | [Survey design] |

Washington | government printing office | 1885

Paper cover bearing title as above; inner title same, verso blank; text, pp. 374-396. 8°. 100 copies.

Department of the interior | United States geological survey | J. W. Powell director | The | cupola smelting of copper | in | Arizona | by | James Douglas, jr. | Abstract from "Mineral resources of the United States, calendar years 1883 and 1884"—Albert Williams, jr., | chief of division of mining statistics | [Survey design] |

Washington | government printing office | 1885

Paper cover bearing title as above; inner title same, verso blank; text, pp. 397-410. 8°. 100 copies.

Department of the interior | United States geological survey | J. W Powell director | The | lead industry | of the | United States | by | O Kirchhoff, jr. | Abstract from "Mineral resources of the United States | calendar years 1883 and 1884"—Albert Williams, jr., | chief of di vision of mining statistics | [Survey design] |

Washington | government printing office | 1885

Paper cover bearing title as above; inner title same, verso blank; text, pp. 411-440. 8°. 1 figure (fig. 4 of the volume). 100 copies.

Department of the interior | United States geological survey | J. W. Powell director | Lead slags | by | Malvern W. Iles | Abstract from "Mineral resources of the United States, | calendar years 1883 and 1884 "—Albert Williams, jr., | chief of division of mining statistics | [Survey design] |

Washington | government printing office | 1885

Paper cover bearing title as above; inner title same; verso blank; text, pp. 440-462. 8°. 1 figure (fig. 5 of the volume). 100 copies.

Department of the interior | United States geological survey | J. W. Powell director | Recent improvements | in | desilverizing lead | in the | United States | by | H. O. Hofman | Abstract from "Mineral resources of the United States, | calendar years 1883 and 1884"—Albert Williams, jr., | chief of division of mining statistics | [Survey design] | Washington | government printing office | 1885

Paper cover bearing title as above; inner title same, verso blank; text, pp. 462-473. 8°. 100 copies.

Department of the interior | United States geological survey | J. W. Powell director | The | zinc industry | of the | United States | by | C. Kirchhoff, jr. | Abstract from "Mineral resources of the United States, | calendar years 1883 and 1884"—Albert Williams, jr., | chief of division of mining statistics | [Survey*design] |

Washington | government printing office | 1885

Paper cover bearing title as above; inner title same, verso blank; text, pp. 474-491- 8°. 100 copies.

Department of the interior | United States geological survey | J. W. Powell director | Quicksilver | Abstract from "Mineral resources of the United States, | calendar years 1883 and 1884"—Albert Williams, jr., | chief of division of mining statistics | [Survey design] |

Washington | government printing office | 1885

Paper cover bearing title as above; inner title same, verso blank; text, pp. 492-503. 8°. 1 figure (fig. 6 of the volume). 100 copies.

Department of the interior | United States geological survey | J. W. Powell director | Quicksilver reduction | at | New Almaden | by | Samnel B. Christy | Abstract from "Mineral resources of the United States, | calendar years 1883 and 1884"—Albert Williams, jr., | chief of division of mining statistics | [Survey design] |

Washington | government printing office | 1885

Paper cover bearing title as above; inner title same, verso blank; text, pp. 503-536. 8°. 100 copies.

Department of the interior | United States geological survey | J. W. Powell director | Nickel | by | W. P. Blake | Abstract from "Mineral resources of the United States, | calender years 1883 and 1884"—Albert Williams, jr., | chief of division of mining statistics | [Survey design] |

Washington | government printing office | 1885

Paper cover bearing title as above; inner title same, verso blank; text, pp. 537-543. 8°. 100 copies.

Department of the interior | United States geological survey | J. W. Powell director | Cobalt | by | David T. Day | Abstract from "Mineral resources of the United States, | calendar years 1883 and 1884 "-Albert Williams, jr., | chief of division of mining statistics | [Survey design] |

Washington | government printing office | 1885

Paper cover bearing title as above; inner title same, verso blank; text, pp. 544-549. 8°. 100 copies.

Department of the interior | United States geological survey | J. W. Powell director | Manganese | by | David T. Day | Abstract from "Mineral resources of the United States, | calendar years 1883 and 1884"—Albert Williams, jr., | chief of division of mining statistics | [Survey design] |

Washington | government printing office | 1885

Paper cover bearing title as above; inner title same, verso blank; text, pp. 550-566. 8°. 100 copies.

Department of the interior | United States geological survey | J. W. Powell director | Chromium | by | David T. Day | Abstract from "Mineral resources of the United States, | calendar years 1883 and 1884"— Albert Williams, jr., | chief of division of mining statistics | [Survey . design] |

Washington | government printing office | 1885

Paper cover bearing title as above; inner title same, verso blank; text, pp. 567-573. -8°. 100 copies.

Department of the interior | United States geological survey | J. W____ Powell director | Tungsten | by | David T. Day | Abstract from "Min eral resources of the United States, | calendar years 1883 and 1884"_____ Albert Williams, jr., | chief of division of mining statistics | [Survey] design] |

Washington | government printing office | 1885

Paper cover bearing title as above; inner title same, verso blank; text, pp. 574-575. 8°. 100 copies.

Department of the interior | United States geological survey | J. W Powell director | Platinum | Abstract from "Mineral resources of the United States, | calendar years 1883 and 1884"—Albert Williams, jr., | | chief of division of mining statistics | [Survey design] |

Washington | government printing office | 1885

Paper cover bearing title as above; inner title same, verso blank; text, pp. 576-580. 8°. 100 copies.

Department of the interior | United States geological survey | J. W. Powell director | Iridium | by | William L. Dudley | Abstract from "Mineral resources of the United States, | calendar years. 1883 and 1884 "—Albert Williams, jr., | chief of division of mining statistics | [Survey design] |

Washington | government printing office | 1885

Paper cover bearing title as above; inner title same, verso blank; text, pp. 581-591. 8°. 100 copies.

Department of the interior | United States geological survey | J. W. Powell director | Tin | by | W. P. Blake | Abstract from "Mineral" resources of the United States, | calendar years 1883 and 1884"----- Albert Williams, jr., | chief of division of mining statistics | [Survey design] |

Washington | government printing office | 1885

Paper cover bearing title as above; inner title same, verso blank; text, pp. 592-640. 8°. 2 illustrations (figs. 7 and 8 of the volume) 175 copies—the regular 100, and 75 extras ordered by the author.

Department of the interior | United States geological survey | J. W. Powell director | Antimony | by | W. P. Blake | Abstract from "Mineral resources of the United States, | calendar years 1883 and 1884"— Albert Williams, jr., | chief of division of mining statistics | [Survey design] |

Washington | government printing office | 1885

Paper cover bearing title as above; inner title same, verso blank; text, pp. 641-653. 8°. 100 copies.

Department of the interior | United States geological survey | J. W. Powell director | Bismuth | Abstract from "Mineral resources of the United States, | calendar years 1883 and 1884"—Albert Williams, jr., | chief of division of mining statistics | [Survey design] |

Washington | government printing office | 1885

٨

Paper cover bearing title as above; inner title same, verso blank; text, pp. 654 and 655. 8°. 100 copies.

Department of the interior | United States geological survey | J.W. Powell director | Arsenic | Abstract from "Mineral resources of the United States, | calendar years 1883 and 1884"—Albert Williams, jr., | chief of division of mining statistics | [Survey design] |

Washington | government printing office | 1885

Paper cover bearing title as above; inner title same, verso blank; text, pp. 656-657. 8°. 100 copies.

Department of the interior | United States geological survey | J. W. Powell director | Aluminum | by | R. L. Packard | Abstract from "Mineral resources of the United States, | calendar years 1883 and 1884"— Albert Williams, jr., | chief of division of mining statistics | [Survey design] |.

Washington | government printing office | 1885

Paper cover bearing title as above; inner title same, verso blank; text, pp. 658-660. 8°. 100 copies.

Department of the interior | United States geological survey | J. W. Powell director | Clays | by | F. A. Wilber | Abstract from "Mineral resources of the United States, | calendar years 1883 and 1884"—Albert Williams, jr., | chief of division of mining statistics | [Survey design] |

Washington | government printing office | 1885

Paper cover bearing title as above; inner title same, verso blank; text, pp. 676-711. 8°. 100 copies.

Bull. 100-17

Department of the interior | United States geological survey | J. W. Powell director | Corundum and emery | by | T. M. Chatard | Abstract from "Mineral resources of the United States, | calendar years 1883 and 1884"—Albert Williams, jr., | chief of division of mining statistics | [Survey design] |

Washington | government printing office | 1885

Paper cover bearing title as above; inner title same, verso blank; text, pp. 714-720. 8°. 100 copies.

Department of the interior | United States geological survey | J. W. Powell director | Precious stones | by | George F. Kunz | Abstract from "Mineral resources of the United States, | calendar years 1883 and 1884"—Albert Williams, jr., | chief of division of mining statistics | [Survey design] |

Washington | government printing office | 1885

Paper cover bearing title as above; inner title same, verso blank; text, pp. 723-782. 8°. 1,150 copies—the regular 100, and 1,050 extras ordered by the author.

Department of the interior | United States geological survey | J. W. Powell director | Salt | by | Albert Williams, jr., | Abstract from "Mineral resources of the United States, | calendar years 1883 and 1884"— Albert Williams, jr., | chief of division of mining statistics | [Survey design] |

Washington | government printing office | 1885

Paper cover bearing title as above; inner title same, verso blank; text, pp. 827-850. 8° . 100 copies.

Department of the interior | United States geological survey | J.W. Powell director | Bromine | by | David T. Day | Abstract from "Mineral resources of the United States, | calendar years 1883 and 1884"— Albert Williams, jr., | chief of division of mining statistics | [Survey design] |

Washington | government printing office | 1885

Paper cover bearing title as above; inner title same, verso blank; text, pp. 851-853. 8°. 100 copies.

Department of the interior | United States geological survey | J. W. Powell director | Iodine | by | David T. Day | Abstract from "Mineral resources of the United States, | calendar years 1883 and 1884"— Albert Williams, jr., | chief of division of mining statistics | [Survey design] |

Washington | government printing office | 1885

Paper cover bearing title as above; inner title same, verso blank; text, pp. 854-858. 8°. 100 copies. Department of the interior | United States geological survey | J. W. Powell director | Borax | Abstract from "Mineral resources of the United States, | calendar years 1883 and 1884"—Albert Williams, jr., | chief of division of mining statistics | [Survey design] |

Washington | government printing office | 1885

٠..

Paper cover bearing title as above; inner title same, verso blank; text, pp. 859-863. 8°. 100 copies.

Department of the interior | United States geological survey | J. W. Powell director | Sulphur | by | David T. Day | Abstract from "Mineral resources of the United States, | calendar years 1883 and 1884"— Albert Williams, jr., | chief of division of mining statistics | [Survey design] |

Washington | government printing office | 1885

Paper cover bearing title as above; inner title same, verso blank; text, pp. 864-876. 8°. 100 copies.

Department of the interior | United States geological survey | J. W. Powell director | Pyrites | by | William Martyn | Abstract from "Mineral resources of the United States, | calendar years 1883 and 1884"— Albert Williams, jr., | chief of division of mining statistics | [Survey design] |

Washington | government printing office | 1885

Paper cover hearing title as above; inner title same, verso blank; text, pp.877-905. 8°. 100 copies.

Department of the interior | United States geological survey | J. W. Powell director | Mica | by | F. W. Olarke | Abstract from "Mineral resources of the United States, | calendar years 1883 and 1884"—Albert Williams, jr., | chief of division of mining statistics | [Survey design] |

Washington | government printing office | 1885

Paper cover bearing title as above; inner title same, verso blank; text, pp. 906-912. 8°. 100 copies.

Department of the interior | United States geological survey | J. W. Powell director | Graphite | by | John A. Walker | Abstract from "Mineral resources of the United States, | calendar years 1883 and 1884"—Albert Williams, jr., | chief of division of mining statistics | [Survey design] |

Washington | government printing office | 1885

Paper cover bearing title as above; inner title same, verso blank; text, pp. 915-919. 8°. 100 copies.

Department of the interior | United States geological survey | J. W. Powell director | The | asphaltum deposits | of | California | by | E. W. Hilgard | Abstract from "Mineral resources of the United States, |

calendar years 1883 and 1884"—Albert Williams, jr., | chief of division of mining statistics | [Survey design] |

Washington | government printing office | 1885

Paper cover bearing title as above; inner title same, verso blank; text, pp. 937-948. 8°. 150 copies—the regular 100, and 50 extras ordered by the author.

Department of the interior | United States geological survey | J. W. Powell director | Glass materials | by | Joseph D. Weeks | Abstract from "Mineral resources of the United States, | calendar years 1883 and 1884"—Albert Williams, jr., | chief of division of mining statistics | [Survey design] |

Washington | government printing office | 1885

Paper cover bearing title as above; inner title same, verso blank; text, pp. 958-977. 8°. 175 copies—the regular 100 and 75 extras ordered by the author.

Department of the interior | United States geological survey | J. W. Powell director | Mineral waters | by | A. C. Peale | Abstract from "Mineral resources of the United States, | calendar year 1883 and 1884"—Albert Williams, jr., | chief of division of mining statistics | [Survey design] |

Washington | government printing office | 1885

Paper cover bearing title as above; inner title same, verso blank; text, pp. 978-, 987. 8°. 250 copies—the regular 100 and 150 extras ordered by the author.

Department of the interior | United States geological survey | J. W. Powell director | Historical sketch of mining law | by | Rossiter W. Raymond | Abstract from "Mineral resources of the United States, | calendar years 1883 and 1884"—Albert Williams, jr., | chief of division of mining statistics | [Survey design] |

Washington | government printing office | 1885

Paper cover hearing title as above; inner title same, verso blank; text, pp. 988-1004. 8°. 100 copies.

MINERAL RESOURCES 1885.

[Survey design] | Department of the interior | United States geological survey | J. W. Powell, director | Mineral products of the United States | calendar years 1882, 1883, 1884, and 1885.

Colophon: Division of mining statistics, | Washington, D. C., August 27, 1886.

One sheet, folio. A tabulation of the quantities and values of the various mineral products of the country for the years named. 2,500 copies issued by the department.

Department of the interior | United States geological survey | J. W. Powell, director | Mineral resources | of the | United States | calendar year 1885 | [Albert Williams, jr., and David Talbot Day, chiefs of] division of mining statistics and technology | [Survey design] |

Washington | government printing office | 1886

WARMAN.]

Advertisement of the publications of the survey, 2 unpaged leaves, verso of last one "notice"; title as above, verso blank; contents, pp. iii-iv; letter of transmittal to the director, by David T. Day, geologist in charge, p. v; introductory, pp. vi-vii, verso blank; summary, pp. 1-9; text, pp. 10-557, verso blank; index, pp. 559-576. 8°. "Fig. 2" occupies p. 205, "Fig. 6" p. 287, and a "map" p. 308; these are the only illustrations in the volume.

CONTENTS.

Page. Sammary..... 1-9 Coal, by Charles A. Ashburner..... 10.78 Twenty-one years of progress in the manufacture of iron and stoel in the United States, by James M. Swank...... 180-195 Iron in the Rocky mountain division, by F. F. Chisolm..... 106 Iron on the Pacific coast, by C. G. Yale..... 196-199 Copper. The copper industry of the United States, by C. Kirchhoff, jr 208-243 366 Tungsten, by David T. Day..... Arsenic..... 386 Bismuth..... 390 Buhrstones..... 428 Infusorial earth 433 Pumice stone 433 Marls..... 464 Feldspar, by William C. Day..... 523

6,000 copies published—3,000 under the law relating to survey publications and 3,000 by order of the secretary of the interior. Sold by the director of the survey at 40 cents a copy, the actual cost of publication as estimated by the public printer.

Documentary edition as follows:

49th congress, | 2d session. | House of representatives. | Mis. doc. | no. 146. | Department of the interior | United States geological survey | J. W. Powell, director | Mineral resources | of the | United States | calendar year 1885 | division of mining statistics and technology | [Survey design] |

Washington | government printing office | 1886

Title as above, verso blank; then follow advertisement, title, contents, letter of transmittal, etc., as in the other edition.

1,900 copies published, being the "usual number" edition, about 800 of which were issued unbound, as described above; the remainder were printed later and bound in sheep as vol. 6 of the "Miscellaneous documents of the house of representatives for the second session of the forty-ninth congress."

Of some of the more important papers comprising this volume brief abstracts were issued, usually "subject to revision," in advance of the volume; and of most of the papers 100 copies were issued separately for gratuitous distribution, as follows:

SEPARATES FROM MINERAL RESOURCES 1885.

Department of the interior | United States geological survey | J. W. Powell, director | Coal | by | Chas. A. Ashburner | Abstract from "Mineral resources of the United States, | calendar year 1885"—Division of mining | statistics and technology | [Survey design] |

Washington | government printing office | 1886

Paper cover bearing title as above; inner title same, verso blank; text, pp. 10-73. 8°. 100 copies.

Department of the interior | United States geological survey | J. W. Powell, director | The | manufacture of coke | by | Jos. D. Weeks | Abstract from "Mineral resources of the United States, | calendar year 1885"—Division of mining | statistics and technology | [Survey design] |

Washington | government printing office | 1886.

Paper cover bearing title as above; inner title same, verso blank; text, pp. 74-129. 8°. 100 copies.

Department of the interior | United States geological survey | J. W. Powell, director | Petroleum | by | S. H. Stowell | Abstract from "Mineral resources of the United States, | calendar year 1885"—Division of mining | statistics and technology | [Survey design]]

Washington | government printing office | 1886

Paper cover bearing title as above; inner title same, verso blank; text, pp. 130–151. 8^{-/-}. 100 copies.

Department of the interior | United States geological survey | J. W. Powell, director | Natural gas | by | Jos. D. Weeks | Abstract from "Mineral resources of the United States, | calendar year 1885"—Division of mining | statistics and technology | [Survey design] |

Washington | government printing office | 1886

Paper cover bearing title as above; inner title same, verso blank; text, pp. 155-179. 8°. 100 copies.

Department of the interior | United States geological survey | J.W. Powell, director | Gold and silver | by | David T. Day | Abstract from "Mineral resources of the United States, | calcudar year 1885"—Division of mining | statistics and technology | [Survey design] |

Washington | government printing office | 1886

Paper cover bearing title as above; inner title same, verso blank; text, pp. 200-207. 8°. 100 copies.

Department of the interior | United States geological survey | J. W. Powell, director | The | copper industry | of the | United States | by | C. Kirchhoff, jr. | Abstract from "Mineral resources of the United States, | calendar year 1885"—Division of mining | statistics and technology | [Survey design] |

Washington | government printing office | 1886

Paper cover bearing title as above; inner title same, verso blank; text, pp. 208-243. 8°. 100 copies.

Department of the interior | United States geological survey | J. W. Powell, director | The | lead industry | of the | United States | by | C. Kirchhoff, jr. | Abstract from "Mineral resources of the United States, | calendar year 1885"—Division of mining | statistics and technology | [Survey design] |

Washington | government printing office | 1886

Paper cover bearing title as above; inner title same, verso blank; text, pp. 244-271. 8°. 100 copies.

Department of the interior | United States geological survey | J. W. Powell, director | The | zinc industry | of the | United States | by | C. Kirchhoff, jr. | Abstract from "Mineral resources of the United States, | calendar year 1885"—Division of mining | statistics and technology | [Survey design] |

Washington | government printing office | 1886

Paper cover bearing title as above; inner title same, verso blank; text, pp. 272-283. 8°. 100 copies.

Department of the interior | United States geological survey | J. W. Powell, director | Quicksilver | Abstract from "Mineral resources of the United States, | calendar year 1885"—Division of mining | statistics and technology | [Survey design] |

Washington | government printing office | 1886

Paper cover bearing title as above; inner title same, verso blank; text, pp. 284-296. 8°. 100 copies.

Department of the interior | United States geological survey | J. W. Powell, director | Nickel | Abstract from "Mineral resources of the United States, | calendar year 1885"—Division of mining | statistics and technology | [Survey design] |

Washington | government printing office | 1886

Paper cover bearing title as above; inner title same, verso blank; text, pp. 297-302. 8³. 100 copies.

Department of the interior | United States geological survey | J. W. Powell, director | Manganese | by | Jos. D. Weeks | Abstract from "Mineral resources of the United States, | calendar year 1885"—Division of mining | statistics and technology | [Survey design] |

Washington | government printing office | 1886

Paper cover bearing title as above; inner title same, verso blank; text, pp. 303-356. 8°. 100 copies.

Department of the interior | United States geològical survey | J. W. Powell, director | Chromium | by | David T. Day | Abstract from "Mineral resources of the United States, | calendar year 1885"—Division of mining | statistics and technology | [Survey design] |

Washington | government printing office | 1886

Paper cover bearing title as above; inner title same, verso blank; text, pp. 357-360. 8°. 100 copies.

Department of the interior | United States geological survey | J. W. Powell, director | Cobalt | by | David T. Day | Abstract from "Mineral resources of the United States, | calender year 1885"—Division of mining | statistics and technology | [Survey design] |

Washington | government printing office | 1886

Paper cover bearing title as above; inner title same, verso blank; text, pp. 361-365. 8°. 100 copies.

Department of the interior | United States geological survey | J. W. Powell, director | Platinum and iridium | Abstract from "Mineral resources of the United States, | calendar year 1885"—Division of mining | statistics and technology | [Survey design] |

Washington | government printing office | 1886

Paper cover bearing title as above; inner title same, verso blank; text, pp. 367-369. 8°. 100 copies.

Department of the interior | United States geological survey | J. W. Powell, director | Tin | Abstract from "Mineral resources of the United States, | calendar year 1885"—Division of mining | statistics and technology | [Survey design] |

Washington | government printing office | 1886

Paper cover bearing title as above; inner title same, verso blank; text, pp. 370-385. 8°. 100 copies. Department of the interior | United States geological survey | J. W. Powell, director | Aluminum | by | R. L. Packard | Abstract from "Mineral resources of the United States, | calendar year 1885"— Division of mining | statistics and technology | [Survey design] |

Washington | government printing office | 1886

Paper cover bearing title as above; inner title same, verso blank; text, pp. 390-392. 8°. 100 copies.

Department of the interior | United States geological survey | J. W. Powell, director | Structural materials | by | Henry S. Sproull | Abstract from "Mineral resources of the United States, | calendar year 1885"—Division of mining | statistics and technology | [Survey design] |

Washington | government printing office | 1886

Paper cover bearing title as above; inner title same, verso blank; text, pp. 395-427. 8°. 100 copies.

Department of the interior | United States geological survey | J. W. Powell, director | Clays | by | Henry S. Sproull | Abstract from "Mineral resources of the United States, | calendar year 1885"—Division of mining | statistics and technology | [Survey design] |

Washington | government printing office | 1886

Paper cover bearing title as above; inner title same, verso blank: text, pp. 414-427. 8°. 100 copies.

Department of the interior | United States geological survey | J. W. Powell, director | Novaculite | by | George M. Turner | Abstract from "Mineral resources of the United States, | calendar year 1885"—Division of mining | statistics and technology | [Survey design] |

Washington | government printing office | 1886

Paper cover bearing title as above; inner title same, verso blank; text, pp. [433]-436. 8°. 100 copies.

Department of the interior | United States geological survey | J. W. Powell, director | Precious stones | by | George F. Kunz | Abstract from "Mineral resources of the United States, | calendar year 1885"— Division of mining | statistics and technology | [Survey design] |

Washington | government printing office | 1886

Paper cover bearing title as above; inner title same, verso blank; text, pp. 437-444. 8°. 100 copies.

Department of the interior | United States geological survey | J. W. Powell, director | Fertilizers | Abstract from "Mineral resources of the United States, | calendar year 1885 "—Division of mining | statistics and technology | [Survey design] |

Washington | government printing office | 1886

.

Paper cover bearing title as above; inner title same, verso blank; text, pp. 445-473. 8°. 100 copies.

Department of the interior | United States geological survey | J. W. Powell, director | Salt | Abstract from "Mineral resources of the United States, | calendar year 1885"—Division of mining | statistics and technology | [Survey design] |

Washington | government printing office | 1886

Paper cover bearing title as above; inner title same, verso blank; text, pp. 474-485. 8°. 100 copies.

Department of the interior | United States geological survey | J. W. Powell, director | Bromine | by | David T. Day | Abstract from "Mineral resources of the United States, | calendar year 1885"—Division of mining | statistics and technology | [Survey design] |

Washington | government printing office | 1886

Paper cover bearing title as above; inner title same, verso blank; text, pp. 486-487. 8°. 100 copies.

Department of the interior | United States geological survey | J. W. Powell, director | Iodine | by | David T. Day | Abstract from "Mineral resources of the United States, | calendar year 1885"—Division of mining | statistics and technology | [Survey design] |

Washington | government printing office | 1886

Paper cover bearing title as above; inner title same, verso blank; text, pp. 488-490. 8°. 100 copies.

Department of the interior | United States geological survey | J. W. Powell, director | Borax | Abstract from "Mineral resources of the United States, | calendar year 1885"—Division of mining | statistics and technology | [Survey design] |

Washington | government printing office | 1886

Paper cover bearing title as above; inner title same, verso blank; text, pp. 491-493. 8°. 100 copies.

Department of the interior | United States geological survey | J. W. Powell, director | Sulphur | by | William C. Day | Abstract from "Mineral resources of the United States, | calendar year 1885"—Division of mining | statistics and technology | [Survey design] |

Washington | government printing office | 1886

Paper cover bearing title as above; inner title same, verso blank; text, pp. 494-500. 8°. 100 copies.

Department of the interior | United States geological survey | J. W. Powell, director | Pyrites | by | Herbert J. Davis | Abstract from "Mineral resources of the United States, | calendar year 1885"—Division of mining | statistics and technology | [Survey design] |

Washington | government printing office | 1886

Paper cover bearing title as above; inner title same, verso blank; text, pp. 508-517. 8°. 100 copies. WARMAR.]

Department of the interior | United States geological survey | J. W. Powell, director | Mica | Abstract from "Mineral resources of the United States, | calendar year 1885"—Division of mining | statistics and technology | [Survey design] |

Washington | government printing office | 1886

Paper cover bearing title as above; inner title same, verso blank; text, pp. 518-520. 8°. 100 copies.

Department of the interior | United States geological survey | J. W. Powell, director | Mineral paints | by | Marcus Benjamin | Abstract from "Mineral resources of the United States, | calendar year 1885"— Division of mining | statistics and technology | [Survey design] |

Washington | government printing office | 1886

Paper cover bearing title as above; inner title same, verso blank; text, pp. 524-533. 8°. 100 copies.

Department of the interior | United States geological survey | J. W. Powell, director | Mineral waters | by | A. C. Peale | Abstract from "Mineral resources of the United States, | calendar year 1885"—Division of mining | statistics and technology | [Survey design] |

Washington | government printing office | 1886

Paper cover bearing title as above; inner title same, verso blank; text, pp. 536-543. 8°. 100 copies.

Department of the interior | United States geological survey | J. W. Powell, director | Glass materials | by | Jos. D. Weeks | Abstract from "Mineral resources of the United States, | calendar year 1885"—Division of mining | statistics and technology | [Survey design] |

Washington | government printing office | 1886

Paper cover bearing title as above; inner title same, verso blank; text, pp. 544-557. 8°. 100 copies.

MINERAL RESOURCES 1886.

[Survey design] | Department of the interior | United States geological survey | J. W. Powell, director | Mineral products of the United States | calendar years 1882 to 1886.

Colophon: Washington, D. C., December 15, 1887. | David T. Day, | chief of division of mining statistics.

One sheet, folio. A tabulation of the quantities and values of the various mineral products of the country for the years named. 3,000 copies issued by the department.

Department of the interior | United States geological survey | J. W. Powell, director | Mineral resources | of the | United States | calendar year | 1886 | David T. Day | chief of division of mining statistics and technology | [Survey design] |

Washington | government printing office | 1887

Advertisement of the publications of the survey, 2 unpaged leaves; 1 leaf with recto blank and verso bearing a "notice" in relation to this series of reports; title as above, verso blank; contents, pp. iii-iv; letter of transmittul, p. v, verso blank; introductory, pp. vii-viii; summary, pp. 1-10; text, pp. 11-790; index, pp. 791-813.-8°. Fig. 1 occupies p. 107 and Fig. 2 p. 165.

CONTENTS.

.

.

•	Page.
Summary	1-10
Iron	11-103
The American iron trade in 1886, by James M. Swank	11-22
The American iron industry from the beginning in 1619 to 1886, by James M. Swank	23-38
The iron ores east of the Mississippl river, by John Birkinbine	39-103
Gold and silver	
Copper, by C. Kirchhoff. jr	109-139
Lead, by C. Kirchhoff, jr	140-153
Zine, by C. Kirchhoff, jr	
Quicksilver	
Nickel	169-173
Cobalt	
Chromium	176-179
Manganese, by Jos. D. Weeks	180-213
Tin	214-217
Tungsteu	218-219
Aluminum, by R. L. Packard	220-221
Platinum and iridium	222-223
Coal, by Charles A. Ashburner	224-377
The manufacture of coke, by Jos. D. Weeks	
Petroleum, by Jos. D. Weeks	
Natural gas, by Jos. D. Weeks	188-516
Structural materials, by Wm. C. Day	517-580
Abrasive materials	
Buhrstones, by William A. Raborg	581582
Grindstones, by William A. Raborg	582-5fő
Corundum, by William A. Raborg	585- 586
Infusorial earth	587588
Novaculite, by George M. Turner	589-5 94
Precious stones, by George F. Kunz	
Fertilizers	
Phosphate rock	60761 🖛
The fertilizer trade in North Carolina in 1886, by W. B. Phillips	611-01
Marls	619-62
Gypsum	620-62
Manufactured fertilizers	623-6===
Salt, by William A. Raborg	628-6
Bromine	642-6#
Sulphur, by Wm. C. Day	
Tellurium	
Pyrites, by Richard P. Rothwell	
Phosphorus, by George M. Turner	
Borax	
Alum	
Bluestone	
Copperas	684-6
Graphite, by William A. Raborg	686-
Lithographic stone	
Fluorspar	
Magnesium	
Strontium	699
Feldspar, by Wm. C. Day	
Mineral paints, by Marcus Benjamin	702 —
Mineral waters, by A. C. Peale	715
Mining law, by E. R. L. Gould	72

6,000 copies published—3,000 under the law relating to survey publications and 3,000 by order of the secretary of the interior. Sold by the director of the survey at 50 cents a copy, the actual cost of publication as estimated by the public printer.

Documentary edition as follows:

ι.

WARMAN.]

50th congress, | 1st session. | House of representatives. | Mis. doc. | no. 42. | Department of the interior | United States geological survey | J. W. Powell, director | Mineral resources | of the | United States | calendar year | 1886 | David T. Day | chief of division of mining statistics and technology | [Survey design] |

Washington | government printing office | 1887

Title as above, verso blank; "Notice" in relation to this series of reports, verso blank, 1 l.; advertisement of the publications of the survey, 2 unpaged leaves; contents, letter of transmittal, and remainder of collation as in the other edition.

1,734 copies published, the "usual number" edition, about 600 of which were delivered unbound; the remainder were printed later and bound in sheep as a part of vol. 2 of the "Miscellaneous documents of the house of representatives for the first session of the fiftieth congress."

Of some of the more important papers comprising this volume brief abstracts were issued, usually "subject to revision," in advance of the volume; and of most of the papers 100 copies were issued separately, for gratuitous distribution, as follows:

SEPARATES FROM MINERAL RESOURCES 1886.

Department of the interior | United States geological survey | J. W. Powell, director | Summary | of the | mineral products | of the United States | Abstract from "Mineral resources of the United States, | calendar year 1886"—David T. Day, chief of the | division of mining statistics and technology | [Survey design] |

Washington | government printing office | 1887

Paper cover bearing title as above; inner title same, verso blank; text, pp. 1-10. 8°. 100 copies.

Department of the interior | United States geological survey | J. W. Powell, director | The American iron trade | by | James M. Swank | Abstract from "Mineral resources of the United States, | calendar year 1886"—David T. Day, chief of the | division of mining statistics and technology | [Survey design] |

Washington | government printing office | 1887

Paper cover bearing title as above; inner title same, verso blank; text, pp. 11-38. 8°. 100 copies.

Department of the interior | United States geological survey | J. W. Powell, director | The iron ores | east of the Mississippi river | by | John Birkinbine | Abstract from "Mineral resources of the United States, | calendar year 1886"—David T. Day, chief of the | division of mining statistics and technology | [Survey design] |

Washington | government printing office | 1887

l'aper cover bearing title as above; inner title same, verso blank; text, pp. 39-103 (and p. 104, which contains the beginning of the article on "Gold and silver"). 8°. 100 copies.

Department of the interior | United States geological survey | J. W. Powell, director | Gold and silver | by | James P. Kimball | Abstract from "Mineral resources of the United States, | calendar year 1886"— David T. Day, chief of the | division of statistics and technology | [Survey design] |

Washington | government printing office | 1887

Paper cover bearing title as above; inner title same, verso beginning of text; text, pp. 104-108. 8°. 100 copies.

Department of the interior | United States geological survey | J. W. Powell, director | Copper | by | C. Kirchhoff, jr. | Abstract from "Mineral resources of the United States, | calendar year 1886"—David T. Day, chief of the | division of mining statistics and technology | [Survey design] |

Washington | government printing office | 1887

Paper cover bearing title as above; inner title same, verso blank; text, pp. 109-139 (and p. 140, which contains the beginning of the article on "Lead"). 8°. 100 copies.

Department of the interior | United States geological survey | J. W. Powell, director | Lead | by | C. Kirchhoff, jr. | Abstract from "Mineral resources of the United States, | calendar year 1886"—David T. Day, chief of the | division of mining statistics and technology | [Survey design] |

Washington | government printing office | 1887

Paper cover bearing title as above; inner title same, verso beginning of text; 'text, pp. 140-153 (and p. 154, which contains the beginning of the article on "Zinc"). 8°. 100 copies.

Department of the interior | United States geological survey | J. W. Powell, director | Zinc | by | C. Kirchhoff, jr. | Abstract from "Mineral resources of the United States, | calendar year 1886"—David T. Day, chief of the | division of mining statistics and technology | [Survey design] |

Washington | government printing office | 1887

Paper cover bearing title as above; inner title same, verso beginning of text; text; pp. 154-159 (and p. 160, which contains the beginning of the article on "Quick-silver"). 8°. 100 copies.

Department of the interior | United States geological survey | J. W. Powell, director | Quicksilver | Abstract from "Mineral resources of the United States, | calendar year 1886"—David T. Day, chief of the | division of mining statistics and technology | [Survey design] |

Washington | government printing office | 1887

Paper cover bearing title as above; inner title same, verso beginning of text; text pp. 160-168. 8. 100 copies.

Department of the interior | United States geological survey | J. W. Powell, director | Nickel and cobalt | Abstract from "Mineral resources of the United States, | calendar year 1886"—David T. Day, chief of the | division of mining statistics and technology | [Survey design] |

Washington | government printing office | 1887

Paper cover bearing title as above; inner title same, verso blank; text, pp. 169-175 (and p. 176, which contains the beginning of the article on "Chromium"). 8°. 100 copies.

Department of the interior | United States geological survey | J. W. Powell, director | Chromium | Abstract from "Mineral resources of the United States, | calendar year 1886"—David T. Day, chief of the | division of mining statistics and technology | [Survey design] |

Washington | government printing office | 1887

Paper cover bearing title as above; inner title same, verso beginning of text; text, pp. 176-179 (and p. 180, which contains the beginning of the article on "Manganese"). 8° . 100 copies.

Department of the interior | United States geological survey | J.W. Powell, director | Manganese | by | Jos. D. Weeks | Abstract from "Mineral resources of the United States, | calendar year 1886"— David T. Day, chief of the | division of mining statistics and technology | [Survey design] |

Washington | government printing office | 1887

Paper cover bearing title as above; inner title same, verso beginning of text; text, pp. 180-213 (and p. 214, which contains the beginning of the article on "Tin"). 8°. 100 copies.

Department of the interior | United States geological survey | J. W. Powell, director | Tin, tungsten, aluminum | and | platinum | Abstract from "Mineral resources of the United States, | calendar year 1886"— David T. Day, chief of the | division of mining statistics and technology | [Survey design] |

Washington | government printing office | 1887

Paper cover bearing title as above; inner title same, verso beginning of text; text, pp. 214-223 (and p. 224, which contains the beginning of the article on "Coal") 8°. 100 copies.

Department of the interior | United States geological survey | J. W. Powell, director | Coal | by | Chas. A. Ashburner | Abstract from "Mineral resources of the United States, | calendar year 1886"—David T. Day, chief of the | division of mining statistics and technology | [Survey design] |

Washington | government printing office | 1887

Paper cover bearing title as above; inner title same, verso beginning of text; text, pp. 224-377 (and p. 378, which contains the beginning of the article on "The manufacture of coke"). 8°. 100 copies.

Department of the interior | United States geological survey | J. W. Powell, director | The | manufacture of coke | by | Jos. D. Weeks | Ab-

e

stract from "Mineral resources of the United States, | calendar year 1886"—David T. Day, chief of the | division of mining statistics and 'technology | [Survey design] |

Washington | government printing office | 1887

Paper cover bearing title as above; inner title same, verso beginning of text; text, pp. 378-438. 8°. 100 copies.

Department of the interior | United States geological survey | J. W. Powell, director | Petroleum | by | Jos. D. Weeks | Abstract from "Mineral resources of the United States, | calendar year 1886"—David T. Day, chief of the | division of mining statistics and technology | [Survey design] |

Washington | government printing office | 1887

Paper cover bearing title as above; inner title same, verso blank; text, pp. 439-487 (and p. 488, which contains the beginning of the article on "Natural gas"). 8°. 100 copies.

Department of the interior | United States geological survey | J. W. Powell, director | Natural gas | by | Jos. D. Weeks | Abstract from "Mineral resources of the United States, | calendar year 1886"—David T. Day, chief of the | division of mining statistics and technology | [Survey design] |

Washington | government printing office | 1887

Paper cover bearing title as above; inner title same, verso beginning of text; text, pp. 488-516. 8°. 100 copies.

Department of the interior | United States geological survey | J. W. Powell, director | Structural materials | by | William C. Day | Abstract from "Mineral resources of the United States | calendar year 1886"—David T. Day, chief of the | division of mining statistics and technology | [Survey design] |

Washington | government printing office | 1887

Paper cover bearing title as above; inner title same, verso blank; text, pp. 517-580. 8°. 100 copies.

Department of the interior | United States geological survey | J. W. Powell, director | Abrasive materials | by | William A. Raborg | Abstract from "Mineral resources of the United States, | calendar year 1886"—David T. Day, chief of the | division of mining statistics and technology | [Survey design] |

Washington | government printing office | 1887

Paper cover bearing title as above; inner title same, verso blank; text, pp. 581–594. 8%. 100 copies.

Department of the interior | United States geological survey | J.-W. Powell, director | Novaculite | by | George M. Turner | Abstract from "Mineral resources of the United States, | calendar year 1886"—David T. Day, chief of the | division of mining statistics and technology | [Survey design] |

Washington | government printing office | 1887

Paper cover bearing title as above; inner title same, verso blank; text, pp. 589-594. 8°. 100 copies.

Department of the interior | United States geological survey | J. W. Powell, director | Precious stones | by | George F. Kunz | Abstract from "Mineral resources of the United States, | calendar year 1886"— David T. Day, chief of the | division of mining statistics and technology

| [Survey design] |

Washington | government printing office | 1887

Paper cover bearing title as above; inner title same, verso blank; text, pp, 595-605 (and p. 606, which contains the beginning of the article on "Fertilizers"). 8°. 100 copies.

Department of the interior | United States geological survey | J. W. Powell, director | Fertilizers | Abstract from "Mineral resources of the United States, | calendar year 1886"—David T. Day, chief of the | division of mining statistics and technology | [Survey design] |

Washington | government printing office | 1887

Paper cover bearing title as above; inner title same, verso beginning of text; text, pp. 606-627 (and p. 628, which contains the beginning of the article on "Salt"). 8°. 100 copies.

Department of the interior | United States geological survey | J. W. Powell, director | Salt | by | William A. Raborg | Abstract from "Mineral resources of the United States, | calendar year 1886"— David T. Day, chief of the | division of mining statistics and technology | [Survey design] |

Washington | government printing office | 1887

Paper cover bearing title as above; inner title same, verso beginning of text; text, pp. 628-641 (and p. 642, which contains the beginning of the article on "Bromine"). 8°. 100 copies.

Department of the interior | United States geological survey | J. W. Powell, director | Bromine | Abstract from "Mineral resources of the United States, | calendar year 1886"—David T. Day, chief of the | division of mining statistics and technology | [Survey design] |

Washington | government printing office | 1887

Paper cover bearing title as above; inner title same, verso beginning of text; text, pp. 642-643 (and p. 644, which contains the beginning of the article on "Sulphur"). 8°. 100 copies.

Department of the interior | United States geological survey | J. W. Powell, director | Sulphur | by | William C. Day | Abstract from "Min-Bull. 100-18

eral resources of the United States, | calendar year 1886"—David T. Day, chief of the | division of mining statistics and technology | [Survey design] |

Washington | government printing office | 1887

Paper cover bearing title as above; inner title same, verso beginning of text; text, pp. 644-647 (and p. 648, which contains the beginning of the article on "Tellurium"). 8°. 100 copies.

Department of the interior | United States geological survey | J. W. Powell, director | Pyrites | by | Richard P. Rothwell | Abstract from "Mineral resources of the United States, | calendar year 1886"—David T. Day, chief of the | division of mining statistics and technology | [Survey design] |

Washington | government printing office | 1887

Paper cover bearing title as above; inner title same, verso beginning of text; text, ~... pp. 650-675 (and p. 676, which contains the beginning of the article on "Phosphorus"). 8°. 100 copies.

Department of the interior | United States geological survey | J. W. Powell, director | Borax, alum, bluestone | and | copperas | Abstract from "Mineral resources of the United States, | calendar year 1886"— David T. Day, chief of the | division of mining statistics and technology | [Survey design] |

Washington | government printing office | 1887

Paper cover bearing title as above; inner title same, verso beginning of text; text, pp. 678-685 (and p. 686, which contains the beginning of the article on "Graphite"). 8°. 100 copies.

Department of the interior | United States geological survey | J.W. Powell, director | Graphite | by | William A. Raborg | Abstract from "Mineral resources of the United States, | calendar year 1886"—David T. Day, chief of the | division of mining statistics and technology | [Survey design] |

Washington | government printing office | 1887

Paper cover bearing title as above; inner title same, verso beginning of text; text, pp. 686-689 (and p. 690, which contains the beginning of the article on "Lithographic stone"). 8³. 100 copies.

Department of the interior | United States geological survey | J.W. Powell, director | Fluorspar | Abstract from "Mineral resources of the United States, | calendar year 1886"—David T. Day, chief of the | division of mining statistics and technology | [Survey design] |

Washington | government printing office | 1887.

Paper cover bearing title as above; inner title same, verso beginning of text; text, pp. 692-693 (and p. 694, which contains the beginning of the article on "Magnesium"). 8°. 100 copies.

Department of the interior | United States geological survey | J. W. Powell, director | Magnesium | Abstract from "Mineral resources of

L

WARMAN.]

the United States, | calendar year 1886"—David T. Day, chief of the | division of mining statistics and technology | [Survey design] |

Washington | government printing office | 1887

Paper cover bearing title as above; inner title same, verso beginning of text; text, pp. 694-698. 8°. 100 copies.

Department of the interior | United States geological survey | J. W. Powell, director | Mineral paints | by | Marcus Benjamin | Abstract from "Mineral resources of the United States, | calendar year 1886"— David T. Day, chief of the | division of mining statistics and technology | [Survey design] |

Washington | government printing office | 1887

Paper cover bearing title as above; inner title same, verso beginning of text; text, pp. 704-714. 8°. 100 copies.

Department of the interior | United States geological survey | J. W. Powell, director | Mineral waters | by | A. C. Peale | Abstract from "Mineral resources of the United States, | calendar year 1886"— David T. Day, chief of the | division of mining statistics and technology | [Survey design] |

Washington | government printing office | 1887

Paper cover bearing title as above; inner title same, verso blank; text, pp. 715–721 (and p. 722, which contains the beginning of the article on "Mining law"). 8°. 100 copies.

Department of the interior | United States geological survey | J. W. Powell, director | Mining law | by | Elgin R. L. Gould | Abstract from "Mineral resources of the United States, | calendar year 1886"— David T. Day, chief of the | division of mining statistics and technology | [Survey design] |

Washington | government printing office | 1887

Paper cover hearing title as above; inner title same, verso beginning of text; text, pp. 722-790. 8°. 100 copies.

MINERAL RESOURCES 1887.

[Survey design] | Department of the interior | United States geological survey | J. W. Powell, director | Mineral products of the United States | calendar years 1882 to 1887.

Colophon: Washington, D. C., October 15, 1888. | David T. Day, | chief of division of mining statistics.

One sheet, folio. A tabulation of the quantities and values of the various mineral products of the country for the years named. 4,000 copies issued by the department.

Department of the interior | United States geological survey | J. W. Powell, director | Mineral resources | of the | United States | calendar

2

year | 1887 | David T. Day | chief of division of mining statistics and technology | [Survey design] |

Washington | government printing office | 1888

Advertisement of the publications of the survey, 2 unpaged leaves; 1 leaf with recto blank and verso bearing a "notice" concerning this series of publications; title as above, verso blank; letter of transmittal, p. iii, verso blank; contents, pp. v-vi; introduction, p. vii, verso blank; summary, pp. 1-9; text, pp. 10-812; index, pp. 813-832. 8°. Fig. 1 occupies p. 61 and Fig. 2 p. 123.

CONTENTS.	Page.
Summary	1-9
Iron	10-57
The iron and ateel industries of the United States in 1887 and 1888, by James M. Swank.	10-27
Iron in the Rocky mountain division, by F. F. Chisolm	28-29
Iron ore mining in 1887, by John Birkinbine	30-57
Gold and silver	
Copper, by C. Kirchhoff, jr	
Lead, by C. Kirchhoff, jr	98-1 12
Zine, by C. Kirchhoff, jr	113-117
Quicksilver	118-125
Nickel	126-129
Cobalt	130-131
Chromium	132-133
Tin	134-13
Aluminum, by R. L. Packard	138-14
Platinum	142-14
Manganese, by Joseph D. Weeks	144-16
Coal, by Charles A. Ashburner	168-38
The manufacture of coke, by Joseph D. Weeks	383-43
Petroleum, by Joseph D. Weeks	436-46
Natural gas, by Joseph D. Weeks.	
Structural materials, by William C. Day	
Abrasive materials	552-554
Precions stones, by George F. Kunz	
Fertilizers	
Gypsum	
Gypsum or land plaster in Ohio, by Edward Orton	
Sulphur, by William C. Day	
Salt, by William A. Raborg.	
Bromine	
Potassium salts, by William C. Day	628-65
Sodium salts, by William C. Day.	
Fluorspar	
Mice .	
Mica mining in North Carolina, by William B. Phillips	
Graphite	
Mineral paints	
Mineral waters, by A. C. Peale	
Useful minerals of the United States, edited by Albert Williams, jr	
were and the second of the sec	

CONTENTS.

6,000 copies published—3,000 under the law relating to survey publications and 3,000 additional copies ordered by the secretary of the interior. Sold by the director of the survey at 50 cents a copy, actual cost of publication as estimated by the public printer.

Documentary edition as follows:

50th congress, | 2d session. | House of representatives. | Mis. doc. | no. 4. | Department of the interior | United States geological survey | J. W. Powell, director | Mineral resources | of the | United States | calendar year | 1887 | David T. Day | chief of division of mining statistics and technology | [Survey design] |

Washington | government printing office | 1888

WARMAN.

• Title as above, verso blank; then follow the advertisement, notice, title, letter of transmittal, and remainder of collation precisely as in the other edition.

1,734 copies published, being the "usual number" edition, about 600 of which were delivered unbound; the remainder were printed later and bound in sheep, in which form they constitute vol. 2 of the "Miscellaneous documents of the house of representatives for the second session of the fiftieth congress."

Of some of the more important papers composing this volume brief abstracts, usually "subject to revision," were issued in advance of the volume; and of most of the papers 100 copies were issued separately, for gratuitous distribution, as follows:

SEPARATES FROM MINERAL RESOURCES 1887.

Department of the interior | United States geological survey | J.W. Powell, director | Summary | of the | mineral products | of the | United States | Abstract from "Mineral resources of the United States | calendar year 1887"—David T. Day, chief of the | division of mining statistics and technology | [Survey design] |

Washington | government printing office | 1888

Paper cover bearing title as above; inner title same, verso blank; text, pp. 1-9. S° . 100 copies.

Department of the interior | United States geological survey | J.W. Powell, director | Theiron and steel industries | of the | United States | in | 1887 and 1888 | by | James M. Swank | Abstract from "Mineral resources of the United States | calendar year 1887"—David T. Day, chief of the | division of mining statistics and technology | [Survey design] |

Washington | government printing office | 1888

Paper cover bearing title as above; inner title same, verso beginning of text; text, pp. 10-27. 8°. 100 copies.

Department of the interior | United States geological survey | J.W. Powell, director | Iron ore mining in 1887 | by | John Birkinbine | Abstract from "Mineral resources of the United States | calendar year 1887"—David T. Day, chief of the | division of mining statistics and technology | [Survey design] |

Washington | government printing office | 1888

Paper cover bearing title as above; inner title same, verso beginning of text; text, pp. 30-57. 8°. 100 copies.

Department of the interior | United States geological survey | J. W. Powell, director | Gold and silver | Abstract from "Mineral resources of the United States | calendar year 1887"—David T. Day, chief of the | division of mining statistics and technology | [Survey design] |

Washington | government printing office | 1888

Paper cover bearing title as above; inner title same, verso beginning of text; text, pp. 58-65. 8°. 100 copies.

Department of the interior | United States geological survey | J. W., Powell, director | Copper | by | C. Kirchhoff, jr. | Abstract from "Mineral resources of the United States | calendar year 1887"—David T. Day, chief of the | division of mining statistics and technology | [Survey design] |

Washington | government printing office | 1888

Paper cover bearing title as above; inner title same, verso beginning of text; text, pp.66-97. 8°. 100 copies.

Department of the interior | United States geological survey | J. W. Powell, director | Lead | by | C. Kirchhoff, jr. | Abstract from "Mineral resources of the United States | calendar year 1887"—David T. Day, chief of the | division of mining statistics and technology | [Survey design] |

Washington | government printing office | 1888

Paper cover bearing title as above; inner title same, verso beginning of text; text, pp. 98-112. 8° . 100 copies.

Department of the interior | United States geological survey | J. W. Powell, director | Zinc | by | C. Kirchhoff, jr. | Abstract from "Mineral resources of the United States | calendar year 1887"—David T. Day, chief of the | division of mining statistics and technology | [Survey design] |

Washington | government printing office | 1888

Paper cover bearing title as above; inner title same, verso blank; text, pp. 113-117. 8°. 100 copies.

Department of the interior | United States geological survey | J. W. Powell, director | Quicksilver | Abstract from "Mineral resources of the United States | calendar year 1887"—David T. Day, chief of the | division of mining statistics and technology | [Survey design] |

Washington | government printing office | 1888

Paper cover bearing title as above; inner title same, verso beginning of text; text, pp. 118-125. 8°. 100 copies.

Department of the interior | United States geological survey | J.W. Powell, director | Nickel and cobalt | Abstract from "Mineral resources of the United States | calendar year 1887"—David T. Day, chief of the | division of mining statistics and technology | [Survey design] |

Washington | government printing office | 1888

Paper cover bearing title as above; inner title same, verso beginning of text; text, pp. 126-131. 8°. 100 copies.

Department of the interior | United States geological survey | J. W. Powell, director | Chromium | Abstract from "Mineral resources of the United States | calendar year 1887"—David T. Day, chief of the | division of mining statistics and technology | [Survey design] |

Washington | government printing office | 1888

Paper cover bearing title as above; inner title same, verso beginning of text; text, pp. 132-133. 8°. 100 copies.

Department of the interior | United States geological survey | J. W. Powell, director | Tin | Abstract from "Mineral resources of the United States | calendar year 1887"—David T. Day, chief of the | division of mining statistics and technology | [Survey design] |

Washington | government printing office | 1888

Paper cover bearing title as above; inner title same, verso beginning of text; text, pp. 134-137. 8°. 100 copies.

Department of the interior | United States geological survey | J. W. Powell, director | Aluminum | by | R. L. Packard | Abstract from "Mineral resources of the United States | calendar year 1887"—David T. Day, chief of the | division of mining statistics and technology | [Survey design] |

Washington | government printing office | 1888

Paper cover bearing title as above; inner title same, verso beginning of text; pp. 138-141. 8°. 100 copies.

Department of the interior | United States geological survey | J. W. Powell, director | Manganese | by | Jos. D. Weeks | Abstract from "Mineral resources of the United States | calendar year 1887"—David T. Day, chief of the | division of mining statistics and technology | [Survey design] |

Washington | government printing office | 1888

Paper cover bearing title as above; inner title same, verso beginning of text; text, pp. 144-167. 8°. 100 copies.

Department of the interior | United States geological survey | J. W. Powell, director | Coal | by | Chas. A. Ashburner | Abstract from "Mineral resources of the United States | calendar year 1887"—David T. Day, chief of the | division of mining statistics and technology | [Survey design] |

Washington | government printing office | 1888

Paper cover bearing title as above; inner title same, verso beginning of text; text, pp. 168-382. 8°. 100 copies.

Department of the interior | United States geological survey | J. W. Powell, director | The | manufacture of coke | by | Joseph D. Weeks | Abstract from "Mineral resources of the United States | calendar year 1887"—David T. Day, chief of the | division of mining statistics and technology | |Survey design] |

Washington | government printing office | 1888

Paper cover bearing title as above; inner title same, verso blank; text, pp. 383-435. 8°. 100 copies.

Department of the interior | United States geological survey | J. W. Powell, director | Petroleum | by | Joseph D. Weeks | Abstract from "Mineral resources of the United States | calendar year 1887"—David

T. Day, chief of the | division of mining statistics and technology | [Survey design] |

Washington | government printing office | 1888

Paper cover bearing title as above; inner title same, verso beginning of text; text, pp. 436-463. 8°. 100 copies.

Department of the interior | United States geological survey | J.W. Powell, director | Natural gas | by | Joseph D. Weeks | Abstract from "Mineral resources of the United States | calendar year 1887"—David T. Day, chief of the | division of mining statistics and technology | [Survey design] |

Washington | government printing office | 1888

Paper cover bearing title as above; inder title same, verso beginning of text; text, pp. 464-502. 8°. 100 copies.

Department of the interior | United States geological survey | J. W. Powell, director | Structural materials | by | William C. Day | Abstract from "Mineral resources of the United States | calendar year 1887"— David T. Day, chief of the | division of mining statistics and technology | [Survey design] |

Washington | government printing office | 1888

Paper cover bearing title as above; inner title same, verso blank; text, pp. 503-551. 8°. 100 copies.

Department of the interior | United States geological survey | J. W. Powell, director | Abrasive materials | Abstract from "Mineral resources of the United States | calendar year 1887"—David T. Day, chief of the | division of mining statistics and technology | [Survey design] |

Washington | government printing office | 1888

Paper cover bearing title as above; inner title same, verso beginning of text; text, pp. 552-554. 8°. 100 copies.

Department of the interior | United States geological survey | J. W. Powell, director | Precious stones | by | George F. Kunz | Abstract from "Mineral resources of the United States | calendar year 1887 "____ David T. Day, chief of the | division of mining statistics and technology | [Survey design] |

Washington | government printing office | 1888

Paper cover bearing title as above; inner title same, verso blank; text, pp. 555-579. 8°. 100 copies.

Department of the interior | United States geological survey | J. W. Powell, director | Fertilizers | Abstract from "Mineral resources of the United States | calendar year 1887 "—David T. Day, chief of the | division of mining statistics and technology | [Survey design] |

Washington | government printing office | 1888

Paper cover bearing title as above; inner title same, verso beginning of text; text, pp. 580-594. 8°. 100 copies.

Department of the interior | United States geological survey | J. W. Powell, director | Gypsum | Abstract from "Mineral resources of the United States | calendar year 1887"—David T. Day, chief of the | division of mining statistics and technology | [Survey design] |

Washington | government printing office | 1888

Paper cover bearing title as above; inner title same, verso blank; text, pp. 595-603. 8°. 100 copies.

Department of the interior | United States geological survey | J. W. Powell, director | Sulphur | by | William O. Day | Abstract from "Mineral resources of the United States | calendar year 1887"—David T. Day, chief of the | division of mining statistics and technology | [Survey design] |

Washington | government printing office | 1888

Paper cover bearing title as above; inner title same, verso beginning of text; text, pp. 604-610. 8°. 100 copies.

Department of the interior | United States geological survey | J. W. Powell, director | Salt | by | William A. Raborg | Abstract from "Mineral resources of the United States | calendar year 1887"—David T. Day, chief of the | division of mining statistics and technology | [Survey design] |

Washington | government printing office | 1888

Paper cover bearing title as above; inner title same, verso blank; text, pp. 611-625. 8°. 100 copies.

Department of the interior | United States geological survey | J. W. Powell, director | Potassium salts | by | William O. Day | Abstract from "Mineral resources of the United States | calendar year 1887"— David T. Day, chief of the | division of mining statistics and technology | [Survey design] |

Washington | government printing office | 1888

Paper cover bearing title as above; inner title same, verso beginning of text; text, **pp. 628-650.** 8°. 100 copies.

Department of the interior | United States geological survey | J. W. Powell, director | Sodium salts | by | William O. Day | Abstract from "Mineral resources of the United States | calendar year 1887"—David T. Day, chief of the | division of mining statistics and technology | [Survey design] |

Washington | government printing office | 1888

Paper cover bearing title as above; inner title same, verso blank; text, pp. 651-658. 8°. 100 copies.

Department of the interior | United States geological survey | J. W. Powell, director | Mica | Abstract from "Mineral resources of the

•

t

T. Day, chief of the | division of mining statistics and technology | [Survey design] |

Washington | government printing office | 1888

Paper cover bearing title as above; inner title same, verso beginning of text; text, pp. 436-463. 8°. 100 copies.

Department of the interior | United States geological survey | J. W. Powell, director | Natural gas | by | Joseph D. Weeks | Abstract from "Mineral resources of the United States | calendar year 1887"—David T. Day, chief of the | division of mining statistics and technology | [Survey design] |

Washington | government printing office | 1888

Paper cover bearing title as above; inder title same, verso beginning of text; text, pp. 464-502. 8°. 100 copies.

Department of the interior | United States geological survey | J. W. Powell, director | Structural materials | by | William C. Day | Abstract from "Mineral resources of the United States | calendar year 1887"— David T. Day, chief of the | division of mining statistics and technology | [Survey design] |

Washington | government printing office | 1888

Paper cover bearing title as above; inner title same, verso blank; text, pp. 503-551. 8°. 100 copies.

Department of the interior | United States geological survey | J. W. Powell, director | Abrasive materials | Abstract from "Mineral resources of the United States | calendar year 1887"—David T. Day, chief of the | division of mining statistics and technology | [Survey design] |

Washington | government printing office | 1888

Paper cover bearing title as above; inner title same, verso beginning of text; text, pp. 552-554. 8°. 100 copies.

Department of the interior | United States geological survey | J. W. Powell, director | Precious stones | by | George F. Kunz | Abstract from "Mineral resources of the United States | calendar year 1887 "— David T. Day, chief of the | division of mining statistics and technology | [Survey design] |

Washington | government printing office | 1888

Paper cover bearing title as above; inner title same, verso blank; text, pp. 555-579. 8°. 100 copies.

Department of the interior | United States geological survey | J. W. Powell, director | Fertilizers | Abstract from "Mineral resources of the United States | calendar year 1887 "—David T. Day, chief of the | division of mining statistics and technology | [Survey design] |

Washington | government printing office | 1888

Paper cover bearing title as above; inner title same, verso beginner pp. 580-594. 8°. 100 copies.

Department of the interior | United States geological survey | J. W. Powell, director | Gypsum | Abstract from "Mineral resources of the United States | calendar year 1887"—David T. Day, chief of the | division of mining statistics and technology | [Survey design] |

Washington | government printing office | 1888

Paper cover bearing title as above; inner title same, verso blank; text, pp. 595-603. 8°. 100 copies.

Department of the interior | United States geological survey | J. W. Powell, director | Sulphur | by | William O. Day | Abstract from "Mineral resources of the United States | calendar year 1887"—David T. Day, chief of the | division of mining statistics and technology | [Survey design |]

Washington | government printing office | 1888

Paper cover bearing title as above; inner title same, verso beginning of text; text, pp. 604-610. 8°. 100 copies.

Department of the interior | United States geological survey | J. W. Powell, director | Salt | by | William A. Raborg | Abstract from "Mineral resources of the United States | calendar year 1887"—David T. Day, chief of the | division of mining statistics and technology | [Survey design] |

Washington | government printing office | 1888


1

Paper cover bearing title as above; inner title same, verso blank; text, pp. 611-625. 8°. 100 copies.

Department of the interior | United States geological survey | J. W. Powell, director | Potassium salts | by | William C. Day | Abstract from "Mineral resources of the United States | calendar year 185."— David T. Day, chief of the | division of mining statistics and technology | [Survey design] |

Washington | government printing office | 1888

Paper cover bearing title as above; inner title same, verso beginning of mat: and pp. 628-650. 8°. 100 copies.



stract from "Mineral resources of the United States, | calendar year 1886"—David T. Day, chief of the | division of mining statistics and 'technology | [Survey design] |

Washington | government printing office | 1887

Paper cover bearing title as above; inner title same, verso beginning of text; text, pp. 378-438. 8°. 100 copies.

Department of the interior | United States geological survey | J. W. Powell, director | Petroleum | by | Jos. D. Weeks | Abstract from "Mineral resources of the United States, | calendar year 1886"—David T. Day, chief of the | division of mining statistics and technology | [Survey design] |

Washington | government printing office | 1887

Paper cover bearing title as above; inner title same, verso blank; text, pp. 439-487 (and p. 488, which contains the beginning of the article on "Natural gas"). 8°, 100 copies.

Department of the interior | United States geological survey | J. W. Powell, director | Natural gas | by | Jos. D. Weeks | Abstract from "Mineral resources of the United States, | calendar year 1886"—David T. Day, chief of the | division of mining statistics and technology | [Survey design] |

Washington | government printing office | 1887

Paper cover bearing title as above; inner title same, verso beginning of text; text, pp. 488-516. 8°. 100 copies.

Department of the interior | United States geological survey | J. W. Powell, director | Structural materials | by | William C. Day | Abstract from "Mineral resources of the United States | calendar year 1886"—David T. Day, chief of the | division of mining statistics and technology | [Survey design] |

Washington | government printing office | 1887

Paper cover bearing title as above; inner title same, verso blank; text, pp. 517-580. 8°. 100 copies.

Department of the interior | United States geological survey | J. W. Powell, director | Abrasive materials | by | William A. Raborg | Abstract from "Mineral resources of the United States, | calendar year 1886"—David T. Day, chief of the | division of mining statistics and technology | [Survey design] |

Washington | government printing office | 1887

Paper cover bearing title as above; inner title same, verso blank; text, pp. 581-594. 8°. 100 copies.

Department of the interior | United States geological survey | J. W. Powell, director | Novaculite | by | George M. Turner | Abstract from "Mineral resources of the United States, | calendar year 1886"—David T. Day, chief of the | division of mining statistics and technology | [Survey design] |

Washington | government printing office | 1887

Paper cover bearing title as above; inner title same, verso blank; text, pp. 589-594. 8°. 100 copies.

Department of the interior | United States geological survey | J. W. Powell, director | Precious stones | by | George F. Kunz | Abstract from "Mineral resources of the United States, | calendar year 1886"— David T. Day, chief of the | division of mining statistics and technology | [Survey design] |

Washington | government printing office | 1887

Paper cover bearing title as above; inner title same, verso blank; text, pp, 595-605 (and p. 606, which contains the beginning of the article on "Fertilizers"). 8°. 100 copies.

Department of the interior | United States geological survey | J. W. Powell, director | Fertilizers | Abstract from "Mineral resources of the United States, | calendar year 1886"—David T. Day, chief of the | division of mining statistics and technology | [Survey design] |

Washington | government printing office | 1887

Paper cover bearing title as above; inner title same, verso beginning of text; text, pp. 606-627 (and p. 628, which contains the beginning of the article on "Salt"). 8°. 100 copies.

Department of the interior | United States geological survey | J. W. Powell, director | Salt | by | William A. Raborg | Abstract from "Mineral resources of the United States, | calendar year 1886"— David T. Day, chief of the | division of mining statistics and technology | [Survey design] |

Washington | government printing office | 1887

Paper cover bearing title as above; inner title same, verso beginning of text; text, pp. 628-641 (and p. 642, which contains the beginning of the article on "Bromine"). 8°. 100 copies.

Department of the interior | United States geological survey | J. W. Powell, director | Bromine | Abstract from "Mineral resources of the United States, | calendar year 1886"—David T. Day, chief of the | division of mining statistics and technology | [Survey design] |

Washington | government printing office | 1887

Paper cover bearing title as above; inner title same, verso beginning of text; text, pp. 642-643 (and p. 644, which contains the beginning of the article on "Sulphur"). 8°. 100 copies.

Department of the interior | United States geological survey | J. W. Powell, director | Sulphur | by | William C. Day | Abstract from "Min-Bull. 100—18

"Mineral resources of the United States | calendar year 1888"—David T. Day, chief of the | division of mining statistics and technology | [Survey design] |

Washington | government printing office | 1890

Paper cover bearing title as above; inner title same, verso beginning of text; text, pp. 160-164. 8°. 100 copies.

Department of the interior | United States geological survey | J. W. Powell, director | Platinum | Abstract from "Mineral resources of the United States | calendar year 1888 "—David T. Day, chief of the | division of mining statistics and technology | [Survey design] |

Washington | government printing office | 1890

Paper cover bearing title as above; inner title same, verso blank; text, pp. 165-167. 8°. 100 copies.

Department of the interior | United States geological survey | J. W. Powell, director | Coal | by | Chas. A. Ashburner | Abstract from "Mineral resources of the United States | calendar year 1888"—David T. Day, chief of the | division of mining statistics and technology | [Survey design] |

Washington | government printing office | 1890

Paper cover bearing title as above; inner title same, verso beginning of text; text, pp. 168-394. 8°. 500 copies.

Department of the interior | United States geological survey | J. W. Powell, director | The | manufacture of coke | by | Joseph D. Weeks | Abstract from "Mineral resources of the United States | calendar year 1888"—David T. Day, chief of the | division of mining statistics and technology | [Survey design] |

Washington | government printing office | 1890

Paper cover bearing title as above; inner title same, verso blank; text, pp. 395-441. 8°. 100 copies.

Department of the interior | United States geological survey | J. W. Powell, director | Petroleum | by | Joseph D. Weeks | Abstract from "Mineral resources of the United States | calendar year 1888"—David T. Day, chief of the | division of mining statistics and technology | [Survey design] |

Washington | government printing office | 1890

Paper cover bearing title as above; inner title same, verso beginning of text; text, pp. 442-480. 8° . 100 copies.

Department of the interior | United States geological survey | J.W. Powell, director | Natural gas | by | Joseph D. Weeks | Abstract from "Mineral resources of the United States | calendar year 1888"—David T. Day, chief of the | division of mining statistics and technology | [Survey design] |

Washington | government printing office | 1890

Paper cover bearing title as above; inner title same, verso blank; text, pp. 481-512. 8°. 100 copies. Department of the interior | United States geological survey | J. W. Powell, director | Asphaltum and Ozokerite | Abstract from "Mineral resources of the United States | calendar year 1888"—David T. Day, chief of the | division of mining statistics and technology | [Survey design] |

Washington | government printing office | 1890

Paper cover bearing title as above; inner title same, verso blank; text. pp. 513-515. 8°. 100 copies.

Department of the interior | United States geological survey | J. W. Powell.director | Structural materials | by | William C. Day | Abstract from "Mineral resources of the United States | calendar year 1888"— David T. Day, chief of the | division of mining statistics and technology | [Survey design] |

Washington | government printing office | 1890

Paper cover hearing title as above; inner title same, verso beginning of text; text, pp. 516-575. 81. 500 copies.

Department of the interior | United States geological survey | J. W. Powell. director | Abrasive materials | Abstract from "Mineral resources of the United States | calendar year 1888"—David T. Day, chief of the | division of mining statistics and technology | [Survey design] |

Washington | government printing office | 1890

7

Paper cover bearing title as above; inner title same, verso beginning of text; text, pp. 576-579. 8⁵. 100 copies.

Department of the interior | United States geological survey | J. W. Powell, director | Precious stones | by | George F. Kunz | Abstract from "Mineral resources of the United States | calendar year 1888"— David T. Day, chief of the | division of mining statistics and technology | [Survey design] |

Washington | government printing office | 1890

Paper cover bearing title as above; inner title same, verso beginning of text; text. pp. 580–585. 8⁵. 100 copies.

Department of the interior | United States geological survey | J. W. Powell. director | Fertilizers |'Abstract from "Mineral resources of the ' United States | calendar year 1888"—David T. Day, chief of the | division of mining statistics and technology | [Survey design] |

Washington | government printing office | 1890

Paper cover hearing title as above; inner title same, verso beginning of text; text, pp. 586-596. 8°. 100 copies.

Department of the interior | United States geological survey | J. W. Powell, director | Salt | by | William A. Raborg | Abstract from "Mineral resources of the United States | calendar year 1888"—David T.

Day, chief of the | division of mining statistics and technology | [Survey design] |

Washington | government printing office | 1890

Paper cover bearing title as above; inner title same, verso blank; text, pp. 597-612. 8°. 100 copies.

Department of the interior | United States geological survey | J. W. Powell, director | Mineral paints | Abstract from "Mineral resources of the United States | calendar year 1888"—David T. Day, chief of the | division of mining statistics and technology | [Survey design] |

Washington | government printing office | 1890

Paper cover bearing title as above; inner title same, verso beginning of text; text, pp. 616-622. 8°. 100 copies.

Department of the interior | United States geological survey | J. W. Powell, director | Mineral waters | by | A. C. Peale | Abstract from "Mineral resources of the United States | calendar year 1888"—David T. Day, chief of the | division of mining statistics and technology | [Survey design] |

Washington | government printing office | 1890

Paper cover bearing title as above; inner title same, verso blank; text, pp. 623-630. 8°. 100 copies.

MINERAL RESOURCES 1889-1890.

[Survey design] | Department of the interior | United States geological survey | J. W. Powell, director | Mineral products of the United States. | Calendar years 1880 to 1890. |

Colophon: Washington, D. C., December 28, 1891.

One sheet, 324 by 344 inches. A tabulation of the quantities and values of the various mineral products of the country for the years named. 4,000 copies published by the department.

Department of the interior | United States geological survey | J. W. Powell, director | Mineral resources | of the | United States | calendar years | 1889 and 1890 | David T. Day | chief of division of mining statistics and technology | [Survey design] |

Washington | government printing office | 1892

Sample library catalogue slips, verso blank, 1 l.; advertisement of the publications of the survey, pp. i-v, verso "notice" concerning this series of publications; title as above, verso blank; contents, pp. iii-iv; letter of transmittal, p. v, verso blank; introduction, pp. vii-viii; summary, pp. 1-9; text, pp. 10-535, verso blank; general index to Mineral resources of the United States from 1882 to 1890, pp. 537-651, verso blank; index to the volume, pp. 653-671. 8°. One unnumbered fig. occupying p. 53, entitled "World's production of gold and silver," and one unnumbered plate facing p. 94, entitled "Production and price of quicksilver in the United States."

CONTENTS.

Deres

	rage.
Summary	1-9
Iron and steel	10-47
The iron and steel industries of the United states in 1889, 1890, and 1891, compared with	
the iron and steel industries of other countries, by James M. Swank	10-22
Iron ores, by John Birkinbine	

MINERAL RESOURCES 1889-1890.

WARMAN.]

1

	Page.
Gold and silver, by William Kent	48-55
Copper, by C. Kirchhoff	56-77
Lead, by C. Kirchhoff Zine, by C. Kirchhoff	78-87 88-93
Quickeilver	
Aluminum. by R. L. Packard	
Tin	
Nickel and cobalt	
Manganese, by Joseph D. Weeks.	
Chromic iron ore	
Antimony.	
Platinum.	
Coal, by E. W. Parker	
Anthracite, by John H. Jones.	
Petroleum, by Joseph D. Weeks	
Natural gas, by Joseph D. Weeks	
Stone, by William C. Day	
Pottery	
Precious stones, by George F. Kunz.	445.449
Fertilizers.	
Buhrstones.	
Corundum and emery	
Grindstones	458
Infusorial earth	459
Oilstones, whetstones, etc.	
Cement.	
Product of hydraulic cement in the United States, by Spencer B. Newbury [sic]	461
Product of Portland coment in the United States in 1890 and 1891, by Spencer B. Newbury.	462
Gypsum	
Fluorspar	
Mica.	
Soapstone	
Asphaltum, by E. W. Parker	
Salt, by William A. Raborg	
Bromine	493
Borax, by Charles G. Yale,	494-506
Graphite	507
Mineral paints	508-512
Barytes	513
Asbestoe	514
Sulphur	515-517
Pyrites	518
Lithographic stone	519-520
Mineral waters, by A. C. Peale	
General index to mineral resources of the United States from 1882 to 1890	537-651
Index to the volume	653-671

6,000 copies published—3,000 under the law relating to survey publications and 3,000 additional copies ordered by the secretary of the interior. Sold by the director of the survey at 50 cents a copy, actual cost of publication as estimated by the public printer.

Documentary edition as follows:

52d congress, | 1st session. | House of representatives. | Mis. doc. | no.296. | Department of the interior | United States geological survey | J. W. Powell, director | Mineral resources | of the | United States | calendar years | 1889 and 1890 | David T. Day | chief of division of mining statistics and technology | [Survey design] |

Washington | government printing office | 1892

No cover; sample library catalogue slips, verso blank, 1 l.; advertisement of the publications of the survey, pp. i-v, verso "notice" concerning this series of publi-

Bull. 100-19

cations; title as above, verso blank; contents and remainder of volume as described above for the other edition.

1,734 copies published, the "usual number" edition, about 600 of which were delivered unbound; the remainder were printed later and bound in sheep, in which form they constitute vol. 42 of the "Miscellaneous documents of the house of representatives for the first session of the fifty-second congress."

Of each of the papers composing this volume, except those on Soapstone and Lithographic stone and the Index from 1882 to 1890, separates were issued, for gratuitous distribution, as follows:

SEPARATES FROM MINERAL RESOURCES 1889-1890.

Department of the interior | United States geological survey | J. W. Powell, director | Summary | of the | mineral products | of the | United States | Abstract from "Mineral resources of the United States | calendar years 1889 and 1890"—David T. Day, chief of | the division of mining statistics and technology | [Survey design] |

Washington | government printing office | 1892

Paper cover bearing title as above; inner title same, verso blank; text, pp. 1-9. 8°. 100 copies.

Department of the interior | United States geological survey | J.W. Powell, director | The | iron and steel industries of the United States | for | 1889, 1890, and 1891 | by | James M. Swank | general manager American iron and steel association | Abstract from "Mineral resources of the United States | calendar years 1889 and 1890"—David T. Day, chief of | the division of mining statistics and technology | [Survey design] |

Washington | government printing office | 1892

Paper cover bearing title as above; inner title same, verso beginning of text; text, pp. 10-22. 8°. 100 copies.

Department of the interior | United States geological survey | J.W. Powell, director | Iron ores | by | John Birkinbine | Abstract from "Mineral resources of the United States | calendar years 1889 and 1890"—David T. Day, chief of | the division of mining statistics and technology | [Survey design] |

Washington | government printing office | 1892

Paper cover bearing title as above; inner title same, verso blank; text, pp. 23-47. 8°. 100 copies.

Department of the interior | United States geological survey | J.W. Powell, director | Gold and silver | by | William Kent | Abstract from "Mineral resources of the United States | calendar years 1889 and 1890"—David T. Day, chief of | the division of mining statistics and technology | [Survey design] |

Washington | government printing office | 1892

Paper cover bearing title as above; inner title same, verso beginning of text; text, pp. 48-55. 8°. An illustration occupies p. 53. 100 copies.

Department of the interior | United States geological survey | J.W. Powell, director | Copper | by | C. Kirchhoff | Abstract from "Mineral resources of the United States | calendar years 1889 and 1890"—David T. Day, chief of | the division of mining statistics and technology | [Survey design] |

Washington | government printing office | 1892

Paper cover bearing title as above; inner title same, verso beginning of text; text, pp. 56-77. 8°. 100 copies.

Department of the interior | United States geological survey | J. W. Powell, director | Lead | by | C. Kirchhoff | Abstract from "Mineral resources of the United States | calendar years 1889 and 1890"—David T. Day, chief of | the division of mining statistics and technology | [Survey design] |

Washington | government printing office | 1892

Paper cover bearing title as above; inner title same, verso beginning of text; text, pp. 78-87. 8°. 100 copies.

Department of the interior | United States geological survey | J. W. Powell, director | Zinc | by | C. Kirchhoff | Abstract from "Mineral resources of the United States | calendar years 1889 and 1890"—David T. Day, chief of | the division of mining statistics and technology | [Survey design] |

Washington | government printing office | 1892

Paper cover bearing title as above; inner title same, verso beginning of text; text, pp. 88-93. 8°. 100 copies.

Department of the interior | United States geological survey | J. W. Powell, director | Quicksilver | Abstract from "Mineral resources of the United States | calendar years 1889 and 1890"—David T. Day, chief of | the division of mining statistics and technology | [Survey design] |

Washington | government printing office | 1892

Paper cover bearing title as above; inner title same, verso beginning of text; text, pp. 94-109. 8° . The copy of this separate which I have seen lacks the plate facing p. 94 in the volume. 100 copies.

Department of the interior | United States geological survey | J. W. Powell, director | Aluminum | by | R. L. Packard | Abstract from "Mineral resources of the United States | calendar years 1889 and 1890"—David T. Day, chief of | the division of mining statistics and technology | [Survey design] |

Washington | government printing office | 1892

Paper cover bearing title as above; inner title same, verso beginning of text; text, pp. 110-118. 8°. 100 copies.

>

i

Department of the interior | United States geological survey | J.W. Powell, director | Tin | Abstract from "Mineral resources of the United States | calendar years 1889 and 1890"—David T. Day, chief of | the division of mining statistics and technology | [Survey design] |

Washington | government printing office | 1892

.

Paper cover bearing title as above; inner title same, verso blank; text, pp. 119-123. 8°. 100 copies.

Department of the interior | United States geological survey | J. W. Powell, director | Nickel and cobalt | Abstract from "Mineral resources of the United States | calendar years 1889 and 1890"—David T. Day, chief of | the division of mining statistics and technology | [Survey design] |

Washington | government printing office | 1892

Paper cover bearing title as above; inner title same, verso beginning of text; text, pp. 124-126. 8°. 100 copies.

Department of the interior | United States geological survey | J. W. Powell, director | Manganese | by | Joseph D. Weeks | Abstract from "Mineral resources of the United States | calendar years 1889 and 1890"—David T. Day, chief of | the division of mining statistics and technology | [Survey design] |

Washington | government printing office | 1892

Paper cover bearing title as above; inner title same, verso blank; text, pp. 127-136. 8°. 100 copies.

Department of the interior | United States geological survey | J.W. Powell, director | Chromic iron ore, antimony, and platinum | Abstract from "Mineral resources of the United States | calendar years 1889 and 1890"—David T. Day, chief of | the division of mining statistics and technology | [Survey design] |

Washington | government printing office | 1892

Paper cover bearing title as above; inner title same, verso blank; text, pp. 137-144. 8°. 100 copies.

Department of the interior | United States geological survey | J.W. Powell, director | Coal | by | E. W. Parker | Abstract from "Mineral resources of the United States | calendar years 1889 and 1890"—David T. Day, chief of | the division of mining statistics and technology | [Survey design] |

Washington | government printing office | 1892

Paper cover bearing title as above; inner title same, verso blank; text, pp. 145-286 8°. 1,500 copies.

Department of the interior | United States geological survey | J. W. Powell, director | Petroleum | by | Joseph D. Weeks | Abstract from "Mineral resources of the United States | calendar years 1889 and 1890"—David T. Day, chief of | the division of mining statistics and technology | [Survey design] |

Washington | government printing office | 1892

Paper cover bearing title as above; inner title same, verso blank; text, pp. 287-365. 8°. 100 copies.

Department of the interior | United States geological survey | J. W. Powell, director | Natural gas | by | Joseph D. Weeks | Abstract from "Mineral resources of the United States | calendar years 1889 and 1890"—David T. Day, chief of | the division of mining statistics and technology | [Survey design]]

Washington | government printing office | 1892

Paper cover bearing title as above; inner title same, verso beginning of text; text, pp. 366-372. 8°. 100 copies.

Department of the interior | United States geological survey | J.W. Powell, director | Stone | by | William C. Day | Abstract from "Mineral resources of the United States | calendar years 1889 and 1890"— David T. Day, chief of | the division of mining statistics and technology | [Survey design] |

Washington | government printing office | 1892

Paper cover bearing title as above; inner title same, verso blank; text, pp. 373-440. 8°. 1,500 copies.

Department of the interior | United States geological survey | J. W. Powell, director | Pottery | Abstract from "Mineral resources of the United States | calendar years 1889 and 1890"—David T. Day, chief of | the division of mining statistics and technology | [Survey design] |

Washington | government printing office | 1892

Paper cover bearing title as above; inner title same, verso blank; text, pp. 441-444. 8°. 100 copies.

Department of the interior | United States geological survey | J. W. Powell, director | Precious stones | by | George F. Kunz | Abstract from "Mineral resources of the United States | calendar years 1889 and 1890"—David T. Day, chief of | the division of mining statistics and technology | [Survey design] |

Washington | government printing office | 1892

Paper cover bearing title as above; inner title same, verso blank; text, pp. 445-448. 8°. 100 copies.

Department of the interior | United States geological survey | J. W. Powell, director | Fertilizers | Abstract from "Mineral resources of the United States | calendar years 1889 and 1890"—David T. Day, chief of | the division of mining statistics and technology | [Survey design] |

Washington | government printing office | 1892

Paper cover bearing title as above; inner title same, verso blank; text, pp. 449-455. 8°. 100 copies.

X

Department of the interior | United States geological survey | J. W. Powell, director | Abrasive materials | Abstract from "Mineral resources of the United States | calendar years 1889 and 1890"—David T. Day, chief of | the division of mining statistics and technology | [Survey design] |

Washington | government printing office | 1892

Paper cover bearing title as above; inner title same, verso beginning of text; text, pp. 456-460. 8°. 100 copies.

Department of the interior | United States geological survey | J. W. Powell, director | Cement and gypsum | Abstract from "Mineral resources of the United States | calendar years 1889 and 1890"—David T. Day, chief of | the division of mining statistics and technology | [Survey design] |

Washington | government printing office | 1892

Paper cover bearing title as above; inner title same, verso blank; text, pp. 461-467. 8°. 100 copies.

Department of the interior | United States geological survey | J.W. Powell, director | Fluorspar | Abstract from "Mineral resources of the United States | calendar years 1889 and 1890"—David T. Day, chief of | the division of mining statistics and technology | [Survey design] |

Washington | government printing office | 1892

Paper cover bearing title as above; inner title same, verso beginning of text; text, pp. 468-473. 8°. 100 copies.

Department of the interior | United States geological survey | J. W. Powell, director | Mica | Abstract from "Mineral resources of the United States | calendar years 1889 and 1890"—David T. Day, chief of | the division of mining statistics and technology | [Survey design] |

Washington | government printing office | 1892

Paper cover bearing title as above; inner title same, verso beginning of text; text, pp. 474-475. 8°. 100 copies.

Department of the interior | United States geological survey | J.W. Powell, director | Asphaltum | by | E. W. Parker | Abstract from "Mineral resources of the United States | calendar years 1889 and 1890"—David T. Day, chief of | the division of mining statistics and technology | [Survey design] |

Washington | government printing office | 1892

Paper cover bearing title as above; inner title same, verso blank; text, pp. 477-481. 8°. 100 copies.

Department of the interior | United States geological survey | J. W. Powell, director | Salt | by | William A. Raborg | Abstract from "Mineral resources of the United States | calendar years 1889 and 1890"— David T. Day, chief of | the division of mining statistics and technology | [Survey design] |

Washington | government printing office | 1892

5

Paper cover bearing title as above; inner title same, verso beginning of text; text, pp. 482-492. 8°. 100 copies.

Department of the interior | United States geological survey | J. W. Powell, director | Bromine and borax | Abstract from "Mineral resources of the United States | calendar years 1889 and 1890"—David T. Day, chief of | the division of mining statistics and technology | |Survey design] |

Washington | government printing office | 1892

Paper cover bearing title as above; inner title same, verso blank; text, pp. 493-506. 8° . 100 copies.

Department of the interior | United States geological survey | J. W. Powell, director | Graphite, mineral paints, barytes | and asbestos | Abstract from "Mineral resources of the United States | calendar years 1889 and 1890"—David T. Day, chief of | the division of mining statistics and technology | [Survey design] |

Washington | government printing office | 1892

Paper cover bearing title as above; inner title same, verso blank; text, pp. 507-514. 8°. 100 copies.

Department of the interior | United States geological survey | J. W. Powell, director | Sulphur and pyrites | Abstract from "Mineral resources of the United States | calendar years 1889 and 1890"—David T. Day, chief of | the division of mining statistics and technology | [Survey design] |

Washington | government printing office | 1892

Paper cover bearing title as above; inner title same, verso blank; text, pp. 515-518. 8° . 100 copies.

Department of the interior | United States geological survey | J.W. Powell, director | Mineral waters | by | A. C. Peale | Abstract from "Mineral resources of the United States | calendar years 1889 and 1890"—David T. Day, chief of | the division of mining statistics and technology | [Survey design] |

Washington | government printing office | 1892

Paper cover bearing title as above; inner title same, verso blank; text, pp. 521-535. 8°. 400 copies.

MINERAL RESOURCES 1891.

[Survey design] Department of the interior | United States geological survey | J. W. Powell, director. | Mineral products of the United States. | Calendar years 1880 to 1891.

Colophon: Washington, D. C., October 1, 1892. | David T. Day, | chief of division of mining statistics.

One sheet, 28 by 31 inches. A tabulation of the quantities and values of the various mineral products of the country for the years named. 4,000 copies issued by the department.

Department of the interior | United States geological survey | J.W. Powell, director | Mineral resources | of the | United States | calendar year | 1891 | David T. Day | chief of division of mining statistics and technology | [Survey design] |

Washington | government printing office | 1893

Sample library catalogue slips, verso blank, 1 l.; advertisement of the publications of the survey, pp. i-v, verso notice; title as above, verso blank; contents, pp. iii-iv; letter of transmittal to the director, p. v, verso blank; introduction, p. vii, verso blank; text, pp. 1-610; index, pp. 611-630. 8°. Three unnumbered illustrations, one occupying pp. 44-45, one (a folded plate) following p. 46, and one occupying p. 118.

CONTENTS.

Page. 1-9 Summary..... Iron ores, by John Birkinbine..... 10-46 Twenty years of progress in the manufacture of iron and steel in the United States, by James M. Swank..... 47-73 Aluminum, by R. L. Packard 147-163 Coal, by E. W. Parker 177-350 Manufacture of coke, by Joseph D. Weeks 357-402 Natural and artificial coments, by Spencer B. Newberry [sic]...... 529-538 Buhrstones 552 Bromine..... 579 Fluorspar 586 Asbestos, by E. W. Parker..... 591-592

7,000 copies published—3,000 under the law relating to survey publications and 4,000 additional copies ordered by the secretary of the interior. Sold by the director of the survey at 50 cents a copy, actual cost of publication as estimated by the public printer.

At this writing the documentary edition of M. R. 1891 has not been issued. Of the papers composing this volume separates were issued as follows:

SEPARATES FROM MINERAL RESOURCES 1891.

Department of the interior | United States geological survey | J. W. Powell, director | The | production of iron ores | in | 1891 | by | John Birkinbine | Extract from "Mineral resources of the United States | calendar year 1891"—David T. Day, chief of the | division of mining statistics and technology | [Survey design] |

Washington | government printing office | 1893

Paper cover bearing title as above; inner title same, verso beginning of text; text, pp 10-46. 8°. 2 plates. 100 copies.

The foregoing is the regular separate, delivered in May, 1893; but there was an issue of 700 copies in advance of the volume; in these the title is identical with that given above except that the date is 1892 instead of 1893, and the collation is the same except that the text is repaged 3-37 and the running heading on both even and odd pages is made to read "Production of iron ores in 1891."

Department of the interior | United States geological survey | J. W. Powell, director | Twenty years of progress | in the | manufacture ot iron and steel | in the | United States | by | James M. Swank | general manager American iron and steel association | Abstract from "Mineral resources of the United States | calendar year 1891"—David T. Day, chief of the | division of mining statistics and technology | [Survey design] |

Washington | government printing office | 1893

Paper cover bearing title as above; inner title same, verso blank; text, pp 47-73. 8°. 100 copies.

The foregoing is the regular separate from the volume, but the same matter was printed and issued earlier, as follows:

Department of the interior, | United States geological survey. | J. W. Powell, director. | Twenty years of progress | in | the manufacture of iron and steel | in the United States. | By | James M. Swank, | general manager of the American iron and steel association. | Extract from Mineral resources of the United States | for calendar year 1891.—David T. Day, chief of the | division of mining statistics and technology. | [Survey design.]]

Washington: | 1892.

Paper cover bearing title as above, verso contents; no inner title; text, pp. 1-32. 8°. 600 copies. At the foot of p. 31 is the following line: "No. 261 South Fourth

Street, Philadelphia, December 1, 1892." This brochure was printed in Philadelphia in advance of the volume, the former being used as copy for the corresponding portion of the latter, though there are a few minor differences between the two texts, probably made in proof. Moreover, the last page of this earlier brochure is occupied by a "Comparative exhibit of the foregoing statistical statements," partly in graphic form, which does not appear at all in the volume or the regular separate.

Twenty years of iron-ore development, pp. 1-7.

Twenty years of pig-iron production, pp. 7-13.

Twenty years of progress in the manufacture of steel, pp. 13-16.

Twenty years of rolling-mill development, pp. 17-19.

Twenty years of changes in the manufacture of iron and steel rails, pp. 19-22.

Twenty years of progress in the manufacture of nails, pp. 23-24.

Twenty years of progress in iron and steel bridge-building, pp. 24-25.

Twenty years of iron and steel shipbuilding, pp. 25-27.

Efforts to establish the tin-plate industry, pp. 27-29. A branch of the iron industry which has declined, p. 29.

Twenty years of prices of iron and steel, p. 30.

The United States now the first of all iron and steel manufacturing countries, pp. 30-31.

Comparative exhibit of the foregoing statistical statements, p. 32.

Department of the interior | United States geological survey | J.W. Powell, director | Gold and silver | Abstract from "Mineral resources of the United States | calendar year 1891"—David T. Day, chief of the | division of mining statistics and technology | [Survey design] |

Washington government printing office | 1893

Paper cover bearing title as above; inner title same, verso beginning of text; text, pp. 74-80. 8°. 100 copies.

Department of the interior | United States geological survey | J. W. Powell, director | Copper | by | C. Kirchhoff | Abstract from "Mineral resources of the United States | calendar year 1891"—David T. Day, chief of the | division of mining statistics and technology | [Survey design] |

Washington | government printing office | 1893

Paper cover bearing title as above; inner title same, verso blank; text, pp. 81-102. 8°. 100 copies.

Department of the interior | United States geological survey | J. W. Powell, director | Lead | by | C. Kirchhoff | Abstract from "Mineral resources of the United States | calendar year 1891"—David T. Day, chief of the | division of mining statistics and technology | [Survey design] |

Washington | government printing office | 1893

Paper cover bearing title as above; inner title same, verso blank; text, pp. 103-110. 8°. 100 copies.

Department of the interior | United States geological survey | J. W. Powell, director | Zinc | by | C. Kirchhoff | Abstract from "Mineral resources of the United States | calendar year 1891"—David T. Day, chief of the | division of mining statistics and technology | [Survey design] |

Washington | government printing office | 1893

bearing title as above; inner title same, verso blank; text, pp. 111-116.

Department of the interior | United States geological survey | J. W. Powell, director | Quicksilver | Abstract from "Mineral resources of the United States | calendar year 1891"—David T. Day, chief of the | division of mining statistics and technology | [Survey design] |

Washington | government printing office | 1893

Paper cover bearing title as above; inner title same, verso blank; text, pp. 117-125 (p. 118 being occupied by an unnumbered plate). 8°. 100 copies.

Department of the interior | United States geological survey | J. W. Powell, director | Manganese | by | Joseph D. Weeks | Abstract from "Mineral resources of the United States | calendar year 1891"—David T. Day, chief of the | division of mining statistics and technology | [Survey design] |

Washington | government printing office | 1893

Paper cover bearing title as above; inner title same, verso beginning of text; text, pp. 126-146. 8°. 200 copies.

Department of the interior | United States geological survey | J. W. Powell, director | Aluminum | by | R. L. Packard | Abstract from "Mineral resources of the United States | calendar year 1891"—David T. Day, chief of the | division of mining statistics and technology | [Survey design] |

Washington | government printing office | 1893

Paper cover bearing title as above; inner title same, verso blank; text, pp. 147-63. 8^o. 100 copies.

Department of the interior | United States geological survey | J. W. Powell, director | Tin | Abstract from "Mineral resources of the United States | calendar year 1891"—David T. Day, chief of the | division of mining statistics and technology | [Survey design] |

Washington | government printing office | 1893

Paper cover bearing title as above; inner title same, verso beginning of text; text, pp. 164-166. 8°. 100 copies.

Department of the interior | United States geological survey | J. W. Powell, director | Nickel and cobalt | Abstract from "Mineral resources of the United States | calendar year 1891"—David T. Day, chief of the | division of mining statistics and technology | [Survey design] |

Washington | government printing office | 1893

Paper cover bearing title as above; inner title same, verso blank; text, pp. 167-170. 8°. 100 copies.

Department of the interior | United States geological survey | J. W. Powell, director | Chrome iron ore | Abstract from "Mineral resources of the United States | calendar year 1891"—David T. Day, chief of the | division of mining statistics and technology | [Survey design] |

Washington | government printing office | 1893

Paper cover bearing title as above; inner title same, verso blank; text, pp. 171-173. 8°. 100 copies.

Department of the interior | United States geological survey | J.W. Powell, director | Antimony | by | E.W.Parker | Abstract from "Mineral resources of the United States | calendar year 1891"—David T. Day, chief of the | division of mining statistics and technology | [Survey design] |

Washington | government printing office | 1893

Paper cover bearing title as above; inner title same, verso beginning of text; text, pp. 174-176. 8°. 100 copies.

Department of the interior | United States geological survey | J.W. Powell, director | Coal | by | E.W.Parker | Extract [sic] from "Mineral resources of the United States,"[sic] | calendar year 1891—David T. Day, chief of the | division of mining statistics and technology | [Survey design] |

Washington | government printing office | 1892

Paper cover bearing title as above, inner title the same, verso blank; text, pp. 3-182. 8°. 2,600 copies; issued in advance of the volume. The text is identical with the corresponding text in the volume; only the pagination and running headings changed.

Department of the interior | United States geological survey | J. W. Powell, director. | The | manufacture of coke | by | Joseph D. Weeks | Extract [sic] from "Mineral resources of the United States | calendar year 1891"—David T. Day, chief of the | division of mining statistics and technology | [Survey design] |

Washington | government printing office | 1892

Paper cover bearing title as above; inner title the same, verso blank; text, pp. 3-48. 8° . 600 copies; issued in advance of the volume. The text is identical with the corresponding text in the volume; only the pagination and running headings changed.

Department of the interior | United States geological survey | J.W. Powell, director | Petroleum | by | Joseph D. Weeks | Abstract from "Mineral resources of the United States | calendar year 1891"—David T. Day, chief of the | division of mining statistics and technology | [Survey design] |

Washington | government printing office | 1893

Paper cover bearing title as above; inner title same, verso blank; text, pp. 403-435. 8°. 100 copies.

Department of the interior | United States geological survey | J. W. Powell, director | Natural gas | by | Joseph D. Weeks | Abstract from "Mineral resources of the United States | calendar year 1891"—David T. Day, chief of the | division of mining statistics and technology | [Survey design] |

Washington | government printing office | 1893

۰.

Paper cover bearing title as above; inner title same, verso beginning of text; text, pp. 436-451. 8°. 800 copies.

Department of the interior | United States geological survey | J. W. Powell, director | Asphaltum | by | E. W. Parker | Abstract from "Mineral resources of the United States | calendar year 1891"—David T. Day, chief of the | division of mining statistics and technology | [Survey design] |

Washington | government printing office | 1893

Paper cover bearing title as above; inner title same, verso beginning of text; text, pp. 452-455. 8°. 100 copies.

Department of the interior | United States geological survey | J. W. Powell, director | Stone | by | William C. Day | Abstract from "Mineral resources of the United States | calendar year 1891"—David T. Day, chief of the | division of mining statistics and technology | [Survey design] |

Washington | government printing office | 1893

Paper cover bearing title as above; inner title same, verso beginning of text; text, pp. 456-473. 8°. 1,500 copies.

Department of the interior | United States geological survey | J. W. Powell, director | Clay materials of the United States | by | Robert T. Hill | Abstract from "Mineral resources of the United States | calendar year 1891"—Division of mining | statistics and technology | [Survey design] |

Washington | government printing office | 1893

Paper cover bearing title as above; inner title same, verso beginning of text; text, pp. 474-528. 8°. 300 copies. The words "David T. Day, chief of the," usually found in the titles of these separates, are lacking in this instance.

Department of the interior | United States geological survey | J.W. Powell, director | Natural and artificial cements | by | Spencer B. Newberry [sic] | Abstract from "Mineral resources of the United States | calendar year 1891"—David T. Day, chief of the | division of mining statistics and technology | [Survey design] |

Washington | government printing office | 1893

Paper cover bearing title as above; inner title same, verso blank; text, pp. 529-538. 8°. 100 copies.

Department of the interior | United States geological survey | J.W. Powell, director | Precious stones | by | George F. Kunz | Abstract from "Mineral resources of the United States | calendar year 1891"— David T. Day, chief of the | division of mining statistics and technology | [Survey design] |

Washington | government printing office | 1893

Paper cover bearing title as above; inner title same, verso blank; text, pp. 539-551. 8°. 100 copies.

Department of the interior | United States geological survey | J. W. Powell, director | Abrasive materials | by | E. W. Parker | Abstract

from "Mineral resources of the United States | calendar year 1891"— David T. Day, chief of the | division of mining statistics and technology | [Survey design] |

Washington | government printing office | 1893

Paper cover bearing title as above; inner title same, verso beginning of text; text, pp. 552-556. 8°. 100 copies.

Department of the interior | United States geological survey | J. W. Powell, director | Fertilizers | Abstract from "Mineral resources of the United States | calendar year 1891"—David T. Day, chief of the | division of mining statistics and technology | [Survey design] |

Washington | government printing office | 1893

Paper cover bearing title as above; inner title same, verso blank; text, pp. 557-563. 8°. 100 copies.

Department of the interior | United States geological survey | J. W. Powell, director | Sulphur | Abstract from "Mineral resources of the United States | calendar year 1891"—David T. Day, chief of the | division of mining statistics and technology | [Survey design] |

Washington | government printing office | 1893

Paper cover bearing title as above; inner title same, verso beginning of text; text, pp. 564-571. 8°. 100 copies.

Department of the interior | United States geological survey | J.W. Powell, director | Salt and bromine | Abstract from "Mineral resources of the United States | calendar year 1891"—David T. Day, chief of the | division of mining statistics and technology | [Survey design] |

Washington | government printing office | 1893

Paper cover bearing title as above; inner title same, verso beginning of text; text, pp. 572-579. 8°. 100 copies.

Department of the interior | United States geological survey | J. W. Powell, director | Gypsum | by | E. W. Parker | Abstract from "Mineral resources of the United States | calendar year 1891"—David T. Day, chief of the | division of mining statistics and technology | [Survey design] |

Washington | government printing office | 1893

Paper cover bearing title as above; inner title same, verso beginning of text; text, pp. 580-583. 8°. 100 copies.

Department of the interior | United States geological survey | J. W. Powell, director | Magnesite | Abstract from "Mineral resources of the United States | calendar year 1891"—David T. Day, chief of the | division of mining statistics and technology | [Survey design] |

Washington | government printing office | 1893

1 10

Paper cover bearing title as above; inner title same, verso beginning of text; text, pp.584-585. 8°. 100 copies.

Dependent the interior | United States geological survey | Fluorhstract from "Mineral resources of the United States | calendar year 1891"—Division of mining | statistics and technology | [Survey design] |

303

Washington | government printing office | 1893

WARMAN.]

Paper cover bearing title as above; inner title same, verso beginning of text; text, pp. 586-588. 8°. 100 copies. The words "David T. Day, chief of the," usually found in the titles of these separates, are lacking in this instance.

Department of the interior | United States geological survey | J. W. Powell, director | Graphite, asbestos, and soapstone | by | E. W. Parker | Abstract from "Mineral resources of the United States | calendar year 1891"—David T. Day, chief of the | division of mining statistics and technology | [Survey design] |

Washington | government printing office | 1893

Paper cover bearing title as above; inner title same, verso blank; text, pp. 589-594. 8°. 200 copies.

Department of the interior | United States geological survey | J. W. Powell, director | Mineral paints and barytes | by | E. W. Parker | Abstract from "Mineral resources of the United States | calendar year 1891"—David T. Day, chief of the | division of mining statistics and technology | [Survey design] |

Washington | government printing office | 1893

Paper cover bearing title as above; inner title same, verso blank; text, pp. 595-600. 8°. 100 copies.

Department of the interior | United States geological survey | J. W. Powell, director | Mineral waters | by | A. C. Peale | Abstract from "Mineral resources of the United States | calendar year 1891"—David T. Day, chief of the | division of mining statistics and technology | [Survey design] |

Washington | government printing office | 1893

Paper cover bearing title as above; inner title same, verso blank; text, pp. 601-610. 8°. 100 copies.

• -· · · . •

GEOLOGIC ATLAS OF THE UNITED STATES AND AUXILIARY AND SUBSIDIARY MAPS.

GEOLOGIC FOLIOS.

Department of the interior | United States geological survey | J. W. Powell, director | Geologic atlas | of the | United States | Chattanooga sheet | Tennessee [-Ringgold sheet | Tennessee Georgia] | Index map | [the index map, showing geographic position of area covered by the sheet] | Scale: 50 miles=1 inch | List of sheets | explanatory Appalachian descriptive topography areal geology structure sections | economic geology columnar sections |

Executed by the engraving division, U. S. geological survey | Washington, D. C. | 1892 | Chattanooga sheet [-Ringgold sheet]

Title as above on cover, laid loosely inside which are, in each case, the sheets composing the folio.

The following information concerning these atlas folios is taken from the explanatory text which accompanies every folio:

"The Geological Survey is making a large topographic map and a large geologic map of the United States. These large maps are being made in small sections or sheets of convenient and uniform size. Several thousand such sheets are required for the whole of the United States. Taken altogether they will constitute an atlas, and each leaf is called an atlas sheet.

"Three different scales are used on the atlas sheets of the U. S. Geological Survey; the smallest is $\frac{1}{23} \frac{1}{1000}$, the second $\frac{1}{123} \frac{1}{3000}$, and the largest $\frac{1}{52} \frac{1}{500}$. These correspond approximately to four miles, two miles, and one mile of natural length to one inch of map length.

"A map of the United States on the smallest scale used by the U. S. Geological Survey would be 60 feet long and 45 feet high. If drawn on one of the larger scales it would be either two times or four times as long and high. To make it possible to use such a map it is divided into parts printed on atlas sheets of convenient size, about 17 by 21 inches, and bounded by parallels and meridians. Each sheet on the scale of $\frac{1}{125}$ incms contains one square degree (that is, represents an area one degree in extent in each direction); each sheet on the scale of $\frac{1}{125}$ hors contains one-quarter of a square degree; each sheet on the scale of $\frac{1}{525}$ non-sixteenth of a square degree. These areas correspond nearly to 4,000, 1,000, and 250 square miles.

"The atlas sheets, being parts of one great map, are laid out without reference to political boundary lines of any kind. They are not state, county, or town maps, but only parts of one map of the United States. For convenience of reference they are given such names as will readily suggest the region shown.

Bull. 100—20

لغا

305

"The details belonging to the geologic map are numerous, and in some districts a single sheet does not suffice for their representation without confusion. In such cases special groups of facts are represented on different copies of the same base map. In many of the northern states the Pleistocene formations are varied in character and require representation in detail, yet fail to conceal wholly the underlying formations, so that the latter also can be mapped. In such case a special sheet is devoted to the Pleistocene formations. In regions where the rocks are greatly folded it is specially important that record be made of their inclination or dip. To this end structure sections are delineated on a sheet, which is a partial duplicate of the general geologic map, so as to bring them into close relation to the representation of formation areas, and there is added a special notation to indicate the direction and amount of dip. In certain districts where economic resources are sufficiently important, a special sheet is devoted to the representation of mines and minerals in their relation to the rock formations."

At this writing the following six folios have been finished, but there is yet no edition for distribution, though it is hoped one will soon be ready.

Folio.	Sheets.
Chattanooga, Tenn	Explanatory. Appalachian. Descriptive. Topography. Areal geology. Structure sections. Economic geology. Columnar sections.
Hawley, Mass	Explanatory. Green Mountain. Descriptive. Topography. Areal geology. Economic geology. Structure sections.
Sacramento, Cal	Explanatory. Sketch of Gold Belt. Descriptive text. Topography. Areal geology. Economic geology. Structure sections.
Lassen Peak, Cal	Explanatory. Descriptive. Topography. Areal geology. Economic geology. Illustrations of the Cinder Cone. Explanatory.
Kingston, Tonn	Appalachian. Descriptive. Topography. Areal geology. Economic geology. Structure sections. Columnar sections.
Ringgold, TennGa	Explanatory. Appalachian. Descriptive. Topography. Areal geology. Economic geology. Structure sections. Columnar sections.

Special geologic sheets and maps accompany many of the volumes of text; see entries under "Maps, geologic" in the index, pp. 410-416 of this bulletin.

WARMAN.] GEOLOGIC FOLIOS AND TOPOGRAPHIC ATLAS SHEETS. 307

TOPOGRAPHIC ATLAS SHEETS.

Topography is the basis of geologic representation, and as no suitable topographic map of the country existed, the preparation of such a map claimed the first attention of the survey. The topographic work is therefore well advanced, the following atlas sheets having been finished. The plates are ready for the press, but no edition for general distribution has been printed, and the survey is therefore supplied with only a limited number of proofs.

Locality.	Name of sheet.			ation	of	Area	Scale.	Contour
	Tranie of ances.	La	it.	Lo	ng.	covered.		interval.
		0		0				Feet.
Maine	Portland	43	30	70	15	1 degree	1:62500	
	Newfield	43	30	70	45	do	do	
	Biddeford	43	15	70	15		ob	
1.4	Kennebunk	43	15	70	30	100000000000000000000000000000000000000	do	
	Gardiner	44	1.75	69	45	100,000,000,000,000	do	
	Freeport		45	70	00		do	
	Augusta	44	15	69	45	12 10 10 10 10 10	ob	
	Buxton	43		70	30	the second se	do	
	Waterville	44	1.1	69	30	1.	do	F
	Small Point	43	30	69	45		do	
	Boothbay	-	45	69	30	do		
	Bath	43	45	69	45		do	0.000
	Wiscasset	44	00	60	30		do	
	Vassalboro	44	15	69	30	100 miles 100 miles	do	
	Norridgewock	44	30	69	45	the second second second second	do	
Maine and New Hamp-	York	43	00	70	30	1.1.2.2.2.2.2.2.2.2.1	do	
shire.	Dover	43	00	70	45	A COMPANY OF A	do	
Buile.	Berwick	43	15	70	45	do	10.0 Jes. 10 001	1
New Hampshire	Mount Washington	44	15	71	15	the second second	do	
New Hanpshire and Ver-	Brattleboro	42	45	72			do	
mont.		42	40	12	30	112.17		
Vermont	Wilmington	42	45	72	45		do	
	Rutland	43	30	72	45	a second second	do	1.1
And States	Wallingford	43	15	72	45		ob	
Massachusetts and New	Newburyport	42	45	70	45	1000 mg 100 mg	do	
Hampshire.	Haverhill	42	45	71	00	10000000000	ob	
	Lawrence	42	30	71	00	1	do	
	Lowell	42	30	71	15	and the second second	do	
	Groton	42	30	71	30	do	ob	
	Fitchburg	42	30	71	45	a production of the second	do	
the man in the second	Winchendon	42	00	72	00	do	do	1.1.1
Massachusetts, New Hampshire, and Ver- mont.	Warwick	42	30	72	15	do	do	
Massachusetts and Ver-	Greenfield	42	30	72	30	do	do	
mont.	Hawley	42	30	72	45	A Martine and Art Art	do	
	Greylock	42	30	73	00	110000000000000000000000000000000000000	do	1.1.1.1
Massachusetts, Vermont, and New York.	Berlin	42	30	73	15	111111111111111111111111111111111111111	do	
Massachusetts and New York.	Pittsfield	42	15	73	15	do	do	1.10
Massachusetts	Gloucester	42	30	70	30	do	do	1 5
	Salem	42	80	70	45	C S S S S S S S S S S S	do	
	Boston Bay	42	15	70	45	The second second second	do	
	Boston	42	15	71		The second second second	do	

X

Locality.	Name of sheet.	De	sign	ation cet.	of	Area	Scale.	Contour interval.
		L	at.	Lo	ng.	covered.		
	-	0	1	0				Feet.
Massachusetts	Framingham	42	15	71	15	1ª degree	1:62500	2
	Marlboro	42	15	71	30	do	do	2
	Worcester	42	15	71	45		do	1
	Barre	42	15	72	00	do	do	2
	Belchertown	42	15	72	15	do		2
	Northampton	42	15	72		do	1	5
	Chesterfield	42	15	72		do		4.9
	Becket	42	15	73	00	do		
	Provincetown	42	00	70	00	do		-
	Duxbury	42	00	70	30	do		2
	Abington	42	00	70	45	do	a state of the second	2
	Dedham	42	00	71	00	do		2
	Wellfleet	41	125.1	69	55	do		1
	Plymouth		45	70	30	do		
	Middleboro	41	45	70	45	do		
10 A A	Taunton	41	45	1.1.1	00	do	A CONTRACTOR OF	
	Chatham	41	45	71		do	1.	
	Yarmouth	41	30	69	45	do	the second s	
		41	30	70	00	1		
	Barnstable	41	32	70	15	do		
	Falmouth	41	30	70	30	do	1.	
	New Bedford	41	30	70	45	do		
	Nantucket	41	13	69	57	do		
	Muskeget	41	15	70	12	do	1.	
	Marthas Vineyard	41	15	70	27	do		
And the second second	Gay Head	41	15	70	42	do		1
Massachusetts and Con-	Webster	42	00	71	45	do		
necticut.	Brookfield	42	00	72	00	do	1.	
	Palmer	42	00	72	15	do	Contract of the second	
	Springfield	42	00	72	30	do		1.1.1
	Granville	42	00	72	45	do	C	
	Sandisfield	42	00	73	00	do		
Massachusetts, Connect-	Sheffield	42	00	73	15	do	do	
icut, and New York.								
Massachusetts and	Franklin	42	00	71		:	do	
Rhode Island.	Blackstone	42	00	71	30	1	do	1
	Providence	41	45	71	15		do	
	Fall River	41	30	71		do	1	:
Rhode Island	Burrilville	41	45	71	30		do	
	Narragansett Bay	41	30	71		1	do	
	Kent	41	30	71	30		do	
	Sakonnet	41	15	71		do	1	
Rhode Island	Newport	41	15	71		1	do	
•	Charlestown	41	15	71	30	1	do	
	Block Island	41		71			do	
Rhode Island and Con-		41					do	
necticut.	Moosup	41		71	45	do	do	
Rhode Island, Connecti-	Stonington	41	15	71	45	do	do	
cut, and New York.						!		
Connecticut	Meriden	41			45	do	do	
	Waterbury	41	30	73	00	do	do	
	New Milford	41	30	73			do	
	New Haven	41	15	72			do	
	Derby	41	15	60	~	1	do	

WARMAN.]

.

.

Locality.	Name of sheet.	De	signa	ation et.	of	Area	Scale.	Contour
	trane of anocy.	Lat.		Lo	ng.	covered.	acaro.	interval.
		0	1	0		1		Feet.
Connecticut	Bridgeport	41	00	73	00	1 degree	1:62500	20
	Norwalk	41	00	73	15	do	do	20
1	Danbury	41	15	73	15		do	20
	Winsted	41	45	73	00		do	20
	New London	41	15	72	00	1	do	20
	Tolland	41	45	72	15	do	1 1 1 1 1 1 1 1 1 1 1 1 1 1 1 1 1 1 1	2
	Hartford	41	45	72	30		do	2
	Granby	41	45	72	45	do		2
	Saybrook	41	15	72	15		do	2
	Guilford	41	15	72	30	do	the second s	2
	Woodstock		125	72	00	1	do	2
	COLORADORE COMPANY AND A COLORADOR	41	45	1.1.1		do		20
	Gilead	41	30	72	15			20
a fear of the second of	Middletown	41	30	72	30		do	2
Ver Werk and Convert	Norwich	41	30	72	00		do	2
New York and Connect- icut.	Stamford	41	00	73	30		do	
New York	Albany	42	30	73	45		do	20
1	West Point	41	15	73	45	1	do	20
	Brooklyn	40	30	73	45	and a second second second	do	2
	Carmel	41	15	73	30	Concern and a second	do	2
	Clove	41	30	73	30	10.000	do	20
1. 1. 1. 1. 1. 1. 1. 1. 1. 1. 1. 1. 1. 1	1'roy	42	30	73	30		do	2
New York and New Jer- sey.	Harlem	40	45	73	45	do	do	20
	Staten Island	40	30	74	00	do	do	2
	Ramapo	41	00	74	00	do	do	2
	Greenwood lake	41	00	74	15		do	2
13.03 m k	Tarrytown	41	00	7,3	45	do	do	2
New Jersey	Franklin	41	00	74	30	do	do	2
	Paterson	41	00	74	00	do	do	2
	Morristown	40	45	74	15	do	do	2
	Lake Hopatcong	40	45	74	30	do	do	2
	Hackettstown	40	45	74	45	do	do	2
	Plainfield	40	30	74	15	do	do	2
	Somerville	40	30	74	30	do	do	2
	High Bridge	40	30	74	45	do	do	2
	Sandy Hook	40	15	74	00	do	do	1
	New Brunswick	40	15	74	15	do	do	1
	Princeton	40	15	74	30	1	do	1
	Asbury Park	40	00	74	00	and the second second	do	1
	Cassville	40	00	74	15	do	do	1
	Bordentown	40	00	74	30		do	1
	Barnegat	39	45	74	00	A	do	1
-	Whitings	39	45	74	15	do	do	1
	Pemberton	39		74	30		do	1
	Mount Holly	39		74			do	1
	Long Beach	39		1.12	00		do	1
	Little Egg Harbor	39		74			do	1
	Mullicas	39		74	30		do	1
	Hammonton	39		74	45		do	1
	Glassboro	39		75	00		do	1
	Salem	39	30	75	15	do	do	
	Atlantic City		15	74			do	

309

•

Locality.	Name of sheet.		sigu	ation eet.	of	Area covered.	Scale.	Contour interval.
		Lat.		Lo	ng.	coverea.		
		0	,	0				Feet.
New Jersey	Great Egg Harbor	39	15	74	30	A degree	1:62500	A ces.
tien obrocy	Tuckahoe	39	15	74	45		do	
	Bridgeton	39	15	75	00	F	do	
	Sea Isle	39	00	74	30		do	
	Dennisville	39	00	74	45		do	
	Maurice Cove	39	00	75	00	do		
	Cape May	38	45	74	45	do		
New Jersey and Penn- sylvania.	Wallpack	41	00	74	45	do	and the second	
	Delaware Water Gap.	40	45	75	00	do	do	
÷	Easton	40	30	75	00	do	do	1.00
	Lambertville	40	15	74	45	do	do	
	Burlington	40	00	74	45	do	do	1.1.1.1.1.1.1
	Philadelphia	39	45	75	00	do	do	1.1.1
Pennsylvania	Scranton	41	15	75	30	do	do	
	Hazelton	40	45	75	45	do	do	
	Catawissa	40	45	76	15	do	do	
	Lykens	40	30	76	30	do	do	
	Doylestown	40	15	75	00	do	do	
	Quakertown	40	15	75	15	do	do	
	Lebanon	40	15	76	15	do	do	(
	Germantown	40	00	75	00	do	ob	
	Shamokin	40	45	76	30	do	do	
	Pottsville	40	30	76	00	do	do	
	Dundaff	41	30	75	30		do	
	Honesdale	41	30	75	15		do	
	Harrisburg	40	15	76	45	do	do	
1.1	Hummelstown	40	15	76	30	do		
and a second statement of	Pittston	41	15	75	45	and the second second	do	
New Jørsey and Delaware		39	15	75	15		do	
Maryland	Baltimore	39	15	76	30	11 PACE 0.0 PA	do	
	Brandy wine	38	30	76	45	do	and the second se	
	Annapolis	38	45	76	15	1.	do	
•	Wicomico	38	15	76	30		do	
0	Owensville	38	45	76	30		do	
	Relay	39	00	76	30	Contraction of the second	do	
	Ellicott	39	15	76	45	1 1 1 1 1 1 1 1 1 1 1 1	do	
	Drum Point	38	15	76	15		do	
	Prince Fredericktown.	. 38	30	76	30		do	
	Laurel	39	00	. 76	45	and the second se	do	
	Leonardtown	38	15	76	30		do	
	Sharps Island	38	30	76	15		do	
	North Point	39	00	76		do	the second se	
Maryland and District of Columbia	Gunpowder East Washington	3 9 38	15 45	1.		And a state of the second second	do	
Maryland, District of	West Washington	38	45	77	00	do	do	
Columbia, and Virginia.		38	30	77		i degree.		1
Maryland, Virginia, and	Harpers Ferry	39	00	77	30			
West Virginia.	Romney	39	00	78	30		do	
Maryland and West Vir- ginia.	Piedmont	39	00	79	00		do	
Maryland and Virginia	Frederick	39	00	77	00	do	do	
	Fredericksburg	38	00	77			do	

~

Locality.	Name of sheet.			ation eet.	of	Area	Scale.	Contour
	and or shoes	L	Lat.		ng.	covered.		interval
	-	0	1	0	,	1	1	Feet.
Maryland and Virginia	Point Lookout	38	00	76	15	to degree	1:62500	
and Junea and Turginia.	Piney Point	38	00	76	30	do		
	Montross	38	00	76	45		do	
Virginia	Warrenton	38	30	77	30	+ degree.	a loss of the second	1
. u.g.m.a	Luray	38	30	78	00		do	1
	Spottaylvania	38	00	77	30	1	do	
	Gordonsville	38	00	78	00		do	1
	Harrisonburg	38	00	78	00	1	do	1
	Goochland	37	30	77	30		do	
	Palmyra	37	30	78	00		do	1
	Buckingham	37	30	78	30		do	1
2. N	Lexington	37	30	79	00		do	1
	Natural Bridge	37	30	79	30	Contraction of the second seco	do	1
20.00	Farmville	37	00	78	00		do	
	Roanoke	37		79	30	the second se	do	1
	Appomattox	37	00	78	30	and the second second	do	
	Lynchburg	37	00	79	00		do	1
	Virginia Beach	36	30	75	30		do	
	Norfolk.	36	30	78	00	·	do	
Virginia and] West Vir-	Winchester	39	00	78	00	1	do	1
ginia.	Woodstock	38	30	78	30	1.	lo	1
E.mar.	Franklin	38	30	79	00	100.000	do	1
	Beverly	38	30	79	30		do	1
	Staunton	38	00	79	00	and the second se	do	1
	Monterey	38	00	79	30		do	1
	Lewisburg	37	30	80	00	A CONTRACTOR OF A CONTRACTOR	do	1
	Christiansburg	37	00	80	00		do	1
	Dublin	37	00	80	30	and the second second	do	1
÷.	Pocahontas	37	00	81	00		do	1
A	Tazewell	37	00	81	30		do	1
West Virginia	St. George	39	00	79	30		do	1
	Huntersville	38	00	80	00	and the second second	do	1
2 A A A A A A A A A A A A A A A A A A A	Nicholas	38	00	80	30		do	1
	Kanawha Falls	38	00	81	00	do	do	P
	Hinton	37	30	80	30	do	do	1
	Raleigh	37	30	81	00	do	do	1
	Oceana	37	30	81	30	do	do	1
	Charlestou	38	00	81	30	do	do	1
	Buckbannon	38	30	80	00	do	do	1
0.000 Back	Sutton	38	30	80	30	do	do	1
West Virginia and Ohio.	Huntington	38	00	82	00	do	do	1
West Virginia, Virginia, and Kentucky.	Warfield	37	30	82	00	do	do	1
Kentucky	Prestonburg	37	30	82	30	Contraction of the second	do	1
	Salyersville	37	. 30	83	00	do	do	1
	Hazard	37	00	83	00	do	do	1
	Manchester	37	00	83	30	do	do	1
	Beattyville	37	30	83	30	do	do	1
	Richmond	37	30	84	00	do	do	1
Sector Sector Sector	London	37	00	84	00	and the second sec	do	1
Kentucky and Virginia	Whitesburg	37	00	82	30	do	do	1
and the second second second	Grundy	37	00	82	00	do	de	1

,

Locality.	Name of sheet.			ation set.	of	Area	Scale.	Contour
Locality.	ATTEND OF BROOM		Lat.		ng.	covered.	Scale.	interval.
	N. N	6	1	0				Feet.
Virginia and North Car-	Hillsville	36	30	80	30	I degree.	1:125000	10
ólina.	Wytheville	36	30	81	00		ob	10
Virginia, North Carolina, and Tennessee.	A bingdon	36	30	81	30	1.1.1.1.1.1.1.1	do	10
Virginia and Tennessee	Bristol	36	30	82	00	do	do	10
Kentucky, Virginia, and	Estillville	36	30	82	30	do	do	10
Tennessee.	Jonesville	36	30	83	00	do	do	10
	Cumberland Gap	36	30	83	30	do	do	10
Kentucky and Tennessee	Williamsburg	36	30	84	00	do	do	10
	Wilkesboro	*86	00	81	00	do	do	10
North Carolina	Morganton	35	30	81	30	do	do	10
	Cowee	35	00	83	00	do	ob	10
and the second second	Statesville	35	30	80	30	do	ob	5
North Carolina and Ten-	Roan Mountain	36	00	82	00	do	do	10
nessee.	Cranberry	36	00	81	30	do	do	10
	Greenville	36	00	82	30	do	do	10
	Mount Mitchell	35	30	82	00	do	do	10
	Asheville	35	30	82	30	do	do	10
	Mount Guyot	35	30	83	00	do	do	10
	Knoxville	35	30	83	30	do	do	10
	Nantahalah	35	00	83	30	do	do	10
A	Murphy	35	00	84	00	do	ob	10
North Carolina and South		35	00	82	00	do	do	10
Carolina.	Pisgah	35	00	82	30	do	do	10
Tennessee	Morristown	36	00	83	00	do	do	10
	Maynardville	36	00	83	30	do	do	10
	Loudon'	35	30	84	00	all in the second second second	do	10
	Kingston	35	30	84	30	do	do	10
	Cleveland	35	00	84	30	do	do	10
	Chattanooga	35	00	85	00	do	do	10
	Pikeville	35	30	85	00	1	do	10
	Sewanee	35	00	85	30	do	do	10
	McMinnville	35	30	85	30	do	do	. 10
1	Briceville	36	00	84	00	do	do	10
South Carolina	Pickens	34	30	82	30	do	do	10
	Abbeville	34	00	82	00		do	5
South Carolina and Geor-	Walhalla	34	30	83	00		do	5
gia.	Elberton	34	00	82	30	do	do	10
	McCormick	33	30	82	00	do	do	5
Georgia	Dahlonega	34	30	83	30	do	do	10
	Ellijay	34	30	84	00	.do	do	10
	Dalton	34	30	84	30	do	do	10
	Carnesville	34	00	83	00	do	do	10
	Gainesville	34	00	83	30	do	do	10
	Suwance	34	00	84	00	do	do	10
	Cartersville	34	00	84	30		do	10
	Atlanta	33	30	84	00		do	10
	Marietta	33	30	84	30		do	E
Georgia and Alabama	Ringgold	34	30	85	00		do	10
	Rome	34	00	85	00	and the second sec	do	10
	Tallapoosa	33	30	85	00		do	10
Alabama	Stevenson	34	30	85	30		do	
	Scottsboro	34	30	86	00		do	
	Huntsville	34	30	86			do	

312

WARMAN.]

Designation of Area Contour sheet. Locality. Name of sheet. Scale. covered. interval. Lat. Long. a i ô Feet. Fort Payne 1 degree. 1:125000 Alabama Gadsden ob..... ob..... Cullman ob ob..... ob..... ob..... Anniston Springvilledo do do do Birminghamdo do Ashland ob..... ob..... Talladega.....do do Bessemerdo do Clanton. Louisiana..... Ja degree 1: 62500 Bonnett Carre do do Spanish Fort None. New Orleans.....do do Lac des Allemandsdo dodo do St. Bernard Hahnville ob..... ob..... Thibodeauxdo do ob..... ob..... Pointe à la Hache do do Quarantine do do Barataria ob. do None. Fort Livingstone Chef Menteur do None. ...do do Cut Off Cheniere Caminada... None. 00.0 do do Houma Mount Airy do do ob ob Donaldsonville West Deltado do None. Creole do do None. Gibson do do κ East Delta ob do Forta ob do La Fortuna..... 29 ob..... ob..... Shell Beach ob..... do Cat Island do do Toulme do do Rigoletsdo do Florida Dunellondo dodo do Arredondo Sun Prairiedo do Wisconsin Waterloodo do Madison 43do do Koshkonong Stoughtondo do Evanavilledo do Whitewaterdo do Eagle do do Watertowndo do Port Washington do do Bayviewdo do Racine..... do do Oconomowoc..... do do Waukesha..... 43 00 do do

.

.

314 PUBLICATIONS OF THE U. S. GEOLOGICAL SURVEY. (BULL 100.

Locality.	Name of sheet.	Designation of sheet.				Area covered.	Scale.	Contour
	1	Lat.		Lo	ng.	covered.		interval.
	•	0		0				Feet.
Wisconsin	Milwankee	43	00	87	45	A degree	1:62500	2
Contraction States and the second	Muskego	42	45	88	00		do	2
Illinois	Desplaines	41	45	87	45		do	1
Construction of the second	Riverside	41	30	87	45		do	1
	Joliet	41	30	88	00	do	1	1
	Wilmington	41	15	88	00	do	do	1
	Morris	41	15	88	15	do	do	1
	Marseilles	41	15	88	30	do	do	1
	Ottawa	41	15	88	45	do	do	1
	Chicago	41	45	87	30	do	do	
	Lacon	41	00	89	15	do	do	1
	Lasalle	41	15	89	00	do	do	1
	Hennepin	41	15	89	15	do	do	1
Illinois and Indiana	Calumet	41	30	87	30	do	do	
lowa	Maquoketa	42	00	90	30	do	oh	
	Baldwin	42	00	90	45	do	do	4
	Monticello	42	00	91	00	do	do	4
- · · · · · · · · · · · · · · · · · · ·	Anamosa	42	00	91	15	do	do	:
	Marion	42	00	91	30	do	do	1
	Shellsburg	42	00	91	45	do	do	3
	DeWitt	41	45	90	30	do	do	
	Wheatland	41	45	90	45	do	do	1
	Tipton	41	45	91	00	do	do	
	Mechanicsville	41	45	91	15	do	do	
	Cedar Rapids	41	45	91	30	do	do	1.1
	Amana	41	45	91	45	do	do	- 3
	West Liberty	41	30	91	15	do	do	1 3
	Iowa City	41	30	91	30	do	do	
	Oxford	41	30	91	45	do		3
	Davenport	41	30	90	30	do		
	Durant	40	30	90	45	do	and the second	
	Wilton Junction	41	30	91	00		do	
lowa and Illinois	Clinton	41	45	90	00	do		1
1.2.1.1.1.1.1.1.1.1.1.1.1.1.1.1.1.1.1.1	Goose Lake	41	45	90	15	do	The second s	
	Leclaire	41	30	90	15	do	A THE ADDRESS OF A DRESS OF A	1
	Savanna	42	00	90	00	and the second se	do	1
Missouri and Illinois	Louisiana	39	00	91	00	‡ degree.	1:125000	
	St. Louis, East	38	30	90	00	re degree	1:62500	5
fissouri	St. Louis, West	38	30	90	15	do	do	2
	Mexico	39	00	91	30	1 degree.	1:125000	
	Moberly	39	00	92	00		do	1
	Glasgow	39	00	92	30		do	1
	Marshall	39	00	93	00	do		
	Lexington	39	00	93	30		do	
	Independence	39	00	94	00		do	0.000
	Hermann	38	1.5	91	00		do	
	Fulton	38	30	91	30	1.11.11.11.11.11.11	do	
	Jefferson City	38	1.1.1	92			do	
	Boouville	38	1221	92	30		do	
	Sedalia	38	30	93	00		do	
	Warrensburg	38	30	93	30		do	
	Harrisonville	38	30	94	00		do	
	Tuscumbia	38 38	00	92 92	00		do	

WARMAN.]

ĸ.

TOPOGRAPHIC ATLAS SHEETS.

Designation of sheet. Area covered. Contour Locality. Name of sheet. Scale. interval. Lat. Long. . Feet. 93 00 1 degree 1:125000 Missouri..... Warsaw Clinton 93 30 do do 94 00do do Batler Bolivar do dodo do Stocktondo do Nevadado do Springfield do do Greenfielddo i....do Carthagedo do Missouri and Kansas Atchison do do Kansas Citydo do Olathedo do Mound Citydo do Fort Scottdo do Joplindo do Hiawatha..... Kansasdo do Seneca..... 96 30do do Marysville.....do do Oskaloosa 05 00do do Торека ob ob Wamego.....do do Junction Citydo do Lawrence.....do do Burlingamedo do Eskridgedo do Parkervilledo do Abilene.....do do Garnett..... do do Burlington Emporiadodo do do Cotttonwood Falls do do Newtondo do Hutchinsondo do Lyons do do Great Bend Larneddo dodo do Ness City Iola..... ob.... ob.... Fredonia..... ob..... ob.....do do Eurekado do Eldoradodo do Wichita ob do Cheneydo do Kingman Prattdo do ob.... ob.... Kinsleydo do Spearville Parsons..... do dodo do Independencedo do Sedan Burdendo dodo do Wellington do do Caldwell.....

Anthony

37 00 98 00

....do do

316 PUBLICATIONS OF THE U. S. GEOLOGICAL SUBVEY. (BULL 100.

.

Locality.	Name of sheet.	De	sign sh	ation eet.	of	Area covered.	Scale.	Contour interval.
			Lat.		ng.	coverbu.		interval.
		0	,	0	,			Feet.
Kansas	Dodge	37	30	100	00	1 degree	1:125000	20
	Meade	37	00	100	00		do	20
	Clay Center	39	00	97	00		do	20
a (Concordia	39	30	97	30		do	20
	Minneapolis	39	00	97	30		do	20
1.0	Medicine Lodge	37	00	98	30	do	do	20
	Coldwater	37	00	99	00		do	20
	Salina	38	30	97	30	do	do	20
	Washington	39	00	97	00	do	do	20
Arkansas	Mountain View	36	30	92	00	do	do	50
A THE REAL PROPERTY OF A	Marshall	35	30	92	30	do	do	50
	Morrillton	35	`00 `	92	30	do	do	50
	Dardanelle	35	00	93	00		do	50
	Magazine Mountain	35	00	93	30		do	50
	Fort Smith	35	00	94	00		do	50
	Benton	34	30	92	30		do	50
	Hot Springs	34	30	93	00		do	50
	Mount Ida	34	30	93	30		do	50
	Poteau Mountain	34	30		00	1 1	do	50
	Aplin	35	00	93	00	1 degree	1: 62500	20
	Greenwood	35	00	94	15		do	. 20
	Atkins	35	00	92			do	20
	Washburn	35	00		00		do	20
	Petit Jean	35	00			1	do	20
	Danville	35	00		15		do	20
	Russellville	35	15	93			do	20
	Clarksville	35	15	93	15		do	20
	Coal Hill	35	15	93	30		do	20
	Van Buren	35	15	94	15		do	20
	Arbuckle	35	15	94	00	do	do	20
	Ozark	35	15	93	45		do	20
	Oak Mountain	35	15	92			do	20
	Mountain Home	36	00	92		1 degree	1:125000	50
	Batesville	35	30	91			do	50
	Little Rock	34	30	92			do :	50
	Yellville	36	00	92	30	do	do	50
Гехаз	Dallas	32	30	96			do	21
	Fort Worth	32	30	97	00		do	21
	Weatherford	32	30	. 97	30		do	50
	Palo Pinto	32	30	98			do	50
	Breckenridge	32	30	98			do	50
	Albany	32	30	99	00	do	do	50
	Anson	32	30	99	30	do		50
	Cleburne	32	00	97	00	do	do	50
	Granbury	32	00	97			do	50
	Stephenville	32	00	98	00	do	do . 	5
	Eastland	32	00	98			do	
	Meridian	31	30	97			do	
	Hamilton	31	30	98	00	do	do	5
	Brownwood	31	30	98			do	1 5
	Coleman	31	30	90			do	5
	Gatesville	31	00	97	30	do	do	54
	Lampasaa	31	00	98	00	do	do	5
	San Saba	31	00				do	

.

.

.

Locality.	Name of sheet.	De	signa	ation cet.	of	Area covered.	Scale.	Contour interval.
		La	t.	Lo	ng.	coverea.		Interval.
		0	1	0	,			Feet
Texas	Brady	31	00	99	00	1 degree.	1:125000	50
10148	Taylor	30	30	97	00		do	50
	Georgetown	30	30	97	30	1	do	50
	Burnet	30	30	98	00	1 C C C C C C C C C C C C C C C C C C C	do	54
	Llano	30	30	98	30		do	54
	Mason	30	30	99	00		do	54
	Bastrop	30	00	97	00	2	do	* 5
	Austin	30	00	97	30	1	do	5
	Blanco	30	00	98	00	do	a second s	50
	Fredericksburg	30	00	198	30	do	1	5
	Kerrville	30	00	99	00	1.100.000 000.000	do	. 5
	Albany	32	30	99	00	do		5
	Hayrick	31	30	100	00	do		5
	San Angelo	31	00	100	00	do	do	5
	Wлсо	31	30	97	00	do	do	5
	Temple	31	00	97	00	do		5
	Eden	31	00	99	30	do	do	5
	Abilene	32	00	99	30	do	do	5
	Ballinger	31	30	99	30	do	do	5
	Sierra Blanca	31	00	105	00	do		5
	Rohy	52	30	100	00	do	do	2
	Nueces	29	30	100	00	do	do	2
South Dakota	Rapid City	44	00	103	00	do	do	10
Montana	Fort Benton	47	00	110	00	1 degree.	1:250000	20
	Great Falls	47	00	111	00	do	do	20
	Big Snowy Mountain .	46	00	109	00	do :	do	20
	Little Belt Mountain .	46	00	110	00	do	do	· 20
	Fort Logan	46	00	111	00	do	do	20
	Helena	46	00	112	00	do	do	20
	Livingston	45	00	110	00	do	do	20
	Three Forks	45	00	111	00	do	do	20
	Dillon	45	00	112	00	do	do	20
	Big Timber	45	30	109	30	a degree.	1:125000	5
	Stillwater	45	30	109	00	do		5
	Huntley	45	30	108	00	do	1:62500	5
Yellowstone National	Canyon	44	30	110	00	do		10
Park.	Gallatin	44	30	110	30	do		10
	Lake	44	00	110	00	do		10
	Shoshone	44	00	110	30	1	do	10
Wyoming	Fort Steele	41	30	106	30		do	25 and 5
Idaho	Camas Prairie	43	00	115	00	do	do	10
	Mountain Home	43	00	115	30	do	do	10
	Bisuka	43	00	116	00	do	do	25, 50, 10
	Boise	43	30	116	00		do	25, 50, 10
	Nampa	43	30	116	30	1.	do	1.2.2.2.2.2.2.2.2
	Bear Valley		00	115	00		do	10
Oregon	Squaw Valley	44	00	116	00	1	do	
Oregon	Klamath Ashland	42	00	121		1 degree.		20
Colorado	East Denver	42 39	00 30	122	00 30		do 1 : 125000	20
UUIUI auu	Crested Butte			104		degree.		5
	Anthracite	38	45	106				10
		38	45	107		do		10
	Arroya	38	30	103	υU	a degree.	1:125000	10

•

.

318 PUBLICATIONS OF THE U. S. GEOLOGICAL SURVEY. [BULL 100.

Locality.	Name of sheet.		Designation of sheet.			Area	Scale.	Contour	
		L	at.	Lo	ng.	covered.	0	interval.	
		0	1	0		1.0.0			
Colorado	Big Springs	38	30	104	00	1 degree.	1:125000	10	
	Las Animas	38	00	103	00		do	1	
	Catlin	38	00	103	30		do	1	
	Nepesta	38	00	104	00	1	do	1	
		38	00	104	80		do		
	Pueblo			1222				1	
	Higbee	37	30	103	00		do	1	
	Timpas	37	30	103	30		do	1	
	Apishapa	37	30	104	00		do	1	
	Kit Carson	38	30	102	30	do	do	1.1.1	
	Vilas	37	00	102	00	do	do	1	
	Lamar	38	00	102	30	do	do	3	
	Cheyenne Wells	38	30	102	00	do	do	3	
	Limon	39	00	103	30	do	do		
	Leadville	39	00	106	00		do	25, 50, 1	
	Huerfano Park	37	30	105	00	1 1 1 1 1 1 1 1 1 1 1 1 1 1 1 1 1 1 1	do	25, 50, 1	
	Walsenburg	37	30	104	30		do	25, 50, 1	
	Colorado Springs	38	30	104	30		do	25, 50, 1	
				1000		Contraction of the second	1.0000000000000000000000000000000000000		
	El Moro	37	00	104	00		do	25, 50, 1	
	Canyon City	38	00	105	00		do	25, 50, 1	
	Trinidad	37	00	104	30		do	25, 50, 1	
	Mesa de Maya	37	00	103	30	and the second	do	25, 50, 1	
	Mount Carriso	37	00	103	00	do	do	25, 50, 1	
	Two Butte	37	30	102	30	do	do	25 and	
	Springfield	37	00	102	30	do	do	25 and	
	Platte Canyon	39	00	105	00	do	do	25, 50, 1	
olorado and Kansas	Grenada	38	00	102	00	do	do		
olorado and Utah	Ashley	40	00	109	00	1 degree.		2	
olorado and Cont	East Tavaputs	39	00	109	00		do	2	
	La Sal	38	00	109	00		do	2	
	Abajo	37	00	109	00	do		2	
a service a service of the				1.000		100 M 100 M 100 M 100 M	and the second		
tah	Uinta	40	00	110	00	CONTRACTOR STREET	do	2	
	Salt Lake	40	00	111	00		do	2	
	Tooele Valley	40	00	112	00	1.	do	2	
	Price River	39	60	110	00		do	2	
	Manti	39	00	111	00	do	do	2	
	Sevier Desert	39	00	112	00	do	do	2	
	San Rafael	38	00	110	00	do	do	2	
	Fish Lake	38	00	111	00	do	do	2	
	Beaver	38	00	112	00	do	do	2	
	Henry Mountain	37	00	110	00	The second second	do	2	
	Escalante	37	00	111			do	2	
	Kanab	37	00	112	00	1.5.5.5.5.5.5.5.5.5	do	2	
	St. George	37	00	113	00	a second s	do	2	
5 C	TO THE PLACE AND ADDRESS OF ADDRES			1.575		the second se	and the second sec	2	
tah and Nevada	Pioche	37	00	114	00	and the second second second	do		
evada	Paradise	41	00	117			do	2	
	Disaster	41	00	118	00		do	2	
	Long Valley	41	00	119	00		do	2	
	Granite Range	40	00	119	00		do	2	
	Carson	39	00	119	30	a degree.	1:125000	1	
	Reno	39	30	119	30	do	do	1	
	Wabuska	39	00	119	00		do	1	
	Wadsworth	39	30	119		CONTRACTOR OF	do	. 1	
	Truckee		00	120	00	the second se	do	1	
		39		1.0.2				1	
evada and California	Wellington	38	30	119	00		do	1.	

•

٠

,

~

•

.

Locality.	Name of sheet.			ation eet.	of	Area	Scale.	Contour
	THE OF BECCH	La	ut.	Lo	ng.	covered.		interval.
		0		0				Fort.
California	Alturas	41	00	120	00	1 degree.	1:250000	20
	Modoc Lava Bed	41	00	121	00	do	do	20
	Shasta	41	00	122	00	do	do	20
	Honey Lake	40	00	120	00	do	do	20
	Lassen Peak	40	00	121	00	do	do	20
	Red Bluff	40	00	122	00	do	do	20
	Downieville	39	30	120	30	idegree.	1:125000	1
	Bidwell Bar	39	30	121	00	do	do	1
	Chico	39	30	121	30	do	do	10
	Colfax	39	00	120	30	do	do	10
	Nevada City	39	00	121	00	do	do	10
	Marysville	39	00	121	30	do	do	10
	Placerville	38	30	120	30	do	do	10
	Sacramento	38	30	121	00	do	do	10
	Jackson	38	00	120	30	do	do	10
	Pyramid Peak	38	30	120	00	do	do	10
	Sierraville	. 39	30	120	00	do	do	1
	Sonora	37	30	120	00	do	do	1
	Escondido	33	00	117	00	A degree		1 3
	Oceanside	33	00	117	15		do	
and the second s	El Cajon	32	45	116	45		do	3
New Mexico	Largo	36	00	107	00	1 degree.	1:250000	2
	Chaco	36	00	108	00	do	do	2
	Santa Clara	35	30	106	00	i degree.	1:125000	1
	Jemez	35	30	106	30		do	1
	Albuquerque	35	00	106	30	do	do	
	Mount Taylor	35	00	107	00	1 degree.	1:250000	2
	Wingate	35	00	108	00	do	do	2
	Las Vegas	35	30	105	00	degree.		
	Watrous	35	30	104	30		do	1
	Bernal	35	00	105	00	do		
	Corazon	35	00	104	30	do	do	1
	Las Cruces	32	00	106	30		do	25 and 1
	Lamy	35	00	105	30	1	do	50 and 1
	San Pedro	35	00	106	00	do	do	50 and 1
a de la companya de l	Santa Fe	35	30	105	30	do	do	1
New Mexico and Arizona.	Canyon de Chelly	36	00	109	00	1 degree.	1:250000	2
West of the state of the	Fort Defiance	35	00	109	00	do	do	2
	St. Johns	34	00	109	00	do	do	2
Arizona	Marsh Pass	36	00	110	00	do	do	2
There a second state and show	Echo Cliffs	36	00	111	00	do	do	2
	Kaibab	36	00	112	00	do	do	2
	Mount Trumbull	36	00	113	00	do	do	2
	Tusayan	35	00	110	00	do	do	2
	San Francisco Moun- tain.	35	00	111	00	do	do	2
	Chino	35	00	112	00	do	do	2
	Diamond Creek	35	00	113	00	do	do	2
	Holbrook	34	00	110	00	do	do	2
	Verde	34	00	111	00	do	do	2
	Prescott	34	00	112	00	do	do	2
Arizona and Nevada	St. Thomas	36	00	114	00	do	do	2
Arizona, Nevada, and California.	Camp Mohave		00	114	00		do	2

•

.

SPECIAL TOPOGRAPHIC SHEETS.

Aspen, Colorado. Scale, 1:9,600; contour interval, 25 feet. Bauner Hill, California. Scale, 1: 14,400; contour interval, 20 feet. Grass Valley, California. Scale, 1: 14,400; contour interval, 20 feet. Genesce, California. Scale, 1: 31,680; contour interval, 50 feet. Taylorsville, California. Scale, 1: 31,680; contour interval, 50 feet. Indian Valley, California. Scale, 1: 62,500; contour interval, 50 feet.

Other special topographic sheets accompany some of the volumes of text; see especially contents of atlases to monographs II, III, XII, XIII, XX, as detailed on pages 96, 98, 113, 115, and 125 of this bulletin.

MISCELLANEOUS TOPOGRAPHIC MAPS.

Contour map of the United States; scale 1: 2,500,000. 9 sheets. Contour map of the United States; scale 1: 7,000,000. 1 sheet. Hypsometric map of the United States; scale 1: 7,000,000. 1 sheet. Index map of the United States; scale 1: 2,500,000. 9 sheets. Base map of the United States; scale 1: 7,000,000. 1 sheet. Base map of the United States; scale 1: 14,000,000. 1 sheet.

Contour map of the state of Massachusetts; scale 1:250,000. 4 sheets.

Contour map of the state of Connecticut; scale 1:125,000. 4 sheets. Contour map of the states of Massachusetts and Rhode Island; scale 1:250,000. 4 sheets.

Contour map of the drainage basin of the Arkansas river in Colorado; scale 1: 380,160. 2 sheets.

These miscellaneous maps are compilations.

MISCELLANEOUS PUBLICATIONS.

CIRCULARS OF INSTRUCTIONS.

(Circular no. I.) | Department of the interior, | United States geological survey, | office of the director, | Washington, July 16, 1879.

A small sheet, measuring about 5 by 8 inches, with the above heading, and signed "Clarence King, director." It calls the attention of officers and employees of the survey to the provision of law prohibiting personal or private interest by the director and members of the survey in the lands or mineral wealth of the region under survey and their execution of surveys or examinations for private parties or corporations.

Circular no. 2. | Department of the interior, | United States geological survey, | office of the director, | Washington, July 16, 1879.

A small sheet, measuring about 5 by 8 inches, with the above heading, and signed "Clarence King, director." It relates to official correspondence.

Circular no. 3. | Department of the interior, | United States geological survey, | office of the director, | Washington, D. C., April 1, 1880.

A small circular, pp. [1]-3, verso blank, measuring about 5 by 8 inches, and signed "Clarence King, director." It relates to reports to be rendered by disbursing officers.

(Circular no. 4.) | Department of the interior, | United States geological survey, | office of the director, | Washington, May 26, 1880.

A small sheet, measuring about 5 by 8 inches, with the above heading, and signed "Clarence King, director." It relates to the entering by members of the survey of private or corporate mining property and to giving expert testimony in lawsuits.

Circular no. 5. | Department of the interior, | United States geological survey, | office of the director, | Washington, D. C., September 10, 1881. | Instructions relating to the form of the reports of the | U. S. geological survey.

A small circular, 2 leaves (verso of each blank), measuring about 5 by 8 inches, and signed "J. W. Powell, director." 1,500 copies issued.

Circular no. 6. | Department of the interior, | United States geological survey, | Washington, D. C., June 6, 1882.

A small sheet, measuring about 5 by 8 inches, with the above heading, and signed "J. W. Powell, director." It relates to the survey ration. 250 copies issued.

These six circulars of instructions were rescinded and superseded by the followivg:

Bull. 100—21

321

REGULATIONS.

United States geological survey | J. W. Powell director | Regulations. | of the | U. S. geological survey | [Survey design] |

Washington | government printing office | 1882

Title as above, verso blank; contents, pp. v-vi; promulgating order by the director, dated Sept. 1, 1882, and approved by the acting secretary of the interior, p. [vii], verso blank; text, pp. 1-51. 8°. Bound in cloth and lettered on front cover: "Regulations | of the | U. S. geological survey | 1882". 200 copies were issued in this form. Besides these there were 50 copies issued with paper covers, the full title being repeated on the cover.

	T #RA.
Chapter L	Organic law of the survey, with instructions relating to its provisions 1-2
Chapter II.	Instructions relating to money and property 3-36
Chapter III.	Instructions relative to bonded railroads 37-43
Chapter IV.	Instructions relating to collections 44-46
Chapter V.	Instructions relating to publications 47-50
Chapter VI.	Miscellaneous instructions

A revision of these Regulations is in an advanced state of preparation.

CIRCULAR CONCERNING PUBLICATIONS.

Department of the interior, | United States geological survey, | Washington, D. C., 188. | Circular concerning publications.

[Washington: government printing office, 1882.]

One leaf (two unnumbered pages), with heading as above. 4°. 1,000 copies.

Brief titles, collations, contents, and prices are given, the whole preceded by information respecting the distribution of the reports.

This circular has been revised and reissued from time to time, and has, of course, grown with the increase of survey publications. The last one at this writing is as follows:

(9-320.) | Department of the interior | United States geological survey | J. W. Powell, director | List | of the | publications | of the | U. 8. geological survey | J. W. Powell | director | [Survey design] |

Washington | government printing office | 1893

Paper cover bearing title as above; inner title same, verso blank; prefatory note, p. 3, verso blank; the list of survey publications, pp. 5-44; finding list, showing where in the congressional documents the publications of the U.S. geological survey are to be found, pp. 45-46. 8°. 2,500 copies.

GUYOT'S TABLES.

Guyot's tables | for | computing differences of elevation | from | barometric observations. | (Extract from Smithsonian miscellaneous collections, no. 31.)

[Washington: government printing office. 1884.]

Paper cover bearing half-title as above; inner half-title same, verso blank; text, pp. 3-8; tables, pp. 9-18. 8° . 100 copies issued by the department of the interior on survey requisition.

WARMAN.]

•

Σ.

4

HISTORY OF AMERICAN STATE SURVEYS.

Department of the interior, | United States geological survey. | A proposed | history of American state surveys. |

Colophon: Washington, D. C., April 10, 1885.

No title; heading as given above; pp. [1]-4. 8°. 100 copies printed for distribution among gentlemen invited to contribute to the proposed history, accompanied by letters from the director.

After setting forth the purpose, scope, and manner of compilation of the proposed history, the information desired from contributors is indicated by a series of questions, grouped under the five following heads:

I.—Questions relating to organization.

II.-Questions relating to administration.

III .-- Questions relating to cost.

IV.-Questions relating to publications.

V.-Benefits resulting from the survey.

RULES AND SUGGESTIONS FOR PREPARATION OF MANUSCRIPT AND ILLUSTRATIONS.

Bules | for the | preparation of manuscript and illustrations | designed for publication by the United | States geological survey. | By | Thomas Hampson. | January, 1888.

[Washington: government printing office. 1888.]

Paper cover bearing half-title as above; inner half-title same, verso blank; letter of transmittal to the director and approval of the rules by the director, pp. 3-4; the rules, pp. 5-19, verso blank; blank pages for manuscript additions or changes, pp. 21-24 (headed "Rules" at the top of p. 21). 8° . 500 copies published.

The following is a revision of these rules:

Suggestions | for the | preparation of manuscript and illustrations for | publication by the U. S. geological survey. | By W. A. Croffut. | January, 1892.

[Washington: government printing office, 1892.]

Half-title on paper cover as above; inner half-title the same, verso blank; letter of transmittal and approval of the director, p. 3, verso blank; text, pp. 5-15. 8° . 500 copies published.

JOHNSON'S REPORT ON THE IRON REGIONS OF LOUISIANA AND TEXAS.

50th congress, | 1st session. | House of representatives. | Ex. doc. | no. 195. | Report | The iron regions | of | northern Louisiana | and | eastern Texas. |

Washington: | government printing office. | 1888.

Title as above, verso blank; contents, p. 3, verso blank; illustrations, p. 5, verso blank; letter of transmittal by the secretary of the interior to the speaker of the house of representatives, p. 7, verso blank; letter of transmittal by the director of the survey to the secretary of the interior, p. 9; letter of transmittal by the author, Lawrence C. Johnson, assistant geologist, to the director, pp. 9–10; text, pp. 11–54. 8°. Plate I (being a map of the region reported on); figs. 1–13. 1,734 copies, the "nsual number."

A preliminary report, made in response to a resolution of inquiry of the house of representatives.

324 PUBLICATIONS OF THE U. S. GEOLOGICAL SURVEY. (BULL 100.

DIGEST OF DECISIONS CONCERNING WATER IN THE ARID REGION.

A digest | of | the decisions | of the | supreme courts of the states and territories of the | arid region and of the United States circuit | and supreme courts in cases involving | questions relative to the use and | control of water in that region. | Compiled by | D. W. Campbell, esq., | of the United States geological survey; | revised and edited, under the direction of the secretary of the interior, by | W. C. Pollock, esq., | of the assistant attorney-general's office for the interior department. |

Washington: | government printing office. | 1889.

Title as above, verso blank; text, arranged alphabotically by subject matter of decision (e. g., ditch, flumes, riparian), pp. 3-59. 8°. 1,000 copies published; bound in sheep.

٩,

INDEX

▶.

1

4

TO THE

PUBLICATIONS OF THE U.S. GEOLOGICAL SURVEY.

•

325

۲

!

•

•

· _ ·

INDEX TO THE PUBLICATIONS OF THE U.S. GEOLOGICAL SURVEY.

Aa type of lava, character of	
Acadian area of the Newark systemBull 85, pp 19-20, 80	
Acadian province, the upper Palcozoic formations in the, correlations and	
classifications of	
Acadian. See, also, Canada.	
Accretions formed in the blast furnace	
Actinolite, secondary character of	
Actinozoa from the Devonian of the Eureka district, Nevada Mon VIII, pp 100-106	
Actinozoa of the Olenellus zone Ann 10, I, pp 599-602	
Adirondacks, pre-Cambrian rocks of the	
Æolian sands in the Great basin	
Æolian soilsAun 12, I, pp 326-329	
Africa, copper production of, statistics of the MR 1883-84, pp 356, 370; MR 1885,	
pp 229, 242; MR 1886, pp 128, 139; MR 1887, pp 88, 96-	
97; MR 1888, p 73; MR 1889-90, p 73; MR 1891, p 101	
Africa, diamond mines and production of	
Africa, fossil plants of, literature of theAnn 8, 11, pp 799-803	
Africa, gold production of, compared with that of other portions of the	
world MR 1883-84, pp 319, 320	
Africa; irrigation by artesian waters in AlgeriaAnn 11, 11, pp 265-266	
Agassiz, the glacial lake, upper beaches and deltas ofBull 39	
Agatized wood formations in ArizonaMR 1891, pp 548-549	
Agglomerates, diabasic, relations of, to greenstone schists in the Marquette	
district, MichiganBull 62, pp 185-191	
Agnotozoic proposed as a name for a system of rocks between the Archean and	
the PaleozoicAnn 7, pp 454–455; Bull 86, pp. 147, 148, 461, 462, 475, 491, 493	
Alabama, altitudes of localities inBull 5, pp 25-28; Bull 76	
Alabama, artesian wells in Ann 11, 11, p 263	
Alabama, boundary lines of, and formation of state Bull 13, pp 30, 102-103	
Alabama, brick industry of, statistics of the MR 1887, pp 535, 537; MR 1888, p 557	
Alabama, coal areas and statistics ofAnn 2, p xxviii; MR 1882, pp 35-37; MR	
1883-84, pp 12, 14-17; MR 1885, pp 11, 13-14; MR 1886, pp 225, 230, 235-240; MR	
1887, pp 169, 171, 189–207; MR 1888, pp 169, 171, 208–213; MR 1891, pp 180, 205	
Alabama, coke in, the manufacture of MR 1883-84, pp 154-157; MR 1885, pp 80, 85-87;	
MR 1886, pp 378, 384, 389-3925 MR 1887, pp 383, 389, 394-	
395; MR 1888, pp 395, 400, 406-407; MR 1891, pp 360, 376	
Alabama, copper mines in	
Alabama, Cretaceous rocks of	
Alabama; dolomite and residual clay from Morrisville, analysis of Bull 60, p 159	
327	

۸._

Å,

Alabama, Eocene deposits inBull 83, pp 57-66, 83, 87 Alabama, fossils from... Ann 4, pp 296, 301, 310, 311; Ann 8, 11, pp 878-879; Bull 4, p 16 Alabama, geologic and paleontologic investigations in ... Ann 4, pp 43, 49-50; Ann 5, pp 52-53; Ann 6, pp 74, 75; Ann 7, pp 67, 114; Ann 8, 1, p 129; Ann 9, pp 76, 122, 132; Ann 10, 1, pp 120, 121, 157, 174; Ann 11, 1, p 67; Ann 12, 1, pp 74, 75, 79 Alabama, geologic maps of, listed......Bull 7, pp 103, 109, 110, 111, 167 Alabama, gold from, statistics ofAnn 2, p 385; MR 1882, pp 176, 177, 178; MR 1889-90, p 49; MR 1891, p 77 Alabama, iron and steel from, statistics of..... Ann 2, p xxviii; MR 1882, pp 120, 125, 129, 130, 131, 133, 135, 136, 137, 149-161; MR 1883-84, pp 252, 278; MR 1885, pp 182, 184, 186; MR 1886, pp 18, 33, 85-92, 98; MR 1887, pp 11, 16, 49-50; MR 1888, pp 14, 17, 23; MR 1889-90, pp 10, 11, 17, 18, 24, 35, 36, 39, 40, 41; MR 1891, pp 12, 19, 61 Alabama, iron ores of, in their geological relationsMR 1882, pp 149-161 Alabama, lime production of......MR 1887, p 532 Alabama; limestone from Chewacla, Lee county, analysis of MR 1889-90, p 377 Alabama, manganese ore in......MR 1885, p 345; MR 1886, pp 181, 183 Alabama, mineral springs ofBull 32, pp 88-94; MR 1883-84, p 979; MR 1885, p 536; MR 1886, p 715; MR 1887, p 683; MR 1888, p 626; MR 1889-90, pp 522, 524; MR 1891, pp 603, 604 Alabama, minerals of, the useful......MR 1882, pp 667-670; MR 1887, pp 690-695 Alabama, Neocene beds ofBull 84, pp 159-160 Alabama, phosphate deposits ofBull 46, pp 75-78; MR 1883-84, pp 794-803; MR 1886, p 618 Alabama, tin ore inMR 1882, pp 434-436; MR 1883-84, pp 601-602 Alabama, topographic work in...... Ann 6, pp 9, 10; Ann 7, pp 50, 52; Ann 8, p 102; Ann 9, pp 54, 55; Ann 10, 1, pp 91, 92; Ann 11, 1, p 37 Alabama, Tuscaloosa, and Tombigbee rivers, Tertiary and Cretaceous strata of the......Bull 43 Alaska, altitudes of localities inBull 5, p 29 Alaska, Cenozoic epoch in, general considerations on theBull 84, pp 276-277 Alaska, coal deposits and industry in..... MR 1883-84, p 17; MR 1885, p 14; MR 1888, pp 214-216; MR 1891, pp 209-210 Alaska, fossil plants of, literature of the......Ann 8, 11, pp 924-926 Alaska, geologic investigations in Ann 11, I, pp 57-58; Ann 12, I, pp 59-61 Alaska, glaciers of Ann 5, pp 348-355 Alaska, gold and silver from, statistics of Ann 2, p 385; MR 1882, pp 172, 174, 176, 177, 178; MR 1883-84, pp 312, 313, 314, 315; MR 1885, pp 201, 203; MR 1886, pp 104, 105; MR 1887, pp 58, 59; MR 1888, pp 36, 37; MR 1889-90, p 49; MR 1891, pp 75, 76, 77, 78, 79 Alaska; hornblende andesite from Hague volcano, Bogusloff island, Bering sea, analysis of..... Bull 27, pp 63-64 Alaska, jade and pectolite from, analyses ofBull 9, pp 9-10 Alaska, Mesozoic fossils fromBull 4, pp 10-15 Alaska; Mesozoic Mollusca from the southern coast of the Alaskan peninsula...Bull 51, pp 64-70 Alaska, mineral springs of......Bull 32, pp 218-219; MR 1882, p 979 Alaska, minerals of, the useful......MR 1882, p 760; MR 1887, pp 695-696 Alaska, Neocene formations of, summary of our knowledge of the...Bull 84, pp 234-268

.

WARMAN.]

⊾

4

Ξ.

.

,

Alaska, rocks of, general notes on theBull 84, p	m 232_284
Alaska. See, also, Arctic.	.p 202 201
Albite from Litchfield, Maine, analysis ofBull 42	nn 34-35
Albuquerque district, New Mexico, irrigation in theAnn 12, 11, p	
Alcohol, compressibility and thermal expansion ofBull 92	
Aleutian islands, lignitic beds of theBull 84, p	
Algæ of hot springs	-
Algeria, irrigation in	-
Algonkian; classification of the early Cambrian and pre-Cambrian for	
tions	
Algonkian; copper-bearing rocks of lake SuperiorAnn 1, pp 70-71;	
xxi-xxxiv; Ann 3, pp 89-18	
Algonkian; crystalline schists of the lake Superior regionAnn 10, 1, p	
Algonkian; greenstone-schist areas of the Monominee and Marquette regi	
of Michigan, a contribution to the subject of dynamic metamorphism	
eruptive rocks	
Algonkian; Huronian areas, investigations in	
Algonkian; Huronian definedBull	
Algonkian; Huronian of the northwestern states, metamorphism in the	
Algonatan; Huroman of the horonwestern states, metamorphism in the	241-242
Algonkian; Huronian quartzites, genesis of and metamorphism inBull 8	
Algonkian; Huronian rocks, enlargements inBull 8	
Algonkian; Huronian rocks of the lake Superior regionMon v, pp 386-39	
Algonkian; Huronian system, history of the termBull 86, p	n 470-474
Algonkian; Huronian system, history of the torm	
Algonkian; Huronian and Laurentian, relations of the Keweenawan rock	
the	
Algonkian; Huronian and Laurentian, relations of the Penokee iron-beau	
series of Michigan and Wisconsin to the	
Algonkian; Keweenaw series, lake Superior, the junction between the E	
ern sandstone and the	
Algonkian; Keweenawan rocks of lake Superior, chronologic list of wo	
that embrace references to the	
Algonkian; Keweenawan rocks of the lake Superior basin, extent and g	
eral nature of the Ann 3, pp 93-188; Mon v, pp 24-409; Bull 86, p	
Algonkian of TexasBull 45	nn 55-56
Algonkian; Penokee iron-bearing series of Michigan and WisconsinAn	n 10. I. nn
	Mon XIX
Algonkian period to be used in the geologic atlas of the United States Ann	
Algonkian strata, table showing classification of theAnn 1	
Algonkian and Archean, a correlation essay, by C. R. Van Hise	
Algonkian and Archean rocks of North America as related to the Cambrian	Ann 12.
T	n 540-563
Alkalies in silicates, estimation ofBull 9	. nn 36-37
Allanite from Topsham, Me., description and analysis ofB	ull 9. n 10
Allanite in igneous rocks of the Eureka district, NevadaMon xx, pp 33	
Allanite in porphyries of the Mosquito range, Colorado Mon XII, p	
Allanite in porphyrites of the Henry mountains	
Alloys, a new method of makingBull 60, p	
Alloys, thermoelectric data ofBull 14	
Alluvial cones and terraces Ann 2, p 184; Ann 4, pp 201-202; Ann 6, p 31	
pp 81, 91, 92, 178, 185, 220, 314, 346, 349, 352; Mon XI, p	
Alluvial soils	
Altamaha grit of Georgia	. DD 81-82
Alteration products, miscellaneous, analyses of	xII. n 607
	, p •••

Altitudes, a new method of measuring, with the barometer Ann 2, pp 403-566 Altitudes between lake Superior and the Rocky mountains......Bull 72 Altitudes in the Dominion of Canada......Bull 6 Altitudes in the United States, dictionary ofBull 5; Bull 76 Alum, statistics of MR 1882, p 606; MR 1883-84, pp 949-950; MR 1886, pp 681-682; MR 1887, pp 646-647 Alum rock, so-called, from Grant county, New Mexico, analyses of.....Bull 9, p 13 Aluminum, separation of, in rock analysesBull 78, pp 87-90 Aluminum, statistics of MR 1882, p 445; MR 1883-84. pp 658-660; MR 1885, pp 390-392; MR 1886, pp 220-221; MR 1887, pp 138-141; MR 1888, pp 160-164; MR 1889-90, pp 110-118; MR 1891, pp 147-163 Aluminum, the ore of (bauxite), analyses of......MR 1891, pp 152-154 Aluminum and titanium, separation of, and of titanium and iron ... Bull 27, pp 16-26 Aluminum foil, action of various acids on......MR 1891, p 157 Amphibolite of the Mosquito range, Colorado, described...... Mon XII, p 50 Amygdaloidal rocks of the Keweenaw series, structural features of the.......Mon v, pp 134-139 Amyl alcohol, the action of, on the chlorides, a method for the separation of sodium and potassium from lithium by, with some reference to a similar separation of the same from magnesium and calciumBull 42, pp 73-88 Amyzon beds, correlation of theBull 83, pp 141, 145-146 Amyzon group of rocks of OregonBull 84, p 281 Analcite from Table mountain, Colorado, general description, optical behavior, and chemical composition of......Bull 20, pp 27-29 Analyses, mineral, an apparatus for the determination of water in... Bull 78, pp 84-86 Analyses of waters of American rivers and springs and of inclosed lakes and Analyses of waters of the Yellowstone national park, with an account of the methods of analysis employed......Bull 47 Analyses. See, also, the various substances : Coal, Clay, Iron, Rocks, Water, etc. Andesite, angite-, of the Washoe district, Nevada, description and occurrence of Mon 111, pp 62-66, 126-130, 151, 201-203 Andesite, hornblende-, of the Washoe district, Nevada, description and occur-Andesite. hypersthene-, and triclinic pyroxene in augitic rocks.....Bull 1, pp 19-38 Andesite, pyroxene-, of the Eureka district, Nevada Mon xx, pp 239-242, 348-364 Andesites near Steamboat springs, Nevada...... Mon XIII, pp 146-151, 221, 334-337 Andesites of the quicksilver belt, California.. Mon XIII, pp 152-156, 221, 238, 242-245 Andesites of the Tewan mountains, New Mexico......Bull 66, pp 12-15 Andesites of the Washoe district, Nevada, relations of the.. Bull 17, pp 12-21, 23-26, 34 Angiosperms. See, also, Monocotyledons; Dicotyledons. Animals and plants in relation to soil formation.....Ann 12, I, pp 268-287 Animikie series of rocks of lake Superior Mon x1x, pp 260-268, 468-470; Bull 86, pp 59, 187-189

Ann, cape, Massachusetts, geology ofAnn 9, pp 529-611 Annealing of steel......Bull 14, pp 40-59; Bull 94, pp 74-79 Anorthoclase in lithophysæ, Obsidian cliff, Yellowstone park Ann 7, pp 267-289 Antimony, statistics of MR 1882, pp 438-439; MR 1883-84, pp 641-653; MR 1885, pp 387-388; MR 1886, pp 2, 7, 9; MR 1887, pp 2, 6, 8-9; MR 1888, pp 10-11; MR 1889-90, pp 141-142; MR 1891, pp 174-176 Antimony ore, analyses ofMR 1882, p 438 Ants as agents in soil formation......Ann 12, I, pp 277-278 Apatites, foreignBull 46, pp 22-46 Apatites, statistics of MR 1882, p 521; MR 1883-84, pp 805-808; MR 1885, pp 455-458; MR 1887, p 594; MR 1888, p 596; MR 1889-90, pp 454-455 Apophyllite from Table mountain, Colorado, general description, optical properties, and chemical composition ofBull 20, pp 29-35 Appalachians, Cambrian and pre-Cambrian rocks of theBull 86, 487 Appomattox or Lafayette formation. See Lafayette formation. Aqueous vapor, thermal effect of the action of, on feldspathic rocks.....Ann 2, pp 325-330; Mon III, pp 290-308 Aqui mountains, literature of the geology of the Bull 86, pp 296, 506 Arachnids, index to the known fossil, of the world......Bull 71 Arachnids, systematic review of our present knowledge ofBull 31, pp 19-31 Arapaho beds, correlation of theBull 83, pp 136-137, 145-146 Archæopteryx, comparison of Ichthyornis and Hesperornis with Ann 3, pp 83-85 Archean; Cambrian, the early, and pre-Cambrian formations, classification of. . Ann 7, pp 371-454 Archean; crystalline schists of the lake Superior regionAnn 10, I, pp 355-364; Mon XIX, p 41 Archean formations of the northwestern states......Ann 5, pp 175-242 Archean; gneisses of the lake Superior district, character of the Ann 10, 1, pp 358-360; Mon XIX, pp 107-111, 116-122 Archean; Huronian and Laurentian, relations of the Keweenawan rocks to the.....Ann 3, pp 156-173 Archean; Huronian and Laurentian, relations of the Penokee iron-bearing series to the Ann 10, 1, pp 458-464; Mon XIX, pp 81, 82 Archean; Laurentian system, history of the termBull 86, pp 462, 470-474 Archean; Laurentian, the original......Bull 86, pp 23-50, 497-498 Archean; southern complex of the Penokee district, lake Superior Ann 10, 1. pp 353-364; Mon x1x, pp 103-126, 441-454 Archean rocks compared with Cretaceous metamorphics.......Mon XIII, pp 138, 458 Archean rocks in Texas......Bull 45, pp 55-57 Archean rocks in the vicinity of Chesapeake bay Ann 7, p 616 Archean rocks of northern Wisconsin, lithological character and origin of the.....Aun 10. I, pp 353-364

332 PUBLICATIONS OF THE U. S. GEOLOGICAL SURVEY. [BULL 100.

١

Archean rocks of northwestern Colorado......Ann 9, pp 686-687 Archean rocks of the Leadville district, ColoradoAnn 2, pp 215-216 Archean rocks of the Mosquito range, Colorado, petrographical descriptions of the......Mon x11, pp 45-53, 93-94, 276-277 Archean rocks of the Plateau regionAnn 6, pp 156-161 Archean rocks of the Uinta mountainsAnn 9, pp 686-687 Archean rocks on south shore of lake SuperiorBull 62 Archean rocks, possible character of (primeval)Mon XIII, pp 171-174 Archean and Algonkian rocks of North America as related to the Cambrian Ann 12, 1, pp 540-563 Archeology of the auriferous gravels of California......Bull 84, pp 221-222 Arctic America, Cretaceous fossils fromBull 82, p 203 Arctic America, list of geological maps ofBull 7, pp 33-35 Arctic regions, literature of fossil plants from theAnn 8, 11, pp 826-835 Arctic regions. See, also, Alaska. Argentine Republic, copper production of...... MR 1883-84, p 356; MR 1885, p 229; MR 1886, p 128; MR 1887, p 88; MR 1888, **p** 73; MR 1889–90, p 73; MR 1891, p 101 Argentine Republic, fossil plants of, literature of theAnn 8, 11, pp 821, 822 Argentine Republic, gold and silver production of, compared with that of Arid region of United States, amount of, redeemable by irrigation.....Ann 11, 11, pp 203-205 Arid region of United States and areas irrigated therein, map showing the.. Ann 11, 11, pp ii-iii Arid region of United States, hydrography of the Ann 10, 11, pp 36, 78-90; Ann 11, 11, pp 1-110; Ann 12, 11, pp 213-361 Arid region of United States, location of the, and cause of its aridityAnn 12, 11, pp 219-220 Arid region of United States. See, also, Irrigation. Arizona, altitudes in.....Bull 5, pp 30-34; Bull 76 Arizona, boundary lines of, and formation of territory......Bull 13, pp 32, 125 Arizona; brochantite from United Verde mine, Yavapai county, analysis of..Bull 78, p 121 Arizona, Cambrian rocks in, correlation of the... Bull 81, pp 219-221, 235, 356, 357, 385 Arizona, coal areas and statistics ofMR 1882, p 37; MR 1883-84, p 18; MR 1885, p 14 Arizona, coal from, analysis ofBull 27, p-74 Arizona, copper, cupola smelting of, in.....MR 1883-84, pp 397-410 Arizona, copper from, statistics of......Ann 2, p xxix; MR 1882, pp 216, 221-224; MR 1883-84, pp 329, 334-336; MR 1885, pp 210, 215; MR 1886, pp 112, 116; MR 1887, pp 69, 74-75; MR 1888, pp 54, 58-59; MR 1889-90, pp 56, 60, 65; MR 1891, pp 83, 84 Arizona, Cretaceous rocks of.....Bull 82, p 154 Arizona, dumortierite from......Bull 60, pp 133-135 Arizona, fossils from......Ann 8, 11, pp 916–917 Arizona, geologic and paleontologic investigations in.....Ann 1, pp 29-31; Ann 2, pp 8-9; Ann 4, pp 45-48; Ann 6, p 75; Ann 11, 1, pp 114, 126 Arizona, geologic maps of, listed.....Bull 7, pp 140, 141, 142 Arizona; Gila river basin, hydrography of theAnn 11, 11, pp 58-63, 100, 108; Ann 12, 11, pp 292-316 Arizona; Gila river basin, irrigation problems relating to the .. Ann 11, 11, pp 227-229 INDEX.

WARMAN.]

Arizona, gold and silver from, statistics of Ann 2, p 385; MR 1882, pp 172, 174, 176, 177, 178, 182; MR 1883-84, pp 312, 313, 314, 315; MR 1885, pp 201, 203; MR 1886, pp 104, 105; MR 1887, pp 58, 59; MR 1888, pp 36, 37; MR 1889-90, p 49; MR 1891, pp 75, 77, 78 Arizona; Grand canyon district, geography of theAnn 2, pp 70-73 Arizona; Grand canyon district, physical geology of the Ann 2, pp 49-166 Arizona; Hassayampa disaster, causes of theAnn 11, 11, pp 228-229 Arizona; hypersthene-andesite from San Francisco mountains, analysis of....Bull 42, p 139 Arizona, irrigation, hydrography, etc., in.....Ann 10, 11, p 87 Arizona; kyanite from Clip, analysis of......Bull 78, p 120 Arizona, lead deposits inMR 1882, p 313; MR 1883-84, pp 416, 425; MR 1885, pp 248, 258-259; MR 1887, p 110; MR 1889-90, p 80 Arizona, mineral springs ofBull 32, pp 196-197; MR 1883-84, p 979 Arizona, minerals of, the usefulMR 1882, pp 760-764; MR 1887, pp 696-700 Arizona; sandstone from Flagstaff, analysis of......Bull 78, p 124 Arizona, topographie work in.....Ann 1, pp 28-30; Ann 2, pp 6-8; Ann 6, pp 13-14; Ann 7, p 55; Ann 8, pp 104-105 Arkansas, altitudes of localities inBull 5, pp 35-36; Bull 76 Arkansas, boundary lines of, and admission of the state.....Bull 13, pp 30, 106-108 Arkansas, brick industry of MR 1887, p 535; MR 1888, p 558 MR 1882, pp 37-38; MR 1883-84, pp 12, 18-19; MR 1885, pp 11, 15; MR 1886, pp 225, 230, 241; MR 1887, pp 169, 207-208; MR 1888, pp 169, 171, 216-224; MR 1889-90, pp 147, 174-178; MR 1891, pp 180, 210-212 Arkansas coals, analyses of...... MR 1889-90, p 176 Arkansas, fossils from......Ann 4, pp 295-296; Ann 8, pp 896-897; Bull 4, p 16 Ann 11, I, p 75; Ann 12, J, pp 90, 107, 121 Arkansas, granite and marble production of MR 1888, pp 537, 542; MR 1889-90, pp 374, 378; MR 1891, pp 457, 458 Arkansas, manganese deposits in MR 1883-84, p 553; MR 1885, p 305; MR 1885, pp 332-336; MR 1886, pp 181, 184-185; MR 1887, pp 145, 146, 147-150; MR 1888, pp 124, 125, 126-127; MR 1889-90, pp 127, 130; MR 1891, pp 427, 130-131 Arkansas, mineral springs of......Bull 32, pp 118-122; MR 1883-84, p 980; MR 1885, p 536; MR 1886, p 715; MR 1887, p 683; MR 1888, p 626; MR 1889-90, pp 522, 524; MR 1891, p 604 Arkansas, minerals of, the useful......MR 1882, pp 670-672; MR 1887, pp 700-703 Arkansas; natrolite from Magnet cove, description and analysis of.....Bull 90, p 38 Arkansas, nickel deposits of......MR 1887, p 128 Arkansas, novaculite quarries inMR 1885, pp 433-434; MR 1886, p 589 Arkansas, topographic work in.....Ann 4, pp 12, 13; Ann 9, p 56; Ann 10, 1, pp 93, 95; Ann 11, 1, p 40; Ann 12, 1, p 30 Arkansas; water from two springs at Hominy hill, analyses ofBull 60, p 173 Arkansas, waters from, analyses of......Bull 55, p 92 Arkansas; yellow smithsonite from Marion county, analysis of.....Bull 90, p 62

333

334 PUBLICATIONS OF THE U. S. GEOLOGICAL SURVEY. [BULL 100.

MR 1883-84, p 476; MR 1889-90, p 88 Arkansas river basin, hydrography of the Ann 11, 11, pp 45-52, 97 Arkansas river basin in Colorado and Kansas, irrigation problems relating to the......Ann 11, 11, pp 210–214 Arkansas river in Colorado, surveys for reservoir sites along the......Ann 11, п, pp 133-144 Arsenic, statistics of MR 1882, p 441; MR 1883-84, pp 656-657; MR 1885, p 386 Artesian problem along the Atlantic slopeAnn 7, pp 640-646 Artesian water, chemical impregnations ofAnn 5, pp 165-167 Artesian wells in KansasBull 57, pp 13, 30, 48 Artesian wells, requisite and qualifying conditions of Ann 5, pp 125-173 Artesian wells and waters for irrigation in western United States, and in various countries...... Ann 5, pp 148-150; Ann 11, 11, pp 257-278 Artesian. See, also, Irrigation. Arvonian terrane defined......Bull 86, pp 462-463 Asbestus, foreign sources of MR 1883-84, p 913; MR 1885, p 521 Asbestus, statistics of MR 1882, pp 588-589; MR 1883-84, pp 913-914; MR 1885, pp 521-522; MR 1886, pp 5, 8, 9; MR 1887, pp 5, 7, 8-9; MR 1888, pp 8, 10-11; MR 1889-90, p 514; MR 1891, pp 591-592 Ashburner (C. A.), coal, statistics of MR 1885, pp 10-73; MR 1886, pp 224-377; MR 1887, pp 168-382; MR 1888, pp 168-394 Ashburner (C. A.), description and production of the anthracite coal fields of Pennsylvania......MR 1882, pp 7-24 Ashley and Cooper beds of South Carolina......Bull 83, p 53 Asia. See, also, China; India; Japan. Asia Minor, corundum deposits of MR 1888, pp 429-432 Asia Minor, fossil plants of, literature of the Ann 8, 11, pp 798-799 Asperite, name proposed for andcsites of trachytic habit......Mon XIII, pp 151, 459 Asperites of the Coast ranges of California described Mon XIII, pp 222, 242 Asphalt, analyses of MR 1883-84, pp 942, 944-947 Asphaltum deposits of California MR 1883-84, pp 938-948 Asphaltum, statistics of MR 1882, p 605; MR 1883-84, pp 937-948; MR 1885, pp 4, 6, 8; MR 1886, pp 5, 8, 10; MR 1887, pp 7, 8-9; MR 1888, pp 513-514; MR 1889-90, pp 477-481; MR 1891, pp 452-455 Assaying of Eureka ores, Nevada...... Mon VII, pp 120-138, 144-145, 190 Assaying silver ore with the micrometer measuring apparatus.... Ann 6, pp 331-352 632-636, 695, etc. Asteroidea of the United States......Bull 97, pp 29-32 Astoria group of Oregon and Alaska.....Bull 84, pp 223-226, 252-259 Astronomical work of 1889 and 1890Bull 70 Astrophyllite from El Paso county, Colorado, analysis ofBull 78, p 119 Astrophyllite and tscheffkinite, new analyses ofBull 90, pp 41-44 Atlantic system of rocks of New Hampshire.....Bull 86, pp 351-355

WARMAN.]

Atlas sheets of the United States prepared by the Geological Survey and engraved to May 20, 1893, list of, by states See pp. 307-319 of this bulletin. Atlas. See, also, Map. Aucella, remarks on the genus, with especial reference to its occurrence in Augite-andesite in the Washoe district, Nevada, description and occurrence of Mon III, pp 62-66, 126-130, 151, 201-203 Augite-andesite of the Washoe district, Nevada, its relation to diabase.....Bull 17, pp 12-21, 40 Auriferous slate series of the Lassen peak district, California... Ann 8, 1, pp 404-407 Auriferous. See, also, Gold. Australia, Cambrian rocks ofBull 81, pp 378-379 Australia, coal area and output of, compared with those of other countries MR 1882, p 5; MR 1885, p 11; MR 1886, p 235; MR 1887, p 189 Australia, copper production of......MR 1882, pp 254-255; MR 1883-84, pp 356, 370-371; MR 1885, p 229; MR 1886, pp 128, 139; MR 1887, pp 88, 96; MR 1888, p 73; MR 1889-90, p 74; MR 1891, pp 101, 102 Australia, diamonds found in MR 1887, p 569 Australia, fossil plants of, literature of the......Ann 8, 11, pp 807-814 Australia, gold and silver production of, compared with that of other coun-Austria-Hungary, antimony production of MR 1883-84, p 646 Austria-Hungary, coal area and output of, compared with those of other countries......MR 1882, p 5; MR 1883-84, p 13; MR 1885, p 11; MR 1886, p 235; MR 1887, p 189; MR 1888, p 208 Austria-Hungary, copper production of.....MR 1883-84, pp 356, 372-373; MR 1885, pp 228, 242; MR 1886, p 128; MR 1887, p 87; MR 1888, p 73; MR 1889-90, p 73; MR 1891, p 10 Austria-Hungary, gold and silver production of, compared with that of other Austria-Hungary, iron and steel production of, compared with that of other MR 1885, p 193; MR 1886, p 21; MR 1887, p 18; MR 1888, pp 28, 29, 30, 31; MR 1889-90, pp 21, 22; MR 1891, pp 46, 73 Austria-Hungary, lead production of .. MR 1883-84, pp 434, 439; MR 1885, pp 264, 271 Austria-Hungary, quicksilver mines of......Ann 8, 11, pp 965, 966; Mon X111, pp 4, 5, 7, 14, 38-41 Austria-Hungary, quicksilver production of..... MR 1882, pp 392, 393; MR 1883-84, p 496; MR 1885, p 293; MR 1887, p 125; MR 1888, p 106; MR 1891, p 124 Austria-Hungary, salt production of MR 1883-84, p 849 Austria-Hungary, tin production ofMR 1883-84, p 618 Austria-Hungary; uranium production of BohemiaMR 1882, p 448 Austria-Hungary, zinc production of ... MR 1883-84, pp 480, 490-491; MR 1885, p 277; MR 1886, p 159; MR 1888, p 95; MR 1889-90, p 92; MR 1891, pp 113, 114 Azoic rocks, history of the term......Bull 86, pp 470, 473 Azoic. See, also, Archean. 336 PUBLICATIONS OF THE U. S. GEOLOGICAL SURVEY. [BULL 100. Barium, etc., separation of, in rock analysesBull 78, pp 87-90 Barnes (P.), present technical condition of the steel industry of the United States.....Bull 25 Barometer, new method of measuring heights with the.. Ann 2, pp xxxviii-xl, 403-566 Barus (C.), administrative report for 1882-83 Ann 4, pp 52-59 Barus (C.), physical properties of the iron carburets......Ann 4, pp 53-59 Barus (C.), subsidence of fine solid particles in liquids.. Bull 36; Bull 60, pp 139-145 Barus (C.), the compressibility of liquids......Bull 92 Barus (C.), the mechanism of solid viscosity......Bull 94 Barus (C.), the viscosity of solids......Bull 73 Barus (C.), the volume thermodynamics of liquidsBull 96 Barus (C.), thermal effect of the action of aqueous vapor on feldspathic Barus (C.), thermoelectric measurement of high temperatures.....Ann 4, pp 53-59; Bull 54 Barus (C.) and Strouhal (V.), electrical and magnetic properties of the ironcarburetsBull 14 Barus (C.) and Strouhal (V.), physical properties of the iron-carburets (third paper)Bull 35 Barus (C.) and Strouhal (V.), relation between electrical resistance and density when varying with the temper of steel.....Bull 27, pp 30-50 Barus (C.) and Strouhal (V.), relation between time of exposure, temper value, and color in oxide films on steelBull 27, pp 51-61 Barus (C.) and Strouhal (V.), the effect of sudden cooling exhibited by glass and by steelBull 42, pp 98-131 pp 922-923; MR 1885, pp 524-525; MR 1886, pp 705-706; MR 1887, p 676; MR 1888, p 618; MR 1889-90, p 513; MR 1891, pp 599-600 Basalt from lava flows and cones of the Grand canyon district..... Mon II, pp 81-83, 94-97, 104-112 Basalt from lavas of the Uinkaret plateauAnn 2, pp 118, 121-124 Basalt from mount Thielson, Oregon, analysis ofBull 9, p 15 Basalt from Pittriver, California, analysis of......Bull 9, p 16 Basalt from six miles northeast of Grant, New Mexico, analysis of Bull 42, p 140 Basalt from Table mountain, Golden, Colorado, zeolites inBull 20, pp 13-39 Basalt from the Coast ranges of California..... Mon XIII, pp 156-162, 245-247, 252, 280 Basalt from the island of Mitylene, Asia Minor, analysis ofBull 60, p 158 Basalt from volcanic necks and flows in northwestern New Mexico. Ann 6, pp 167-182 Basalt from volcances of the Great basin.....Ann 2, pp 190-192 Basalt of the Eureka district, Nevada......Mon xx, pp 242, 257-259, 386-395 Basalt of the Newark systemBull 85, pp 66, 77 Basalt, quartz-bearing, distribution of......Bull 79, pp 30-33 Basalt, quartz-bearing, from ArizonaBull 66, p 21 Basalt, quartz-bearing, from ColoradoBull 66, p 22 Basalt, quartz-bearing, from the Cinder cone, northern California.. Bull 79, pp 21-30 Basalt, quartz-bearing, from the Tewan mountains, New Mexico... Bull 66, pp 16, 20 Basaltic glass of Sulphur bank, California......Mon X11, pp 158-162 Base-levels of erosion in the Grand canyon district and elsewhere.... Ann 2, pp 101-103; Mon II, pp 76-77, 119, 224, 225

Basin range structure...... Ann 4, p 443; Mon XI, pp 24-28; Mon XX, pp 10, 211 Bauxite, analyses of, from various localities......MR 1891, pp 152-154 Beaches and deltas of the glacial lake AgassizBull 39 Beaches. See, also, Shorelines. Bear river basin, hydrography of......Ann 11, 11, pp 66-70, 102, 103; Ann 12, 11, pp 325-334 Bear river in Wyoming, Utah, and Idaho, irrigation problems of Ann 11, 11, p 238 Becker (G. F.), administrative report for 1879-80.....Ann 1, pp 37-47 Becker (G. F.), administrative report for 1880-81..... Ann 2, pp 40-41 Becker (G. F.), administrative report for 1881-82.....Ann 3, pp 24-26 Becker (G. F.), administrative report for 1882-83 Ann 4, pp 39-41 Becker (G. F.), administrative report for 1883-84 Ann 5, pp 47-49 Becker (G. F.), administrative report for 1884-85.....Ann 6, pp 67-70 Becker (G. F.), administrative report for 1885-86...: Ann 7, pp 93-97 Becker (G. F.), administrative report for 1886-87.....Ann 8, 1, pp 153-155 Becker (G. F.), administrative report for 1887-88.....Ann 9, pp 100-102 Becker (G. F.), administrative report for 1888-89......Ann 10, 1, pp 141-144 Becker (G. F.), administrative report for 1889-90.....Ann 11, 1, pp 95-96 Becker (G. F.), administrative report on Tenth Census work Ann 1, pp 65-69 Becker (G. F.), geology of the Comstock lode and the Washoe district......Ann 1, pp 71-72; Ann 2, pp 291-330; Mon III and atlas. Becker (G. F.), geology of the quicksilver deposits of the Pacific slope Ann 8, 11, pp 961-985; Mon XIII and atlas. Becker (G. F.), notes on the stratigraphy of California......Bull 19 Belgium, coal area and output of, compared with those of other countries.... MR 1882. p 5; MR 1883-84, p 13; MR 1885, p 11; MR 1886, p 235; MR 1887, p 189; MR 1888, p 208; MR 1891, p 73 Belgium, copper production of MR 1882, pp 256-257 Belgium, fossil plants of, literature of the Anu 8, 11, pp 775-777 Belgium, iron and steel production of, compared with that of other coun-MR 1885, p 193; MR 1886, p 21; MR 1887, p 18; MR 1888, pp 28, 29, 30, 31; MR 1889-90, pp 21, 22; MR 1891, p 73 Belgium, lead production of MR 1883-84, pp 434, 438-439; MR 1885, p 264 Belgium, manganese production of MR 1887, p 154 Belgium, mining law of...... MR 1883-84, p 998 Belgium, phosphates ofBull 46, pp 102-107 Belgium, zinc production of......MR 1882, p 357; MR 1883-84, pp 480, 488-489; MR 1885, pp 277, 280-281; MR 1886, p 159; MR 1887, p 117; MR 1888, pp 95, 96; MR 1889-90, p 92 Benjamin (M.), mineral paints, statistics of .. MR 1885, pp 524-533; MR 1886, pp 702-714 Benzoic acid, compressibility of.....Bull 92, p 36 Bermudas, marine Mollusca, comprising the Quaternary fossils and recent forms from theBull 24 Beryl from Greene county, Tennessee, analysis of......Bull 9, p 11 Beryl, white, from near Winslow, Maine, analysis of......Bull 55, p 53 Bessemer pig iron, production of......MR 1891, p 55 Bessemer-steel ingots and rails, production of, in the United States and Great Britain since 1877......MR 1891, p 59 Bessemer. See, also, Steel. Bibliographies, contemplated, of special topics in North American geology.....Ann 5, pp xxx-xxxi Bull. 100-22

338 PUBLICATIONS OF THE U. S. GEOLOGICAL SURVEY. (BULL. 100.

Bibliography of Arachnida......Bull 31, p 19 Bibliography of fossil insects, classed and annotated......Bull 69 Bibliography of Insecta......Bull 31, pp 32-34, 36-37, 46, 51, 58, 65, 85, 94, 96 Bibliography of iridium......MR 1883-84, pp 588-591 Bibliography of irrigation in India.....Aun 12, 11, pp 371-373 Bibliography of irrigation literature-a list of books, pamphlets, and articles on irrigation and allied subjects......Ann 11, 11, pp 345-388 Bibliography of Myriapoda.....Bull 31, p 9 Bibliography of Paleozoic Crustacea from 1698 to 1889Bull 63 Bibliography of phosphate of lime.....Bull 46, pp 129-140 Bibliography of the Archean and Algonkian rocks......Bull 86, pp 48-50, 199-208, 220-222, 252-256, 270, 271, 342-347, 429-439, 527-529 Bibliography of the Cretaceous rocks of North America, annotated.. Bull 82, pp 26-60 Bibliography of the Eocene formationBull 83, pp 148-159 Bibliography of the Genesee, Naples, Portage, and High Point Chemung rocks of New York.....Bull 16, pp 9-12 Bibliography of the geology of North America for 1886......Bull 44 Bibliography of the geology of North America for 1887 to 1889......Bull 75 Bibliography of the geology of North America for 1890......Bull 91 Bibliography of the geology of North America for 1891......Bull 99 Bibliography of the Mesozoic Echinodermata of the United States. Bull 97, pp 15-20 Bibliography of the Newark system......Bull 85, pp 140-339 Bibliography of the Penokee district of Michigan and Wisconsin. Mon XIX, pp 5-102 Bibliography of the rocks and fossils of the Olenellus zone.....Ann 10, I, pp 516-524 Bibliography of the subaërial decay of rocks......Bull 52, pp 57-61 Big horn mountains, Archean and Algonkian literature of the ... Bull 86, pp 277-278 Bindheimite from Secret canyon, Nevada......Bull 20, p 97 Biographical sketches of paleobotanists......Ann 5, pp 368-385 Biology and geology, interrelations ofAnn 5, pp 363-364 Biotite, a product of mineralogical metamorphism......Bull 62, p 212 Biotite, an alteration product of feldspar.....Aun 10, 1, p 355 Biotite and quartz as alteration products of alkali feldspar..... Mon XIX, pp 107, 108, 152, 336-343 Birds, fossil, classification of......Ann 3, p 86 Birds, fossil, with teeth.....Ann 3, pp 45-88 Birds, origin of Ann 3, pp 86-87 Birkinbine (J.), American blast-furnace progress MR 1883-84, pp 290-311 Birkinbine (J.), iron-ore mining in 1887...... MR 1887, pp 30-57 MR 1891, pp 10-46 Birkinbine (J.), the iron ores east of the Mississippi river...... MR 1886, pp 39-103 Bismuth, statistics of..... MR 1882, p 440; MR 1883-84, pp 654-655; MR 1885, p 389 Bismuthinite from Sinaloa, Mexico, description and analysis ofBull 90, p 40 Bituminous coal field of Pennsylvania, Ohio, and West Virginia, stratigraphy of the.....Bull 65 Bituminous. See, also, Carboniferous; Coal. Black hills, pre-Cambrian rocks of the.....Bull 86, pp 257-261, 272, 503

,

,

٠.

Black river series, Wisconsin
Blair (A. A.), report on chemical work in 1879-80Ann 1, pp 47-48
Blake (W. P.), antimony, statistics of
Blake (W. P.), nickel, statistics of MR 1882, pp 399-420; MR 1883-84, pp 537-543
Blake (W. P.), quoted on glaciers of AlaskaAnn 5, pp 349-352
Blake (W. P.), tin, statistics ofMR 1883-84, pp 592-640
Blast furnace, accretions formed in the
Blast furnace, description of theBull 25, p 22
Blast-furnace progress, AmericanMR 1883-84, pp 290-311
Blast-furnace slag, utilization of
Blast furnaces of Leadville, chemical discussion of the, and reactions in the Mon
хи, рр 731-745
Blue ridge, Archean and Algonkian literature of theBull 86, pp 416-418
Bluestone, manufacture of, at the Lyon mill, Dayton, Nevada MR 1882, pp 297-305
Bluestone, statistics of MR 1882, p 297; MR 1883-84, p 951; MR 1885, pp 123, 397;
MR 1886, p 683; MR 1887, pp 520-521; MR 1889-90, p 376
Bodie district, California, brief description of theAnn 1, pp 38-39
Bog iron ore and infusorial earth in swampsAnn 10, 1, pp 305-307
Bole from Table mountain, Colorado, description and analysis of Bull 20, pp 38-39
Bolivia, copper production ofMR 1883-84, p 356; MR 1885, p 229; MR 1886, p
128; MR 1887, p 88; MR 1888, p 73; MR 1889-90, p 73; MR 1891, p 101
Bolivia, fossil plants of, literature of theAnn 8, 11, p 823
Bolivia, gold and silver production of, compared with that of other coun-
triesMR 1883-84, pp 319, 320
Bonneville, lake, contributions to the history of Ann 1, pp 23-25, 74-75; Ann
2, pp xvi-xvii, 167-200; Mon 1
2, pp xv1-xv11, 107-200; Mon 1 Bonneville, lake, Mulluscan fauna ofBull 11
Bonneville, lake, sediments of, analyses of the Ann 2, p 177; Mon 1, pp 201-202
Borates and borosilicates, natural, analyses ofBull 55, pp 56-62
Borax, analyses ofMR 1882, p 573
Borax, statistics ofMR 1882, pp 566-577; MR 1883-84, pp 859-863; MR 1885, pp
491-493; MR 1886, pp 678-680; MR 1887, pp 4, 6, 8-9; MR 1888,
pp 5, 8, 10–11; MR 1889–90, pp 494–506; MR 1891, pp 587–588
Borax lake, California, analysis of water of
Borax marsh, the Searles, San Bernardino county, CaliforniaMR 1889-90, pp
498-503
Boric acid, a method for the separation and estimation of, with an account of a
convenient form of apparatus for quantitative distillations Bull 42, pp 64–72
Borneo, antimony production ofMR 1883-84, p 649
Borneo, fossil plants of, literature of theAnu 8, 11, pp 806-807
Borneo, quicksilver deposits in p48
Borosilicates and borates, natural, analyses ofBull 55, pp 56-62
Bosnia, manganese-ore production ofMR 1888, p 142; MR 1889-90, p 130
Botany and paleobotany, interdependence ofAnn 5, pp 366-367
Boulders resulting from external attack
Boundaries of the United States and of the several states and territories,
with a historical sketch of the territorial changesBull 13
Bower (A. S.), the Bower-Barff processMR 1882, pp 164-171
Brachiopoda; description of species of the middle Cambrian of North Amer-
icaBull 30, pp 95–123
Brachiopoda, fossil, of the Raritan clays and greensand marls of New Jer-
sey
Brachiopoda of the Cambrian of the Eureka district, Nevada Mon VIII, pp 12-64
Brachiopoda of the Carboniferous of the Eureka district, NevadaMon VIII, pp
213-224

.

.

. ,

•

ł

1

Brachiopoda of the Devonian of the Eureka district, Nevada...Mon VIII, pp 106-164 Brachiopoda of the lower Silurian of the Eureka district, Nevada..... Mon VIII, pp 67-76 Brachiopoda of the higher Devonian of Ontario county, New York ... Bull 16, pp 24-25, 62-63 Brachiopoda of the Olenellus zoneAnn 10, 1, pp 607-614 Brandon formation, digest of the literature of theBull 83, pp 90-94 Brass, statistics of......MR 1883-84, pp 345-347; MR 1885, pp 219, 220; MR 1886, pp 120, 121; MR 1887, pp 78, 79; MR 1888, p 63; MR 1889-90, pp 67, 68, 69 Brass used in standards of United States bureau of weights and measures, analysis ofBull 78, p 129 Brazil, diamond mines of......MR 1887, p 568 Brazil, fossil plants of, literature of the......Ann 8, 11, pp 823-824 Brazil, gold production of, compared with that of other countries.....MR 1883-84, pp 319, 320 Brick clay from New Ulm, Minnesota, analysis ofBull 60, p 151 MR 1883-84, pp 679-711; MR 1885, pp 415-427; MR 1886, pp 566-580; MR 1887, pp 534-551; MR 1888, pp 557-571 Bridge-building, iron and steel, progress in......MR 1891, pp 66-68 Bridger group of rocks, correlation of the.....Bull 83, pp 117, 123, 141-142, 146 Ann 8, 11, p 620; Mon 1, pp 227, 253-255; Mon X1, pp 233, 234; MR 1883-84, pp 833, 845; MR 1885, p 552; MR 1887, pp 619, 630 British Columbia, Cenozoic epoch in, general considerations on the.....Bull 84, pp 273-276 British Columbia, fossil plants from, literature of the Ann 8, 11, pp 836-838 British Columbia, Neocene deposite ofBull 84, pp 230-232 British Columbia. See, also, Canada. Brochantite from Utah.....Bull 55, pp 46-47 Brochantite from Yavapai county, Arizona, analysis of.....Bull 78, p 121 Bromine, statistics of ... MR 1883-84, pp 851-853; MR 1885, pp 486-487; MR 1886, pp 642-643; MR 1887, pp 626-627; MR 1888, p 613; MR 1889-90, p 493; MR 1891, p 579 Bromine, chlorine, and iodine, the indirect estimation of, by the electrolysis of their silver salts, with experiments on the convertibility of the silver salts by the action of alkaline haloids......Bull 42, pp 89-93 Buck (S. M.), coal mining in the Kanawha valley of West Virginia...... MR 1883-84, pp 131-143 Buffalo peaks, Colorado, geological sketch of.....Bull 1, pp 11-17 pp 712-713; MR 1885, p 428; MR 1886, pp 581-582; MR 1887, p 552; MR 1888, p 576; MR 1889-90, p 456; MR 1891, p 552 Buhrstone, the, of South Carolina, Alabama, and Mississippi......Bull 83, pp 51-52, 61-62, 68 Building industry in general, statistics of the......MR 1886, pp 517-536; MR 1887, pp 503-511; MR 1888, pp 516-535 Building sand, statistics ofMR 1883-84, pp 667-668; MR 1885, pp 404-405 Building stone, statistics of MR 1882, pp 450-457; MR 1883-84, pp 662-667; MR 1885, pp 396-404; MR 1886, pp 536-556; MR 1887, pp 511-527; MR 1888, pp 536-544; MR 1889-90, p 374; MR 1891, pp 456-473 Bullion product, annual, of the United States and of the world Ann 2, pp 399-401 Bullion. See, also, Precious metals.

Bunbury (Sir Charles James Fox), biographical sketch of Ann 5, p 379 Burmah, fossil plants of, literature of the..... Ann 8, 11, p 793 Burmah, petroleum fields and wells of MR 1886, pp 480-484; MR 1888, p 474 Burnetan system of rocks of Texas......Bull 86, pp 267-269 Burrowing animals as soil-makers......Ann 12, 1, pp 274-287 Business organization of the United States geological surveyAnn 8, 1, pp 3-69 pp 374-396; MR 1891, pp 90-99 Butterflies, known fossil, classified list of...... Ann 8, 1, p 440 Butterflies, the fossil, of Florissant, Colorado......Ann 8, 1, pp 433-474 Cache la poudre river basin, Colorado, hydrography of the Ann 11, 11, pp 44, 95 Cache lake beds of California.....Bull 84, pp 201-202 Calcareous tufa. See Tufa. Calcite from Table mountain, Colorado, occurrence and description of. Bull 20, p 39 Calcium and magnesium, separation of sodium and potassium from, by the action of amyl alcohol on the chlorides......Bull 42, pp 73-88 Calcium carbonate, deposition of Mon xI, p 187 California, altitudes inBull 5, pp 37-54; Bull 76 California, antimony deposits in MR 1882, p 438; MR 1883-84, pp 641-642; MR 1885, p 387 California, asphaltum deposits and industry of MR 1883-84, pp 938-948; MR 1888, pp 513-514; MR 1889-90, p 477; MR 1891, p 452 California; basalt from Pitt river, analysis of......Bull 9, p 16 MR 1883-84, pp 859, 860; MR 1885, pp 491-492; MR 1886, pp 678-680; MR 1889-90, pp 494-504; MR 1891, p 587 California; borax marsh, the Searles, in San Bernardino countyMR 1889-90, pp 498-503 California, boundary lines of, and admission of state.....Bull 13, pp 31, 129 MR 1883-84, pp 663-664; MR 1886, pp 545-546; MR 1887, pp 514, 518; MR 1888, pp 536, 538, 541, 542, 545 California; cement from South Riverside, composition ofMR 1889-90, p 463 California, cement manufacture in MR 1882, p 463; MR 1883-84, pp 675-676; MR 1885, p 409; MR 1889-90, p 463; MR 1891, p 536 California, chromium from......MR 1882, p 428; MR 1883-84, pp 569-571, 572; MR 1885, pp 357-358; MR 1886, p 176; MR 1887, p 132; MR 1888, pp 119-120 California, clay, brick, and pottery industry in.....MR 1882, p 475; MR 1883-84, pp 678, 702-704; MR 1888, pp 558, 566; MR 1891, pp 526-528 California; clays from shore of Owen's lake, analyses ofBull 55, p 89 California, coal area and statistics of. Ann 2, p xxviii; MR 1882, pp 90-94; MR 1883-84, pp 12, 19-24; MR 1885, pp 11, 15-18; MR 1886, pp 225, 230, 242-243; MR 1887, pp 169, 209-212; MR 1888, pp 170, 171, 225; MR 1889-90, pp 147, 178-179; MR 1891, pp 180, 212-215 California; coal from Shasta county, analysis ofMR 1891, p 215 California, copper statistics of .. Ann 2, p xxix, MR 1882, pp 216, 226-227; MR 1883-84, pp 329, 340-341; MR 1885, p 210; MR 1886, p 112; MR 1887, pp 69, 76; MR 1888, p 54; MR 1889-90, p 60; MR 1891, pp 83, 84 California; dacites from Lassen's peak, analyses ofBull 9, p 16 California, earthquakes in, in 1889.....Bull 68 California, earthquakes in, in 1890 and 1891.....Bull 95 California, fossil Mollusca, new, from the Chico-Téjon series of. Bull 51, pp 11-27

342 · PUBLICATIONS OF THE U. S. GEOLOGICAL SURVEY. [BULL 100.

California, fossils from Ann 4, pp 291-316; Ann 8, 11, pp 919-922 California, gas, natural, in MR 1887, pp 499-501; MR 1888, pp 509-510 California, geologic and paleontologic investigations in Ann 1, pp 38-39; Ann 4, pp 40-41; Ann 5, pp 31-32, 42-43, 47-48; Ann 6, pp 60, 67-70, 72-73; Ann 7, pp 94, 97-102; Ann 8, I, 153-155; Ann 9, pp 96-97, 100-101, 124; Ann 10, I, 27-28, 141-143, 145-146; Ann 11, I, pp 90-91, 95-96; Ann 12, I, pp 57, 72, 101, 104-106, 111, 116 California; geology of the Lassen peak district.....Ann 8, 1, pp 395-432 California; geology of the quicksilver deposits of the Pacific slopeAnn 8, 11, pp 961-985; Mon XIII California, gold and silver statistics of...... Ann 2, p 385; MR 1882, pp 172, 174, 176, 177, 178, 182; MR 1883-84, pp 312, 313, 314, 315; MR 1885, pp 201, 203; MR 1886, pp 104, 105; MR 1887, pp 58, 59; MR 1888, pp 36, 37; MR 1889-90, p 49; 1891, pp 75, 77, 80 California, gypsum deposits and industry ofMR 1882, p 529; 1883-84, pp 812-813; MR 1885, p 463; MR 1886, p 623; MR 1887, p 602; MR 1889-90, p 465; MR 1891, pp 580, 581 California; halloysite from Detroit copper mine, near Mono lake, analysis ofBull 9, p 12 California; iron and steel from, statistics of......MR 1882, pp 120, 125, 129, 131, 133, 135, 136, 137; MR 1883-84, pp 252, 286-287; MR 1885, pp 182, 184, 186, 197-198; MR 1886, p 18; MR 1887, p 11; MR 1888, p 15; MR 1889-90, p 12 California, irrigation in, law governing, quoted at length....Ann 11, 11, pp 242-250 California, irrigation progress and problems in.....Ann 11, 11, pp 235-237 California, irrigation surveys, engineering, hydrography, segregations, etc., in Ann 10, 11, pp viii, 58-59, 61-62, 66-67, 102-104; An_n 11, 11, pp 150-168, 297-298; Ann 12, 11, pp 10-54, 316-324 California; lavas from near Lassen peak, analyses of Bull 60, pp 155-157 p 248; MR 1886, p 146; MR 1887, p 104; MR 1889-90, p 80 MR 1888, p 555; MR 1889-90, p 383; MR 1891, p 465 California; limestone from San Benito county, analyses of MR 1889-90, p 383 California, manganese ore in......MR 1885, p 349; MR 1886, pp 181, 197; MR 1888, pp 124, 128; MR 1889-90, pp 127, 131; MR 1891, pp 127, 131-132 California; marine Eocene, fresh-water Miocene, and other fossil Mollusca of western North AmericaBull 18 California, Mesozoic and Cenozoic paleontology ofBull 15 California; metacinnabarite from New Almaden.....Bull 78, pp 80-83 California, mineral springs of.....Bull 32, pp 202-214; MR 1883-84, p 980; MR 1885, p 537; MR 1886, p 715; MR 1887, p 683; MR 1888, p 626; MR 1889-90, p 525; MR 1891, pp 603-604 California; mineralogy of the Pacific coast, contributions to the......Bull 61 California, minerals of, the useful...... MR 1882, pp 767-769; MR 1887, pp 703-707 California, Neocene of, summary of our knowledge of theBull 84, pp 194-222 California; obsidian, scoriaceous, from Mono valley, analysis of......Bull 9, p 14 California, petroleum in, localities and statistics ofMR 1882, p 189; 1883-84, pp 218-220; MR 1885, pp 148-152; MR 1886, pp 441, 461-462; MR 1887, pp 438, 452-455; MR 1888, pp 444, 464; MR 1889-90, pp 292, 340-348; MR 1891, pp 405, 407, 432 California, precious stones found in......MR 1883-84, pp 730-732, 763



.

.

California; Quaternary and recent Mollusca of the Great basin, with descrip-
tions of new forms, introduced by a sketch of the Quaternary lakes of
the Great basinBull 11
California; Quaternary history of Mono valleyAnu 8, 1, pp 261-394
California, quicksilver deposits, works, and statistics of MR 1882, pp 387-398;
MR 1883-84, pp 492-496; MR 1885, pp 284-289; MR 1886, pp 160-168; MR 1887,
pp 118, 120; MR 1888, pp 97, 99–100; MR 1889–90, pp 94–99; MR 1891, pp 119–121
California; quicksilver deposits of the Pacific slope Ann 8, 11, pp 961-985; Mon XIII
California; quicksilver reduction at New AlmadenMR 1883-84, pp 503-536
California, rocks from, analyses ofBull 55, pp 84-85
California; rocks from sandstone dikes and from mount Diablo, analyses of Bull 78
pp 123–124
California, salines and refineries in
California; saussurite from Shasta county, analyses of
California, silver and gold in, comparative production of
California, salt from, statistics of MR 1882, pp 532-534, 547-549; MR 1883-84,
pp 827, 845-847; MR 1885, pp 474, 480-483; MR 1886, pp 628, 637-638; MR 1887,
pp 611, 622; MR 1888, pp 597-598, 605; MR 1889-90, pp 482, 489; MR 1891, p 572
California; soda, natural, of Mono and Owen's lakes Bull 60, pp 53, 57-67, 75-78
California, stratigraphy of, notes on the
California, sulphur production ofMR 1883-84, pp 864-865
California, Téjon strata ofBull 83, pp 100-103
California, tin ore in
MR 1889–90, pp 119, 121; MR 1891, p 164
California, topographic work in Ann 4, pp 4-6, 7-9; Ann 5, pp 13-14, 47-48; Ann 6,
pp 15-16; Ann 7, pp 55-56; Anu 8, 1, pp 105, 131; Ann 9, p 58; Ann
10, 1, p 97; 11, pp 66–67; Ann 11, 11, pp 295–296; Ann 12, 1, p 45
California; tourmaline from Nevada county, description and analysis of Bull 90, p 39
California, volcanic eruption (a late one) in, and its peculiar lava
California; water from Matilija hot springs, near San Buenaventura, analysis
ofBull 60, p 174
California; water from Owen's lake, analysis ofBull 55, p 93
California; waters from lakes Mono, Tahoe, and other localities in, analyses
ofBull 9, pp 26–28; Bull 42, p 149
California-Nevada, reservoir sites and irrigable lands in, reported by topog-
raphers
California, Oregon, and Washington, Cenozoic epoch in, general considera-
tions on the
Call (R. E.), Quaternary and recent Mollusca of the Great basinBull 11, pp 13-66
Caloosahatchie beds of FloridaBull 84, pp 142–149 Cambrian; a correlation essay, by C. D. WalcottBull 81
Cambrian; classification of the early Cambrian and pre-Cambrian forma- tions
Cambrian; Eastern sandstone, junction between the, and the Keweenaw series
of lake SuperiorBull 23
•
Cambrian; Eastern sandstone of the Penokee district, lake SuperiorMon XIX, pp 461-463
Cambrian fauna of the Eureka district, NevadaMon xx, pp 41-47, 191-192
Cambrian faunas of North America
Cambrian fossils of the Eureka district, Nevada
Cambrian fossils of the Eureka district, Nevada, systematic list of
pp 320–321
Cambrian group, table showing classification of theAnn 10, 1, p 548
Cambrian, lower, bibliography of the rocks and fossils of theAnn 10, 1, pp 516-524
Comprised to not, promography of the rooms and rooms of the room room room pro-

.

,

.

Cambrian, lower, fatua, notes on the genera and species of theAnn 10, I, 1 рр 597-760 Cambrian, lower, review of investigations relating to the Ann 10, 1, pp 524-547 Cambrian, lower, or Olenellus zone, fauna of the.....Ann 10, 1, pp 509-763 Cambrian, lower, relations of the, to the superjacent faunas....Ann 10, 1, pp 581-597 Cambrian of the lake Superior region.....Ann 3, pp 155-156; Mon v, pp 351-352, 366, 443; Bull 62 . Cambrian rocks in the Leadville, Colorado, district.....Ann 2, pp 217-218 Cambrian rocks in the upper Missouri region Ann 6, pp 50-51 Cambrian rocks of mount Desert island, Maine.....Ann 8, 11, pp 1058-1059 Cambrian rocks of Toxas......Bull 45, pp 56, 87 Cambrian rocks of the Eureka district, NevadaAnn 3, pp 254-259; Mon VII, pp 5-10; Mon xx, pp 34-62 Cambrian strata of North America, map showing the Ann 10, 1, pp 510-511 Cambrian time, the North American continent during......Ann 12, 1, pp 523-568 Cambrian time, the North American continent and the continent of Europe Cambrian. See, also, Paleozoic. Camden series of rocks of Arkansas......Bull 83, pp 74-75 Campbell (D. W.), digest of decisions relating to the use and control of water in the arid region. See p 324 of this bulletin. Canada; Acadian area of the Newark system......Bull 85, pp 19-20, 80 Canada; Acadian province, the upper Paleozoic formations in the, correlations and classifications of theBull 80, pp 226-257 Canada, antimony mines and production ofMR 1883-84, pp 644-645 Canada, Archean and Algonkian literature of Bull 86, pp 209-247, 501-503 MR 1885, p 521; MR 1889-90, p 514 Canada, Cambrian rocks in, investigations of......Bull 81, pp 56-67, 80-88, 262-267, 285-287, 326, 334, 380, 382 Canada; coal area and output of Nova Scotia compared with those of other countries......MR 1882, p 5; MR 1885, p 11; MR 1886, p 235; MR 1887, p 189 Canada, coal production of......MR 1891, p 73 Canada, copper production of....MR 1882, p 257; MR 1883-84, pp 356, 373; MR 1885. p 229; MR 1886, p 128; MR 1887, pp 87, 97; MR 1888, p 73; MR 1891, p 101 Canada, fossil plants of, literature of the Ann 8, 11, pp 842-848 Canada, gas, natural, inMR 1887, pp 501-502; MR 1891, pp 443-448 Canada, geological maps of, list of the.....Bull 7, pp 39-51 Canada, gold production of, compared with that of other countries.... MR 1883-84, pp 319, 320 Canada; gypsum deposits of Nova Scotia......MR 1883-84, p 809; MR 1885, pp 459-460; MR 1887, pp 602, 603 Canada, manganese production of MR 1883-84, p 554; MR 1885, pp 350-356; MR 1886, p 198; MR 1887, pp 153-154; MR 1888, pp 133-136; MR 1889-90, p 130 Canada; nickel ores at Sudbury......MR 1888, pp 110-117 Canada, nickel production of MR 1882, pp 402, 403; MR 1888, pp 110-116; MR 1889-90, p 125; MR 1891, pp 167, 168 Canada, petroleum production of MR 1887, pp 456-458; MR 1888, pp 443, 467-473 Canada, phosphate deposits ofBull 46, pp 23-42

WARMAN.]	
----------	--

.

.

.

.

•
Canada, pyrites production of
, F ,
Canada; rocks from Kakabikka falls, Kaministiquia river, Ontario, analyses ofBull 42, p 139
01
Canada and the northwest territories, elevations in
Canal lines to divert water from Snake river in IdahoAnn 11, 11, pp 190-200
Canals. See, also, Irrigation.
Cancrinite, from Litchfield, Maine, analysis ofBull 42, pp 29-30
Canyon. See Grand canyon.
Canyons traversing the upthrusts and folds of the Uinta and Park ranges Ann 9,
Cape Ann, Massachusetts, geology ofAnn 9, pp 529-611
Caprinic acid, compressibility and thermal expansion of
Carbon in steelBull 25, p 12
Carbonate of lime, deposition ofAnu 9, pp 640-645
Carbonate of lime, solution of, in natural waters
Carbonate of sods, analyses ofMR 1882, pp 601, 602
Carbonate ores, analysis of
Carboniferous age of peridotite in KentuckyBull 38, pp 28-29
Carboniferous basins of southwestern Missouri, flora of theBull 98 Carboniferous; Coal measures or Pennsylvania series; the development of its
nomenclature and classification in the Appalachian provincesBull 80,
p) 83-107
Carboniferous; comparative stratigraphy of the bituminous coal field of the
northern half of the Appalachian fieldBull 65
Carboniferous fauna of the Eureka district, Nevada
pp 86–91, 94–95, 96, 98, 171, 194, 199
Carboniferous fossils of the Eureka district, Nevada Mon VIII, pp 212-267, 279-281
Carboniferous fossils of the Eureka district, Nevada, systematic list of Mon xx,
рр 330-333
Carbopiferous limestone of northern California, character and distribution of
theBull 33, pp 10-12
Carboniferous nonconformity in the Gunnison region of Colorado Ann 6, pp 65-66
Carboniferous; nonmarine fossil Mollusca of North America Ann 3, pp 411-486
Carboniferous Ostreidæ of North AmericaAnn 4, p 288
Carboniferous; Permian of Kansas and Nebraska and other parts of the
United States, discussions relative to the correlation of the
pp 193-212
Carboniferous; Permian of Texas and its Mesozoic types of fossils
Carboniferous; Permian of the Grand canyon districtAnn 2, pp 64, 91-94;
Mon 11, pp 16, 43-46, 117-121
Garboniferous; Permian of the Plateau countryAnn 6, pp 134-135, 184-185
Carboniferous rocks containing bitumen deposits Ann 11, 1, pp 598-599, 638-639
Carboniferous rocks in CaliforniaBull 19, pp 21-23
Carboniferous rocks in the Leadville, Colorado, districtAnn 2, pp 218-220
Carboniferous rocks in the region of the Uinta mountainsAnn 9, pp 687-688
Carboniferous rocks in the upper Missouri regionAnn 6, pp 51-52
Carboniferous rocks of Lassen peak district, ColoradoAnn 8, 11, pp 404-405
Carboniferous rocks of northeastern IowaAnn 11, I, pp 308-313
Carboniferous rocks of TexasBull 45, pp 56-62
Carboniferous rocks of the Eureka district, NevadaAun 3, pp 268-272;
Carboniferous rocks of the Grand canyon district App 2 up 61 62-98
Carboniferous rocks of the Grand canyon district
Mon 11, pp 18, 87–89, 178–179

.

346 PUBLICATIONS OF THE U. S. GEOLOGICAL SURVEY. [BULL 100.

Carboniferous strata of southwestern Kansas......Bull 57, pp 13, 19-20 Carboniferous strata of the Plateau country.....Ann 6, pp 132-133, 159-162, 184 Carboniferous and Devonian, a correlation essay, by H. S. Williams......Bull 80 Carboniferous and Devonian formations of the Eureka district, Nevada...........Mon xx, pp 63-98 Carboniferous. See, also, Paleozoic. Carburets, iron, electrical and magnetic properties of the .. Bull 14; Bull 27, pp 30-50 Carburets, iron, physical characteristics of the.....Ann 4, pp 53-59; Bull 35 Carll (J. F.), quoted on natural gas in Pennsylvania......MR 1887, pp 467-474 Carruthers (William), biographical sketch of.....Ann 5, pp 384-385 Carson river and valley, Nevada, irrigation surveys of.....Ann 11, 11, pp 179-180 Carson river basin, hydrography of Ann 11, 11, pp 65-66, 102, 109; Ann 12, 11, p 325 Cartographic system for geologic maps......Ann 7, pp 104–106 Cartography, geologic, color scheme for Ann 2, pp xlix-lii Cartography, geologic, conference on, and standards adopted.....Ann 10, I, pp 56-79 Cascade, Coast and Sierra nevada ranges, relation of the Bull 19, p 20; Bull 33, pp 19-20 Cascade mountains, geological examination of the Ann 8, 1, pp 159-164 Cascade mountains. See, also, Oregon; Washington. Cassiterite from veins in the Black hills, Dakota, and other localities, analyses of......MR 1888, pp 153, 154 Catalogue, annotated and illustrated, of nonmarine Mollusca of North America.....Ann 3, pp 420-550 Catalogue. See Bibliography. Catlett (C.), native gold from Persia, analysis ofBull 60, p 137 Catlett (C.), pyroxene and serpentine from Montville, New Jersey, analyses ofBull 60, p 137 Catlett (C.) and Clarke (F. W.), a platiniferous nickel ore from Canada.... Bull 64, pp 20-21 Caverns or sink-holes formed by the action of soil water......Ann 12, I, p 257 Caves in limestone found in connection with ore bodies.... Mon VII, pp 73-74, 94-100 Cement, ancient Mexican, analysis of......Bull 27, p 72 Cement from South Riverside, California, composition ofMR 1889-90, p 463 Cement, Portland, industry in America, history of the MR 1891, pp 535-537 Cement, statistics of......MR 1882, pp 459-464; MR 1883-84, pp 671-676; MR 1885, pp 405-409; MR 1886, pp 556-564; MR 1887, pp 527-532; MR 1888, pp 551-554; MR 1889-90, pp 461-464; MR 1891, pp 529-538 Cements, analyses of......MR 1882, p 460; MR 1883-84, p 676; MR 1887, p 531 Cenozoic beds and formations of the United States, excluding the Laramie, list of names applied to theBull 84, pp 320-336 Cenozoic epoch on the Pacific coast of North America, general considerations on the......Bull 84, pp 269-273 Cenozoic formations, classification of the.....Bull 83; Bull 84 Cenozoic and Mesozoic paleontology of California......Bull 15 Cenozoic. See, also, Eocene; Neocene; Tertiary. Central America, geological map of a portion of, describedBull 7, p 149 Cephalopoda from the Carboniferous of the Eureka district, Nevada...... Mon VIII, pp 265-266 Cephalopoda from the Cretaceous of Arkansas......Bull 4, pp 16-17 Cephalopoda from the Devonian of the Eureka district, Nevada. . Mon VIII, pp 200-204

.

	Cephalopoda from the higher Devonian of Ontario county, New YorkBull 16,
	• pp 20-22, 47-52
	Cephalopoda from the lower Silurian of the Eureka district, Nevada
	Pp 00-50 Cephalopoda of the EoceneBull 83
_	Cephalopoda and Gasteropoda of the Raritan clays and greensand marls of
	New Jersey
	Cephalopods and gasteropods from the New Jersey Cretaceous recognized at
	other localities, table showing
	Cessions and purchases, territory of the United States acquired by Bull 13, pp 19-32
	Ceylon, graphite mining inMR 1891, p 589
	Chabazite from Table mountain, Colorado, general description and chemical
	composition ofBull 20, pp 23-24 Chalcophyllite from UtahBull 55, p 43
	Chalks, statistics of
	Chana district, New Mexico, irrigation in theAnn 12, 11, pp 261-269
	Chamber dust, analysis and composition of
	Chamberlin (T. C.), administrative report for 1881-82Ann 3, pp 17-21
	Chamberlin (T. C.), administrative report for 1882-83 Ann 4, pp 23-27
	Chamberlin (T. C.), administrative report for 1883-84Ann 5, pp 20-24
	Chamberlin (T. C.), administrative report for 1884-85Aun 6, pp 33-40
	Chamberlin (T. C.), administrative report for 1885-86 Aun 7, pp 76-85
	Chamberlin (T. C.), administrative report for 1886-87Aun 8, I, pp 141-144 Chamberlin (T. C.), administrative report for 1897-99
	Chamberlin (T. C.), administrative report for 1887–88Aun 9, pp 84–87 Chamberlin (T. C.), administrative report for 1888–89Ann 10, 1, pp 128–129
	Chamberlin (T. C.), administrative report for 1889-90Ann 11, 1, pp 74-76
	Chamberlin (T. C.), administrative report for 1890-91Ann 12, I, pp 88-90
	Chamberlin (T. C.), conditions of artesian wells Ann 5, pp 125-173
	Chamberlin (T. C.), introduction to Wright's "Glacial boundary". Bull 58, pp 13-38
	Chamberlin (T. C.), rock-scorings of the great ice invasionsAnn 7, pp 147-248
	Chamberlin (T. C.), terminal moraine of the second glacial epoch. Ann 3, pp 291-402
	Chamberlin (T. C.) and Irving (R. D.), observations on the junction between
	the Eastern sandstone and the Keweenaw series on Keweenaw point, lake SuperiorBull 23
	Chamberlin (T. C.) and Salisbury (R. D.), driftless area of the upper Missis-
	sippi valleyAnu 6, pp 199-322
	Chance (H. M.), anthracite coal mining MR 1883-84, pp 104-131
	Chance (H. M.), Choctaw coal fields, Indian territory, description of the MR 1889-
	90, pp 207–214
	Charcoal and coals from Montana, analyses ofMR 1889-90, pp 229, 230
	Charleston earthquake of August 31, 1886
	Chatard (T. M.), an apparatus for the determination of water in mineral analyses
	Chatard (T. M.), corundum and emery
	Chatard (T. M.), estimation of alkalies in silicates
	Chatard (T. M.), natural soda, its occurrence and utilization Bull 60, pp 27-101
	Chatard (T. M.), salt-making processes in the United States Ann 7, pp 491-535
	Chatard (T. M.), the gneiss dunyte contacts of Corundum hill, North Carolina,
	in relation to the origin of corundumBull 42, pp 45-63
	Chatard (T. M.), the separation of titanium, chromium, aluminum, iron,
	barium, and phosphoric acid in rock analysesBull 78, pp 87-90 Chatard (T. M.) and Clarke (F. W.), mineral, rock, ore, and water analy-
	BesBull 9, pp 9-35
	Chattahoochee group of rocks of Georgis and FloridaBull 84, pp 83, 105-107
	Chemical action between solids

348 PUBLICATIONS OF THE U.S. GEOLOGICAL SUBVET. (ALL 18.

Chemical analyses and composition. See the various substances. Chemical and geological evidence of the identity of rocks of Washoe. Nevada. Chemical deposits of Mono lake, California...... Ann 8. 1, pp 285-288, 310-315 Chemical effort of temperature in subsidence of time solid particles in liquids ... Bull 36. pp 20-21 Chemical equilibrium of solids, in its relation to pressure and to tempera-Chemical evidence of the origin of fayalite and lithophyse Ann 7, pp 282-283 Chemical history of lake Labortan Ann 3, pp 211-215; Mon XI, pp 172-237 Chemical impregnation of artesian waterAnn 5, pp 165-167 Chemical metamorphism of the Menominee and Marquette rocks ... Bull 62, pp 208-217 Chemical properties of lead slags......MR 1883-84, pp 447-453 Chemical relations of gabbro and diorite......Ball 28, pp 37-39 Chemical tests of steelBull 25, pp 72-75 Chemistry of the rocks and ores of Leadville, Colorado Mon XII, pp 585-608 Chemistry, work in, during 1883-84 Ann 5, pp 59-62; Bull 9 Chemistry and physics, work in, during 1884-85..... Ann 6, pp 86-88; Bull 27 ('hemistry and physics, work in, during 1885-86...... Ann 7, pp 127-130; Bull 42 Chemistry and physics, work in, during 1886-87...... Ann 8, 1, pp 189-193; Bull 53 Chemistry and physics, work in, during 1887-88...... Ann 9, pp 141-143; Bull 60 Chemistry and physics, work in, during 1888-89...... Ann 10, 1, pp 177-181; Bull 64 Chemistry and physics, work in, during 1889-90..... Ann 11, 1, pp 125-127; Bull 78 Chemistry and physics, work in, during 1890-91 Ann 12, 1, pp 127-129; Bull 90 Chemning-Catskill formations, history of the discussions concerning the correlation of theBull 80, pp 121-134 . Chert in linestone of the Penokee series, origin of......Ann 10, I, pp 367-369 Unerty limestone of Penokee iron-bearing series, petrographical character, origin, etc... Ann 10, 1, pp 365-369, 446, 472, 480-490; Mon XIX, pp 127-142, 443-455 Chesapeake formation of Maryland, North Carolina, and Florida......Ann 12, I, pp 410-412; Bull 84, pp 54, 68, 123-126 Chestor (F. D.), the gabbros and associated rocks in Delaware......Bull 59 Bull 19, pp 14, 17; Bull 83, pp 100-110 Chico-tojon series in Oregon and Washington, equivalents of the Bull 51, pp 28-32 Chico-tejon series of California, new fossil Mollusca from the Bull 51, pp 11-27 Chico-tejon. See, also, Cretaceous; Eocene. MR 1885, pp 229, 234; MR 1886, pp 128, 132-133, MR 1887, pp 88, 92-93; MR 1888, p 73; MR 1889-90, p 73; MR 1891, pp 101, 102 Chile, fossil plants of, literature of the Ann 8, 11, pp 820-821 Chile, geological maps of, list of theBull 7, pp 156, 157 Chile, gold and silver production of, compared with that of other countries.....MR 1883-84, pp 319, 320

INDEX.

Chile, iodine production of MR 1883-84, pp 857-858; MR 1885, p 488 p 139; MR 1889-90, p 130; MR 1891, pp 138-141 Chile, meteorites from, description and analysis of.....Bull 78, pp 95, 97 China, Cambrian rocks of......Bull 81, p 377 China, fossil plants of, literature of the Ann 8, 11, pp 790-792 China, gas, natural, statistics of......MR 1891, pp 448-451 China, porcelain clays from, analyses of......Buil 27, pp 71-72 China, quicksilver mines of Ann 8, 11, pp 965-966; Mon X111, pp 4, 6, 14, 46 China, tin production of..... MR 1883-84, p 623 Chisolm (F. F.), Dakota coalMR 1888, p 240 Chisolm (F. F.), iron in the Rocky mountain division......MR 1883-84, pp 281-286; MR 1885, p 196; MR 1887, pp 28-29; MR 1888, pp 33-35 Chlorine, bromine, and iodine, the indirect estimation of, by the electrolysis of their silver salts, with experiments on the convertibility of the silver salts by the action of alkaline haloid Bull 42, pp 89-93 Chlorite as a product of weathering......Bull 62, p 213 Chlorites, micas, and vermiculites, on the constitution of certain....Bull 90, pp 11-21 Chloritization, a kind of mineralogical metamorphism.....Bull 62, p 55 Christy (S. B.), quicksilver reduction at New Almaden MR 1883-84, pp 503-534 Chromium, foreign sources ofMR 1883-84, p 571 Chromium, separation of, in rock analyses......Bull 78, pp 87-90 Chromium, statistics of......MR 1882, pp 428-430; MR 1883-84, pp 567-573; MR 1885, pp 357-360; MR 1886, pp 176-179; MR 1887, pp 132-133; MR 1888, pp 119-122; MR 1889-90, pp 137-140 Chryohydrates in relation to rock magmas......Bull 66, p 27 Cimolite from Norway, Maine, analysis of......Bull 9, p 12 Cincinnati ice-dsm......Bull 58, pp 17-38, 76-101 pp 269-270, 419-437, 473-474 Cinnabar crystals from CaliforniaBull 61, pp 11-22 Cinnabar, pyrite, and gold of the quicksilver mines of the Pacific slope, origin Cinnabar. See, also, Quicksilver. Claiborne formation of Alabama and MississippiBull 83, pp 62-64, 68 Claiborne-Meridian deposits.....Ann 12, 1, pp 413-415 Clark (F. A.), report on Eureka topographical surveyAun 1, p 36

Clark (W. B.), a correlation essay-Eccene......Bull 83 Clark (W. B.), the Mesozoic Echinodermata of the United States......Bull 97 Clarke (F. W.), a new occurrence of gyrolite.....Bull 64, pp 22-23 Clarke (F. W.), a theory of the mica groupBull 64, pp 9-19 Clarke (F. W.), administrative report for 1883-84.....Ann 5, pp. 59-62 Clarke (F. W.), administrative report for 1881-85.....Ann 6, pp 86-88 Clarke (F. W.), administrative report for 1885-86..... Ann 7, pp 127-130 Clarke (F. W.), administrative report for 1886-87 Ann 8, 1, pp 189-193 Clarke (F. W.), administrative report for 1887-88 Ann 9, pp 141-143 Clarke (F. W.), administrative report for 1888-89..... Ann 10, I, pp 177-181 Clarke (F. W.), administrative report for 1889-90.....Anu 11, I, pp 125-127 Clarke (F. W.), administrative report for 1890-91.....Ann 12, I, pp 127-129 Clarke (F. W.), analyses of jade......Bull 60, 123-127 Clarke (F. W.), chemistry and physics, report of work in, during 1884-85....Ann 6, pp 86-88; Bull 27 Clarke (F. W.), chemistry and physics, report of work in, during 1885-86....Ann 7, pp 127-130; Bull 42 Clarke (F. W.), chemistry and physics, report of work in, during 1886-87....Ann 8, I, pp 189-193; Bull 55 Clarke (F. W.), chemistry and physics, report of work in, during 1887-88.... Ann 9, pp 141-143; Bull 60 Clarke (F. W.), chemistry and physics, report of work in, during 1888-89... Ann 10, I, pp 177-181; Bull 64 Clarke (F. W.), chemistry and physics, report of work in, during 1889-90...Ann 11, 1, pp 125-127; Bull 78 Clarke (F. W.), chemistry and physics, report of work in, during 1890-91...Ann 12, I, pp 127-129; Bull 90 Clarke (F. W.), minerals of Litchfield, Maine......Bull 42, pp 28-38 Clarke (F. W.), oligoclase from Bakersville, North Carolina..... Bull 60, pp 129-130 Clarke (F. W.), petatite from Peru, Maine.....Bull 60, p 129 Clarke (F. W.), researches on the lithia micas......Bull 42, pp 11-27 Clarke (F. W.), some nickel ores from Oregon......Bull 60, pp 21-26 Clarke (F. W.), spessartite from Amelia county, Virginia......Bull 60, p 129 Clarke (F. W.), studies in the mica group......Bull 55, pp 13-18 Clarke (F. W.), the chemical structure of the natural silicates Bull 60, pp 13-20 Clarke (F. W.), the relative abundance of the chemical elements.. Bull 78, pp 34-42 Clarke (F. W.), topaz from Stoneham, Maine.....Bull 27, pp 9-15 Clarke (F. W.), willemite from the Trotter mine, Franklin, New Jersey. Bull 60, p 130 Clarke (F. W.) and Catlett (C.), a platiniferous nickel ore from Canada......Bull 64, pp 20-21 Clarke (F. W.) and Chatard (T. M.), mineral, rock, ore, and water analyses....Bull 9, pp 9-35 Clarke (F. W.) and Diller (J. S.), turquoise from New Mexico.....Bull 42, pp 39-44 Clarke (F. W.) and Schneider (E. A.), experiments upon the constitution of the natural silicatesBull 78, pp 11-33 Clarke (F. W.) and Schneider (E. A), on the constitution of certain micas, Clarke (J. M.), the higher Devonian faunas of Ontario county, New York....Bull 16 Classification and nomenclature of fossil plantsAnn 5, pp 425-439 Classification, natural method of, as indicated by paleobotany....Ann 5, pp 431-452 Classification of clays, commercial and natural......MR 1891, pp 476-484 Classification of drainage basins......Ann 12, 11, pp 232-234

Classification of formations by paleontological and 'lithological characteristics and by unconformity.....Ann 7, pp 371-448 Classification of formations. See, also, Correlation. Classification of geology......Ann 11, 1, pp 238-242 Classification of igneous rocks......Ann 12, I, pp 660-663 Classification of the cryptogams.....Aun 5, pp 437-439 Classification of topographic forms by hydrographyAnn 7, pp 558-564 Clay, sand, etc., from Martha's vineyard, Mass., analyses of Bull 55, pp 89-90 Clays, analyses of MR 1882, pp 469, 472-474; MR 1883-84, pp 678, 975 Clays, classification of, commercial and naturalMR 1891, pp 476-484 Clays from Florida, analyses of......Bull 90, p 74 Clays from Henry county, Illinois, analyses ofBull 27, pp 66-67 Clays from Mill city, Nevada, analyses ofBull 9, p 15 Clays from shore of Owen's lake, California, analyses ofBull 55, p 89 Clays, porcelain, from China, analyses of......Bull 27, pp 71-72 Clays, Raritan, and greensand marls of New Jersey, Brachiopoda and Lamellibranchiata, and Gasteropoda and Cephalopoda, of the... Mon IX; Mon XVIII -Clays, residuary, from Wisconsin, analyses of Ann 6, p 250; Bull 27, pp 67-68 Clays, sedimentary, of the geological formations in sequence MR 1891, pp 490-500 Clays, statistics of MR 1882, pp 465-475; MR 1883-84, pp 676-711; MR 1885, p 414; MR 1886, pp 569-578; MR 1887, pp 540-549; MR 1888, pp 569-574; MR 1889-90, pp 441-444; MR 1891, pp 474-528. Clear lake, California, surveyed for reservoir siteAnn 11, 11, pp 150-154 Clerc (F. L.), the mining and metallurgy of zinc in the United States.....MR 1882, pp 358-386 Cliffs of various kinds...... Ann 5, pp 112-115; Mon 1, pp 75-77 Cliffs, recession of Ann 2, p 58; Mon 11, pp 250-260 Climate, arid, of the Great basin, causes of the Ann 3, pp 199-201; Mon 1, pp 6-10 Climate; depauperation of shells in relation to temperature......Bull 11, pp 38-41 Climate; direction of Pleistocene winds in the Bonneville basin Mon I, p 332 pp 238-239, 244-250 Climate in relation to rock decayBull 52, pp 30-34 pp 377-378, 425-427 Climate in relation to the driftless area Ann 6, p 322 Climate of the Newark epochBull 85, pp 47-53 Climate, Pleistocone, as revealed by the lake Lahontan recordsAnn 3. pp 230-232; Mon XI, pp 254-268 Climate, Pleistocene, in relation to the rise and fall of the surface of lake Climate, Pleistocene, of Mono basin, California.....Ann 8, 1, pp 390-393

352 PUBLICATIONS OF THE U.'S. GEOLOGICAL SURVEY. (BULL 100.

pp 99-100, 189-191, 196, 222-229 Climatic changes in the Great basinAnn 4, pp 456-457, 463-464 Climatic conditions affecting barometric hypsometry......Ann 2, pp 409-429, 521-534, 562-565 Clinoclasite from Utah......Bull 55, pp 43-45 Coal, analysis of, from Alaska, Cook's inlet......MR 1891, p 210 Coal, analysis of, from Arizona, Deer creek valleyBull 27, p 74 Coal, analysis of, from Arkansas, many localities......MR 1888, pp 222-223; MR 1889-90, p 176 Coal, analysis of, from California, Shasta county MR 1891, p 215 Coal, analysis of, from Colorado, various localities......Bull 64, pp 55-57; MR 1889-90, pp 181, 182, 186, 187, 188 Coal, analysis of, from Indian territory, Choctaw fields......MR 1889-90, pp 207-214 Coal, analysis of, from Massachusetts, Martha's vineyard...... Bull 55, p 87 Coal, analysis of, from New Mexico, Lincoln and Santa Fé counties MR 1889-90, pp 232, 233 Coal, analysis of, from North Carolina, Gulf, Walnut cove, and Farmville....Bull 42, p 146; Bull 85, p 37 Coal, analysis of, from Utah, near Salt lake city......Bull 90, p 75 Coal, analysis of, from Virginia, various localitiesBull 55, p 87; Bull 85, p 37 Coal, analysis of, from West Virginia, Barbour, Jefferson, and Randolph counties......Bull 78, p 128; Bull 42, p 146; Bull 27, pp 73-74 Coal and charcoal, analysis of, from Montana......MR 1889-90, pp 229, 230 Coal and coke, analysis of, from TennesseeBull 64, pp 54-55 Coal and coke, analysis of, from West VirginiaBull 60, p 169; Bull 64, p 54; Bull 90, p 75 Coal area and output of the world, by countries......MR 1882, p 5; MR 1883-84, p 13; MR 1885, pp 11-12; MR 1886, p 235; MR 1887. p 189; MR 1888, p 208; MR 1889-90, p 22; MR 1891, p 73 Coal field, the bituminous, of Pennsylvania, Ohio, and West Virginia, stratigraphy ofBull 65 Coal fields in Pennsylvania, description and production of the anthracite.. MR 1882. pp 7-24 Coal fields in the arid region of the United States Ann 11, 11, pp 208-209 Coal fields of the United States, area and classification of the MR 1882, pp 4-5; MR 1888, pp 168-170; MR 1889-90, pp 146-147; MR 1891, pp 178-179 Coal in the great Sioux reservation, DakotaBull 21 Coal measures of cape BeaufortBull 84, p 249 Coal measures of Indian territory, columnar section of the MR 1889-90, p 212 Coal measures or Pennsylvanian series; the development of its nomenclature and classification in the Appalachian province......Bull 80, pp 83-107 Coal mines of the United States, wages and labor at the MR 1889-90, pp 169-171; MR 1891, pp 203, 204 Coal mining, anthracite MR 1883-84, pp 104-131 Coal mining in the Kanawha valley of West Virginia......MR 1883-84, pp 131-143 Coal of the Newark system......Bull 85, pp 36-43 Coal, statistics ofAnn 1, pp 72-73; Ann 2, pp xxvi-xxxi; MR 1882, pp 1-107; MR 1883-84, pp 11-213; MR 1885, pp 10-73; MR 1886, pp 224-377; MR 1887, pp 168-382; MR 1888, pp 168-394; MR 1889-90, pp 145-286; MR 1891, pp 177-356

١

WARMAN.]

Coal. See, also, Lignite.

Coast and Cascade ranges, structure of the Ann 7, pp 98-102 Coast, Cascade, and Sierra nevada ranges, relation of theBull 19, p 20; Bull 33, pp 19-20 Coast ranges of California, metamorphic rocks of theBull 19, pp 7-12 Coast ranges, stratigraphy of the......Bull 84, pp 200-217 Coast ranges. See, also, California; Oregon. Coastal group of rocks of New BrunswickBull 86, pp 232-238 Coastal plain, configuration and general geology of theAnn 7, pp 548-550; Auu 12, 1, pp 360-429 Mon 1, pp 23-170; Mon XI, pp 87-124 Cobalt, statistics ofMR 1882, pp 421-423; MR 1883-84, pp 544-549; MR 1885, pp 361-365; MR 1886, pp 174-175; MR 1887, pp 130-131; MR 1888, pp 108, 620-621; MR 1889-90, pp 124-126; MR 1891, pp 169-170 Cobalt ore, analyses of......MR 1883-84, pp 544, 545; MR 1885, pp 361, 362 Coke, natural, from Carbonhill and Midlothian, Virginia, analyses of.....Bull 42, p 146; Bull 85, p 37 Coke, natural, from Purgatory canyon, New Mexico, analysis of Bull 42, p 147 Coke, natural, of Virginia.....Bull 85, p 37 MR 1883-84, pp 144-213; MR 1885, pp 74-129; MR 1886, pp 378-438; MR 1887, pp 383-435; MR 1888, pp 395-441; MR 1891, pp 357-402 Coking in Europe and other countries.... MR 1886, pp 430-437; MR 1887, pp 432-435 Cold brook group of rocks of New Brunswick......Bull 86, pp 230-238 Colloidal sulphides of gold......Bull 90, pp 56-61 Colombia, gold and silver production of, compared with that of other countries......MR 1883-84, pp 319, 320 Color effect produced by slow oxidation of iron carbonates......Bull 35, pp 51-60 Color, temper-value, and time of exposure, the relation between, in oxide films on steelBull 27, pp 51-61 Color scheme for geologic cartography......Ann 2, pp xlix-lii; Ann 7, p 105; Ann 10, 1, pp 69-79 Colorado, altitudes in......Bull 5, pp 55-70; Bull 76 Colorado, Arkansas river in, surveys for reservoir sites along the Ann 11, 11, pp 133-144 Colorado; artesian water in the Denver basin......Ann 11, 11, p 262 Colorado; astrophyllite from El Paso county, analysis ofBull 78, p 119 Colorado, boundary lines of, and admission of territoryBull 13, pp 32, 123 Colorado; Buffalo peaks, geological sketch ofBull 1, pp 11-17 Colorado, building stone from, statistics of......MR 1882, p 451; MR 1883-84, p 674; MR 1886, pp 538, 544; MR 1887, p 521; MR 1888, p 544; MR 1889-90, pp 374, 383-385; MR 1891, pp 457, 458, 461, 464, 465 Colorado, Cambrian rocks in, correlation of Bull 81, pp 209-210, 234, 351-354, 384 Colorado, cement manufacture in MR 1882, pp 462-463; MR 1883-84, p 674; MR 1885, p 409; MR 1886, p 564; MR 1889-90, p 462; MR 1891, p 536 Colorado, clay, brick, and pottery industry ofMR 1882, pp 473-474; MR 1883-84, p 701; MR 1885, p 423; MR 1886, p 571; MR 1887, pp 535, 537, 541; MR 1888, pp 558, 566; MR 1891, p 524 Colorado, coal area and statistics of Ann 2, p xxviii; MR 1882, pp 38-48; MR 1883-84, pp 12, 24-38; MR 1885, pp 11, 18-26; MR 1886, pp 225, 230, 243-250; MR 1887, pp 169, 171, 212-221; MR 1888, pp 169, 171. 226-239; MR 1889-90, pp 147, 179-194; MR 1891, pp 180, 215-218 Colorado, coals from, analyses of.....Bull 64, pp 55-57; MR 1889-90, pp 181, 182, 186, 187, 188 Bull. 100-23

Colorado, coke in, the manufacture of MR 1883-84, pp 157-160; MR 1885, pp 80, 87-88; MR 1886, pp 378, 384, 392-393; MR 1887, pp 383, 389, 395-397; MR 1888, 395, 400, 407; MR 1891, pp 360,377 Colorado, constitution of, extracts from the, relating to irrigation Ann 11, 11 pp 240-241 Colorado, copper from, statistics of Ann 2, p xxix; MR 1882, pp 216, 227-228; MR 1883-84, pp 329, 341; MR 1885, p 210; MR 1886, p 112; MR 1887, p 69; MR 1888, p 54; MR 1889-90, p 60; MR 1891, pp 83, 84 Colorado, Cretaceous rocks ofBull 82, pp 145, 146, 149, 150, 154, 156, 157, 159, 160, 161, 164, 166-179, 230-231, 236-237 Colorado; efflorescence on sandstone from Cliff creek, Gunnison county, analysis ofBull 60, p 170 Colorado; fossil butterflies of Florissant......Ann 8, 1, pp 433-474 Colorado, fossils from Ann 3, pp 420-470; Ann 4, pp 290, 297, 300; Ann 6, pp 552, 553; Ann 8, 11, pp 911-913; Bull 29, pp 16-22; Bull 37, pp 38, 39, 55 Colorado, geologic and paleontologic work in Ann 2, pp 19-20; Ann 3, pp 22, 26-27; Ann 4, pp 36-38, 41; Ann 5, pp 44-46, 49, 57; Ann 6, pp 63-66, 72; Ann 7, pp 91-92, 112, 119; Ann 8, 1, pp 144-145, 173; Ann 9, pp 78, 88-90, 114, 131; Ann 10, 1, pp 25-26, 137-139, 159, 176; Ann 11, 1, pp 78, 87-88, 101, 107, 108, 123-124; Ann 12, 1, pp 56, 96-98, 107, 114 Colorado, geologic maps of, listed......Bull 7, pp 131-133, 135, 136, 138, 171 Colorado; geology and mining industry of Leadville......Ann 1, pp 20-21; Ann 2, pp 201-290; Mon XII Colorado; geology and physiography of a portion of northwestern Colorado and adjacent parts of Utah and Wyoming......Ann 9, pp 677-712 Colorado, gold and silver of, statistics of Ann 2, p 385; MR 1882, pp 172, 174, 176, 177, 178, 182; MR 1883-84, pp 312, 313, 314, 315; MR 1885, pp 201, 203; MR 1886, pp 104, 105; MR 1887, pp 58, 59; MR 1888, pp 36, 37; MR 1889-90, p 49; MR 1891, pp 75, 77, 80 Colorado, gypsum deposits, industry, and statistics of MR 1882, p 528; MR 1883-84, p 812; MR 1885, p 463; MR 1886, p 622; MR 1887, p 601; MR 1889-90, pp 465, 466; MR 1891, pp 580, 581 Colorado; hypersthene-andesite and triclinic pyroxene in augitic rocks, with a geological sketch of Buffalo peaks.....Bull 1 Colorado; insects of special interest from Florissant and other points in the Tertiaries of Colorado and Utah.....Bull 93 Colorado, iron and steel from, statistics of MR 1882, pp 120, 125, 129, 130, 133, 134, 135, 136, 137, 144-147; MR 1883-84, pp 252, 281-285; MR 1885, pp 182, 184, 186, 196; MR 1886, p 18; MR 1887, pp 11, 28-29, 52-54; MR 1888, pp 15, 33; MR 1889-90, pp 10, 17, 24, 35; MR 1891, pp 12, 26 11, п, pp 240-241 Colorado, irrigation surveys, engineering, hydrography, segregations, etc., in.....Ann 10, 11, pp viii, 18, 58, 62-63, 68-71, 86, 93-98; Ann 11, 11, pp 133-144; Ann 12, 11, pp 55-127, 247-251 Colorado; kaolin from the Waterfall mine, Gunnison county, description and analysis of.....Bull 60, p 136 Colorado, lead from, statistics of MR 1882, pp 310-311; MR 1883-84, pp 412, 416, 419-422; MR 1885, pp 248, 250-257; MR 1886, pp 144-146; MR 1887, pp 105-107; MR 1888, p 87; MR 1889-90, p 80; MR 1891, p 105 Colorado, manganese ore from......MR 1885, p 348; MR 1889-90, pp 127, 131; MR 1891, pp 127, 132-133 Colorado, mineral species from, new......Bull 20, pp 100-109 Colorado, mineral springs ofBull 32, pp 188-193; MR 1883-84, p 980; MR 1885, p 537; MR 1886, p 715; MR 1887, p 683; MR 1888, p 626; MR 1889-90, pp 522, 525; MR 1891, pp 603, 604

Colorado; minerals from Gunnison and Custer counties, analyses of Bull 90, p 62 Colorado; minerals from the basalt of Table mountain, Golden Bull 20, pp 13-39 Colorado; minerals from the neighborhood of Pike's peak......Bull 20, pp 40-74 Colorado, minerals of, the useful...... MR 1882, pp 748-753; MR 1887, pp 707-714 Colorado, natural gas in..... MR 1887, pp 498-499 Colorado, Neocene beds ofBull 84, pp 304-309 Colorado, nickel ore in......MR 1882, p 404; MR 1883-84, p 539 Colorado, petroleum in, localities and statistics of MR 1882, p 211; MR 1883-84, pp 216-217; MR 1887, pp 438, 455-456; MR 1888, pp 464-466; MR 1889-90, pp 292, 332-340; MR 1891, pp 405, 407, 432 Colorado, reservoir sites and irrigable lands in, reported by topographers. Ann 11, и, рр 301-302, 310 Colorado; sandstone from Boulder county, analysis of MR 1889-90, p 384 Colorado; sandstone from the Armejo quarry, analysis ofBull 42, p 141 Colorado, sanidine in certain rhyolites from, the lustre exhibited by ... Ball 20, pp 75-80 Colorado, silver and gold in, comparative production of.....Ann 2, p xxxvi Colorado, topographic work in .. Ann 3, p 22; Ann 4, pp 6-7, 35-36; Ann 5, pp 9, 44-46; Ann 7, p 57; Ann 10, 11, pp 18, 68-71; Ann 11, 11, pp 299-301; Ann 12, 1, p 45 Colorado; water from a spring near Denver, analysis of.....Bull 60, p 174 Colorado and Kansas, Arkansas river basin in, irrigation problems relating to the.....Ann 11, 11, pp 210–214 Colorado and New Mexico, Rio Grande basin in, hydrography of the..... Ann 12, 11, pp 240-290 Colorado and New Mexico, Rio Grande basin In, irrigation problems relating to the Ann 11, 11, pp 215-227 Colorado, Utah, and Wyoming, geology and physiography of portions of Ann 9, pp 677-712 Colorado river. See Grand canyon. Colorado river basin, irrigation problems relating to the...... Ann 11, 11, pp 229-231 Colors and conventional symbols adopted for geologic maps and sections.. Anu 10, I, pp 67-79 Columbia formation, description of the... Ann 7, pp 594-612, 635; Ann 12, I, pp 384-407 Columnar structure in obsidian.....Ann 7, p 237 Columnar structure of basalt in volcanic necks Ann 6, pp 172-174 Compressibility of liquids......Bull 92 Comstock lode, brief description of the......Ann 1, pp 39-46 Comstock lode, decomposition products from the, chemical analyses of. Mon III, pp 217-218 Comstock lode, history of the......Ann 1, p 71; Ann 2, pp xxxvii-xxxviii Comstock lode and Washoe district, geology of the Ann 2, pp xxiv-xxvi, 291-330; Mon III Comstock mining and miners......Mon 1v Concentration, natural, of iron ores in the Penokee district Mon XIX, pp 285-290 Conchifera, nonmarine fossil, of North America......Ann 3, pp 420-443 Conditions, requisite and qualifying, of artesian wells......Ann 5, pp 125-1'/3 Conference of geologists and lithologists on geologic nomenclature and map notation in January, 1889...... Ann 10, 1, pp 56-67

356 PUBLICATIONS OF THE U. S. GEOLOGICAL SURVEY. (BULL. 100.

Conichalcite from Tintic mining district, UtahBull 20, pp 84-85 Coniferæ of the Laramie flora......Bull 37, pp 14-16 Connecticut, boundary lines of.....Bull 13, p 68 Connecticut, building stone from, statistics of...., MR 1882, p 451; MR 1887, pp 513, 521; MR 1888, p 536; MR 1889-90, pp 374, 385; MR 1891, pp 457, 458, 464 Connecticut cedes territory to general government......Bull 13, pp 26, 66-70 Connecticut, cobalt deposit in MR 1883-84, p 544 Connecticut, fossils fromAnn 8, 11, p 854 Connecticut, geologic and paleontologic investigations inAnn 6, p 36; Ann 7, p 61; Ann 9, p 76; Ann 11, 1, p 59; Ann 12, 1, pp 62, 66, 121, 125 Connecticut, geological maps of, listed......Bull 7, pp 52, 53, 54 Connecticut, glacial investigations in Ann 3, pp 379, 380; Ann 7, p 157 Connecticut, iron and steel from, statistics of Ann 2, XXVIII; MR 1882, pp 120. 125, 129, 131, 133, 135; MR 1883-84, p 252; MR 1883-84, pp 270-271; MR 1885, pp 182, 188; MR 1886, pp 14, 17, 42; MR 1887, pp 11, 16; MR 1888, pp 14, 17; MR 1889-90, pp 10, 17, 24, 35; MR 1891, pp 12, 27 Connecticut, lime production of MR 1887, p 532; MR 1888, p 555 Connecticut; limestone from Fairfield county, analysis of......MR 1889-90, p 386 Connecticut, mineral springs of.....Bull 32, pp 25-26; MR 1883-84, p 980; MR 1885, p 537; MR 1886, p 716; MR 1887, p 683; MR 1888, p 626; MR 1889-90, pp 522, 526; MR 1891, p 604 Connecticut, minerals of, the useful MR 1882, pp 672-674; MR 1887, pp 714-716 Connecticut, nickel production of MR 1882, pp 401-402; MR 1883-84, p 539 Connecticut surveyed by cooperation of the state......Ann 10, I, pp 7, 88 Connecticut, topographic work inAnn 10, I, pp 86, 88, 89; Ann 11, 1, p 35; Ann 12, 1, p 25 Connecticut river, rock formations of......Bull 80, pp 26-27 Connecticut valley, structure of the Triassic formation of the Ann 7, pp 455-490 Connecticut valley and New Jersey, fossil fishes and plants of the Triassic Connecticut valley. See, also, Massachusetts. Contact metamorphism not marked about intrusive rocks of Mosquito range, Colorado......Mon XII, p 307 Contact phenomena in the Penokee district.... Mon XIX, pp 171-174, 184-185, 297-298 Contractions of substances due to cooling under pressureBull 92, pp 56-61 Cook (G. H.), sketch of the geology of the Cretaceous and Tertiary formations Cooling, sudden, the effect of, exhibited by glass and steel...... Bull 42, pp 98-131 Cooling under pressure, contractions due to......Bull 92, pp 56-61 Copiapite from California......Bull 61, pp 25-26 Ann 2, pp xxxi-xxxiv; Ann 3, pp 89-188; Mon v Copper, cupola smelting of, in Arizona MR 1883-84, pp 397-410 Copper industry of the United StatesMR 1882, pp 213-231; MR 1883-84, pp 322-343; MR 1885, pp 208-243 Copper minerals from Utah, notes on certain rare......Bull 55, pp 38-47 Copper ores and furnace products, the roasting ofMR 1882, pp 280-297



WABMAN.]

.

.

Copper production of the world MR 1883-84, pp 355-374; MR 1885, pp 228, 243; MR 1886, pp 128-139; MR 1887, pp 87-97; MR 1888, pp 73-77; MR 1891, pp 100-101
Copper slags, analyses of
Copper smeltingBull 26
Copper, statistics of MR 1882, pp 213-305; MR 1883-84, pp 322-410; MR 1885,
. pp 208–243; MR 1886, pp 109–139; MR 1887, pp 66–97; MR
1888, pp 43-77; MR 1889-90, pp 56-77; MR 1891, pp 81-102
Copper sulphide, solubility of
Copperas, statistics of
MR 1883-84, pp 952-953; MR 1886, pp 684-685 Coral, analyses ofBull 52, p 29; Bull 60, pp 162-164
Coral, coral rocks, coquina, etc., from Florida and other localitiesBull 60, pp 162–164 Coral reef soilsAnn 12, 1, pp 247–250
Corda (August Joseph), biographical sketch ofAnn 5, p 374
Corea, fossil plants of, literature of the
Corrasion, analysis and laws ofAnn 2, pp 157-158; Mon II, pp 231-233
Corrasion in the Grand canyon chasm Ann 2, pp 156-161; Mon II, pp 230-244
Corrasion. Sec, also, Degradation.
Correlation and comparison of lower CambrianAnn 10, 1, pp 595-597
Correlation essays published by the Geological Survey:
Archean and Algonkian, by C. R. Van HiseBull 86
Cambrian, by C. D. WalcottBull 81
Cretaceous, by C. A. WhiteBull 82
Devonian and Carboniferous, by H. S. WilliamsBull 80
Eocene, by W. B. Clark
Neocene, by W. H. Dall and G. D. Harris
Newark system, by I. C. Russell
Correlation, geologic, plan for discussion of, and work inAnn 10, I, pp 10-12,. 108-113; Bull 80, pp 7-9
Correlation of American strata with one another and with European sys-
tems
Correlation of eruptive with intrusive rocks
Correlation of formations of the Penokee district
Correlation of metamorphic rocks of the Coast ranges of California
pp 182–188
Correlation of the rock groups and unconformities of the lake Superior
regionAnn 7, pp 440-441; Ann 10, 1, pp 458-464
Correlation of transition bedsBull 15, pp 13-17
Correlation of western terranes with eastern series by means of fossil plants,
difficulties inBull 98, pp 109-110
Correlation; Paleozoic and Mesozoic types in Texas, mingling ofBull 77
Correlation, principles of, generalBull 85, pp 108-116 Correlation, principles of, illustrated by phenomeua of the lake Superior
region
Correlation, value of lithological and physical characters for purposes
ofAnn 7, pp 378-390; Bull 19, pp 11-12
Correlations, use of fossils in establishingAnn 7, pp 374-377
Correlations, use of unconformities in establishing Ann 7, pp 439-446
Correlations and classifications of Paleozoic formations in the Acadian prov-
inceBull 80, pp 226-257
Corundum, origin of, the gneiss dunyte contacts of Corundum hill, North
Carolina, in relation to theBull 42, pp 45-63
Corundum, statistics of MR 1882, pp 476-477; MR 1883-84, pp 714-719, 733-736;
MR 1885, pp 429–432; MR 1886, pp 585–586; MR 1887, p
553; MR 1888, p 577; MR 1889-90, p 457; MR 1891, p 555

÷

.

358 PUBLICATIONS OF THE U. S. GEOLOGICAL SURVEY. [BULL 100.]

.

.

۰.

. .

	Cosalite from La Plata county, ColoradoBull 20, pp 95-96
	Costa Rica, sketch of the geology ofBull 84, p 188
	Coutchiching series of rocks of the Rainy lake region Bull 86, pp 65-67, 162-167
	Crater lake, Oregon, special examination ofAnn 8, 1, pp 156-158
	Craters, basaltic, of the Bonneville basin
	Craters, basaltic, of the Uinkaret plateau Ann 2, pp 118, 121
	Craters of Mono valley, California Ann 8, 1, pp 372-389
	Crawfish as soil-makersAnn 12, I, pp 278-279
	Cretaceous; a correlation essay, by C. A. White
	Cretaceous; Aucella in California
	Cretaceous; Cephalopoda from the Cretaceous marls of New Jersey Mon XVIII,
	pp 243-283
	Cretaceous; Chico-tejon sories
•	Bull 15, pp 11–17; Bull 19, pp 14, 17
	Cretaceous; Chico-tejon series in Oregon and Washington, equivalents of
	theBull 51, pp 28-32
•	Cretaceous; Chico-tejon series of California, new fossil Mollusca from theBull
•	51, pp 11-27
	Cretaceous; Dakota group, the flora of the
	Cretaceous; Enclimatoceras ulrichi, description of
	Cretaceous formation in California
	Cretaceous formations in southwestern Kansas
	Cretaceous formations in Texas
	Cretaceous formations in the great Sioux reservation, DakotaBull 21, pp 11-12
	Cretaceous formations in the great Sloux Teservation, Dakota
	Cretaceous fossils from Alaska
	Cretaceous fossils from Arctic America
	Cretaceous fossils from California
	Cretaceous; fossils from Shasta and Chico-tejon groups in CaliforniaBull 15;
	Bull 19; Bull 51, pp 11–27 Brill 51, pp 11–27
	Cretaceous fossils from Vancouver island regionBull 51, pp 33-48
	Cretaceous; Gasteropoda from the marl beds of New Jersey Mon XVIII, pp 19-189
	Cretaceous; Laramie flora, types of theBull 37
	Cretaceous; Laramie formation, discussion of theBull 82, pp 145-153
	Cretaceous; Laramie group, historical review of opinion concerning theAnn 6,
	pp 406–433
	Cretaceous; Laramie group, nature and extent of the Ann 6, pp 433-436
	Cretaceous; Laramie group, recent collections of fossil plants from the Ann 6,
	pp 536–557
	Cretaceous; Laramie group, stratigraphy and correlation of theBull 82. pp 127,
	148; Bull 83, pp 111–134, 145–146
	Cretaceous; Laramie group, synopsis of the flora of the Ann 6, pp 399-557
	Cretaceous; Laramie Molluscan fauna, the relation of the, to that of the suc-
	ceeding fresh-water Eccene and other groupsBull 34
	Cretaceous; Laramie OstreidæAnn 4, pp 307-308
	Cretaceous; Laramie, Senonian, and Eocene plants, table of distribution of,
	and discussion thereofAnn 6, pp 443-536
	Cretaceous Molluscan fauna of the Puget groupBull 51, pp 49-63
	Cretaceous; nonmarine fossil Mollusca of North AmericaAnn 3, pp 411-486
	Cretaceous Ostreidæ of North America Ann 4, pp 290–308
	Cretaceous; Potomac beds, location and geology of the Ann 7, pp 546-547, 613-
	616, 636; Ann 12, 1, pp 421–424; Mon xv, pp 33–62; Bull 56, pp 38–39
	Cretaceous; Potomac formation, fossil wood and lignite of theBull 56
	Cretaceous; Potomac or younger Mesozoic flora
	Cretaceous; Potomac plants, geological affinities of the Mon xv, pp 333-348
	Cretaceous rocks containing bitumen deposits Ann 11, 1, p 597

•

,

•

Cretaceous rocks in northeastern IowaAnn 11, I, pp 304-308
.Cretaceous rocks in the Lassen peak district, CaliforniaAnn 8, 1, pp 407-411
Cretaceous rocks in the region of the Uinta mountainsAnn 9, pp 689-690
Cretaceous rocks of AlaskaBull 51, pp 64-70
Cretaceous rocks of Martha's vineyard Ann 7, pp 325-326
Cretaceous rocks of Texas
Cretaceous rocks of Texas, description of certain aberrant forms of the Chami-
dæ from theBull 4, pp 5-9
Cretaceous rocks of the Grand canyon districtAnn 2, pp 56-60, 65-66, 76-77;
Mon 11, pp 16, 31–34, 212–215
Cretaceous rocks, upper, of the Mississippi embaymentAnn 12, I, pp 419-424
Cretaceous strata in CaliforniaAnn 8, 11, pp 972-982; Bull 51, pp 11-14
Cretaceous system of the Plateau countryAnn 6, pp 138-140,
166–167, 177–178, 185–188
Cretaceous and Tertiary formations of New Jersey, sketch of the geology of
the
Cretaceous and Tertiary strata of the Tuscaloosa, Tombigbee, and Alabama
riversBull 43
Cretaceous, volcanic, and metamorphic rocks of northern California, general
distribution of theBull 33, pp 18–19
Cretaceous. See, also, Mesozoic.
Crinoidea of the United StatesBull 97, pp 21-29
Croffut (W. A.), administrative report for 1888-89 Ann 10, 1, p 189
Croffut (W. A.), administrative report for 1889-90Ann 11, I, pp 131-132
Croffut (W. A.), administrative report for 1890-91 Ann 12, I, pp 141-142
Croffut (W. A.), suggestions for the preparation of manuscript
this bulletin Cross (W.), an unusual occurrence of topazBull 20, pp 81–82
Cross (W.), lists of ores, minerals, and mineral substances of industrial impor-
tance in several of the states
Cross (W.), lustre exhibited by sanidine in certain rhyolitesBull 20, pp 75-80
Cross (W.), notes upon the Henry mountain rocks
Cross (W.), on hypersthene-andesite and on tryclinic pyroxene in augitic
rocks
Cross (W.), petrography of the Leadville region
Cross (W.) and Hillebrand (W. F.), contributions to the mineralogy of the
Rocky mountains
Cross (W.) and Hillebrand (W. F.), minerals from the basalt of Table moun-
tain, Golden, Colorado
Cross (W.) and Hillebrand (W. F.), minerals from the neighborhood of Pike's
peakBull 20, pp 40-73
Crust of the earth, elementary composition of theBull 78, pp 35-42
Crustacea; catalogue of American Paleozoic non-trilobitesBull 56, pp 149-177
Crustacea; catalogue of American Paleozoic TrilobitaBull 63, pp 79-148
Crustacea; description of species of the middle Cambrian of North AmericaBull
30, pp 146–148
Crustacea, Devonian, of the Eureka district
Crustacea of the fresh-water North American Jurassic
Crustaces of the Great basinBull 11, p 23
Crustacea of the higher Devonian of Ontario county, New York Bull 16, pp 20, 43-47
Crustacea of the Olenellus zone
Crustacea of the Wasatch group, description of species of the
Crustacea, Paleozoic, bibliography of, from 1698 to 1889, including a list of
North American species and a systematic arrangement of genera

North American species and a systematic arrangement of genera.....Bull 63 Crustacea; Protocaris, a new genus from the middle CambrianBull 10, pp 50-51 Crustacea. See, also, Trilobita.

360 PUBLICATIONS OF THE U.S. GEOLOGICAL SURVEY. (BULL DA

Cryolite from near Pike's peak, Colorado, occurrence, chemical composition, etc., ofBull 20, pp 41-49 pp 692-693; MR 1887, 659; MR 1889-90, p 473; MR 1891, p 147 Cryptogams, vascular, from the Carboniferous basins of southwestern Mis-Crystallization, development of, in the igneous rocks of Washoe, Nevada, etcBull 17 Crystallization in the granite of the lake Superior district Ann 10, 1, pp 356-358 I, pp 655-657 Crystallographic determinations of pachnolite from near Pike's peak. Colorado......Bull 20, pp 50-52 Crystallographic study of the thinolite of lake Lahontan......Bull 12 Crystals, cinnabar, from California......Bull 61. pp 11-22 Crystals of thinolite, sections ofBull 12, pp 17-19 Cuba, manganese production ofMR 1887, p 154; MR 1888, pp 137-139; MR 1889-90, p 130; MR 1891, pp 142-143 Gurrents as agents of littoral transportation Aun 5, pp 85-86; Mon 1, p 37 Curtis (J. S.), administrative report for 1884-85 Ann 6, p 71 Curtis (J. S.), mining geology of Eureka district, Nevada Ann 4, pp 221-251 Curtis (J. S.), quantitative determination of silver by means of microscope Ann 6, pp 323-352 Cyclic twisting......Bull 94, pp 33-39 Dacite from Washoe, Nevada, analysis ofBull 27, p 65 Bacites from Lassen's peak, California, analyses ofBull 9. p 16 Daggett (E.), analyses and calorific values of some Utah coals MR 1882, pp 76-81 Dakota, South, liebenerite from Rapid city, analysis ofBull 78, p 120 Dakota, South, sandstone from, tests of MR 1889-90, p 429 Dakotas, altitudes in the... Bull 5, pp 73-75; Bull 72, pp 195, 196, 201, 217-223; Bull 76 Dakotas; Archean formations of the northwestern states......Ann 5. pp 173-242 Dakotas, artesian wells in the, list ofAnn 11, 11, pp 288-270 Dakotas, boundary lines of, and formation of territory......Bull 13, pp 31, 121 MR 1889-90, pp 374, 429 Dakotas, Cambrian rocks of theBull 81, pp 214-216, 347-349 Dakotas; cassiterite from veins in the Black hills, analysis of MR 1888. p 153 Dakotas, cement production ofMR 1891. p 536 Dakotas, coal area and statistics of the MR 1882, p 49; MR 1883-84, pp 12, 38-39; MR 1885, pp 11, 26; MR 1886, pp 225, 230, 250-251; MR 1887, pp 169, 222; MR 1888, pp 169, 171, 240; MR 1889-90, pp 147, 234; MR 1891, 180, 275

Dakotas; columbite from the Etta tin mine, analysis of MR 1888, p 151 Dakotas, Cretaceous rocks of theBull 82, pp 145, 149, 158, 160, 166-179 Dakotas, fossils from the Ann 3, pp 427, 436, 448; Ann 6, pp 554, 555; Ann 8, 11, pp 902-904; Bull 37, pp 67, 76 Ann 4, p 24; Ann 5, pp 21-22, 27, 28-29, 50, 56; Ann 6, pp 33-34; Ann 7, pp 76-77, 79, 81, 112; Ann 8, 1, pp 143, 174; Ann 9, pp 72, 85, 86, 114; Ann 10, I, p 159; Ann 11, I, pp 75, 101, 102; Ann 12, I, p 119 Dakotas, geologic maps of the, listedBull 7, pp 114, 115, 116 Dakotas, glacial investigations in theAnn 3, pp 393-400; Ann 7, p 157 Dakotas; glacial lake Agassiz, the upper beaches and deltas of theBull 39 Dakotas, gold and silver from the, statistics of Ann 2, p 385; MR 1882, pp 172, 174, 176, 177, 178; MR 1883-84, pp 312, 313, 314, 315; MR 1885, pp 201, 203; MR 1886, pp 104, 105; MR 1887, pp 58, 59; MR 1888, pp 36, 37; MR 1889-90, p 49; MR 1891, pp 78, 79 MR 1889-90, pp 465, 466; MR 1891, pp 580, 582 Dakotas, lead from the, statistics of MR 1887, p 110; MR 1889-90, p 80 Dakotas; lignite from the Turtle mountains, analysis ofBull 27, p 74 Dakotas; lignites of the great Sioux reservation, a report on the region be-Dakotas, manganese ore from, analysis of......MR 1891, p 137 Dakotas, mica production of the......MR 1882, p 583; . MR 1883-84, pp 909-910; MR 1888, p 614 Dakotas, mineral springs of theBull 32, pp 159-161 Dakotas, Neocene beds of the.....Bull 84, pp 288-293 Dakotas; nickel industry in South Dakota......MR 1891, p 168 Dakotas; sandstone production of South Dakota.....MR 1891, pp 461, 463 Dakotas; tantalite from the Etta tin mine, analysis ofMR 1888, p 151 Dakotas; tin ore in the Black hills...... MR 1883-84, pp 602-613; MR 1885, p 370; MR 1886, p 214; MR 1887, pp 134-136; MR 1888, pp 144-156; MR 1889-90, p 120; MR 1891, p 164 Dakotas; triplite from the Black hillsBull 60, pp 135-136 Dall (W. H.), administrative report for 1884-85......Ann 6, pp 78-80 Dall (W. H.), administrative report for 1885-86Anu 7, pp 120-122 Dall (W. H.), administrative report for 1886-87.....Anu 8, 1, pp 181-184 Dall (W. H.), administrative report for 1887-88.....Ann 9, pp 123-127 Dall (W. H.), administrative report for 1889-90.....Ann 11, 1, pp 109-113 Dall (W. H.), administrative report for 1890-91.....Aun 12, 1, pp 115-118 Dall (W. H.), list of marine Mollusca.....Bull 24 Dall (W. H.), quoted on glaciation in Alaska......Ann 5, p 354 Dall (W. H.) and Harris (G. D.), Neocene of North America, a correlation essayBull 84 Dalles group of rocks of OregonBull 84, p 285 Damourite from Stoneham, Maine, description and analysis ofBull 9, p 11 Dana (E. S.), crystallographic study of the thinolite of lake Labortan.....Bull 12 Darton (N. H.), bibliography of North American geology for 1886.....Bull 44 Darton (N. H.), record of North American geology for 1887 to 1889......Bull 75 Darton (N. H.), record of North American geology for 1890......Bull 91 Darton (N. H.), record of North American geology for 1891......Bull 99 Darton (N. H), the relations of the traps of the Newark system in the New Jersey regionBull 67 Darwin (C. C.), administrative report for 1884-85.....Ann 6, pp 97-101 Darwin (C. C.), administrative report for 1885-86...... Ann 7, pp 138-143 Darwin (C. C.), administrative report for 1886-87 Ann 8, 1, pp 203-209 Darwin (C. C.), administrative report for 1887-88..... Ann 9, pp 145-151 Darwin (C. C.), administrative report for 1888-89 Ann 10, 1, pp 190-198 Darwin (C. C.), administrative report for 1889-90 Ann 11, 1, pp 137-140 Darwin (C. C.), administrative report for 1890-91 Ann 12, 1, pp 142-144 Davis (W. M.), structure of the Triassic formation of the Connecticut valleyAnn 7, pp 455-490 Dawson (Sir John William), biographical sketch of Ann 5, pp 377-378 Day (D. T), administrative report for 1886-87......Aun 8, 1, pp 195-201 Day (D. T.), administrative report for 1887-88 Ann 9, pp 134-140 Day (D. T.), administrative report for 1888-89 Anu 10, 1, pp 182-188 Day (D. T:), administrative report for 1889-90 Ann 11, 1, pp 130-131 Day (D. T.), administrative report for 1890-91 Ann 12, 1, pp 129-134 Day (D. T.), bromine, statistics of. MR 1883-84, pp 851-853; MR 1885, pp 486-487 MR 1883-84, pp 567-573; MR 1885, pp 357-360 Day (D. T.), cobalt, statistics of...... MR 1883-84, pp 544-549; MR 1885, pp 361-365 Day (D. T.), iodine, statistics of MR 1883-84, pp 854-858; MR 1885, pp 488-490 Day (D. T.), manganese, statistics of...MR 1882, pp 424-427; MR 1883-84, pp 550-566 Day (D. T.), mineral resources of the United States in 1886 MR 1886 Day (D. T.), mineral resources of the United States in 1887MR 1887 Day (D. T.), mineral resources of the United States in 1888MR 1888 Day (D. T.), mineral resources of the United States in 1889 and 1890 MR 1889-90 Day (D. T.), mineral resources of the United States in 1891MR 1891 Day (D. T.), phosphate rock, statistics of......MR 1883-84, pp 783-805; MR 1885, pp 445-455 Day (D. T.), sulphur, statistics of......MR 1883-84, pp 864-876 Day (D. T.), tungsten, statistics of MR 1882, pp 431-433; MR 1883-84, pp 574-575; MR 1885, p 366 Day (D. T.), zirconium, statistics of. MR 1883-84, p 661; MR 1885, pp 393-394 Day (W. C.), feldspar, statistics of MR 1885, p 523; MR 1886, p 701 Day (W. C.), sodium salts, statistics ofMR 1887, pp 651-658 pp 373-440; MR 1891, pp 456-471 Day (W. C.), structural materials, statistics of MR 1886, pp 517-580; MR 1887, pp 503–551; MR 1888, pp 516–575 Day (W. C.), sulphur, statistics of MR 1885, pp 494-500; MR 1886, pp 644-647; MR 1887, pp 604-610 Decay, subacrial, of rocks and origin of the red color of certain formations...Bull 52 pp 72-80, 209-227, 238-240, 369-372, 383-385 Decomposition of rocksBull 52 Decomposition of rocks near Comstock lode, Nevada......Ann 2, pp 295, 307-310 Decomposition of rocks of the Washoe district, Nevada Ann 2, pp 295-297; Mon 111, pp 72-80, 209-218, 369-372 WARMAN.]

Decomposition products from Comstock lode, Nevada, chemical analyses
of
Decomposition. See, also, Metamorphism.
Deep creek beds of Montana
Deformation of Newark strataBull 85, pp 78–100
Deformation of the geoid by loading and unloading
pp 376-377, 379-383; Bull 48
Deformation of the geoid by the removal, through evaporation, of the water
of lake Bonneville
Deformation. See, also, Diastrophism.
Deformations in the Mississippi valley
Degradation, cliffs due to Ann 5, pp 83-84, 112-115; Mon I, pp 34-35, 75-76
Degradation; corrasion of the Grand canyon of the Colorado Ann 2, pp 156-166
Degradation; drainage system of the Grand canyon district in relation to up-
lift
Degradation; erosion of the Grand canyon of the Colorado Mon 11, pp 230-260
Degradation; erosion of the Grand canyon of the Colorado in relation to
climate
Degradation; erosion of the Grand canyon of the Colorado in relation to
• volcanism
Degradation, glacial and post-glacial, on cape Ann, Massachusetts. Ann 9, pp 556-567
Degradation, glacial, of Mono basin, CaliforniaAnn 8, 1, pp 347-358
Degradation; glacial sculpture of mount Desert island, MeAun 8, 11, pp 1005-1009
Degradation of the piedmont region of California in relation to upliftAnn8, I,
pp 425–426 Degradation of the basin of the Colorado riverAnn 2, pp 57–68, 95–102;
Mon II, pp 61-77, 220-229
Degradation of the island of Oahu, Hawaiian islandsAnn 4, pp 212-216
Degradation; post-glacial erosion on Martha's vineyard
Degradation, pre-glacial, in the driftless area of the upper MississippiAnn 6,
pp 221-239 Degradation; rock scorings of the great ice invasionsAnn 7, pp 155-248
Degradation; sculpture of the Zuñi plateauAnn 6, pp 154–159, 189–190
Degradation; scurpture of the Zuni plateauAnn 3, pp 206-211; Ann 5, pp 75-89,
112-116; Mon I, pp 29-37; Mon XI, pp 88-89
Degradation; subaërial and littoral sculpture contrastedAun 2, pp 183-186
Degradation; subaërial decay of rocks and origin of the red color of certain for-
mations
Degradation, terraces due to Ann 5, pp 84–85, 115–120; Mon I, pp 35–37, 78–81, 129
Degradation. See, also, Drainage systems.
Delaware, altitudes in
Delaware, boundary lines of
Delaware, brick industry of
Delaware, building stone from, statistics of
Delaware, clay materials of
Delaware, Cretaceous deposits ofBull 82, pp 87-88
Delaware, Eocene deposits in
Delaware, feldspars from, analyses ofBull 55, pp 79-80
Delaware, gubbros and associated rocks inBull 59
Delaware, geologic and paleontologic investigations in
Delaware, granite production of
Delaware; iron and steel, statistics of
MR 1882, pp 120, 125, 133, 134, 135; MR 1886, p 18; MR 1887,
p 11; MR 1888, p 14; MR 1889-90, p 12; MR 1891, p 61
Delaware, metallic paint production ofMR 1891, p 597

.

.

.

•

364 PUBLICATIONS OF THE U.S. GEOLOGICAL SURVEY. INCL. MA.

Delaware, minerals of, the useful MR 1992, pp 674-675; MR 1887, pp 718-719 Deltas and beaches of the glacial lake Agassiz......Bull 39 Deltas, formation of Ann 5, pp 104-108; Mon 1, pp 65-70; Mon XI, 96-99 Dendritie tofa of Mono valley, CaliforniaAnn & I, pp 311-315 Density and electrical resistance, relation between, when varying with the Denudation, elevation and, of the ontire mountain and plateau region of the Jenudation, the great, in the Grand canyon district......Ann 2, pp 95-103; Mon II. pp 61-77, 220-222, 250-260 Denndation. See, also, Degradation. Deposition, conditions of, in the Newark area.......Bull 85, pp 45-53 Deposition; conditions of sedimentation in Bonneville basin.....Ann 2, pp 176–180 Deposition; experiments in the precipitation of fine sediments... Mon 1, pp 205-208; Bull 36; Bull 60, pp 139-145 Deposition; genetic classification of glacial drift and associated deposits.....Ann 3, pp 296-309 Deposition, glacial, of Mono basin Ann 8, 1, pp 358-368 Deposition in lakes...... Ann 2; p 174 Ann 5, pp 90-99; Mon 1, pp 46-59, 65-72, 135-166; Mon XI, pp 90-98 Deposition, long era of, from Carboniferous to Tertiary, in the Grand canyon Deposition of perezonal formations......Bull 84, pp 98-99 Mon 1, pp 208-209; Mon XI, pp 223-230 Deposition of sand in dunes...... Ann 5, pp 99-100; Ann 9, pp 574-575; Mon I, pp 59-60; Mon XI, pp 153-156 Deposition of travertine and sinter by vegetation of hot springs...Ann 9, pp 619-676 Deposition of tufa in lake Mono, California......Ann 8, 1, pp 289-290, 297, 311-315 Deposition of tufas in lake Lahontan......Ann 3, pp 212-221; Mon XI, pp 188-222; Bull 12, pp 10-14 Deposition of tufas in lake Bonneville.....Ann 2, pp 190-191; Mon I, pp 167-169 Deposition; petroleum and natural gas, accumulation of......Ann 8, 11, pp 507-517; Ann 11, 1, pp 654-661 Deposition; phosphatic deposits, origin of. Bull 46, pp 12-15, 40-41, 44, 50-52, 69, 86-90 Deposition; quicksilver ores, origin of.....Ann 8, 11, p 985; Mon X111, pp 55, 438, 445 Deposition; relation of characters of sediments to characters of marine faunas......Bull 3 Deposition; spits on shore of Nantucket island, origin of....Bull 53, pp 12-15, 49-54 Deposition, terraces due to Ann 5, pp 90-99, 119-120; Mon 1, pp 55-57, 65-71, 81-83, 153-166 Descloizite (1) from Beaverhead county, Montana, description and analysis ofBull 60, pp 130-131 Descloizites, three, from new localities, analyses of......Bull 64, pp 24-28

7

Desert, mount, Maine, geology of Ann 8, 11, pp 987-1061
Desiccation, freshening of lakes by Ann 2, pp 177-180; Antr3, pp 224-230;
Mon I, pp 208-209, 229, 258; Mon XI, pp 224-230
Desiccation products of Lahontan basinAnn 3, pp 224-230; Mon XI, p 223
Desiccation products of Sevier lake, Utah
Detrital rocks of the Keweenaw series
Devil's head mountain, Colorado, notes upon the occurrence of topaz atBull 20,
pp 73-74
Devonian age, fishes of the
Devonian fauna of Nevada, New York, falls of Ohio, and Iowa, a summary of the
Devonian fauna of the Eureka district, Nevada
Devonian faunas, the higher, of Ontario county, New YorkBull 16
Devonian; fossil faunas of the upper Devonian in New York and Pennsyl-
vaniaBull 3
Devonian fossils of the Eureka district, Nevada
Devonian fossils of the Eureka district, Nevada, systematic list of the Mon xx,
pp 325-330
Devonian; nonmarine fossil Mollusca of North America Ann 3, pp 411-486
Devonian rocks containing bitumen depositsAnn 11, I, pp 599-600, 634-638
Devonian rocks in northeastern Iowa
Devonian rocks in the upper Missouri regionAnn 6, p 51
Devonian rocks of the Eureka district, Nevada
Devonian, the upper, Genesee section, New York, fossil faunas ofBull 41
Devonian; Uinta sandstone in northwestern Colorado
Devonian and Carboniferous—a correlation essay, by H. S. WilliamsBull 80
Devonian and Carboniferous formations of the Eureka district, NevadaMon xx,
pp 63-98
Devonian. See, also, Paleozoic.
Devonian. See, also, Paleozoic. Diabase agglomerate in relation to greenstone schist, Marquette region, Mich-
Devonian. See, also, Paleozoic. Diabase agglomerate in relation to greenstone schist, Marquette region, Mich- igan
Devonian. See, also, Paleozoic. Diabase agglomerate in relation to greenstone schist, Marquette region, Mich- igan
Devonian. See, also, Paleozoic. Diabase agglomerate in relation to greenstone schist, Marquette region, Mich- igan
Devonian. See, also, Paleozoic. Diabase agglomerate in relation to greenstone schist, Marquette region, Mich- iganBull 62, pp 185-191 Diabase, enstatite-bearing, from Colorado, describedBull 1, p 35 Diabase from the Keweenaw series describedMon v, pp 37-50, 61-68 Diabase from the Marquette region, Michigan, describedBull 62,
Devonian. See, also, Paleozoic. Diabase agglomerate in relation to greenstone schist, Marquette region, Mich- iganBull 62, pp 185-191 Diabase, enstatite-bearing, from Colorado, describedBull 2, pp 185-191 Diabase from the Keweenaw series describedMon v, pp 37-50, 61-68 Diabase from the Marquette region, Michigan, describedBull 62, pp 138-145, 168-170, 183
Devonian. See, also, Paleozoic. Diabase agglomerate in relation to greenstone schist, Marquette region, Mich- iganBull 62, pp 185-191 Diabase, enstatite-bearing, from Colorado, describedBull 2, pp 185-191 Diabase from the Keweenaw series describedMon v, pp 37-50, 61-68 Diabase from the Marquette region, Michigan, describedBull 62, pp 138-145, 168-170, 183 Diabase from the Washoe district, Nevada, describedMon III, pp 48-53, 112-116, 197-199, 381
Devonian. See, also, Paleozoic. Diabase agglomerate in relation to greenstone schist, Marquette region, Mich- iganBull 62, pp 185-191 Diabase, enstatite-bearing, from Colorado, describedBull 62, pp 185-191 Diabase from the Keweenaw series describedMon v, pp 37-50, 61-68 Diabase from the Marquette region, Michigan, describedBull 62, pp 138-145, 168-170, 183 Diabase from the Washoe district, Nevada, describedMon III, pp 48-53, 112-116, 197-199, 381 Diabase, occurrence of, in the traps of New JerseyBull 67
Devonian. See, also, Paleozoic. Diabase agglomerate in relation to greenstone schist, Marquette region, Mich- igan
Devonian. See, also, Paleozoic. Diabase agglomerate in relation to greenstone schist, Marquette region, Mich- igan
Devonian. See, also, Paleozoic. Diabase agglomerate in relation to greenstone schist, Marquette region, Mich- igan
Devonian. See, also, Paleozoic. Diabase agglomerate in relation to greenstone schist, Marquette region, Mich- igan
Devonian. See, also, Paleozoic. Diabase agglomerate in relation to greenstone schist, Marquette region, Mich- igan
Devonian. See, also, Paleozoic. Diabase agglomerate in relation to greenstone schist, Marquette region, Mich- igan
Devonian. See, also, Paleozoic. Diabase agglomerate in relation to greenstone schist, Marquette region, Mich- igan
Devonian. See, also, Paleozoic. Diabase agglomerate in relation to greenstone schist, Marquette region, Mich- igan
Devonian. See, also, Paleozoic. Diabase agglomerate in relation to greenstone schist, Marquette region, Mich- igan
Devonian. See, also, Paleozoic. Diabase agglomerate in relation to greenstone schist, Marquette region, Mich- igan
Devonian. See, also, Paleozoic. Diabase agglomerate in relation to greenstone schist, Marquette region, Mich- igan
Devonian. See, also, Paleozoic. Diabase agglomerate in relation to greenstone schist, Marquette region, Mich- igan
Devonian. See, also, Paleozoic. Diabase agglomerate in relation to greenstone schist, Marquette region, Mich- igan
Devonian. See, also, Paleozoic. Diabase agglomerate in relation to greenstone schist, Marquette region, Mich- igan
Devonian. See, also, Paleozoic. Diabase agglomerate in relation to greenstone schist, Marquette region, Mich- igan

•

.

•

	Diastrophism; deformation of the geold by loading and unloading
	Diastrophism; deformation of the geoid by the removal, through evaporation,
	of the water of lake Bonneville
	Diastrophism; dislocation of the Vineyard series, Mass
	Diastrophism; earthquakes in California in 1889Bull 68
•	Diastrophism; elevation and subsidence inferred from Cenozoic and Mesozoic
	rocks of AlabamaBull 43, pp 136-138
	Diastrophism; fault scarps and fault terraces
	Disstrophism; flow of solids, or the behavior of solids under high pressure Bull 55,
	.pp 67-75; Bull 64, pp 38-39; Bull 73
	Diastrophism in relation to volcanism in the Sierra nevada Ann 8, 1, pp 428-430
	Diastrophism in the eastern portion of the Uinta rangeAnn 9, pp 691-705
	Disstrophism in the Newark areasBull 85, pp 78-100 Disstrophism; mechanical origin of the Triassic monocline in Connecti-
	cut
	Diastrophiem; mountain building, nature of the process of Ann 6, pp 195-197
	Disstrophism; movements which resulted in the elevation of Mosquito range,
	Colorado
	Diastrophism; origin of the Laboutan basin
	Diastrophism; orogeny of the Eureka district, Nevada Mon xx, pp 10-30, 209-217
	Diastrophism; post-glacial uplift of Nantucket islandBull 53, pp 44-49
	Diastrophism; post-Labortan faults and flexures
	Diastrophism, post-Quaternary, in Mono basinAnn 8, 1, pp 389-390
	Diastrophism; Rocky mountains, origin of the structure of the Mon XII, pp 24-27.
,	Diastrophism; subsidence of the Grand canyon district
	Diastrophism; subsidence on the coast of Nantucket island, evidence of Bull 53,
	pp 28–30, 48
	Disstrophism; the Charleston earthquakeAnn 9, pp 209-528
	Diastrophism; the form and position of the sea levelBull 48
	Diastrophism; theory of faults of the Comstock lode
	Mon III, pp 156-187, 377-378
	Diastrophism; uplifts in the Grand canyon districtAnn 6, pp 158–160, 189–198; Mon 11, pp f9–77, 120–121, 191–192, 216–218
	Dicotyledons of the Dakota group
•	Dicotyledons of the Laranie flora
	Differentiation of lavas
	Dikes associated with iron ore in the Penokee district
	pp 271-275, 276-279
	Dikes in walls of the Grand canyon of the Colorado
	Dikes, intrusive, in the Eureka district, Novada
	Dikes of mount Desert island, Maine Ann 8, 11, pp 1052-1057
	Dikes of the cape Ann district, MassachusettsAnn 9, pp 579-583, 589-596
	Dikes in the lake Superior region
	Diller (J. S.), a late volcanic eruption in northern California and its peculiar
	lavaBull 79
	Diller (J. S.), administrative report for 1886-87Ann 8, 1, pp 193-194
	Diller (J. S.), administrative report for 1887-88 Ann 9, pp 98-100
	Diller (J. S.), administrative report for 1888-89Ann 10, 1, pp 144-147
	Diller (J. S.), administrative report for 1889-90Ann 11, 1, pp 90-94
•	Diller (J. S.), administrative report for 1890-91Ann 12, I, pp 100-103 Diller (J. S.), geology of Lasson peak district
	Diller (J. S.), geology of Lassen peak district
	Diller (J. S.), notes on the geology of northern CantorniaBull 35 Diller (J. S.), peridotite of Elliott county, KentuckyBull 38
	Diller (J. S.), perdotte of Emoti county, KentuckyBull 42, pp 39-44
	Arter (a.e.) and other (r) and area that the secretor Part 10 hb or 12

Diller (J. S.) and Whitfield (J. E.), dumortierite from Harlem, New York, and Clip, Arizona......Bull 64, pp 31-33 Dinocerata, an extinct order of gigantic mammals Ann 5, pp 243-302; Mon x Dinocerata, bibliography of the......Mon x, pp 225-237 Dinocerata, description of genera of the....., Ann 5, pp 255-301; Mon x, pp 11-164 Dinocerata; restoration of Dinoceras and Tinoceras......Ann 5, p 302; Mon x, pp 165-168 Dinocerata, synopsis of genera and species of the suborder..... Mon x, pp 193-223 Diorite from the Marquette region, Michigan, described.....Bull 62, pp 181-183, 198 93-108, 150, 192-196 Diorite, inclusion in, from near Peekskill, New York, analysis of......Bull 60, p 158 Diorite, relation of, to gabbro near Baltimore, Maryland......Bull 28; pp 34-49 Diphenylamine, compressibility and thermal expansion ofBull 92, p 34 Disintegration resulting in soils......Anu 12, I, pp 250-268 Dismal swamp, description of (geology, topography, animal life, method of draining, healthfulness, etc.), and fresh-water morasses of United Displacements in the Great basin, data concerningAnn 4, pp 451-453 Displacements in the Plateau country are monoclines Ann 6, p 118 Displacements of the middle Atlantic coastal plain and piedmont region Ann 7, pp 616-634 pp 24-28, 274-283 Displacements. See, also, Diastrophism; Faults. Distillations, quantitative, an account of a convenient form of apparatus for, with a method for the separation and estimation of boric acidBull 42, **DD 64-72** Distribution of the Dakota group of fossil plants, table of Mon XVII, pp 222-225 Distribution, the geographical, of fossil plants. Ann 8, 11, pp 663-960 District of Columbia, altitudes in theBull 5, p 77; Bull 76 District of Columbia, clay and brick industry of theMR 1883-84, p 696; MR 1887, pp 535, 537; MR 1888, p 558; MR 1891, p 504 District of Columbia, Cretaceous deposits of theBull 82, p 89 District of Columbia, geologic investigations in the...... Ann 5, p 41; Ann 7, p 109; Ann 8, 1, pp 166-167; Ann 9, p 102; Ann 10, pp 150-152; Ann 11, 1, pp 65, 68 District of Columbia, iron and steel from the, statistics of......MR 1882. pp 120, 125, 133, 134, 135; MR 1886, p 18 Ann 6, pp 16, 30; Ann 7, p 109; Ann 8, 1, p 100 Dolerite of the Newark system, description and analyses of......Bull 85, pp 66-77 Dolomite from Tuckahoe, New York, analysis of......Bull 60, p 159 Dolomite and residual clay from Morrisville, Alabama, analyses of..... Bull 60, p 159 Dolomite marble from Cockeysville, Maryland, analysis of......Bull 60, p 159 Dolomite of the Mosquito range, ColoradoMon XII, pp 60, 63-66, 278-281 Donner lake reservoir sites and canal line.....Ann 11, II, pp 173-174, 182 Douglas (J.), jr., the cupola smelting of copper in Arizona...MR 1883-84, pp 397-410 368 PUBLICATIONS OF THE U. S. GEOLOGICAL SURVEY. [BULL. 100.

Douglas (J.), jr., the metallurgy of copper......MR 1882, pp 257-280 Drainage basins, classification of Ann 7, pp 558-562; Ann 12, 11, pp 232-234 Drainage districts of the arid region of the United States, map showing Drainage features of the driftless areaAun 6, pp 217-218 Drainage in Washington territory, changes in the, due to glaciationBull 40 Drainage of Green river basin in relation to mountain structure ... Ann 9, pp 703-712 Drainage; rivers, origin and persistence of Ann 2, pp 60-61; Mon 11, pp 72, 219 Drainage system of the district about the head of Chesapeake bayAnn 7, pp 550-551, 553-558 pp 72-74, 187-188, 192-196, 218-220 Drainage system of the Kaibab plateauABn 2, pp 134-135, 138-140; Mon 11, pp 192-198 Drainage. See, also, Degradation; Irrigation; Physiography. Drift deposits of cape Ann, Massachusetts.....Ann 9, p 546 Drift of northeastern United States, map of the Ann 6, pp 204-205 Drift sheets in northeastern Iowa and in Indiana...... Ann 11, J. pp 472-542, 639-641 Drift. See, also, Glacial; Pleistocene. Driftless area of the upper Mississippi valleyAnn 6, pp 199-322 Driftless region of the upper Mississippi and environs, geological map of the Ann 6, pp 220-221 Dudley (W. L.), iridium, statistics ofMR 1883-84, pp 581-591 Dumortierite from New York and Arizona..... Bull 60, pp 133-135; Bull 64, pp 31-33 Dunes, sand, of cape Ann district, Massachusetis......Ann 9, pp 574-575 Dunyte of North Carolina, occurrence, analyses, etc., of the Bull 42, pp 45-63 Dutton (C. E.), administrative report for 1879-80 Ann 1, pp 28-31 Dutton (C. E.), administrative report for 1880-81 Ann 2, pp 5-10 Dutton (C. E.), administrative report for 1882-83Ann 4, pp 22-23 Dutton (C. E.), administrative report for 1883-84Ann 5, pp 42-43 Dutton (C. E.), administrative report for 1884-85Aun 6, pp 59-62 Dutton (C. E.), administrative report for 1885-86...... Ann 7, pp 97-103 Dutton (C. E.), administrative report for 1886-87 Ann 8, 1, pp 156-165 Dutton (C. E.), administrative report for 1887-88..... Ann 9, pp 96-98 Dutton (C. E.), Hawaiian volcanoesAnn 4, pp 75-219 Dutton (C. E.), mount Taylor and the Zufii plateau Ann 6, pp 105-198 Dutton (C. E.), physical geology of the Grand canyon district..... Ahn 2, pp 47-166 Dutton (C. E.), report on hydrographic and engineering branches of irrigation survey during 1888-89..... Ann 10, pp 2, 65-77 Dutton (C. E.), the Charleston earthquake......Ann 9, pp 203-528 Dynamic action, new rock structures produced byBull 62, pp 206-208 Dynamic geology. See Degradation; Deposition; Diastrophism; Metamorphism; Volcanism. Dynamic metamorphism in eruptive rocks......Bull 62 Dynamic movements in the Leadville district, Colorado Ann 2, pp 211-214, 277 Eakins (L.G.), new analyses of astrophyllite and techeffkinite.....Bull 90, pp 41-44 akins (L.G.), seven new meteoritesBull 78, pp 91-97

WARMAN.]

Eakins (L.G.), triplite from the Black hills, DakotaBull 60, pp 135-136 Eakins (L. G.), two new meteorites, description and analyses of Bull 90, pp 45-46 Eakins (L.G.), two sulphantimonites from Colorado......Bull 60, pp 115-117 Eakins (L.G.), xanthitane from North Carolina......Bull 60, p 135 Earth, crust of the, elementary composition of theBull 78, pp 35-42 Earth, rigidity of the, considerations concerning the, derived from a study of Earthquake, the Charleston, of August 31, 1886.....Ann 9, pp 203-528 Earthquake waves, nature and mechanism ofAnn 9, pp 400-409 Earthquakes in California in 1889Bull 68 Earthquakes in California in 1890 and 1891Bull 95 Earths, residuary, character and constitution of Ann 6, pp 239-251 Earthworms, action of, in producing soilsAun 12, 1, pp 274-276 East Indies, tin production of theMR 1883-84, pp 621-622; MR 1885, p 377; MR 1888, p 215; MR 1889-90, p 121 Eastern sandstone, junction between the and the Keweenaw series of lake Superior......Bull 23 Echinodermata, description of species of, from the middle Cambrian of North Echinodermata from the Carboniferous of the Eureka district... Mon VIII, pp 212-213 pp 25, 63 Echinodermata of the Olenellus zoneAnn 10, 1, p 607 Eckart (W. R.), notes on mechanical appliances used in mining and milling on the ('omstock lode Ann 1, pp 50-52 Educational series of rocks and bulletin to accompany the same, progress of the preparation of the Ann 12, I, pp 102-103 Efflorescence on sandstone from Cliff creek, Colorado, analysis of Bull 60, p 170 Egypt, fossil plants of, literature of theAnn 8, 11, pp 800-802 Egypt, petroloum fields and wells ofMR 1886, pp 478-480 Eldridge (G. H.), administrative report for 1-500-91Ann 12, 1, pp 82–84 Electric peak and Sepulchre mountain, Yellowstone national park, the erup-Electric (thermo-) measurement of high temperaturesBull 54 Electrical activity of ore bodies Ann 2, pp 320-324; Mon 111, pp 309-367, 400-404 Electrical and magnetic properties of the iron carburets......Bull 14 Electrical conductivity and resistance, measurement ofBull 14, pp 36-38 Electrical conductivity of mercury, the effect of pressure on the...Bull 92, pp 68-77 Electrical pyrometers, calibration of......Bull 54, pp 84-125, 165-238 Electrical resistance and density, relation between, when varying with the temper of steelBull 27, pp 30-50 Electrical resistance, strain, temper, and viscosity......Bull 94, pp 31-33 Electrolysis in the metallurgy of copper, lead, zinc, and other metals..... MR 1882, pp 627-658 Electrolysis of their silver salts, the indirect estimation of chlorine, bromine, and iodine by the, with experiments on the convertibility of the silver salts by the action of alkaline haloids.....Bull 42, pp 89-93 Bull. 100-24

Electro-thermal measurement of high temperatures......Ann 4, pp 53-59; Bull 54 Elevation and subsidence in cape Ann, Massachusetts, district, evidences of Elevation and subsidence in the Dismal swamp district.....Ann 10, 1, pp 328-332 Elevation and subsidence inferred from Cenozoic and Mesozoic rocks of Alabama.....Bull 43, pp 136-138 Elevation of mount Desert island during and after the glacial period Ann 8, 11, pp 1009-1034 Elevation of the northern sierras of CaliforniaAnn 8, 1, pp 426-432 Elevation of the surface of the Bonneville basin by expansion due to change Elevation. See, also, Altitudes; Diastrophism. Elevations in the Dominion of CanadaBull 6 Elevations in the United States, dictionary ofBull 5; Bull 76 Elk mountains, Archean and Algonkian rocks of the......Bull 86, p 317 Elpasolite, a new mineral from El Paso county, Colo., description of Bull 20, p 57 Ann 3, pp 206-208; Mon 1, pp 36, 46-58, 78-86; Mon XI, pp 88-89 Embudo gauging station, New Mexico, results of measurements at......Ann 12, pp 257-258 Emeralds. See, also, Precious stones. pp 714-720; MR 1885, pp 429-432; MR 1886, pp 585-586; MR 1887, pp 553-554; MR 1888, pp 577-578; MR 1889-90, p 457; MR 1891, 555-55€ Emmons (E.), reprint of descriptions by, of flora from the Mesozoic of North Carolina Mon vi, pp 97-128 Emmons (S. F.), administrative report for 1879-80..... Ann 1, pp 16-2: Emmons (S. F.), administrative report for 1880-81......Ann 2, pp 18-21 Emmons (S. F.), administrative report for 1881-82..... Ann 3, pp 22-24 Emmons (S. F.), administrative report for 1882-83...... Ann 1, pp 34-39 Emmons (S. F.), administrative report for 1883-84.....Ann 5. pp 43-47 Emmons (S. F.), administrative report for 1884-85.....Ann 6, pp 62-67 Emmons (S. F.), administrative report for 1885-86.....Ann 7, pp 91-9: Emmons (S. F.), administrative report for 1887-88..... Ann 9, pp 87-9; Emmons (S. F.), administrative report for 1888-89..... Ann 10, 1, pp 137-140 Emmons (S. F.), administrative report for 1889-90.....Ann 11, 1, pp 87-81 Emmons (S. F.), administrative report for 1890-91..... Aun 12, 1, pp 96-9 Emmons (S. F.), geological sketch of Buffalo peaks, Colorado Bull 1, pp 11-1' Emmons (S. F.), geology and mining industry of Leadville, Colorado Ann 2 pp 201–290; Mon XII and atla-Emmons (S. F.), quoted on the glaciors of mount Rainier.....Ann 5, pp 335-33: Emmons (S. F.), report of Tenth Census work Ann 1, pp 60-6 Engineering operations for irrigation purposesAnn 10, 11 pp 37, 45-18, 78-108; Ann 11, 11, pp 111-20 England. See Great Britain. Engraving and printing, a division of, organized in the Geological Survey An: 12, r, p 13 Enlargements of mineral fragments in certain detrital rocks of the northwestern states......Ann 5, pp 218-24 Enlargements, secondary, of mineral fragments in certain rocks......Bull Enstatite-bearing diabase from Colorado described. Bull 1, p 3 Eccens, bibliography of works relating to theBull 83, pp 148-15



Eccene; Brandon formation of Vermont, Pennsylvania, and Georgia. . Bull 83, pp 90-94

-

Eccene; Cephalopoda from the marls of New Jersey Mon XVIII, pp 284-288 Eocene; Chico-tejou series Ann 6, pp 68-70, 73; Bull 15, pp 11-17; Bull 19, pp 14, 17 Eocene; Chico-tejon series in Oregon and Washington, equivalents of the Bull 51, pp 28-32 Eocene; Chico-tejon series of California, description of fossils from theBull 51, pp 11-27 Eocene, Dinocerata from the......Ann 5, pp 249-302; Mon x Eocene formations of America, correlation of the......Bull 83 'Eocene; fossil butterflies of Florissant, Colorado......Ann 8, 1, pp 439-470 Eocene in Dakota......Bull 21 Eccene in Lasson peak district, California......Ann 8, pp 413-422 Eocene in northwestern Colorado Ann 9, pp 690–691 Eocene in Texas......Bull 45, pp 84-86 Eccene in the Grand canyon district Ann 2, pp 74-76; Mon 11, pp 16, 27-31 Eocene island of Florida.....Bull 84, pp 181-182 Eccene; Laramie group of strata partly Cretaceous, partly Eccene.....Bull 82, pp 127, 148; Bull 83, pp 132-134 Eocene; Laramie. See, also, Cretaceous; Laramie. Eocene, marine, fresh-water Miocene, and other fossil Mollusca of western North America......Bull 18 Eocene Molluscan fauna of the Puget group......Bull 51, pp 49-63 Eocene; nonmarine fossil Mollusca of North America......Aun 3, pp 411-486 Eocene of Florida.....Bull 84, pp 101-105 Eocene of Martha's vineyard......Ann 7, pp 326-328 Eccene of the United States, historical sketch of the literature of the Bull 83, pp 17-37, 96-100, 112-131 Eccone; Oligocene, inapplicable of, in American nomenclature......Bull 83, pp 16, 89 Eocene; phosphate deposits of South Carolina......Bull 46 Eocene, Senonian, and Laramie plants, table of distribution of, and discussion thereof.....Ann 6, pp 443-536 Eocene; Téjon group of deposits in California, Oregon, and Washington..... Bull 83, pp 100-106 Eccene, the succeeding fresh-water, and other groups, the relation of the Laramie Molluscan fauna to that of......Bull 34 Eocene. See, also, Tertiary. . Eparchean proposed as a name for a system of rocks between the Archean and Epeirogeny. See Diastrophism.

Epidiorite from the Marquette region, Michigan.....Bull 62, p 145 Epidote a product of mineralogical metamorphism......Bull 62, p 211 Bull 28, pp 31-32; Bull 59, p 35; Bull 62, pp 108, 211

372 PUBLICATIONS OF THE U. S. GEOLOGICAL SURVEY. (BULL. 100.

Epidote not formed at the expense of feldspar......Mon III, pp 76, 216 Epidotization a kind of mineralogical metamorphism......Bull 62, p 56 Equilibrium, chemical, of solids, in its relation to pressure and to temperature...Bull 94, pp 109-135 Equisetinese from the Carboniferous basins of southwestern Missouri......Bull 98, pp 17-43 Equus beds of Nebraska.....Bull 84, pp 298-299 Equus beds and fauna, the age of the Mon 1, pp 393-402; Bull 84, pp 283-285 Erosion and deposition, glacialAnn 8, 1, pp 355-369 Erosion, atmospheric...... Ann 5, pp 75-76 Erosion by solution.....Bull 84, pp 88-89 Erosion, elevation and, of the entire mountain and plateau region of the West in Tertiary time...... Ann 6, pp 189-191 Erosion in the driftless area of the upper MississippiAun 6, pp 221-239 Erosion, post-glacial, of Martha's vineyardAun 7, pp 347-351 Erosion, rate of progress of Ann 4, p 215 95-103; Mon 11, pp 61-77, 220-222, 250-260 Erosion, the tripartite, of the Great plains......Bull 57, pp 47-48 Erosion, transportation, and deposition, littoral... Mon I, pp 29-60; Mon XI, pp 87-99 Erosion. See, also, Degradation. Eruptive rocks, especially those of California, origin of the ... Mon XIII, pp 164-175, 459 Ernptive rocks of Electric peak and Sepulchre mountain, Yellowstone national park Ann 12, 1, pp 569-664 Eruptive rocks of the Mosquito range, Colorado...Mon XII, pp 74-89, 292-313, 322-354 Eruptive rocks. See, also, Igneous rocks. Española valley, New Mexico, irrigation in theAun 12, 11, pp 258-261 Ether, compressibility and thermal expansion ofBull 92, pp 28-30 Ettingshausen (Constantin, Freiherr von), biographical sketch of. Ann 5, pp 380-381 Eureka district, Nevada, description and history of the Ann 1, pp 32-35, 38; Ann 2, pp 21-34; Mon VII, pp 1-4 Eureka district, Nevada, geological map of theAnn 3, pp 240-241; Mon xx, atlas sheet iv Eureka district, Nevada, geology of the Ann 1, p 70; Ann 2, pp xviii-xx; Ann 3, pp 237-290; Mon xx and atlas Eureka district, Nevada, mining geology of the Ann 4, pp 221-251; Mon VII Europe, Cambrian rocks of, compared with those of America.... Bull 81, pp 373-377 Europe, continent of, during the deposition of the sediment now forming the Olencllus zone Ann 10, 1, pp 562–564 Europe, fossil plants of, literature of the...... Ann 8, 11, pp 672-785 Europe, lower Cambrian of, literature of the..... Ann 10, 1, pp 545-546, 577-581 Europe, quicksilver deposits of.....Ann 8, 11, pp 965-966; Mon X111, pp 27-43 Europe. See, also, the various countries thereof.

WARMAN.]

į

INDEX.

Defaultie substances in polation to call measures Dull 66 = 97
Entectic substances in relation to rock maginasBull 66, p 27
Evaporation measurements
Everglades of Florida
Expansion, thermal, of certain rocks, preliminary note on the coefficients ofBull
78, pp 109–118
Fallacies, popular, regarding precious metal ore depositsAun 4, pp 253-271
Fault and monocline at Nutria, New MexicoAnn 6, pp 142-145
Fault at margin of Eastern sandstone, lake Superior districtAnu 3, pp 152-155
Fault basins in western United States
Fault between Keweenaw series and Eastern sandstoneBull 23
Fault, throw, hade, strike, etc., defined
Faulting and uplifting of the Sierras, relation of, to volcanic phenomenaAnn
8, 1, pp 426–430
Faulting in the Connecticut valleyAnn 7, pp 469-477, 481-490
Faulting in the Great basin
Faulting of the Sierra nevada, age of theBull 33, pp 15-16
Faulting, structural results of, on the Comstock lode, a discussion of the
principles involved
Faulting. See, also, Diastrophism.
Faults and faulting, topography in the Great basin due to Ann 4, pp 443-450
Faults and flexures of the Penokee district
Faults and folds of the Grand canyon district Anu 2, pp 117-118, 124-126, 132-133;
. Моп 11, рр 13, 19–22, 93–94, 112–117, 122–
123, 162–163, 177, 183–186, 191–192, 205, 228
Faults and folds of the Mosquite range region, Colorado Ann 2, pp 213-214,
244-252, 265-268; Mon XII, pp 284-292
Faults and undulations of the Tertiary and Cretaceous strata of AlabamaBull
48. 117-132
Faults, classification of
Faults in the copper district of lake Superior
219, 258–259, 361–365, 416–417
Faults in the Eureka mining district, Nevada Ann 3, pp 288-289; Mon VII,
pp 20, 24-35, 38-40, 46-50, 170, 180-183; Mon xx, pp 14-19, 100-101, 159-160, 210-217
Faults in the lake Lahontan basinMon x1, pp 163-166, 275-283
Faults of Kilauea, Hawaiian islandsAnn 4, pp 121-122
Fauna, Molluscan, from the Puget sound regionBull 51, pp 49–63
Fauna of the Braintree, Massachusetts, argillitesBull 10, pp 43-49
Fauna of the lower Cambrian or Olenellus zone Ann 10, 1, pp 509-763
Fauna of the St. John formation contained in the Hartt collection at Cornell
university, review of the
Fauna, the Laramie Molluscan, the relation of the, to that of the succeeding
r zuna, une matannie monuscan, une relation or une, to that or the succeeding
fresh-water Eocene and other groups
fresh-water Eocene and other groupsBull 34
fresh-water Eocene and other groupsBull 34 Fauna, vertebrate, in America, section to illustrateMon x, p 7
fresh-water Eocene and other groups

.

.

.

ς.

Fayalite, origin of, in rhyolite Ann 7, pp 279-283 Feldspar, altered, from Laurel creek, Georgia, analysis of......Bull 42, p 138 Bull 28, pp 31-32; Bull 59, p 35; Bull 62, pp 108, 211 Feldspar fragments, enlargements of, in certain Keweenawan sandstones....Bull 8, pp 44-47 Feldspar from a typical Brandywine gabbro, analysis ofBull 59, p 12 Feldspar, progress of alteration of, during metamorphism of massive rocks...Bull 62. pp 214-216 Feldspar, secondary enlargement of, in sandstones.... Anu 5, pp 237-240; Bull 8, p 44 MR 1885, p 523; MR 1886, p 701; MR 1887, pp 5, 6, 8-9; MR 1888, pp 6, 8, 10-11; MR 1889-90, p 6; MR 1891, pp 474, 500 Feldspar yields biotite and quartz on decomposition in granite Ann 10, 1, p 355 Feldspars from Hoosac tunnel and Greylock mountain, Massachusetts, analyses of......Bull 55, p 79 Feldspars from the Penokee district of Michigan and Wisconsin, analyses Feldspathic rocks, thermal effect of the action of aqueous vapor on Ann 2, pp 325-330; Mon III, pp 290-308, 397-400 Fernandan system of rocks of Texas.....Bull 86, pp 267-269 Fertilizer trade in North Carolina in 1886 MR 1886, pp 611-617 Fertilizers, analyses of...... MR 1883-84, pp 816-819, 821; MR 1885, pp 471-473; MR 1887, pp 593-594 Fertilizers, statistics of MR 1882, pp 504-531; MR 1883-84, pp 783-826; MR 1885. pp 445-473; MR 1886, pp 606-627; MR 1887, pp 580-594; MR 1888, pp 586-596; MR 1889-90, pp 449-455; MR 1891, pp 557-563 pp 43-103 Filtration by means of easily soluble and easily volatile filters Bull 27, pp 27-29 Fisher (F. R.), account of the Charleston earthquake by Ann 9, pp 242-247 Fishes, fossil, descriptions of genera and species of, from the Triassic rocks Fishes, fossil, description of two species of, from the upper Devonian of New Fishes of the higher Devonian of Ontario county, New York. Bull 16, pp 17-20, 40-43 Flexures. See, also, Faults.

-

`

;

`

.

Flora,	fossil, geographical distribution ofAnn 8, 11, pp 663-960	
Flora,	fossil, of the Dakota group	•
Flora o	of the Laramie group, synopsis of theAun 6, pp 399-557	
Flora c	of the outlying Carboniferous basins of southwestern MissouriBull 98	
Flora,	older Mesozoic, of North Carolina	
Flora,	older Mesozoic, of Virginia	
Flora,	Potomac or younger Mesozoic	N
	types of the LaramieBull 37	
	and faunas, the higher Devonian, in Ontario county, New York Bull 16	
	a, altitudes in	
	a, boundary lines ofBull 13, pp 101-102	
	a, clay deposits and industry of	
	s, coral, coral rocks, and coquina gravels from, analyses of Bull 60, pp 162–163	
	a, Eocene deposits in	
Florida	a, geologic and paleontologic investigations inAnn 6, p 74; Ann 8, p 182;	
	Ann 9, pp 73–74, 124; Ann 10, 1, 119, 167; Anu 11, 1, pp	
	67, 102, 111; Ann 12, I, pp 28, 52–53, 55, 71, 75, 82–84, 117	
Florida	a, geologic map ofBull 84, pp 156-157	
	a, geologic maps of, listedBull 7, p 112	
	a, mineral springs of	
	a, minerals of, the useful	
	, phosphate deposits of	
LIULIU	MR 1885, pp 450-453; MR 1886, pp 617-618; MR 1888,	
	pp 592-593; MR 1889-90, pp 451-454; MR 1891, p 562	
Floride	a, stratigraphy ofBull 84, pp 101–158	
	, so a topographic work in	
	a; water from surface drainage at St. Augustine, analysis ofBull 60, p 171	
	a; water from surface dramage at St. Augustine, analysis of Bull 60, p 11	
	peninsula, topography of theBull 84, pp 86-101	
	s, purchase of the, from SpainBull 13, p 21	
	ant, Colorado, fossil butterflies ofAun 8, 1, pp 433-474	
	ant, Colorado, and other points in the Tertiaries of Colorado and Utah,	
	ome insects of special interest from	
	nclusions in minerals of igneous rocks, secondary origin of	
· · · · · · · ·	pp 79, 119, 371	
Winid v	rolame, its dependence on pressure and temperatureBull 92, pp 17–67	
	par, statistics ofMR 1882, p 587; MR 1885, p 518; MR 1886, pp 692-693;	
A fuors	MR 1887, p 659; MR 1889-90, pp 468-473; MR 1891, p 586	
Foldin	g in the region of the Uinta and Park rangesAnn 9, pp 692-706	
	g. See, also, Faulting.	
	ne (W. M.), administrative report for 1884–85Aun 6, pp 85–86	
	ne (W. M.), administrative report for 1887–88Ann 9, pp 132–133	
	ne (W. M.), administrative report for 1888–89Ann 10, r, p 174	
	ne (W. M.), administrative report for 1890–91Ann 12, 1, p 125	
	ne (W. M.), older Mesozoic flora of Virginia	
	ne (W. M.), the Potomac or younger Mesozoic flora	
	ints in the Newark strata	
	areas in the arid region of the United States, maps showing Ann 11, 11, pp iv-v	
	y investigations in the Appalachian region Ann 5, pp 64-66; Ann 6, p 93;	
1 01000	Ann 7, pp 135–136; Ann 8, r, pp 201–202	
Forest	y of IndiaAun 12, 11, pp 404-405	
Forest	within the arid region of the United States, their area, timber, destruc-	
	ion, etc	
	as and tables to facilitate the construction and use of maps	
T. OLIMIC	the and should be required on one of the and and and of maps	

376 PUBLICATIONS OF THE U. S. GEOLOGICAL SURVEY. [BULL 100.

_

	Fort Ellis beds of MontanaBull 84, p 287
	Fort Union beds, correlation of theBull 83, pp 114-130, 135
	Fossil butterflies of Florissant, ColoradoAnn 8, 1, pp 433-474
	Fossil faunas of the upper Devonian, the Genesee section, New YorkBull 41
	Fossil fishes and fossil plants of the Triassic rocks of New Jersey and the Con- necticut valley
	Fossil insects, a classed and annotated bibliography ofBull 69
•	Fossil insocts, including myriapods and arachnids, systematic review of our
	present knowledge ofBull 31
•	Fossil insects of the world, index to the known, including myriapods and arachnids
	Fossil Mollusca, marine Eocene, fresh-water Miocene, and other, in North
	America
	Fossil Mollusca, nonmarine, of North America Ann 3, pp 403-550; Bull 18, pp 17-19
	Fossil Ostreidæ of North America
	Fossil plants, geographical distribution of Ann 8, pp 663-960
	Fossil wood and lignite of the Potomac formation
	Fossiliferous deposite of NantucketBull 53, pp 28-42
	Fossils from California, new CretaceousBull 22
	Fossils from the Carboniferous limestone of California
	Fossils from the great Sioux reservation, Dakota
	Fossils from the sediments and tufa deposits of lake Lahontan Mon XI, pp 238-249
	Fossils, invertebrate, from the Pacific coastBull 51
	Fossils, MesozoicBull 4
	Fossils, Mesozoic, types of, from the Texan PermianBull 77
	Fossils of the Cambrian, Silurian, Devonian, and Carboniferous formations of
	the Eureka district, Nevada
	Fossils, Quaternary, and recent forms from American localities between cape
	Hatteras and cape RoqueBull 24
	Fossils, the use of, in classification and correlation of strataAnn 7,
	рр 372-377; Ann 11, 1, pp 273-275
	Fossils. See, also, Invertebrates; Paleobotany; Paleontology; Vertebrates.
	France, antimony production of
	France, Cambrian rocks of, correlated with those of Wales Ann 10, I, p 581
	France, coal area and output of, compared with those of other countriesMR 1882,
	p 5; MR 1883-84, p 13; MR 1885, p 11; MR 1886, p 235; MB 1897 an 1994 MB 1999 an 2005, MB 1994 an 72
	MR 1887, p 189; MR 1888, p 208; MR 1891, p 73 France, copper production ofMR 1882, p 256; MR 1883-84, pp 371-372;
	MR 1885, p 241; MR 1886, pp 138-139; MR 1888, pp 73, 77; MR 1889-90, p 77
	France, fossil plants of, literature of the Ann 8, 11, pp 689-702
	France, iron and steel production of, compared with that of other countriesMR
	1882, p 109; MR 1883–84, p 257; MR 1885, p 193; MR 1886, p 21; MR 1887,
	p 18; MR 1888, pp 28, 29, 30, 31; MR 1889–90, p 21; MR 1891, pp 46, 73
	France, lead production of
	France, manganese production of MR 1888, p 141; MR 1889-90, p 130
	France, mining law ofMR 1883-84, p 998
	France, phosphorites and phosphates ofBull 46, pp 48-53, 107-112
	France, pyrites mines of
	France, quicksilver occurrences in
	France, tin deposits in MR 1883-84, p 617
	France, zine production of MR 1883-84, pp 480, 488;
	MR 1885, pp 277, 282; MR 1886, p 159; MR 1887, p 117;
	MR 1888. p 95; MR 1889–90, p 92; MR 1891, pp 113, 114
	Freshening.of lakes by desiccationAnn 2, pp 177-180;
	Ann 3, pp 224-230; Mon 1, pp 208-209, 229, 258; Mon X1, pp 224-230
-	



k

Fulgurite from Whiteside county, Illinois, analysis of......Bull 42, p 140 Fumaroles in Mono valley, California Ann 8, 1, p 372 Gabbro-diorite from Delaware, description of......Bull 59, pp 15-19 Gabbro-diorite from near Baltimore, Maryland, description of.....Bull 28, pp 27-32 Gabbro-granite from Delaware.....Bull 59, pp 19-21 Gabbro, hornblende-, of the Keweenaw series, description of Mon v, pp 56-58 Gabbro, orthoclase-bearing, of the Keweenaw series, description of ... Mon v, pp 50-56 Gabbros and associated hornblende rocks near Baltimore, MarylandBull 28 (ladolinite from Llauo county, Texas, analysis ofBull 64, p 40 Galisteo group of rocks of New MexicoBull 84, pp 301-303 Gallatin river basin, hydrography of Ann 11, 11, pp 38-39, 93 Galvanic, thermo-electric, and magnetic properties of wrought iron, steel, and cast iron in different states of hardness......Bull 14 Gannett (H.), administrative report for 1882-83.....Ann 4, pp 3-16 Gannett (II.), administrative report for 1883-84.....Ann 5, pp 3-14 Gannett (H.), administrative report for 1884-85..... Ann 6, pp 3-17 Gannett (H.), administrative report for 1885-86 Ann 7, pp 45-60 Gannett (H.), administrative report for 1887-88......Ann 9, pp 49-67 Gannett (H.), administrative report for 1888-89......Ann 10, I, pp 83-105 Gannett (H.), administrative report for 1889-90.....Ann 11, 1, pp 33-48 Gannett (H.), administrative report for 1890-91......Ann 12, 1, pp 23-42 Gannett (H.), boundaries of the United States and of the several states and territories, with a historical sketch of the territorial changes......Bull 13 Gannett (H.), dictionary of altitudes in the United States......Bull 5 Gannett (II.), dictionary of altitudes in the United States, second edition...Bull 76 Garnet, spessartite, from Llano county, Texas, description and analysis of.....Bull 90, pp 39-40 Garnet. See, also, Precious stones. Gas accumulation, conditions and modes of.....Auu 8, 11, pp 507-519; Ann 11, 1, pp 654-661 Gas and oil production, geological factors in Ann 8, 11, pp 581-589 Gas and petroleum, theories respecting the origin of Ann 8, 11, pp 485-506 I, pp 589-616 Gas, inflammable, and petroleum in Ohio and Indiana, the Trenton limestone as a source of......Ann 8, 11, pp 475-662 Gas, natural, analyses of Ann 8, 11, pp 591, 592, 646; MR 1888, pp 490, 510 Gas, natural, history of the use of, in the United States......MR 1885, pp 169-173 Gas, natural, in Japan..... MR 1888, pp 511-512 MR 1885, pp 155-179; MR 1886, pp 488-516; MR 1887, pp 464-502; MR 1888, pp 481-512; MR 1889-90, pp 366-372; MR 1891, pp 436-451 Gas, natural, the Indiana field......Ann 11, 1, pp 579-742

~

•

	Gas, natural, total consumption of, in the United States MR 1888, pp 481-486;
	MR 1889-90, p 366; MR 1891, p 438
	MR 1889–90, p 366; MR 1891, p 438 Gas, natural, transportation of
٠	Gas pressure and measurement
	Gas rocks, analyses of Ann 8, 11, pp 553-556, 641-643, 654, 662
	Gas wells, care of
	Gas wells, pressure and production of
	Gases, viscosity ofBull 54, pp 239-306
	Gasteropoda, description of species of the middle Cambrian of North Amer-
	ica
	Gasteropoda, nonmarine fossil, of North AmericaAnu 3, pp 443-471
	Gasteropoda of the Carboniferous of the Eureka district, Nev Mon VIII, pp 254-263
	Gasteropoda of the Devonian of the Eureka district, NevadaMon VIII, pp 182-196
	Gasteropoda of the EoceneBull 83
	Gasteropoda of the Great basin
	Gasteropoda of the higher Devonian of Ontario county, New YorkBull 16.
	pp 22-23, 52-55 Contenendo of the lower Silvaion of the Funcke district Neurole, Man VIII, pp 78-84
	Gasteropoda of the lower Silurian of the Eureka district, NevadaMon VIII, pp 78–84 Gasteropoda of the Olenellus zoneAnn 10, 1, pp 616–619
	Gasteropoda of the Otenenius zone of, occurring in the several marl beds of
	New Jersey, genera and species under each family
	Gasteropoda and Cephalopoda of the Raritan clays and greensand marls of
	New Jersey
	Gasteropods and cephalopods from the New Jersey Cretaceous recognized at
•	other localities, table showing
	Gaylussite, analysis of
	(laylussite, occurrence of, in soda lakes
	Gaylussite pseudomorphs, relation of the Labortan thinolite toBull 12, pp 25-28
	Gearksutite from near Pike's peak, Colorado, general description and chemical
	investigation ofBull 20, pp 58-62
	Geinitz (Hans Bruno), biographical sketch ofAnn 5, p 374
	Gems and precious stones, American
	Gems, statistics of
	MR 1885, pp 437-444; MR 1886, pp 595-605; MR 1887, pp 555-579;
	MR 1888, pp 580–585; MR 1889–90, pp 445–448; MR 1891, pp 539–551
	Genesee section, New York, fossil faunas of the upper DevonianBull 41
	Genth (F. A.), the minerals of North CarolinaBull 74
	Geographic distribution of fossil plantsAnn 8, 11, pp 663-960
	Geographic work. See Topographic work.
	Geoid, form and position of the
	Geologic folios prepared by the Geological Survey. See pp. 305-306 of this
	bulletin.
	Geologic investigations in the various states and territories. See each state and territory.
	Geologic map of the United States, plan for the
	Geologic maps of portions of the United States and of the world. See en-
	tries under "Map, geologie," in this index, pp. 410-416.
	Geologic nomenclature and map notation, conference of geologists and lithol-
	ogists on, in January, 1889 Ann 10, 1, pp 56-67
	Geological survey, laws establishing and extending the Ann 1, pp 3-4; Ann 4, p xiii
	Geological survey, plan and organization of theAun 1, pp 6-14;
	Aun 7, pp 3–17; Aun 8, 1, pp 3–69 Geology and topography of India
	Geomorphic geology, domain and processes of
	Georgia, altitudes in
	Georgia, boundary lines of, and cession by, of territory to general govern-
	ment

, ·

MR 1886, p 542; MR 1887, pp 514, 518; MR 1888, pp 506, 538, 541, 543; MR 1889-90, pp 374, 386-388; MR 1891, pp 457, 458 Georgia, Cambrian rocks of, correlation of the.....Bull 81, pp 144-146, 155, 303-305, 383-384 Georgia, coal area and statistics of .. Ann 2, p xxviii; MR 1883-84, pp 12, 39; MR 1885, pp 11, 26; MR 1886, pp 225, 230, 252; MR 1887, pp 169, 223; MR 1888, pp 169, 171, 240-241; MR 1889-90, pp 146, 194; MR 1891, p 218 Georgia, coke in, manufacture of .. MR 1883-84, p 160; MR 1885, pp 80, 89; MR 1886, pp 378, 384, 393-394; MR 1887, pp 383, 389, 397-398; MR 1888, pp 395, 400, 408; MR 1891, pp 360, 366, 378 MR 1885, p 429; MR 1886, p 585; MR 1887, p 553; MR 1888, p 577; MR 1889-90, p 457; MR 1891, p 555 Georgia, Eocene deposits inBull 83, p 54-55, 82, 87 Georgia; feldspar, altered, from Laurel creek, analysis of.....Bull 42, p 138 Georgia, fossils from......Ann 4, pp 296, 297, 311; Ann 8, 11, p 878 Georgia, geologic investigations in......Ann 6, p 24; Anu 7, p 114; Georgia, geologic maps of, listedBull 7, pp 102, 103 172, 176, 177, 178; MR 1883-84, pp 312, 313; MR 1885, p 201; MR 1886, pp 104, 105; MR 1887, pp 58, 59; MR 1888, pp 36, 37; MR 1889-90, p 49; MR 1891, pp 75, 77, 78, 79 Georgia, iron and steel from, statistics of......Ann 2, p xxviii; MR 1882, pp 120, 129, 130, 131, 133, 134, 135, 136, 137; MR 1883-84, pp 252, 278; MR 1885, pp 182, 184; MR 1886, pp 18, 33, 84-85, 98; MR 1887, p 11; MR 1888, pp 14, 23; MR 1889-90, pp 10, 17, 24, 32, 35; MR 1891, pp 12, 26, 54, 55, 61 MR 1887, pp 145, 146, 150-151; MR 1888, pp 124, 125, 127;. MR 1889-90, pp 127, 133-134; MR 1891, pp 127, 128, 133-134 Georgia; marble from Pickens county, analysis of......MR 1889-90, p 387 Georgia; margarite from near Gainesville, description and analysis of Bull 9, p 11 MR 1885, p 537; MR 1886, p 716; MR 1887, p 683; MR 1888, p 626; MR 1889-90, p 526; MR 1891, pp 603, 604 Georgia, minerals of, the useful......MR 1882, pp 675-677; MR 1887, pp 720-722 Georgia, Neocene beds ofBull 84, pp 81-85 Georgia, ochre production of MR 1891, p 595 Georgia; pyrolusite from the Etowah region, analyses of MR 1883-84, p 552 Georgia, topographic work in.....Ann 6, p 9; Ann 7, p 52; Ann 8, I, p 102; Ann 9, p 53; Ann 10, 1, pp 91, 92; Ann 11, 1, p 37; Ann 12, 1, p 24 Georgia; waters from Savannah, analyses ofBull 55, p 91; Bull 64, p 59

Georgia, copper mines and statistics of......Aun 2, p xxix; MR 1882, p 231 Georgia, corundum deposits and statistics of MR 1883-84, pp 715, 716-717;

Ann 9, pp 78, 122; Ann 10, 1, p 120; Ann 12, 1, p 54, 71, 79, 117

p 552; MR 1885, pp 305, 328-332; MR 1886, pp 181, 185-188;

Germany, coal area and output of, compared with those of other countries..MR 1882,

p 5; MR 1883-84, p 13; MR 1885, p 11; MR 1886,

p 235; MR 1887, p 189; MR 1888, p 208; MR 1891, p 73

MR 1883-84, pp 356, 368-370; MR 1885, pp 228, 238-240; MR 1886, pp 128, 135-138; MR 1887, p 87; MR 1888, p 73; MR 1889-90, p 73; MR 1891, p 100 Germany, fossil plants of, literature of the......Ann 8, 11, pp 744-775 Germany, gold and silver production of, compared with that of other countries......MR 1883-84, pp 319, 320; MR 1889-90, p 49 Germany, iron and steel production of, compared with that of other coun- . MR 1883-84, p 257; MR 1885, p 193; MR 1886, p 21; MR 1887, p 18; MR 1888, pp 28, 29, 30, 31; MR 1889-90, pp 20, 21, 22; MR 1891, pp 46, 73 Germany, lead production of......MR 1882, pp 322-323; MR 1883-84, pp 434, 436-438; MR 1885, pp 264, 267-268 Germany, manganese production of...... MR 1886, p 201; MR 1887, p 161 Germany, mining law of......MR 1883-84, pp 992-996, 1001 Germany, zinc production of MR 1882, pp 356-357; MR 1883-84, pp 489, 481-486; MR 1885, pp 277-280; MR 1886, p 159; MR 1887, p 117; MR 1888, pp 95, 96 Geyser basin, upper, of the Firehole river, Yellowstone national park Ann 9, , pp 651-669 Gignoux (J. E.), the manufacture of bluestone at the Lyon mill, Dayton, Gila river basin, Arizona, hydrography of the.....Ann 11, 11, pp 58-63, 100, 108; Ann 12, 11, pp 292-316 . Gila river basin, Arizona, irrigation problems relating to the.. Ann 11, 11, pp 227-229 Gilbert (G. K.), administrative report for 1879-80..... Ann 1, pp 23-28 Gilbert (G. K.), administrative report for 1880-81..... Ann 2, pp 10-17 Gilbert (G. K.), administrative report for 1881-82..... Ann 3, pp 14-16 Gilbert (G. K.), administrative report for 1882-83.....Ann 4, pp 19-21 Gilbert (G. K.), administrative report for 1883-84.....Ann 5, pp 30-34 Gilbert (G. K.), administrative report for 1884-85.....Ann 6, pp 22-25 Gilbert (G. K.), administrative report for 1885-86.....Ann 7, pp 65-68 Gilbert (G. K.), administrative report for 1886-87 Ann 8, 1, pp 128-132 (filbert (G. K.), administrative report for 1887-88..... Ann 9, pp 76-78 Gilbert (G. K.), administrative report for 1888-89 Ann 10, 1, pp. 108-113 Gilbert (G. K.), administrative report for 1889-90 Ann 11, I, pp 49-62 Gilbert (G. K.), administrative report for 1890-91.....Ann 12, I, pp 52-65 Gilbert (G. K.), lake Bonneville, geological history of Ann 2, pp 167-200; Mon 1 Gilbert (G. K.), new method of barometric hypsometry Ann 2, pp 403-566 Gilbert (G. K.), sketch of the Quaternary lakes of the Great basin ... Bull 11, pp 9-12 Gilbert (G. K.), topographic features of lake shores......Ann 5, pp 69-123 Gill (D. W.), administrative report for 1889-90.....Anu 11, 1, pp 133-134 Gill (D. W.), administrative report for 1890-91.....Ann 12, 1, pp 136-138 Glacial action in New England, the effects of, in the development of shore swampeAnn 6, pp 362-363 Glacial action in perturbing drainage so as to produce swamps......Ann 10, ı, pp 295-303 Glacial action, land forms produced by Ann 11, 1, pp 249-256 Glacial action on mount Desert, MaineAun 8, 11, pp 1002-1009



.

•

,

Glacial boundary in western Pennsylvania, Ohio, Kentucky, Indiana, and Illi-

	Glacial boundary in western Pennsylvania, Ohio, Kentucky, Indiana, and Illi-
	noisBnll 58
	Glacial clays from Milwaukee, Wisconsin, analyses ofAnn 6, p 250
	Glacial dam at Cincinnati, hypothesis of aBull 58, pp 76-101
	Glacial deposits of Martha's vineyardAnn 7, pp 308-325
-	Glacial deposits of the middle Atlantic slopeAnu 7, p 611
	Glacial epoch; driftless area of the upper Mississippi valley Ann 6, pp 199-322
	Glacial epoch, second, terminal moraine of the Ann 3, pp 291-402
	Glacial epoch, the Quaternary lakes of the Great basin regarded as the con-
-	temporaries of the
	Glacial epochs, rock-scorings of the Ann 7, pp 147-248
	Glacial epochs. See, also, Pléistocene.
	Glacial history and phenomena of northeastern IowaAnu 11, 1, pp 472-577
	Glacial history of the Mono basin, CaliforniaAun 8, 1, pp 321-371
	Glacial lake Agassiz, upper beaches and deltas of the
	Glacial masses, modification of sea level by the attraction of Bull 48, pp 60-79
	Glacial movement, changes of, and cross-stristionAnn 7, pp 200-207
	Glacial movement, temperature and saturation as affecting Ann 7, pp 186-187
	G lacial period, character and effect of the, in the Grand canyon district Mon 11,
	pp 228-229
	Glacial phenomena in Colo Ann 2, pp 228-230; Mon XII, pp 29-30, 41-42, 92, 126-128
	Glacial phenomena on cape Ann. MassachusettsAnn 9, pp 546-559
	Glacial phenomena on NantucketBull 53, pp 15–28, 42–47
	Glacial phenomena. See, also, Drift; Loess.
ĸ	Glacial striæ of the eastern United States, map of the
	Glacial theory as to the Newark system
	Glacial theory, origin and history of the
	Glaciation, changes in river courses in Washington territory due to Bull 40
	Glaciation, correlation of lake maxima with
	Glaciation, evidence of, in the Yosemite valleyAnn 10, 1, pp 142-143
	Glaciation, how affected by change in solar energy
	Glaciation in relation to soils
	Glacier, what is af
	Glaciers, almost total absence of, in the northern half of the Great basin dur-
	ing Quaternary time
	Glaciers, ancient, of the Sierra nevada
	Glaciers, existing and Quaternary, of the high siorra in Cal Ann 8, 1, pp 324-346
	Glaciers, existing, of the United States
	Glaciers, former and existing, of the Sierra nevada, topographical sketch
	of
	Glaciers of Alaska Ann 5, pp 348–355
	Glaciers, testimony of, regarding the Quaternary climate of the Great
	basin
	Glass and steel, the effect of sudden cooling exhibited byBull 42, pp 98-131
	Glass materials, statistics of
	Glass sands, analyses of
	Glass, stressed, the electrical resistance of
	Glass, the viscosity of electrolyzing
	Glass, thermal expansion and compressibility of
	Glaucophane in metamorphic rocks of the Coast ranges of CaliforniaMon XIII, p 76
	Glaucophane schists of the Coast ranges of California
	Gneiss, Archean, of northern WisconsinAnn 10, I, pp 358-362
	Gneiss dunyte contacts of Corundum hill, North Carolina, in relation to the
	origin of corundumBull 42, pp 45-63

382 PUBLICATIONS OF THE U. S. GEOLOGICAL SURVEY. [BUIL 100

. 1

Gneiss of the Mosquito range, Colorado, description of the......Mon XII, pp 48-50 Gneisses of the lake Superior district, character of the......Ann 10, I, pp 358-360 Gogebic series. See Penokee series.

Gold; auriferous gravels of CaliforniaBull 84, pp 219-222 Gold; auriferous slate series of Lassen peak district, Cal Ann 8, 1, pp 404-407 Gold, colloidal sulphides ofBull 90, pp 56-61 Gold deposits in the Leadville district, Colo.... Mon XII, pp 376, 513-518, 545, 579, 594 Gold in the deposite of Eureka, Nevada...... Mon VII, pp 120, 131-132, 163, 167, 184, 187 Gold, native, from Persia, analysis ofBull 60, p 137 Gold and silver conversion tables.....Bull 2 Gold and silver determinations in rocks of the Leadville region Mon XII, p 594 Gold and silver in the United States, production of, since 1804......MR 1888, p 38 Gold and silver in the United States since 1792, product of MR 1891, pp 74-75 Gold and silver of the Comstock lode, Nevada..... Mon III, pp 6-7, 9, 18, 224-225, 268 Gold and silver, statistics of Ann 1, p 73; Ann 2, pp 331-401; MR 1882, pp 172-185; MR 1883-84, pp 312-321; MR 1885, pp 200-207; MR 1886, pp 104-108; MR 1887, pp 58-65; MR 1888, 36-42; MR 1889-90, pp 48-55; MR 1891, pp 74-80 Gold and silver, the world's production of......MR 1883-84, pp 319-321; MR 1888, p 40; MR 1889-90, pp 52-55 Gooch (F. A.), a method for the separation and estimation of boric acid, with an account of a convenient form of apparatus for quantitative dis-Gooch (F. A.), a method for the separation of sodium and potassium from lithium by the action of Amyl alcohol on the chlorides, with some reference to a similar separation of the same from magnesium and Gooch (F. A.), filtration by means of easily soluble and easily volatile Gooch (F. A.), separation of titanium and aluminum, and of titanium and ironBull 27, pp 16-26 Gooch (F. A.) and Whitfield (J. E.), analyses of waters of the Yellowstone national park, with an account of the methods of analysis employed...Bull 47 Göppert (Heinrich Robert), biographical sketch ofAnn 5, pp 373-374 Gore (J. H.), administrative report for 1881-82......Ann 3, pp 30-32 Gossan and mundic ores of Virginia, analyses of MR 1891, p 24 Gould (E. R. L.), mining law of states east of the Mississippi.... MR 1886, pp 722-790 Grand canyon group of rocks in Arizona, literature of the......Bull 86, pp 327-332 Bull 30, pp 42-43; Bull 81, pp 356, 357; Mon xx, p 207 Grand canyon district, brief description of the Ann 1, pp 28-31 Grand canyon district, physical geology of the......Ann 2, pp 47-166 Grand canyon district, Tertiary history of theAnn 2, pp xii-xvi; Mon 11 Grand canyon district. See, also, Arizona; Utah. Grand gulf formation of Mississippi, Louisiana, and Texas Ann 12, I, pp 408-410; Bull 84, pp 161-165, 167-170, 172-175 Grand gulf group, physical history of theBull 84, pp 187-189 Granite and allied rocks, statistics of MR 1882, p 455; MR 1883-84, p 663; MR 1885, p 397; MR 1886, pp 537-538; MR 1887, pp 512-515; MR 1888, pp 536-544; MR 1889-90, pp 373-440; MR 1891, pp 456-460 Granite from Bradford and Worcester, Massachusetts, analyses of ... MR 1889-90, p 401

Granite from northern Wisconsin described
Granite from Steamboat springs, Nevada, described
Granite from the Coast ranges of California describedMon XIII, p 144
Granite from the Marquette region, Michigan, describedBull 62, pp 147-148
Granite from the Mosquito range, ('olorado, described
Granite from the Washoe district, Nevada, described
Granite of California, origin of the
Granite of Little Cottonwood canyon, Utah, age of the
Granite of Sierra nevada older than all sedimentary
Granite of the Eureka district, Nevada
Granitell of the Keweenaw series, description of the
Granite-porphyry of the Eureka district, Nevada
Granites of the Penokee iron-bearing series
Granophyre groups, relation of, to spherulitesAun 7, pp 274-276
Graphite, analyses of
Graphite, foreign sources of
Graphite, statistics of
MR 1883-84, pp 915-919; MR 1885, p 533; MR 1886, pp 686-689; MR 1887,
pp 672-673; MR 1888, pp 152, 361; MR 1889-90; p 507; MR 1891, pp 589-590
Gravity, specific, of lampblackBull 42, pp 132-135
Great basin, climatic changes in the Ann 4, pp 456-457
Great basin, description of the Ann 3, pp 196-202;
Mon 1, pp 5–12; Mon X1, pp 7–15
Great basin, map of the northwestern part of theAnn 4, pp 438-439
Great basin, map showing limits of the
Great basin, Paleozoic rocks of the
Great basin, Quaternary and recent Mollusca of theBull 11, pp 13-66
Great basin, Quaternary lakes of the, sketch of theBull 11, pp 9-12
Great basin, structure of the mountain ranges of the
Great basin. See, also, California; Nevada; Oregon; Utah.
Great Britain, Cambrian rocks ofBull 81, pp 373-374, 377
Great Britain; lowor Cambrian strata and fauna of Wales Ann 10, 1, p 580
Great Britain, ceal area and output of, compared with those of other coun-
tries
MR 1886, p 235; MR 1887, p 189; MR 1888, p 208; MR 1891, p 73
Great Britain, copper production ofMR 1882, pp 245-252;
MR 1883-84, pp 356-363; MR 1885, pp 228, 230-234; MR 1886, pp 128, 129-132;
MR 1887, pp 87, 88–92; MR 1888, pp 73, 74–77; MR 1889–90, p 73; MR 1891, p 100
Great Britain, fossil plants of, literature of theAnn 8, 11, pp 672-689
Great Britain; iodine production of ScotlandMR 1883-84,
рр 854-855; MR 1885, pp 489-490
Great Britain, iron and steel production of, compared with that of other
countries
MR 1883-84, p 257; MR 1885, p 193; MR 1886, p 21; MR 1887, p 18;
MR 1888, pp 28, 29, 30, 31; MR 1889-90, pp 11, 18, 22, 35; MR 1891, pp 58, 59, 73
Great Britain, lead production of MR 1882, p 321;
MR 1883-84, pp 434, 435; MR 1885, pp 264, 268-269
Great Britain, mining law of
Great Britain, manganese production ofMR 1886, pp 199-200;
MR 1887, pp 154–159; MR 1888, p 140; MR 1889–90, p 130; MR 1891, pp 143–145
Great Britain, nickel production ofMR 1882, p 410; MR 1883-84, p 539
Great Britain; paraffin oil of ScotlandMR 1886, pp 484-486
Great Britain, phosphate deposits ofBull 46, pp 80-102
Great Britain, phosphorus production ofMR 1886, pp 676-677
Great Britain, salt production of MR 1883-84, p 848
·

.

384 PUBLICATIONS OF THE U. S. GEOLOGICAL SURVEY. (BULL 100.

Great Britain, tin production and industry of......MR 1883-84, pp 615-617; MR 1885, pp 376, 377 Great Britain, zinc production of...... MR 1882, p 358; MR 1883-84, pp 480, 486-488; MR 1885, pp 277, 281-282; MR 1886, p 159; MR 1887, p 117; MR 1888, pp 95, 96; MR 1889-90, p 92; MR 1891, pp 113-114 Great salt lake basin, hydrography of. Ann 11, 11, pp 66-77, 109 Greece, lead production of MR 1883-84, p 434; MR 1885, pp 264, 270 Green mountains, literature of the geology of theBull 86, 355-356, 360, 371 Green mountains of Vermont, structure of the Ann 10, I, pp 13-14, 114-115 Green river group, correlation of the Bull 83, pp 119, 123, 140, 145-146 MR 1886, p 692; MR 1887, p 659; MR 1889-90, p 473 Greenland, fossil plants of, literature of the Ann 8, 11, pp 830-834 Greenstone conglomerates of the Penokee iron-bearing series Mon x1x, pp 374-387 Greenstone. lower Quinnesec, analyses of......Bull 62, pp 89-91 Greenstone-schist areas of the Menominee and Marquette regions of Michigan, a contribution to the subject of dynamic metamorphism in eruptive rocks......Bull 62 Greenstone schist, relation to diabase agglomerate, Marquette region, Michigan.....Bull 62, pp 185-191 Greenstone schists, banded, described Bull 62, pp 154-162, 184 Greenstones, aphanitic, described......Bull 62, pp 163-168, 171-173 Grenville series of rocks of Canada......Bull 86, 27-35 Greylock, mount, succession and correlation of the lithological horizons in ... Bull 86, pp 375-376 MR 1885, pp 428-429; MR 1886, pp 582-585; MR 1887, pp 552-553; MR 1888, pp 576-577; MR 1889-90, p 458; MR 1891, pp 552-553 Gros ventre and Wyoming ranges, Archean and Algonkian rocks of Bull 86, p 280 Guitermanite from San Juan county, California, description of ... Bull 20, pp 105-107 Guyard (A.), metallurgy of the Leadville, Colorado, region Ann 2, pp 285-290; Mon XII, pp 609-751 Gymnosperms, fossil fruits of, from the Potomac or younger Mesozoic...... Mon xv, pp 262-273 Gymnosperms from the Carboniferous basins of southwestern Missouri......Bull 98, pp 105-109 Gymnosperms. See. also, Conifera; Cycadea; Zamiea. Gypsum or land plaster in Ohio......MR 1887, pp 596-600 MR 1885, pp 458-464; MR 1886, pp 620-623; MR 1887, pp 595-603; MR 1888, pp 6, 8, 10, 11; MR 1889-90, pp 465-467; MR 1891, pp 580-583

-
Gypsum plains district, N. M., irrigation possibilities in the Ann 12, 11, pp 281-282
Gyrolite, a new occurrence of
Habitus, value of, in rock determinations
Hade, fault, strike, etc., defined Ann 4, p 442
Hague (A.), administrative report for 1879-80Aun 1, pp 32-35
Hague (A.), administrative report for 1880-81Ann 2, pp 21-35
Hague (A.), administrative report for 1881-82Ann 3, pp 10-14
Hague (A.), administrative report for 1882-83Ann 4, pp 16-18
Hagne (A.), administrative report for 1883-84Ann 5, pp 15-19
Hague (A.), administrative report for 1884-85Ann 6, pp 54-59
Hagne (A.), administrative report for 1885-86Aun 7, pp 87-91
Hague (A.), administrative report for 1886-87 Ann 8, 1, pp 149-153
Hague (A.), administrative report for 1887–88Ann 9, pp 91–96
Hague (A.), administrative report for 1888–89Ann 10, 1, pp 132–137
Hague (A.), administrative report for 1889–90Ann 11, 1, pp 83–87
Hagne (A.), administrative report for 1800-91Ann 12, I, pp 92-96
Hague (A.), geology of Eureka district, Tev Ann 3, pp 237-290; Mon xx and atlas
Hague (A.), quoted on the glaciers of mount HoodAnn 5, pp 339–340
Hague (A.) and Iddings (J. P.), development of crystallization in the igneous
rocks of Washoe, Nevada, with notes on the geology of the districtBull 17
Hahn (O. H.), the smelting of argentiferous lead in the West MR 1882, pp 324-345
Hallock (W.), chemical action between solidsBull 64, pp 34–37
Hallock (W.), new incthod of making alloysBull 60, pp 147–148
Hallock (W.), preliminary note on the coefficients of thermal expansion of
certain rocks
Hallock (W.), specific gravity of lampblackBull 42, pp 132–135
Hallock (W.), the flow of solids, or the behavior of solids under high pres-
sureBull 55, pp 67–75; Boll 64, pp 38–39
Halloysite from California, analysis ofBull 9, p 12
Hamburg limestone and shale at Eureka, Nevada
Hampson (T.), death and biographic sketch ofAnn 9, pp 44–46
Hampson (T.), rules for the preparation of manuscriptSee p 323 of this bulletin
Harris (G. D.) and Dall (W. H.), Neocone of North America, a correlation
essayBull 84
Hassayampa disaster in Arizona, causes ofAnn 11, 11, pp 228–229
Hastings series of rocks of Canada
Hawaiian islands, climate and vegetation of theAnn 4, pp 88–90
Hawaiian islands, coral rocks and a soil from, analyses ofBull 60, p 164
Hawaiian islands, general map of theAnn 4, pp 80–81
Hawaiian islands, geography of theAnn 4, pp 81–91
Hawaiian race, growth of the, to full civilization
Hawaiian volcanoes
Hawthorne beds of FloridaBull 84, pp 107–111
Hay (R.), a geological reconnaissance in southwestern KansasBull 57
Hayden (F. V.), administrative report for 1879–80Ann 1, p 50
Hayden (F. V.), administrative report for 1880-81Ann 2, pp 42-44
Hayden (F. V.), administrative report for 1883-84Ann 5, pp 28-30
Hayden (F. V.), administrative report for 1884-85Ann 6, pp 48-53
Hayden (F. V.), administrative report for 1885-86Ann 7, pp 85-87
Hayden (F. V.), death and biographic sketch of Ann 9, pp 31-38
Hayes (C. W.) accompanies Schwatka to the Yukon valley Ann 12, I, p 62
Health as affected by soils
Heat, conduction of, within the earth, theory and solution of the problem of
the
Heat conductivity of steelBull 14, pp 25-27

Bull. 100-25

.

١

386 PUBLICATIONS OF THE U. S. GEOLOGICAL SURVEY. [BULL 100.

Heat expansion, literature of......Bull 92, pp 17-18 Heat of the Comstock lode, Nevada......Ann 2, pp 310-314; Mon 111, pp 228-265, 387-392; Mon 1V, pp 389-400 Heat. See, also, Temperature; Thermal. Heer (Oswald), biographical sketch of Ann 5, pp 378-379 Heights between lake Superior and the Rocky mountains......Bull 72 Heights in the Dominion of Canada.....Bull 6 Heights in the United States, dictionary ofBull 5; Bull 76 pp xxxviii-xl, 403-566 Hickman group of rocks of KentuckyBull 83, pp 71-72 Hidden (W. E.), hiddenite, the new emerald-green gem MR 1882, pp 502-503 Hidden (W. E.), the discovery of emeralds in North Carolina...MR 1882, pp 500-502 Highlands of New Jorsey and New York, literature of the geology of the...Bull 86, pp 386, 387, 390, 391, 392, 396, 399, 400, 401, 402, 413, 414, 415 Hilgard (E. W.), the asphaltum deposits of California......MR 1883-84, pp 938-948 Hilgard (E. W.), the salines of Louisiana......MR 1882, pp 554-565 Hill (R. T.), clay materials of the United States......MR 1891, pp 474-528 Hill (R. T.), present condition of knowledge of the geology of Texas......Bull 45 Hillebrand (W. F.), analyses of three descloizites from new localities......Bull 64, pp 24-28 Hillebrand (W. F.), associated rare minerals from Utah......Bull 20, pp 83-88 Hillebrand (W. F.), chemistry of the rocks and ores of Leadville, Colorado.... Mon XII, pp 585-608 Hillebrand (W. F.), descloizite (?) from Beaverhead county, Montana..... Bull 60. pp 130-131 Hillebrand (W. F.), mineralogical notes......Bull 55, pp 48-55 Hillebrand (W. F.), miscellaneous mineral notes......Bull 20, pp 89-99 Hillebrand (W. F.), new analyses of uraninite......Bull 90, pp 22-25 Hillebrand (W.F.), new mineral species from Colorado......Bull 20, pp 100-109 Hillebrand (W. F.), the occurrence of nitrogen in uraninite, and the composition of uraninite in general......Bull 78, pp 43-79 Hillebrand (W. F.), uraninites, North American, preliminary remarks on Bull 60, pp 131-133 Hillebrand (W.F.) and Cross (W.), contributions to the mineralogy of the Hillebrand (W. F.) and Cross (W.), minerals from the basalt of Table mountain, Golden, ColoradoBull 20, pp 13-39 Hillebrand (W. F.) and Cross (W.), minerals from the neighborhood of Pike's Hillebrand (W. F.) and Melville (W. H.), on the isomorphism and composition of thorium and uranous sulphates......Bull 90, pp 26-33 Hillebrand (W. F.) and Washington (H. S.), notes on certain rare copper minerals from Utah......Bull 55, pp 38–47 Hoffman (H.O.), recent improvements in desilverizing lead in the United Holden (E. S.), earthquakes in California in 1890 and 1891Bull 95 Holmes (W. H.), administrative report for 1884-85 Ann 6, pp 94-97 Holmes (W. H.), administrative report for 1885-86 Ann 7, pp 136-137

٩.

Holmes (W. H.), administrative report for 1886-87......Ann 8, 1, pp 202-203 Holmes (W. H.), administrative report for 1887-88..... Ann 9, pp 143-144 Holmes (W. H.), administrative report for 1888-89..... Ann 10, 1, pp 189-190 Holmes (W. H.), quoted on glaciers in the Rocky mountains.....Ann 5, pp 344-347 Honduras, fossil plants of, literature of the Ann 8, 11, p 824 Hope valley, California, irrigation surveys in...... Anh 11, 11, pp 180-181 Hornblende, brown, from Pierrepont, New York, analysis ofBull 78, p 119 Hornblende, progress of alteration of, during metamorphism of massive rocks. Bull 62, p 216 Hornblende rocks, gabbros and associated, near Baltimore, Maryland......Bull 28 Hornblende, speculation on the "black border" of, in igneous rocks...... Mon III, pp 59-61 Hornblende-andesite from Hague volcano, Bogusloff island, Bering sea, Alaska, analysis ofBull 27, pp 63-64 Hornblende-andesite in Washoe district, Nevada, description and occurrence of......Mon 111, pp 53-62, 66-70, 116-125, 130-134, 199-201, 203-205 Hornblende-andesite of Washoe district, Nevada, its relation to diorite Bull 17, **UD 23-26** Hornblende-gneiss, probable derivation of, from eruptive rocks. Ann 10, 1, pp 360-362 Hornblende and pyroxene, intergrowth of, in glassy rocks Ann 12, I, pp 610-617 Hornblende and quartz, alteration products of feldspar......Mon XIX, p 110 Bull 42, p 148; Bull 60, p 174 Hot-spring waters of Yellowstone national park, character of the. Ann 9, pp 638-640 Hot springs of Mono lake, California Ann 8, 1, pp 278, 288 Hot springs of Sulphur bank, California, origin and age of the Mon XIII, p 254 Hot springs of the Yellowstone national park......Ann 9, p 628 Hot springs, travertine and siliceous sinter ofAnn 9, pp 613-676 Hot water, deposits from Mon XIII, pp 260-261 Hot waters of Comstock lode, Nevada Ann 2, p 313; Mon III, pp 286-287 Hibberite from Ouray county, ColoradoBull 20, p 96 Hudson bay, pre-Cambrian rocks of the region aboutBull 86, pp 209, 500 Huerfano beds, correlation of theBull 83, pp 142-146 Human remains in the auriferous gravels of CaliforniaBull 84, pp 221-222 Humboldt and other mountains of Nevada, literature of the geology of the Bull 86, pp 299-308 Humboldt group of rocks of Utah and Nevada......Bull 84, pp 312-313, 315-316 Humboldt lake and river, Nevada, analyses of the water of Mon XI, pp 41, 67 Humidity as a disturbing factor in barometric hypsometry Ann 2, pp 425-427 Hunt (T. S.), system of classification for the pre-Paleozoic groups. Ann 7, pp 381-389; Bull 86, pp 462-466

Huntley (D. B.), list of ores, minerals, and mineral substances of industrial importance in Arizona and Utah......MR 1882, pp 760-764, 773-775

388 PUBLICATIONS OF THE U. S. GEOLOGICAL SURVEY. (BULL 100.

Huronian areas, investigations inAun 5, pp 187-208 Huronian definedBull 86, p 463 Huronian of the northwestern states, metamorphism in the Ann 5, pp 241-242 Huronian quartzites, genesis of and metamorphism inBull 8, pp 48-52 Huronian rocks, enlargements inBull 8, pp 23-37 pp 386-394, 402-409; Mon x1x, pp 31-40, 42-59, 61-66, 75-77 Huronian system, history of the term......Bull 86, pp 470-474 Huronian and Laurentian, relations of the Keweenawan rocks to theAnn 3, pp 156-173 Huronian and Laurentian, relations of the Penokee iron-bearing series of Michigan and Wisconsin to the Aun 10, 1, pp 458-464 Huronian. See, also, Algonkian. Hyatt (A.), administrative report for 1889-90.....Ann 11, I, pp 97-100 Hyatt (A.), administrative report for 1890-91Ann 12, I, pp 111-112 pp 36, 78-90; Ann 11, 11, pp 1-110; Ann 12, 11, pp 213-361 Hydrography the basis for a classification of topographic forms...Ann 7, pp 558-564 Hydrography. See, also, Drainage. Hydrozoa, description of species of, from the middle Cambrian of North America......Bull 30, pp 91-94 Hydrozoa of the Olenellus zone......Aun 10, I, pp 604-606 Hypersthene, analyses ofBull 1, p 29 Hypersthene-andesite and triclinic pyroxene in angitic rocksBull 1, pp 19-38 Hypersthene-andesite from San Francisco mountains, analysis of Bull 42, p 139 Hypersthene-gabbro in Delaware, description ofBull 59, pp 10-15 Hypersthene-gabbro near Baltimore, Maryland, description of..... Bull 28, pp 18-26 Hypozoic. See Archean. Hypsometry, barometric, a new method of Ann 2, pp xxxviii-xl, 403-566 Ice age. See Glacial; Pleistocene. Ice invasions, the great, rock-scorings of......Ann 7, pp 147-248 Iceland, fossil plants of, literature of theAnn 8, 11, p 830 Ichthyornis, description and restoration of......Aun 3, pp 69-83 Idaho, altitudes inBull 5, pp 84-86; Bull 72, p 225; Bull 76 Idaho, boundary lines of, and formation of territoryBull 13, pp 32, 127 Idaho, Cambrian rocks of, correlation of the Bull 81, pp 161, 162, 320-323 Idaho, coal area and statistics of MR 1882, p 49; MR 1883-84, pp 12, 39; MR 1885, pp 11, 26; MR 1886, pp 225, 230, 252; MR 1887, pp 169, 223; MR 1888, pp 169, 171, 241; MR 1889-90, pp 147, 195 MR 1883-84, pp 329, 342; MR 1885, p 210; MR 1886, p 112; MR 1887, p 69; MR 1888, p 54; MR 1889-90, p 60; MR 1891, pp 83, 84 Idaho, geologic investigations in Ann 7, p 78 Idaho, geologic maps of, listedBull 7, p 170 Idaho, glacial investigations in.....Ann 7, pp 178-179, 180

 \mathbf{i}

K,

WARMAN.]

389

INDEX.

Idaho, gold and silver from, statistics of. Ann 2, p 385; MR 1882, pp 172, 174, 176, 177, 178, 182; MR 1883-84, pp 312, 313, 314, 315; MR 1885, pp 201, 203; MR 1886, pp 104, 105; MR 1887, pp 58, 59; MR 1888, pp 36, 37; MR 1889-90, p 49; MR 1891, pp 75, 76, 77 Idaho; irrigation problems along the Bear and Snake rivers.... Ann 11, 11, pp 238-239 Idaho, irrigation surveys, engineering, hydrography, segregations, etc., in.....Ann 10, 11, pp viii, 58, 88-89, 106-108; Ann 11, 11, pp 79-86, 102, 105, 106, 110 Idaho; latitude and longitude of Boise, determined......Ann 11, 1, p 129; Bull 70 MR 1883-84, pp 416, 424, 425; MR 1885, pp 248, 258; MR 1886, p 146; MR 1887, pp 107-108; MR 1888, p 88; MR 1889-90, p 80 Idaho, mineral springs ofBull 32, pp 181-182; MR 1891, p 604 Idaho, Neocene beds ofBull 84, pp 285-287 Idaho; Snake river; reservoirs and canal lines surveyed for irrigation' purрозевАпп 11, п, рр 190-200 Idaho, tin ore inMR 1883-84, p 613 Iddings (J. P.), a group of volcanic rocks from the Tewan mountains, New Mexico, and the occurrence of primary quartz in certain basalts......Bull 66 kidings (J. P.), microscopical petrography of the eruptive rocks of the Eureka Iddings (J. P.), Obsidian cliff, Yellowstone national park Aun 7, pp 249-295 Iddings (J. P.), the eruptive rocks of Electric peak and Sepulchre mountain, Yellowstone national parkAnn 12, 1, pp 569-664 Iddings (J. P.) and Hague (A.), development of crystallization in the igneous rocks of Washoe, Nevada, with notes on the geology of the district ... Bull 17 Igneous rocks, assimilation of sedimentary masses by, discussion of the....Mon XII, pp 308-313 Igneous rocks, associated, of the Newark systemBull 85, pp 66-77 Igneous rocks, classification of, facts bearing on the, derived from the study of the rocks of Electric peak and Sepulchre mountain, Yellowstone national Igneous rocks; comparison of Tertiary and Keweenawan eruptives..... Mon v, p 436 Igneous rocks, crystallization in the, of Washoe, Nevada, development of ... Bull 17 Igneous rocks, crystallization of, physical conditions in relation to .. Bull 66, pp 23-29 Igneous rocks; crystallization, unusual course of, in granitic magma. Ann 10, r, p 357 Igneous rocks, decomposition of constituents of, by weathering ... Bull 62, pp 213-214 Igneous rocks, decomposition of, in the Mosquito range, Colorado..... Mon XII, p 356 Igneous rocks, decomposition of, in the Washoe district, character of the .. Mon 111, pp 72-80, 209-218, 369-372 Igneous rocks; intrusive masses, contact metamorphism not marked about.....Mon хи, р 307 Igneous rocks; intrusive masses, distribution of, in the Rocky mts...Mon XII, p 305 Igneous rocks; intrusive masses; force of intrusion discussed Mon XII, p 298-300 Igneous rocks; intrusive masses of the Mosquito range and Leadville district, Colorado Ann 2, p 226; Mon XII, pp 295-306 Igneous rocks; intrusive masses; traps of New Jersoy......Bull 67 Igneous rocks; intrusive masses. See, also, Laccolites. Igneous rocks; magmas considered as solutions......Bull 66, pp 26-29 Igneons rocks, mineral composition, gradations in, betweeen members of a group of......Bull 66, pp 17-19

.

Igneous rocks, nomenclature of; name asperite proposed.......Mon XIII, pp 151, 459 Igneous rocks of the Henry mountains, correspondence of the, 'to rocks of Colorado......Mon X11, pp 305-306, 359-363 Igneous rocks of the lake Superior district......Bull 86, pp 173-174 Igneous rocks, petrographical description of, from near Baltimore, Maryland...Bull 28 Igneous rocks, petrographical description of, from Coast ranges of Califor-Igneous rocks, petrographical description of, from Delaware......Bull 59 Igneous rocks, petrographical description of, from Eureka district, Nevada.....Ann 3, pp 273-280; Mon xx, pp 218, 335-394 Igueous rocks, petrographical description of, from Henry mts... Mon XII, pp 359-363 Igneous rocks, petrographical description of, from Keweenaw series......Aun 3, pp 101-115; Mon v, pp 34-133 Igneous rocks, petrographical description of, from Leadville district, Colorado......Ann 2, pp 221-224 Igneous rocks, petrographical description of, from Menominee and Marquette regions of Michigan.....Bull 62 Igneous rocks, petrographical description of, from Mosquito range, Colorado...Mon x11, pp 74-89, 319-362 Igneous rocks, petrographical description of, from Washoe district, Nevada...Ann 2, pp 297-300 Igneous rocks; relations between gabbro and diorite in Baltimore region......Bull 28, pp 34-49 Igneous rocks; relations of gneiss to granite, in northern Wisconsin Ann 10, I, pp 362-364 Igneous rocks; relations of the igneous rocks of Washoe, Nevada......Bull 17 Igneous rocks; relations of the traps of the Newark system, New Jersey.....Bull 67 Igneous rocks, review of work of Geological Survey upon the Ann 10, 1, pp 45-49 Igneous rocks, soils derived from Ann 12, 1, pp 239-245 Igneous rocks, succession of, in the Coast ranges of California....Mon XIII, pp 221-225 Igneous rocks, succession of, in the Eureka district, Nev. Ann 3, pp 273-276, 281-285 Igneous rocks, succession of, in the Keweenaw series......Mon v, pp 432-436 Igneous rocks, succession of, in the Washoe district, Nev.. Mon III, pp 188-208, 380-338 Igneous rocks; structural features of the Keweenaw series......Ann 3, pp 116-131; Mon v, pp 134-151 Igneous rocks, structures of, columnar, in basalt of volcanic necks. Anu 6, pp 172-174 Igneous rocks, structures of, columnar, in obsidian......Ann 7, p 257 Igneous rocks, structures of, distinct from those of clastic rocks...... Bull 62, p 196 Igneous rocks, structures of, granitoid and porphyritic.......... Mon XIII, pp 162-164 Igneous rocks, structures of, importance of understanding theBull 62, p 196 Igneous rocks, structures of; lamination of acid lavas, cause of Ann 7, pp 260, 286 Igneous rocks, structures of; lithophysic, origin of......Ann 7, pp 279–290 Igneous rocks, structures of; micropegmatite (granophyre) in relation to Igneous rocks, structures of; spherulites, character and origin ofAnn 7, pp 262-264, 276-278 Igneous rocks, structures of, transitions in theBull 17

t

、 391

Igneous rocks; traps in the Triassic formation of the Connecticut valley.....Ann 7, pp 462-468 Igneous rocks. See, also, Eruptive rocks; Lava; Rocks. Iles (M. W.), lead slags..... MR 1883-84, pp 440-462 Illinois, altitudes inBulr5, pp 87-94; Ball 72, p 205; Bull 76 Illinois; artesian wells at Rockford...... Ann 11, 11, p 262 Illinois, boundary lines of, and formation of from territory northwest of Ohio riverBull 13, pp 28, 29, 113 Illinois, building stone from, statistics of......MR 1882, p 451; MR 1886, pp 540, 542; MR 1887, p 515; MR 1888, p 540; MR 1889-90, pp 374, 388-390; MR 1891, pp 461, 162, 464, 465 Illinois, clay, brick, and pottery industry in......MR 1882, pp 467, 471; MR 1883-84, p 700; MR 1886, p 568; MR 1887, pp 535, 537, 546; MR 1888, pp 558-559, 566; MR 1891, p 510 Illinois; clays from Henry county, analyses ofBull 27, pp 66-67 Illinois, coal area and statistics of.....Ann 2, p xxviii; MR 1882, pp 49-51; MR 1883-84, pp 12, 39-43; MR 1885, pp 11, 27-28; MR 1886, pp 225, 230, 253-261; MR 1887, pp 169, 171, 224-237; MR 1888, pp 169, 171, 242-256; MR 1889-90, pp 195-205; MR 1891, pp 179, 219-226 Illinois, coke in, manufacture of MR 1883-84, pp 160-163; MR 1885, pp 80, 89-90; MR 1886, pp 378, 384, 394-395; MR 1887, pp 383, 389, 398; MR 1888, pp 395, 400, 408-409; MR 1891, pp 360, 361, 378-379 Illinois, fossils from......Ann 8, 11, pp 892-893; Mon XVI, pp 62, 63, 185, 187, 191, 193, 198, 203, 208, 211, 213, 215, 218, 226; Bull 22, pp 23, 24, 25, 26, 29 Illinois; fulgurite from Whiteside county, analysis ofBull 42, p 140 Illinois, geologic and paleontologic investigations in......Ann 5, pp 21, 23; Ann 6, p 35; Ann 7, p 84; Ann 8, 1, p 142; Ann 10, 1, p 129; Ann 11, 1, p 75; Ann 12, 1, p 88 Illinois, glacial investigations in Ann 3, pp 322-323, 331; Ann 7, p 157 Illinois, iron and steel from, statistics of MR 1882, pp 120, 125, 129, 130, 133, 134, 135, 136, 137; MR 1883-84, p 252; MR 1885, pp 182, 184, 186; MR 1886, p 18; MR 1887, p 11; MR 1888, pp 14, 23, 25; MR 1889-90, pp 10, 13, 17; MR 1891, pp 54, 55, 61 Illinois, lead from, statistics of......Ann 2, p xxviii; MR 1882, p 312; MR 1883-84, pp 416, 426; MR 1885, p 248 Illinois, lime production of.....MR 1888, p 555 Illinois; limestone from Cook county, analysis ofMR 1889-90, p.390 Illinois, limestone production of..... MR 1891, pp 464, 465 Illinois, mineral springs of......Bull 32, pp 142-144; MR 1883-84, p 981; MR 1885, p 537; MR 1886, p 716; MR 1887, p 683; MR 1888, p 626; MR 1889-90, p 526; MR 1891, pp 603, 605 Illinois, minerals of, the useful.......... MR 1882, pp 677-679; MR 1887, pp 725-727 Illinois, natural gas localities and statistics of MR 1885, pp 167-168; MR 1886, pp 511-513; MR 1887, pp 466, 494; MR 1889-90, p 367; MR 1891, p 438 Illinois, rocks in, classification of......Bull 80, pp 159-163 Illinois, Tertiary deposits in Bull 83, pp 73, 83 Illinois; the driftless area of the upper Mississippi valleyAun 6, pp 199-322 Illinois; the glacial boundary in western Pennsylvania, Ohio, Kentucky, Indiana, and Illinois Bull 58 Illinois; water from a spring at M'Leansborough, analysis ofBull 60, p 172 Illinois, zinc and zinc works inAnn 2, p xxix; MR 1882, pp 346, 347, 365-367, 378-381; MR 1883-84, p 475; MR 1885, p 273; MR 1886, pp 154, 155; MR 1887, p 113; MR 1888, p 92; MR 1889-90, p 89

392 PUBLICATIONS OF THE U. S. GLOLOGICAL SURVEY. [BULL 100.

Inclusion in diorite from near Peekskill, New York, analysis of......Bull 60, p 158 Incrustations from Nevada, analyses of......Bull 27, pp 69-70 Independence lake, California, surveyed as a reservoir site. . Ann 11, 11, pp 174-175, 181 India, Cambrian rocks ofBull 81, p 378 India, coal area and output of, compared with those of other countries....MR 1882, p 5; MR 1885, p 11; MR 1886, p 235; MR 1887, p 189 India, diamond mines ofMR 1887, p 569 India, irrigation in......Ann 11, 11, 12, 276; Ann 12, 11, pp 363-561 India, map of (folding)Ann 12, 11, pocket India, topography, geology, meteorology, and forestry of Ann 12, 11, p 399 Indian territory, altitudes in.....Bull 5, p 104; Bull 76 Indian territory; Choctaw coal fields, description of the MR 1889-90, pp 207-214 Indian territory, coal area and statistics of .. MR 1882, pp 51-52; MR 1883-84, pp 12, 45; MR 1885, pp 11, 29; MR 1886, pp 225, 330, 265-266; MR 1887, pp 169, 171, 244-245; MR 1888, pp 169, 171, 260-261; MR 1889-90, pp 207-214; MR 1891, pp 180, 232-233 Indian territory, Coal measures of, columnar section of the MR 1889-90, p 212 MR 1885, pp 80, 90-91; MR 1886, pp 378, 384, 397; MR 1887, pp 383, 389, 400; MR 1888, pp 395, 400, 409-410; MR 1891, pp 360, 360, 380 Indian territory, Cretaceous rocks of......Bull 82 Indian territory, fossils fromAnn 8, 11, p 898 Indian territory, manganese production of.....MR 1891, pp 127, 134-135 Indian territory, mineral springs ofBull 32, p 123 Indian territory, minerals of, the useful......MR 1882, p 681; MR 1887, p 730 Indian territory, Neocene beds ofBull 84, p 301 Indiana, boundary lines of, and formation of from territory northwest of Ohio Indiana, building stone from, statistics of MR 1882, p 451; MR 1887, p 516; MR 1888, p 540; MR 1889-90, pp 374, 390-393; MR 1891, pp 461, 462, 464, 465 Indiana, clay, brick, and pottery industry of......MR 1882, pp 467, 471; MR 1883-84, pp 696, 701; MR 1885, pp 416, 421; MR 1886, pp 568, 575; MR 1887, pp 535, 537, 547; MR 1888, pp 559, 566; MR 1891, p 510 Indiana, coal area and statistics of......Ana 2, p xxviii; MR 1882, pp 52-55; MR 1883-84, pp 12, 43-45; MR 1885, pp 11, 29; MR 1886, pp 225, 230, 261-265; MR 1887, pp 169, 171, 237-243; MR 1888, pp 169, 171, 256-260; MR 1889-90, pp 146, 205-207; MR 1891, pp 180, 226-232 163-164; MR 1885, pp 378, 384, 395-397; MR 1887, pp 383, 389, 398-400; MR 1888, pp 395, 400, 409; MR 1891, pp 360, 366, 379 XVI, pp 27, 31, 37, 60, 87, 193, 200, 206, 209, 210, 217, 218, 223 Indiana, geologic and paleontologic investigations inAun 5, pp 21, 23; Ann 6, p 35; Ann 8, 1, p 142; Ann 9, pp 85, 86 105; Ann 10, 1, p 149; Ann 11, 1, p 74; Ann 12, 1, p 88 Indiana, geologic section of northern MR 1888, p 505 Indiana, geologic structure of.....Anu 11, 1, pp 623-653 Indiana, geologic maps of, listed......Bull 7, pp 80, 82, 87, 88 Indiana, glacial investigations in.....Ann 3, pp 322, 328, 330-333; Ann 7, pp 157, 207 131, 133, 134, 135, 136, 137; MR 1883-84, p 252; MR 1885, pp 182, 184, 186; MR 1886, p 18; MR 1887, p 11; MR 1888, pp 14, 23; MR 1889-90, pp 10, 12, 17; MR 1891, pp 54, 55, 61



Indiana; limestone from Adams, Howard, and Lawrence counties, analyses of ... MR 1889-90, pp 392-393 Indiana; limestone from Bedford, analysis of......Bull 42, p 140 Indiana, mineral springs of.....Bull 32, pp 134-141; MR 1883-84, p 981; MR 1885, p 537; MR 1886, p 716; MR 1887, p 683; MR 1888, p 626; MR 1889-90, p 526; MR 1891, pp 603, 605 Indiana, mining laws of MR 1886, pp 746-750 Indiana, natural gas field of..... Ann. 11, 1, pp 579-742 1887, pp 466, 485-489; MR 1888, pp 485-486, 499-506; MR 1889-90, pp 367-372; MR 1891, p 438 Indiana, rock formations of......Bull 80, p 139 Indiana; the glacial boundary in western Pennsylvania, Ohio, Kentucky, Indiana, and Illinois.....Bull 58 Indiana; the Trenton limestone as a source of petroleum and inflammable gas Indiana and Ohio, limestones from, analyses of.....Bull 60, pp 160-162 Inducation of sandstones by enlargement of quartz fragments Bull 8, pp 13-17 Induration of sandstones by weathering......Bull 8, pp 12, 16, 42, 49 Infusorial earth, analyses of MR 1882, p 479; MR 1883-84, p 721; MR 1886, p 587 Infusorial earth, statistics of...... MR 1882, pp 479-480; MR 1883-84, pp 720-721; MR 1885, p 433; MR 1886, pp 587-588; MR 1887, p 554; MR 1888, pp 578-579; MR 1889-90, p 459 Inheritance by soils from rocks......Ann 12, I, pp 300-306 Insects, fossil, a classed and annotated bibliography of......Bull 69 Insects, fossil, geological distribution ofBull 31, pp 110-111 Insects, fossil, history and distribution of......Bull 31, pp 102-113 Insects, fossil, including myriapods and arachnids, systematic review of our present knowledge ofBull 31 Insects, fossil, index to the known Cenozoic, of the world......Bull 71, pp 237-734 Insects, fossil, index to the known Mesozoic, of the world Bull 71, pp 98-237 Insects, fossil, index to the known Paleozoic, of the world......Bull 71, pp 9-98 Insects, fossil, systematic review of our present knowledge of.....Bull 31, pp 32-101 Insects of special interest from Florissant, Colorado, and other points in the Tertiaries of Colorado and UtahBull 93 Intrusive igneous rocks, distribution of, in the Rocky mountains..... Mon XII, p 305 Intrusive igneous rocks of Electric peak, Yellowstone nat. park .. Ann 12, 1, pp 582-632 Intrusive igneous rocks of the Mosquito range and Leadville district, Colorado......Aun 2, p 226; Mon X11, pp 295-306 Inundated lands in the several states, approximate areas of Ann 10, 1, p 311 Invertebrate paleontology of the Eocene......Bull 83 Invertebrate paleontology of the Neocene......Bull 84 Invertebrates, fossil; a bibliography of Paleozoic Crustacea from 1698 to 1889Bull 63

394 PUBLICATIONS OF THE U. S. GEOLOGICAL SURVEY. [BULL 100.

Invertebrates, fossil; a classed and annotated bibliography of fossil insects.. Bull 69 Invertebrates, fossil; a review of the fossil Ostreidæ of N. A..... Ann 4, pp 273-430 Invertebrates, fossil; a review of the nonmarine fossil Mollusca of North America Ann 3, pp 403–550 Invertebrates, fossil; Brachiopoda and Lamellibranchiata of the Raritan clays Invertebrates, fossil; classified list of the species in the Raritan clays and Invertebrates, fossil; Cretaceous Mollusca from Vancouver idBull 51, pp 33-48 Invertebrates, fossil; fauna of the Braintree, Mass., argillites Bull 10, pp 43-49 Invertebrates, fossil; Gasteropoda and Cephalopoda of the Raritan clays and Invertebrates, fossil; historical geology of the quicksilver belt of California; Invertebrates, fossil; index to the known fossil insects of the world, including myriapods and arachnids.....Bull 71 Invertebrates, fossil, list of Cambrian, for the Eureka district... Mon VIII, pp 268-269 pp 279-281 Invertebrates, fossil, list of Devonian, for the Eureka district... Mon VIII, pp 274-278 pp 270-273 Invertebrates, fossil; lists of species of the upper Devonian, from Tompkins county, New York, to Bradford county, Pennsylvania......Bull 3, pp 9-29 Invertebrates, fossil; lists of species of the upper Devonian, of the Genesee section, New YorkBull 41, pp 31-102 Invertebrates, fossil; marine Eocene, fresh-water Miocene, and other fossil Mollusca of western North America.....Bull 18 Invertebrates, fossil; Mesozoic Mollusca from the southern coast of Alaska...Bull 51, pp 64-70 Invertebrates, fossil; new Cretaceous fossils from California......Bull 22 Invertebrates, fossil; new Mollusca from the Chico-tejon series of Cali-Invertebrates, fossil; notes on the Mesozoic and Cenozoic paleontology of California.....Bull 15 Invertebrates, fossil, of California, which have been identified with eastern Invertebrates, fossil, of the St. John formation contained in the Hartt collec-Invertebrates, fossil; on Mesozoic fossilsBull 4 Invertebrates, fossil; on the Cambrian faunas of North America....Bull 10; Bull 30 Invertebrates, fossil, on the fresh-water, of the North American Jurassic Bull 29 Invertebrates, fossil; on the higher Devonian faunas of Ontario county, New York......Bull 16 Invertebrates, fossil; on the relation of the Laramie Molluscan fauna to that of the succeeding fresh-water Eocene......Bull 34 хии, pp 226-232 Invertebrates, fossil; stratigraphy of the bituminous coal field of Pennsylvania, Ohio, and West Virginia.....Bull 65 Invertebrates, fossil; systematic review of our present knowledge of fossil insects, including myriapods and arachnids......Bull 31 Invertebrates, fossil; table of distribution of the middle Cambrian fauna...Bull 30, pp 45-48

٠

Invertebrates, fossil; Tertiary and Cretaceons strata of the Tuscaloosa, Tombigbee, and Alabama rivers; species mentioned......Bull 43 Invertebrates, fossil; the butterflies of Florissant, Colorado....Ann 8, 1, pp 433-474 Invertebrates, fossil; the fauna of the lower Cambrian or Olenellus zone.. Ann 10, 1, pp 509-763 Invertebrates, fossil; the geology of Nantucket; lists of species Bull 53, pp 34-38 Invertebrates, fossil; the Molluscan fauna of the Puget group......Bull 51, pp 49-63 Invertebrates, fossil; the present condition of knowledge of the geology of Texas; species mentionedBull 45 Invertebrates, fossil; the Texan Permian and its Mezozoic types of fossils, Invertebrates, fossil and recent; list of marine Mollusca between cape Hatteras and cape Roque.....Bull 24 Invertebrates, fossil and recent; on the Quaternary and recent Mollusca of the Iodine, bromine, and chlorine, the indirect estimation of, by the electrolysis of their silver salts, with experiments on the convertibility of the silver salts by the action of alkaline haloids.....Bull 42, pp 89-93 • Iowa, altitudes in.....Bull 5, pp 105-112; Bull 72, pp 195, 201, 214-217; Bull 76 Iowa; artesian wells at Dubuque......Aun 11, 11, p 262 Iowa, boundary lines of, and formation of stateBull 13, pp 31, 117-118 Iowa, brick industry ofMR 1887, pp 535, 538; MR 1888, pp 559-560 Iowa, building stone from, statistics of ... MR 1882, p 451; MR 1887, p 516; MR 1888, pp 540, 544; MR 1889-90, pp 373, 393-394; MR 1891, pp 461, 462, 464, 466 Iowa, Cambrian rocks ofBull 81, pp 187-188 Iowa, clay industry ofMR 1891, p 514 Iowa, coal area and statistics of... Ann 2, p xxviii; MR 1882, pp 55-56; MR 1883-84, pp 12, 45-46; MR 1885, pp 11, 30; MR 1886, pp 225, 230, 266-268; MR 1887, pp 169, 171, 245-253; MR 1888, pp 169, 171, 262-209; MR 1889-90, pp 147, 215-217; MR 1891, pp 180, 233-243 Iowa, Cretaceous rocks inBull 82, pp 142, 165 Iowa; driftless area of the upper Mississippi valley......Ann 6, pp 199-322 Iowa, formations of northeastern......Aun 11, I, p 234 Iowa, fossils fromAun 8, 11, p 895; Mon XVI, pp 62-63, 68, 174, 208 Iowa, geologic and paleontologic investigations inAum 5, p 20; Ann 6, p 31; Ann 7, pp 80, 157; Ann 8, 1, p 143; Ann 9, pp 106, 108-109; Ann 10, 1, pp 148-149; Ann 11, 1, p 104 Iowa, geologic maps of, listedBull 7, pp 89, 90, 91, 92 Iowa, gypsum production ofMR 1891, pp 580, 581 MR 1887, pp 11, 47-48; MR 1888, p 14 Iowa, limestone production of......MR 1891, pp 464, 466 MR 1883-84, p 982; MR 1885, p 537; MR 1886, p 716; MR 1887, p 684; MR 1888, p 627; MR 1889-90, p 527; MR 1891, pp 603, 605 Iowa, Pleistocene history of northeastern......Ann 11, I, pp 189-577 Iowa, rocks in, classification of the.....Bull 80, pp 139-140, 146, 153, 166 Iowa, sandstone production ofMR 1891, pp 461-462 Ann 10, 1, pp 93-94; Ann 11, 1, p 38; Ann 12, 1, p 29 Iowa; water from artesian wells at Story city, analyses ofBull 42, p 148

PUBLICATIONS OF THE U. S. GEOLOGICAL SURVEY. [BULL 100. 386

Heat expansion, literature of......Bull 92, pp 17-18 Heat of the Comstock lode, Nevada......Ann 2, pp 310-314; Mon 111, pp 228-265, 387-392; Mon 1V, pp 389-400 Heat. See, also, Temperature; Thermal. Heer (Oswald), biographical sketch of Ann 5, pp 378-379 Heights in the Dominion of Canada......Bull 6 pp xxxviii-xl, 403-566 Hesperornis, description and restoration of......Ann 3, pp 52-69 llickman group of rocks of Kentucky Bull 83, pp 71-72 Hidden (W. E.), hiddenite, the new emerald-green gem MR 1882, pp 502-503 Hidden (W. E.), the discovery of emeralds in North Carolina...MR 1882, pp 500-502 Highlands of New Jersey and New York, literature of the geology of the...Bull 86, pp 386, 387, 390, 391, 392, 396, 399, 400, 401, 402, 413, 414, 415 Hilgard (E. W.), the asphaltum deposits of California......MR 1883-84, pp 938-948 Hilgard (E. W.), the salines of Louisiana...... MR 1882, pp 554-565 Hill (R. T.), clay materials of the United States......MR 1891, pp 474-528 Hill (R. T.), present condition of knowledge of the geology of Texas......Bull 45 Hillebrand (W. F.), analyses of three descloizites from new localities......Bull 64, pp 24-28 Hillebrand (W. F.), associated rare minerals from Utah......Bull 20, pp 83-88 Hillebrand (W. F.), chemistry of the rocks and ores of Leadville, Colorado.... Mon XII, pp 585-608 Hillebrand (W. F.), descloizite (1) from Beaverhead county, Montana..... Bull 60. pp 130-131 Hillebrand (W. F.), mineralogical notes......Bull 55, pp 48-55 Hillelwand (W. F.), miscellaneons mineral notes......Bull 20, pp 89-99 Hillebrand (W. F.), new analyses of uraminite......Bull 90, pp 22-25 Hillebrand (W.F.), new mineral species from Colorado......Bull 20, pp 100-109 Hillebrand (W.F.), the occurrence of nitrogen in uraninite, and the composi-Hillebrand (W. F.), uraninites, North American, preliminary remarks on Bull 60, pp 131-133 Hillebrand (W.F.) and Cross (W.), contributions to the mineralogy of the Rocky mountainsBull 20 Hillebrand (W. F.) and Cross (W.), minerals from the basalt of Table mountain, Golden, ColoradoBull 20, pp 13-39 Hillebrand (W. F.) and Cross (W.), minerals from the neighborhood of Pike's Hillebrand (W. F.) and Melville (W. H.), on the isomorphism and composition of thorium and uranous sulphates......Bull 90, pp 26-33 Hillebrand (W. F.) and Washington (H. S.), notes on certain rare copper minerals from Utah.....Bull 55, pp 38-47 Hoffman (H.O.), recent improvements in desilverizing lead in the United Holden (E. S.), earthquakes in California in 1890 and 1891Bull 95 Holmes (W. H.), administrative report for 1884-85 Ann 6, pp 94-97 Holmes (W. H.), administrative report for 1885-86 Ann 7, pp 136-137

Holmes (W. H.), administrative report for 1886-87.....Ann 8, 1, pp 202-203 Holmes (W. H.), administrative report for 1887-88.....Anu 9, pp 143-144 Holmes (W. H.), administrative report for 1888-89 Ann 10, 1, pp 189-190 Holmes (W. H.), quoted on glaciers in the Rocky mountains Ann 5, pp 344-347 Hope valley, California, irrigation surveys in Anh 11, 11, pp 180-181 Hornblende, brown, from Pierrepont, New York, analysis ofBull 78, p 119 Hornblende, progress of alteration of, during metamorphism of massive rocks...Bull 62, p 216 Hornblende rocks, gabbros and associated, near Baltimore, Maryland......Bull 28 Hornblende, speculation on the "black border" of, in igneous rocks...... Mon III, pp 59-61 Hornblende-andesite from Hague volcano, Bogusloff island, Bering sea, Alaska, analysis ofBull 27, pp 63-64 Hornblende-andesite in Washoe district, Nevada, description and occurrence Hornblende-andesite of Washoe district, Nevada, its relation to diorite....Bull 17, pp 23-26 Hornblende-andesite, relation of, to pyroxene-andesiteBull 17, p 34 Hornblende-gneiss, probable derivation of, from eruptive rocks. Ann 10, 1, pp 360-362 Hornblende and pyroxene, intergrowth of, in glassy rocks Ann 12, 1, pp 610-617 Hot-spring waters, analyses of......Bull 9, pp 24, 27, 28, 30-35; Bull 42, p 148; Bull 60, p 174 Hot-spring waters of Yellowstone national park, character of the. Ann 9, pp 638-640 Hot springs in the Lahontan basin......Mon x1, pp 48, 49, 51-54, 60 Hot springs of Mono lake, California Ann 8, 1, pp 278, 288 Hot springs of Sulphur bank, California, origin and age of the Mon XIII, p 254 Hot springs of the Yellowstone national park Ann 9, p 628 Hot springs, travertine and siliceous sinter ofAnn 9, pp 613-676 Hot waters of Comstock lode, NevadaAnn 2, p 313; Mon 111, pp 286-287 Howe (H. M.), copper smeltingBull 26 Hilbnerite from Ouray county, ColoradoBull 20, p 96 Hudson bay, pre-Cambrian rocks of the region aboutBull 86, pp 209, 500 Huerfano beds, correlation of theBull 83, pp 142-146 Human remains in the auriferous gravels of CaliforniaBull 84, pp 221-222 Humboldt and other mountains of Nevada, literature of the geology of the Bull 86, pp 299-308 Humboldt group of rocks of Utah and Nevada.....Bull 84, pp 312-313, 315-316 Humidity as a disturbing factor in barometric hypsometry Ann 2, pp 425-427 Hunt (T. S.), system of classification for the pre-Paleozoic groups. Ann 7, pp 381-389; Bull 86, pp 462-466 Huntley (D. B.), list of ores, minerals, and mineral substances of industrial

Huronian definedBull 86, p 463 Huronian of the northwestern states, metamorphism in the Ann 5, pp 241-242 Huronian quartzites, genesis of and metamorphism inBull 8, pp 48-52 Huronian rocks, enlargements inBull 8, pp 23-37 pp 386-394, 402-409; Mon x1x, pp 31-40, 42-59, 61-66, 75-77 Huronian system, history of the term......Bull 86, pp 470-474 Huronian and Laurentian, relations of the Keweenawan rocks to theAnn 3, pp 156-173 Huronian and Laurentian, relatious of the Penokee iron-bearing series of Michigan and Wisconsin to the.....Ann 10, 1, pp 458-464 Huronian. See, also, Algonkian. Hyatt (A.), administrative report for 1889-90......Ann 11, I, pp 97-100 Hyatt (A.), administrative report for 1890-91Aun 12, 1, pp 111-112 Hydrography of the arid regions of the United States......Ann 10, 11, pp 36, 78-90; Ann 11, 11, pp 1-110; Ann 12, 11, pp 213-361 Hydrography the basis for a classification of topographic forms... Ann 7, pp 558-564 Hydrography. See, also, Drainage. Hydronephelite from Litchfield, Maine, description of......Bull 42, pp 31-34 Hydrozoa, description of species of, from the middle Cambrian of North America......Bull 30, pp 91-94 Hydrozoa of the Olenellus zone...... Ann 10, 1, pp 604-606 Hypersthene, analyses ofBull 1, p 29 Hypersthene in rhyolitic pumice Mon xx, p 381 Hypersthene, methods of isolation ofBull 1, p 27 Hypersthene-andesite and triclinic pyroxene in angitic rocks Bull 1, pp 19-38 Hypersthene-andesite from San Francisco mountains, analysis of Bull 42, p 139 Hypersthene-gabbro in Delaware, description ofBull 59, pp 10-15 Hypersthene-gabbro near Baltimore, Maryland, description of Bull 28, pp 18-26 Hypozoic. See Archean. Hypsometry, barometric, a new method of.....Ann 2, pp xxxviii-xl, 403-566 Ice age. See Glacial; Pleistocene. Ice dam, Pleistocene, of the Ohio......Bull 58, pp 17-38, 76-101 Iceland, fossil plants of, literature of theAnn 8, 11, p 830 Ichthyornis, description and restoration of Ann 3, pp 69-83 Idaho, altitudes inBull 5, pp 84-86; Bull 72, p 225; Bull 76 Idaho, boundary lines of, and formation of territoryBull 13, pp 32, 127 Idaho, Cambrian rocks of, correlation of the Bull 81, pp 161, 162, 320-323 MR 1885, pp 11, 26; MR 1886, pp 225, 230, 252; MR 1887, pp 169, 223; MR 1888, pp 169, 171, 241; MR 1889-90, pp 147, 195 Idaho, copper from, statistics of Ann 2, p xxix; MR 1882, p 229; MR 1883-84, pp 329, 342; MR 1885, p 210; MR 1886, p 112; MR 1887, p 69; MR 1888, p 54; MR 1889-90, p 60; MR 1891, pp 83, 84 Idaho, geologic investigations in Ann 7, p 78 Idaho, geologic maps of, listedBull 7, p 170 Idaho, glacial investigations in.....Ann 7, pp 178-179, 180

/•

WARMAN.]

ξ

INDEX.

Idaho, gold and silver from, statistics of Ann 2, p 385; MR 1882, pp 172, 174, 176, 177, 178, 182; MR 1883-84, pp 312, 313, 314, 315; MR 1885, pp 201, 203; MR 1886, pp 104, 105; MR 1887, pp 58, 59; MR 1888, pp 36, 37; MR 1889-90, p 49; MR 1891, pp 75, 76, 77 Idaho; irrigation problems along the Bear and Snake rivers.... Ann 11, 11, pp 238-239 Idaho, irrigation surveys, engineering, hydrography, segregations, etc., in Ann 10, 11, pp viii, 58, 88-89, 106-108; Ann 11, 11, pp 79-86, 102, 105, 106, 110 Idaho; latitude and longitude of Boise, determined.....Ann 11, I, p 129; Bull 70 MR 1883-84, pp 416, 424, 425; MR 1885, pp 248, 258; MR 1886, p 146; MR 1887, pp 107-108; MR 1888, p 88; MR 1889-90, p 80 Idaho, mineral springs ofBull 32, pp 181-182; MR 1891, p 604 Idaho, minerals of, the useful MR 1882, pp 770-771; MR 1887, pp 722-724 Idaho; Snake river; reservoirs and canal lines surveyed for irrigation pur-Idaho, tin ore inMR 1883-81, p 613 Iddings (J. P.), a group of volcanic rocks from the Tewan mountains, New Mexico, and the occurrence of primary quartz in certain basalts......Bull 66 Iddings (J. P.), microscopical petrography of the eruptive rocks of the Eureka Iddings (J. P.), Obsidian cliff, Yellowstone national park.....Ann 7, pp 249-295 Iddings (J. P.), the eruptive rocks of Electric peak and Sepulchre mountain, Yellowstone national parkAnn 12, 1, pp 569-664 Iddings (J. P.) and Hague (A.), development of crystallization in the igneous rocks of Washoe, Nevada, with notes on the geology of the district...Bull 17 Igneous rocks, assimilation of sedimentary masses by, discussion of the.... Mon XII, pp 308-313 Igneous rocks, associated, of the Newark systemBull 85, pp 66-77 Igneous rocks, classification of, facts bearing on the, derived from the study of the rocks of Electric peak and Sepulchre mountain, Yellowstone national Igneous rocks; comparison of Tertiary and Keweenawan eruptives..... Mon v, p 436 Igneous rocks, crystallization in the, of Washoe, Nevada, development of ... Bull 17 Igneous rocks, crystallization of, physical conditions in relation to .. Bull 66, pp 23-29 Igneous rocks; crystallization, unusual course of, in granitic magma. Ann 10, 1, p 357 Igneous rocks, decomposition of constituents of, by weathering .. Bull 62, pp 213-214 Igneous rocks, decomposition of, in the Mosquito range, Colorado..... Mon XII, p 356 Igneous rocks, decomposition of, in the Washoe district, character of the ... Mon III, pp 72-80, 209-218, 369-372 Igneous rocks; intrusive masses, contact metamorphism not marked about.....Mon хи, р 307 Igneous rocks; intrusive masses, distribution of, in the Rocky mts...Mon XII, p 305 Igneous rocks; intrusive masses; force of intrusion discussed Mon XII, p 298-300 Igneous rocks; intrusive masses of the Mosquito range and Leadville district, Colorado...... Ann 2, p 226; Mon XII, pp 295-306 Igneous rocks; intrusive masses; traps of New Jersey......Bull 67 Igneous rocks; intrusive masses. See, also, Laccolites. Igneous rocks; magmas considered as solutions......Bull 66, pp 26-29 Igneous rocks, metamorphism of, general discussion of the Bull 62, pp 34-63 Igneous rocks, mineral composition, gradations in, betweeen members of a group of......Bull 66, pp 17-19

٠,

Igneous rocks, nomenclature of; name asperite proposed....... Mon XIII, pp 151, 459 Igncous rocks of the Henry mountains, correspondence of the, to rocks of Colorado......Mon x11, pp 305-306, 359-363 Igneous rocks of the lake Superior district......Bull 86, pp 173-174 Igneous rocks; origin of massive rocks of California......Mon XIII, pp 164-175 Igneous rocks, petrographical description of, from near Baltimore, Maryland ... Bull 28 Igneous rocks, petrographical description of, from Coast ranges of Califor-Igneous rocks, petrographical description of, from Delaware......Bull 59 Igneous rocks, petrographical description of, from Eureka district, Nevada.....Ann 3, pp 273-280; Mon xx, pp 218, 335-394 Igneous rocks, petrographical description of, from Henry mts...Mon XII, pp 359-363 Igneous rocks, petrographical description of, from Keweenaw series......Ann 3, pp 101-115; Mon v, pp 34-133 Igneous rocks, petrographical description of, from Leadville district, Colorado......Ann 2, pp 221–224 Igneous rocks, petrographical description of, from Menominee and Marquette regions of Michigan......Bull 62 Igneous rocks, petrographical description of, from Mosquito range, Colorado....Mon хи, pp 74-89, 319-362 Igneous rocks, petrographical description of, from Washoe district, Nevada...Ann 2, pp 297-300 Igneous rocks; relations between gabbro and diorite in Baltimore region.....Bull 28, pp 34-49 Igneous rocks; relations of gneiss to granite, in northern Wisconsin Ann 10, 1, pp 362-364 Igneous rocks; relations of the igneous rocks of Washoe, Nevada......Bull 17 Igneous rocks; relations of the traps of the Newark system, New Jersey.....Bull 67 Igneous rocks, review of work of Geological Survey upon the Ann 10, 1, pp 45-49 Igneous rocks, succession of, in the Coast ranges of California... Mon XIII, pp 221-225 Igneous rocks, succession of, in the Eureka district, Nev. Ann 3, pp 273-276, 281-285 Igneous rocks, succession of, in the Washoe district, Nev. Mon III, pp 188-208, 380-338 Igneous rocks; structural features of the Keweenaw series......Anu 3, pp 116-131; Mon v, pp 134-151 Igneous rocks, structures of, amygdaloidal......Mon v, pp 134-139 Igneous rocks, structures of, columnar, in basalt of volcanic necks.. Ann 6, pp 172-174 Igneous rocks, structures of, columnar, in obsidian......Ann 7, p 257 Igneous rocks, structures of, defined......Bull 17, pp 14-15 Igneous rocks, structures of, discussion on the Mon XII, pp 302-304, 319-321 Igneous rocks, structures of, distinct from those of clastic rocks...... Bull 62, p 196 Igneous rocks, structures of, granitoid and porphyritic Mon XIII, pp 162-164 Igneous rocks, structures of, importance of understanding theBull 62, p 196 Igneous rocks, structures of; lamination of acid lavas, cause of Ann 7, pp 260, 286 Igneous rocks, structures of; lithophyse, origin of.....Ann 7, pp 279-290 Igneous rocks, structures of; micropegmatite (granophyre) in relation to Igneous rocks, structures of; spherulites, character and origin of......Ann 7, pp 262-264, 276-278

Igneous rocks, structures of, transitions in theBull 17

Igneous rocks. See, also, Eruptive rocks; Lava; Rocks.

Igneous rocks; traps in the Triassic formation of the Connecticut valley.....Ann 7, pp 462-468

Illinois; artesian wells at Rockford......Ann 11, 11, p 262 Illinois, boundary lines of, and formation of from territory northwest of Ohio riverBull 13, pp 28, 29, 113 1886, pp 540, 542; MR 1887, p 515; MR 1888, p 540; MR 1889-90, pp 374, 388-390; MR 1891, pp 461, 462, 464, 465 Illinois, clay, brick, and pottery industry in......MR 1882, pp 467, 471; MR 1883-84, p 700; MR 1886, p 568; MR 1887, pp 535, 537, 546; MR 1888, pp 558-559, 566; MR 1891, p 510 Illinois; clays from Henry county, analyses ofBull 27, pp 66-67 Illinois, coal area and statistics of.....Ann 2, p xxviii; MR 1882, pp 49-51; MR 1883-84, pp 12, 39-43; MR 1885, pp 11, 27-28; MR 1886, pp 225, 230, 253-261; MR 1887, pp 169, 171, 224-237; MR 1888, pp 169, 171, 242-256; MR 1889-90, pp 195-205; MR 1891, pp 179, 219-226 Illinois, coke in, manufacture of MR 1883-84, pp 160-163; MR 1885, pp 80, 89-90; MR 1886, pp 378, 384, 394-395; MR 1887, pp 383, 389, 398; MR 1888, pp 395, 400, 408-409; MR 1891, pp 360, 361, 378-379 Illinois, fossils from......Ann 8, 11, pp 892–893; Mon XVI, pp 62, 63, 185, 187, 191, 193, 198, 203, 208, 211, 213, 215, 218, 226; Bull 22, pp 23, 24, 25, 26, 29 Illinois; fulgurite from Whiteside county, analysis ofBull 42, p 140 Illinois, geologic and paleontologic investigations in.....Ann 5, pp 21, 23; Ann 6, p 35; Ann 7, p 84; Ann 8, 1, p 142; Ann 10, 1, p 129; Ann 11, 1, p 75; Ann 12, 1, p 88 Illinois, glacial investigations in Ann 3, pp 322-323, 331; Ann 7, p 157 Illinois, iron and steel from, statistics ofMR 1882, pp 120, 125, 129, 130, 133, 134, 135, 136, 137; MR 1883-84, p 252; MR 1885, pp 182, 184, 186; MR 1886, p 18; MR 1887, p 11; MR 1888, pp 14, 23, 25; MR 1889-90, pp 10, 12, 17; MR 1891, pp 54, 55, 61 MR 1883-84, pp 416, 426; MR 1885, p 248 Illinois, lime production of......MR 1888, p 555 Illinois; limestone from Cook county, analysis ofMR 1889-90, p 390 Illinois, limestone production of.....MR 1891, pp 464, 465 Illinois, mineral springs of......Bull 32, pp 142-144; MR 1883-84, p 981; MR 1885, p 537; MR 1886, p 716; MR 1887, p 683; MR 1888, p 626; MR 1889-90, p 526; MR 1891, pp 603, 605 Illinois, minerals of, the useful......MR 1882, pp 677-679; MR 1887, pp 725-727 Illinois, natural gas localities and statistics of MR 1885, pp 167-168; MR 1886, pp 511-513; MR 1887, pp 466, 494; MR 1889-90, p 367; MR 1891, p 438 Illinois, Tertiary deposits in......Bull 83, pp 73, 83 Illinois, topographic work in Awn 11, 1, p 39; Ann 12, 1, p 29 Illinois; the driftless area of the upper Mississippi valleyAnn 6, pp 199-322 Illinois; the glacial boundary in western Pennsylvania, Ohio, Kentucky, In-Illinois; water from a spring at M'Leansborough, analysis ofBull 60, p 172 Illinois, zinc and zinc works in Ann 2, p xxix; MR 1882, pp 346, 347, 365-367, 378-381; MR 1883-84, p 475; MR 1885, p 273; MR 1886, pp 154, 155; MR 1887, p 113; MR 1888, p 92; MR 1889-90, p 89

391

١

402 PUBLICATIONS OF THE U. S. GEOLOGICAL SURVEY. (BULL 100.

MR 1888, pp 506-509; MR 1891, p 438 Kentucky; peridotite of Elliott county......Bull 38; Bull 42, pp 136-137 Kentucky, petroleum in, localities and statistics of MR 1882, pp 189, 216; MR 1883-84, p 216; MR 1885, p 147; MR 1888, p 463; MR 1889-90, pp 292, 350-353; MR 1891, pp 405, 407, 434-435 Kentucky; phosphatic limestones of......Bull 46, pp 116-117 Kentucky, sandstone production of......MR 1891, pp 461, 462 Ann 6, p 9; Ann 7, p 51; Ann 8, 1, p 102; Ann 9, pp 54, 55; Ann 10, I, p 91; Ann 11, I, p 37; Ann 12, I, p 27 Kentucky; water from near Frankfort, analysis ofBull 64, p 57 Keratophyr from Marblehead neck, Massachusetts, analysis ofBull 78, p 121 Kerguelen land, silicified wood from.....Ann 8, 11, p 817 Kern river, California, hydrography of......Ann 12, 11, p 319 Kerr (W. C.), the minor metals of North Carolina......MR 1882, pp 659-661 Keweenaw series on Keweenaw point, lake Superior, the junction between the Eastern sandstone and the.....Bull 23 Keweenawan rocks of lake Superior, chronologic list of works that embrace Keweenawan rocks of the lake Superior basin, extent and general nature of the Ann 3, pp 93-188; Mon v, pp 24-409; Bull 86, pp 160-162 Keweenawan. See, also, Algonkian. King (C.), administrative report for 1880-81.....Ann 2, pp 44-46 King (C.), administrative report for 1881-82.....Ann 3, pp 3-9 King (C.), quoted, on glacers of mount Shasta...... Ann 5, pp 329-331 King (C.), production of precious metals in the United States....Ann 2, pp 331-401 King (C.), report as director for 1879-80..... Ann 1, pp 3-79 Kings river, California, hydrography of Ann 12, 11, p 320 Kingston group of rocks of New Brunswick......Bull 86, pp 232-238 Kirchhoff (C.), jr., copper, statistics of MR 1886, pp 109-139; MR 1887, pp 66-97; MR 1888, pp 43-77; MR 1889-90, pp 56-77; MR 1891, pp 81-102 Kirchhoff (C.), jr., lead, statistics of MR 1886, pp 140-153; MR 1887, pp 98-112; MR 1888, pp 79-91; MR 1889-90, pp 78-87; MR 1891, pp 103-110 Kirchhoff (C.), jr., the copper industry of the United States MR 1882, pp 213-257; MR 1883-84, pp 322-374; MR 1885, pp 208-243 Kirchhoff (C.), jr., the lead industry of the United States..... MR 1882, pp 306-323; MR 1883-84, pp 411-440; MR 1885, pp 244-271 Kirchhoff (C.), jr, the zinc industry of the United States...... MR 1882, pp 346-358; MR 1883-84, pp 474-491; MR 1885, pp 272-283 Kirchhoff (C.), jr., zinc, statistics of MR 1886, pp 154-159; MR 1887, pp 113-117; MR 1888, pp 92-96; MR 1889-90, pp 88-93; MR 1891, pp 111-116 Knowlton (F. H.), fossil wood and lignite of the Potomac formation......Bull 56 Knowlton (F. H.), Lesquereux's "Flora of the Dakota group," edited by ... Mon xvii Kotschubeite from California......Bull 61, pp 27-30 Kowak clays of Alaska.....Bull 84, pp 265-268 Kübel (S. J.), administrative report for 1890-91...... Ann 12, I, pp 138-140 Kunz (G. F.), American gems and precious stones, statistics of MR 1882, pp 483-499; MR 1883-84, pp 723-782; MR 1885, pp 437-444; MR 1886, pp 595-605; MR 1887, pp 535-579; MR 1888, pp 580-585; MR 1889-90, pp 445-448; MR 1891, pp 539-551 Kyanite from Clip, Arizona, analysis ofBull 78, p 120

INDEX.

Labradorian system of rocks in New HampshireBull 86, pp 351-355 pp 149, 155, 164, 190, 193, 296, 301, 305, 306 Lafayette formation of Virginia, North Carolina, South Carolina, Georgia, Alabama, Mississippi, Louisiana, and Texas, the features, history, etc., of the......Aun 12, I, pp 347-521; Bull 84, pp 66-67, 74, 80-81, 84-85, 159-160, 166-167, 170, 175, 189-191 Lagrange group of Tennessee and Kentucky..... Ann 12, I, pp 499-500; Bull 84, pp 170-172 Lahontan basin, analyses of waters of lakes and rivers of the Mon x1, p 225 Lahontan beds, volcanic dust from the, analysis ofBull 9, p 14 Lahontan, lake, chemical deposits of Ann 3, pp 211-215; Mon XI, pp 188-222 Lahontan, lake, crystallographic study of the thinolite ofBull 12 Lahontan, lake, geological history of......Ann 3, 189-235; Mon XI Lake Bonneville, contributions to the history of Ann 1, pp 23-25, 74-75 Ann-2, pp xvi-xvii, 167-200; Mon 1 Lake Bonneville, Molluscan fauna of.....Bull 11 Lake Bonneville, sediments of, analysis of the Ann 2, p 177; Mon I, pp 201-202 Lake Lahontan, chemical deposits of Ann 3, pp 211-215; Mon XI, pp 188-222 Lake Lahontan, crystallographic study of the thinolite ofBull 12 Lake Lahontan, geological history of..... Ann 3, pp 195-233; Mon xi Lake Mono, California, analysis of water ofAnn 8, 1, p 293; Bull 42, p 149 Lake Mono, California, description and history ofAnn 8, 1, pp 269-320 Lake Mono, California, obsidian of......Ann 7, p 292 Lake shores, topographic features of......Ann 2, pp 171-174; Ann 3, pp 204-208; Ann 5, pp 69-123; Mon 1, pp 23-89; Mon XI, pp 87-99 Lake Superior basin, geological maps of the Ann 3, pp 92-93, 172-173 Lake Superior, copper-bearing rocks ofAnn 1, pp 70-71; Ann 2, pp xxxi, xxxiv; Ann 3, pp 89-188; Mon v Lake Superior, fluctuations of, from 1870 to 1888.....Bull 72, p 18 Lake Superior sandstone.....Bull 86, pp 157-160 Lake Superior. See, also, Michigan; Minnesota; Wisconsin. Lake Tahoe as a reservoir site for irrigation purposes Ann 11, 11, pp 169-172 Lakes, freshening of, by desiccationAnn 2, pp 177-180; Ann 3, pp 224-230; Mon I, pp 208-209, 229, 258; Mon XI, pp 224-230 Lakes in the Great basin, chemistry ofAnn 4, pp 454-455 Lakes, Quaternary, of the Great basin, sketch of the.....Bull 11, pp 9-12 Lamellibranchiata; description of certain aberrant forms of the Chamidae from the Cretaceous rocks of Texas.....Bull 4, pp 5-9 Lamellibranchiata, description of species of, from the middle Cambrian of North America......Bull 30, pp 123-125

404 PUBLICATIONS OF THE U. S. GEOLOGICAL SURVEY. [BUIL. 100.

Lamellibranchiata, fossil, of the Raritan clays and greensand marls of New Lamellibranchiata from the Carboniferous of the Eureka district, Nevada......Mon viii, pp 225-254 Lamellibranchiata from the Devonian of the Eureka district, Nevada...... Mon VIII, pp 164-182 Lamellibranchiata from the lower Silurian of the Eureka district, Nevada...... Mon • VIII, pp 76-78 Lamellibranchiata of the Eocene.....Bull 83 Lamellibranchiata of the Great basinBull 11, pp 14-16 Lamellibranchiata of the higher Devonian of Ontario county, New York......Bull 16, pp 23, 24, 58-62 • Lamellibranchiata of the Olenellus zone......Ann 10, I, pp 614-615 Lamellibranchiates of New Jersey formations recognized in other localities, Lamellibranchiates, table showing the number of genera and species of, under each family occurring in each of the several marl-beds of New Jersey Mon xviii, pp 24-25 Lampblack, specific gravity of......Bull 42, pp 132-135 Landslides, classification of..... Anu 7, p 631 Lapidary work, aboriginal, in Oregon......MR 1891, p 551 La Plata mountains, literature of the geology of the......Bull 86, pp 323-324 Laramie formation, discussion of theBull 82, pp 145-153 Laramie group, historical review of opinion concerning the Anu 6, 406-433 Laramie group, recent collections of fossil plants from the Ann 6, pp 536-557 Laramie group, stratigraphy and correlation of the......Bull 82. pp 127, 148; Bull 83, pp 111-134, 145-146 Laramie hills, literature of the geology of the.....Bull 86, pp 272, 273, 275, 276 Laramie hills. See, also, Black hills. Laramie Molluscan fauna, the relation of the, to that of the succeeding freshwater Eocene and other groups......Bull 34 Laramie Ostreidæ.....Aun 4, pp 307-308 Laramie, Senonian, and Eocene plants, table of distribution of, and discus-Laramie. See, also, Cretaceous. Lassen peak district, California, geology of the......Ann 8. 1, pp 395-432; Bull 33 Latitudes and longitudes of certain points in Missouri, Kansas, and New Laumontite from Table mountain, Colorado, description and chemical composition of......Bull 20, pp 16-17 Laurentian, the original......Bull 86, pp 23-50, 497-498 Laurentian and Huronian, relations of the Keweenawan rocks to the Ann 3, pp 156-173 Laurentian and Huronian, relations of the Penokee iron-bearing series of Mich-458-464; Mon XIX, pp 45-46, 58, 59-61, 76-77 Laurentian. Sce, also, Algonkian; Archean. Lava cascades in the Grand canyon of the Colorado Mon 11, pp 85, 92, 106, 116

Lava flows, modern, of Mono valley, CaliforniaAnn 8, 1, pp 372-377 Lava, peculiar, from a late volcanic eruption in northern CaliforniaBull 79 Lavas, basaltic, of the Bonneville basin......Mon L, pp 319-336 Lavas from near Lassen peak, California, analyses of Bull 60, pp 155-157 Lavas of the Eureka district, Nevada, chemical composition of .. Mon xx, pp 264-267 Lavas of the Eureka district, Nevada, manner of occurrence of .. Mon xx, pp 243-249 Lavas, recent, of the San Jose valley, New Mexico Ann 6, pp 179-182 Law establishing and extending the United States Geological Survey.....Ann 1, pp 3-4; Ann 4, p xiii Law establishing the Irrigation Survey.....Ann 10, 11, p 38 Law, mining, historical sketch of...... MR 1883-84, pp 988-1004 Law, mining, of the states east of the MississippiMR 1886, pp 722-790 Law; tariff of March 3, 1883, schedules from theMR 1882, pp 777-787 Laws governing the printing and distribution of the publications of the Geological Survey. See pp 11-14 of this bulletin. Lead, argentiferous, the smelting of, in the far West......MR 1882, pp 324-345 Lead deposits of Cumberland and Derbyshire, England Mon VII, pp 67-68 Lead, desilverizing, in the U. S., recent improvements in ... MR 1883-84, pp 462-473 1883-84, pp 411-434; MR 1885, pp 244-262 Lead of foreign countries, statistics of MR 1882, pp 321-323; MR 1883-84, pp 434-440; MR 1885, pp 262-271 Lead-producing regions of the U. S MR 1887, pp 103-110; MR 1888, pp 85-89 Lead, production of, in the United States since 1825..... MR 1891, pp 103-104 Lead-silver deposits of the Leadville district, Colorado......Mon XII, pp 367-584 Lead slags, analyses and chemical properties of MR 1883-84, pp 447-460 MR 1883-84, pp 411-473; MR 1885, pp 244-271; MR 1886, pp 140-153; MR 1887, pp 98-112; MR 1888, pp 78-91; MR 1889-90, pp 78-87; MR 1891, pp 103-110 Leadville, Colorado, and vicinity, geological map ofAnn 2, pp 240-241 Leadville, Colorado, geology and mining industry of......Ann 1, pp 69-70; Ann 2, pp xx-xxiii, 201-290; Mon X11 Leadville, Colorado, mining district, brief description of the Ann 1, pp 17-22 Lepidolites of Maine, analyses and discussion of theBull 42, pp 11-21 Lepidomelane from Baltimore, analysis and description ofBull 55, pp 14-15 Lepidomelane from Maine, analysis and description of......Bull 42, pp 34-35; Bull 55, pp 15-16

405

406 PUBLICATIONS OF THE U. S. GEOLOGICAL SURVEY. [BULL 100.

Lesquereux (Leo), biographic sketch of Ann 5, pp 376-377 Lettering and conventional signs adopted for the topographic maps of the Levynite from Table mountain, Colorado, general description and chemical Liebenerite from Rapid city, South Dakota, analysis ofBull 78, p 120 Library of the Geological Survey, contents of, June 30, 1891...... Ann 12, J, p 143 Life history of lake Lahontan...... Mon x1, pp 238-249 Life, plant, past and present, of the earth, table and diagrams of, by types and geologic formations, with discussions thereof. Ann 5, pp 439-452 Lignite and fossil wood of the Potomac formation......Bull 56 Lignites. Sec, also, Coal. Lignitic deposits, the Ann 12, 1, pp 415-418 Lignitic group of Alabama, Mississippi, and Kentucky. Bull 83, pp 58-61, 67-68, 72-73 Lime, phosphate of, nature and origin of deposits ofBull 46 Lime, statistics of MR 1882, pp 458-459; MR 1883-84, pp 668-670; MR 1885. pp 410-413, MR 1886, pp 565-566; MR 1887, pp 532-534; MR 1888, pp 554-557 Limestone, analysis of, from Alabama, Chewacla, Lee county...., MR 1889-90, p 377 Limestone, analysis of, from California, San Benito county MR 1889-90, p 383 Limestone, analysis of, from Connecticut, Fairfield county MR 1889-90, p 386 Limestone, analysis of, from Illinois, Cook county MR 1889-90, p 390 Bull 60, pp 160-162; MR 1889-90, pp 392, 393 MR 1889-90, p 394 Limestone, analysis of, from Massachusetts, Berkshire county.....MR 1889-90, p 403 XIX, p 131 MR 1889-90, pp 406-407 Limestone, analysis of, from New Jersey, Hunterdon county MR 1889-90, p 410 Limestone, analysis of, from Ohio, various localities......Bull 55, p 80; Bull 60, pp 160-162; MR 1889-90, p 417 Limestone, analysis of, from Pennsylvania, twelve localities in MR 1889-90, pp 421-424 Limestone, analysis of, from Texas, El Paso county......MR 1889-90, p 432 Limestone, analysis of, from Virginia, Lexington......Bull 42, p 137 Limestone, analysis of, from West Virginia, below Wheeling Bull 9, p 17 Limestone, analysis of, from Wisconsin, Calumet and Winnebago counties..... MR 1889-90, р 439 Limestone, Carboniferous, of the Mosquito range, Colorado, description and Limestone, cherty, of the Penokee iron-bearing series, petrographical charac-Limestone from Bowling Green, Kentucky, compared with oölite from Port-Limestone, production of, in the United States in 1891...... MR 1891, pp 464-468

.

•

Limestone, white, of AlabamaBull 83, pp 64-66
Limestones, hydraulic, analyses of, from various localitiesMR 1891, p 531
Limonite from Canaan mt., West Virginia, analysis ofBull 9, p 18
Lindgren (W.) and Melville (W. H.), contributions to the mineralogy of the
Pacific coastBull 61
Liquid and solid, the continuity ofBull 96, pp 71-97
Liquids, subsidence of fine solid particles in Bull 36; Bull 60, pp 139-145
Liquids, the compressibility ofBull 92
Liquids, the volume thermodynamics ofBull 96
Lists. See Table.
Litchfield, Maine, minerals of
Literature of various branches of geology, palcontology, etc. See Bibliography.
Litharge, statistics of
Lithia micas, researches on theBull 42, pp 11-27
Lithium, a method for the separation of sodium and potassium from, by the ac-
tion of amyl alcohol on the chlorides, with some reference to a similar
separation of the same from magnesium and calciumBull 42, pp 73-88
Lithographic stone, analyses of
Lithographic stone from foreign countries
Lithographic stone, statistics ofMR 1882, pp 595-596;
MR 1883-84, pp 935-936; MR 1886, pp 690-691; MR 1889-90, pp 519-520
Lithoid tufa of Mono valley, California
Lithoidite of Obsidian cliff, Yellowstone national park
Lithological characters of Azoic, Laurentian, Huronian, etcBull 86, pp 167-170
Lithological characters of the strata in the Grand canyon
Lithological geology of the quicksilver deposits of the Pacific slopeAnn 8,
испортан долоду от оне дисколтот деровно от оне и испоскогорон. П. рр 967-972
Lithological structure of Obsidian cliff, Yellowstone nat. park Ann 7, pp 257-260
Lithological studies in the Archean of the northwestern statesAnn 5, pp 209-242
Lithology and stratigraphy of the Newark system
Lithology, importance of, to theory of ore-deposits
Lithology of the Keweenaw seriesAnn 3, pp 101-115; Mon v, pp 34-133
Lithology of the Pacific slope
Lithology of the Washoe district, Nevada
Lithology, use of, in establishing correlationsAnn 7, pp 378-390 Lithology, use of, in marking off the grander groups of strataAnn 7, p 377
Lithology. See, also, Petrography. Lithophysic in obsidian of Yellowstone national parkAnu 7, pp 265–272
Lithophyse in cosidian of Tenowstone national park
Littoral erosion, transportation, and deposition
Mon I, pp 29-60; Mon XI, pp 87-99
Lode, horse, etc., discussion of the meaning of
Loess as a brick material
Loess, chemical and mineralogical constitution ofAnn 6, pp 281-283
Loess, especially that of the Mississippi valleyAun 6, pp 278-307
Loess in Kansas
Loess in northeastern Iowa and contiguous territoryAnn 11, 1, pp 435-471
Loess of the lower Mississippi Ann 12, 1, pp 392-393
Loess, origin, features, composition, and distribution of theAnn 6,
pp 286-307; Ann 11, 1, pp 291-303
Loess, the, and its relation to the glacial driftBull 58, pp 101-104
Loess and clays, analyses of
Loess. See, also, Glacial.
Löllingite of Gunnison county, Colorado, occurrence, description, and chemical
composition ofBull 20, pp 89–93

•

408 PUBLICATIONS OF THE U. S. GEOLOGICAL SURVEY. [BUIL 100.

Long valley reservoir and irrigation-canal lines, Nev. Ann 11, 11, pp 177-178, 179, 182 Longitudes and latitudes of certain points in Missouri, Kansas, and N. M Bull 49 Lord (J. S.), Illinois coal......MR 1888, pp 242–256 Louisiana, boundary lines of, and admission of state Bull 13, pp 30, 104-105 Louisiana, brick industry of MR 1887, pp 536, 538; MR 1888, p 560 Louisiana, clay production of MR 1891, p 507 Louisiana, Eocene deposits ofBull 83, pp 75-76, 84 Louisiana, fossils from......Ann 8, 11, pp 880-881 Louisiana, geologic investigations in Ann 7, pp 103-104; Ann 12, I, p 75 Louisiana, geological maps of, listed......Bull 7, p 140 Louisiana, iron-ore deposits of......MR 1887, pp 50-51 Louisiana; iron regions of northern La. and eastern Texas. See p 323 of this Bull. Louisiana, marble from, analysis ofBull 60, p 160 Louisiana, minerals of, the useful......MR 1882, pp 686-687; MR 1887, p 736 Louisiana, Neocene beds of......Bull 84, pp 167-170 Louisiana, purchase of, from France......Bull 13, pp 19-21, 30-31 Louisiana, salt formations and statistics of .. MR 1882, pp 532-534, 554-565; MR 1883-84, pp 827, 841-842; MR 1885, pp 474, 480; MR 1886, pp 628, 636; MR 1887, pp 611, 620-621; MR 1888, pp 597-598, 604; MR 1889-90, pp 482, 488; MR 1891, p 577 Louisiana, sulphur deposits in MR 1885, p 496 Louisiana, topographic work inAnn 11, 1, p 40; Ann 12, 1, pp 24, 28, 31 Loup fork group of S. Dak., Neb., and Colo.....Bull 84, pp 292-293, 296-298, 304-305 Lustre exhibited by sanidine in certain rhyolitesBull 20, pp 75-80 Lycopodinese from the Carboniferous basins of southwestern Mo...Bull 98 pp 103-104 McChesney (J. D.), report of office work for 1879-80.....Ann 1, pp 9-13 McChesney (J. D.), disbursements made during 1886-87.....Ann 8, 1, pp 210-257 McChesney (J. D.), disbursements made during 1887-88..... Ann 9, pp 152-199 McChesney (J. D.), disbursements made during 1888-89.....Aun 10, I, pp 199-252 McChesney (J. D.), disbursements made during 1889-90......Ann 11, 1, pp 140-185 McChesney (J. D.), disbursements made during 1890-91....., Ann 12, I, pp 146-210 McGee (W. J.), administrative report for 1883-84......Aun 5, pp 34-41 McGee (W. J.), administrative report for 1884-85......Ann 6, pp 25-32 McGee (W.J.), administrative report for 1885–86.....Ann 7, pp 104–111 McGee (W. J.), administrative report for 1886-87.....Ann 8, I, pp 166-173 McGee (W. J.), administrative report for 1887-88......Ann 9, pp 102-110 McGee (W. J.), administrative report for 1888-89.....Ann 10, I, pp 148-158 McGee (W. J.), administrative report for 1889-90.....Ann 11, 1, pp 65-70 McGee (W. J.), administrative report for 1890-91......Ann 12, I, pp 70-77 McGee (W. J.), geology of the head of Chesapeake bay.....Ann 7, pp 537-646 McGee (W. J.), investigations relating to the Charleston earthquake Ann 9, pp 209, 298-299 McGee (W. J.), map showing the areal geology of the United States (preliminary compilation)......Ann 5, cover pocket, and pp xxviii-xxx, 36-38 McGee (W. J.), rock gas and related bitumens......Anu 11, I, pp 589-616 McGee (W. J.), the Lafayette formation Ann 12, I, pp 347-521 McGee (W. J.), the Pleistocene history of northeastern Iowa...Ann 11, 1, pp 189-577 McKinley (C.), account of the Charleston carthquake Ann 9, pp 212-225 Macrostructural metamorphism of massive rocks......Bull 62, pp 43-46, 201-204

K.

L

¢

	Madeira, fossil plants of, literature of the
	Madison river basin, hydrography of the
	Magmas, molten, considered as solutions
	Magmas of eruption, two, in the Eureka district, Nevada
·	Magnesia, analyses of
	Magnesium and calcium, separation of sodium and potassium from, by the
	action of amyl alcohol on the chloridesBull 42, pp 73-88
	Magnesium, statistics of
	Magnetic and electrical properties of the iron carburets
	Magnetic iron ore from near Bozeman, Montana, analysis ofBull 9, p 17
	Magnetite and hematite, occurrence of, in the Penokee iron-bearing rocksAnn
	10, 1, p 391
	Magnetization, effect of, on the viscosity and the rigidity of iron and of steel Bull 73,
	pp 105-119
	Magnetization, influence of hardness on
	Magnetization, thermoelectric effect of
	Mailloux (C. O.), electrolysis in the metallurgy of copper, lead, zinc, and other
	metals
	Maine; allanite from Topsham, description and analysis of
	Maine, altitudes inBull 5, pp 126-128; Bull 76
	Maine, boundary lines ofBull 13, pp 32-40
	Maine, brick industry of
	Maine, building stone from, statistics of MR 1882, pp 451, 452; MR 1887, p 513;
	MR 1888, pp 536, 538; MR 1889–90, pp 373, 396–398; MR 1891, pp 457, 458, 464, 466
	Maine, Cambrian rocks ofBull 81, pp 68-69, 267
	Maine; cipolite from Norway, analysis ofBull 9, p 12 Maine, copper from, statistics ofAnn 2, p xxix; MR 1882, pp 216, 230;
	MR 1883–84, p 329; MR 1885, p 210; MR 1886, p 112; MR 1887, p 69; MR 1888, p 54; MR 1889–90, p 60; MR 1891, pp 83–84
	Maine; damourite from Stoucham, description and analysis of
	Maine, fossils from
	Maine, geologic and paleontologic investigations in
	Anu 7, pp 62, 82, 157; Ann 8, 1, pp 126, 143; Aun
	9, pp 71,•77; Ann 10, 1, p 160; Ann 12, 1, p 66
	Maine, geological maps of, listedBull 7, pp 55, 56, 57
	Maine, gold and silver from, statistics of Ann 2, p 385; MR 1882, pp 172, 176,
	177, 178; MR 1883-84, p 312; MR 1886, pp 104, 105; MR 1887, p 58; MR 1888, p 36 Maine gravite production of MP 1801 pp 457 458
	Maine, granite production of
	125, 129, 131, 133, 134, 135, 136, 137; MR 1883-84, p 252; MR
	1885, pp 182, 184, 186; MR 1886, pp 17, 41–42; MR 1887, pp 11, 42; MR 1888, p 14; MR 1889–90, pp 10, 17; MR 1891, pp 27, 61
	Maine, lepidolites of
-	
	Maine; Litchfield, the minerals ofBull 32, pp 13-16; MR 1883-84, p 982; MR 1885,
	Maine, mineral springs of
	p 538; MR 1886, p 716; MR 1887, p 684; MR 1888,
	p 627; MR 1889–90, p 528; MR 1891, pp 603, 605
	Maine, minerals of, the usefulMR 1882, pp 687-690; MR 1887, pp 736-739
	Maine; mount Desert, geology of the island of
	Maine; petalite from Peru, description and analysis of
	Maine, precious stones mined for in
	pp 723–724, 744; MR 1885, p 437; MR 1886, p 595
	Maine, rocks of
	Maine; sea-coast swamps of eastern United StatesAnn 6, pp 353-398

. .

• .

•

410 PUBLICATIONS OF THE U. S. GEOLOGICAL SURVEY. [BUTL. 100.

Maine; topaz from Stoneham, analysis of.Bull 27, pp 9-15 Maine, topographic work in Ann 10, 1, pp 85, 88; Ann 11, 1, p 35; Ann 12, 1, p 25 Maine; water from Paris, analysis of......Bull 55, p 91 Malheur river basin, Oregon, hydrography of..... Ann 11, 11, pp 87-88, 106 Mammals, gigantic, an extinct order of (Dinocerata).....Ann 5, pp 243-302; Mon x Mammals of the Eocene in the Rocky mountain region Ann 5, pp 249-254 Mammoth hot springs, Yellowstone national park, analysis of water from . . Ann 9, p 639 Mammoth hot springs, Yellowstone national park, geological relations, deposits, etc., ofAnn 9, pp 628-650 Mammoth hot springs. See, also, Yellowstone national park. Man and the soil, action and reaction of......Ann 12, I, pp 329-345 Man; human remains in the auriferous gravels of California..... Bull 84, pp 221-222 Man, influence of physiography on......Aun 12, I, p 357 Man, interglacial, in OhioBull 58, pp 105-108 350-356; MR 1886, pp 198-207; MR 1887, pp 153-161; MR 1888, pp 133-143; MR 1889-90, p 130; MR 1891, pp 138-146 Manganese in steel.....Bull 25, p 13 Manganese silver ore, analyses ofMR 1883-84, pp 330-381 Manganese, statistics of MR 1882, pp 424-427; MR 1883-84, pp 550-566; MR 1885, pp 303-356; MR 1886, pp 180-213; MR 1887, pp 144-167; MR 1888, pp 123-143; MR 1889-90, pp 127-136; MR 1891, pp 126-146 Manganese and iron, ores of, analyses of Bull 55, pp 85-87; Bull 60, pp 164-169; Bull 64, pp 51-53; Bull 78, pp 127-128; MR 1891, pp 134, 135, 137, 140, 144 Manganiferous iron ore of lake Superior, analyses ofMR 1891, pp 128-129 Manhattan group of rocks in New York......Bull 86, p 397 Manitounuck group of rocks of Hudson bayBull 86, pp 212-213 Map notation and geologic nomenclature, conference of geologists and lithologists on, in January, 1889......Ann 10, 1, pp 56-67 Map. the topographic, of the United States, plan and description of theAnn 4, pp xiii-xxiv; Ann 6, pp xvi-xix; Ann 7, pp 3-8 Map work in the United States done by national and state organizations and by corporate and private enterprise, a sketch of the Ann 4, pp xiv-xx Map work, topographic, reports onAnn 3, pp xv-xvi; Ann 4, pp xili-xxiv, 3-16; Ann 5, pp xvii-xx, 3-14; Ann 6, pp xv-xix, 3-17; Anu 7, pp 3-8, 45-60; Ann 8, 1, pp 70-74, 97-122; Ann 9, pp 3-7, 49-69; Ann 10, 1, pp 5-9, 83-108 Maps; atlas sheets of the United States prepared by the Geological Survey and engraved to May 20, 1893, list of, by states. See pp 307-320 of this bulletin. Maps; geologic folios and sheets. See pp 305-306 of this bulletin. Maps, geological, of America, a catalogue of theBull 7 Maps, geological (arranged geographically): Map showing distribution of quicksilver deposits throughout the world Ann 8, 11, pp 968-969 Map, ontline, of Europe, showing the comparative thickness and depth of

deposition of the Cambrian and lower Silurian rocks in different areas...Ann 8, 11, pp 566-567 •

、

.

Maps, geological (arranged geographically)—continued.	
Map of European Russia, showing the phosphate beds	2
Map. hypothetical, of the North American continent at the beginning of	
lower Cambrian time Anu 12, 1, pp 546-547; Bull 81, pp 368-36	9
Map, hypothetical, of the North American continent at the beginning of	•
lower Silurian (Ordovician) timeAnn 12, 1, pp 566–56	7
Map, outline, of North America, with sections illustrating the compara-	•
tive thickness of the Cambrian in different provinces Ann 8, 11, pp 558-55	0
- //	9
Map showing the distribution by geological provinces of the Cambrian	_
strata as shown by surface outcrops in North America	
pp 510–511; Bull 81, pp 358–35	9
Map to illustrate the relative amount of sedimentation within the typical	
geologic provinces of North America during Cambrian timeAnn 12, 1	-
рр 532–533; Bull 81, pp 364–36	5
Map showing the distribution of Cretaceous formations of North Amer-	
ica	9
Map showing the outlines of the known Cretaceous regions of North	
America	3
Map, geological, of northern CanadaBull 86, pp 210-21	
Map, geological, of a portion of southern CanadaBull 86, pp 24-2	
Map, geological, of New Brunswick, Nova Scotia, and part of QuebecBul	
86, pp 224-22	
Map, geological, of NewfoundlandBull 86, pp 248-24	
Map of the Acadian area of the Newark system	
Map of the United States exhibiting the present status of knowledge re-	0
lating to the areal distribution of geologic groups (preliminary com-	
pilation)Ann 5, cover pocket and pp xxviii–xxx, 36-3	0
Map showing the distribution of the Eocene in the United StatesBull 83	
pp 146-14	(
Map showing the known distribution of the Neocene formations in the	_
United States	9
Map showing geographic distribution of fossil plants in the United	
States Ann 8, 11, pp 848-84	
Map, general, of the terminal moraine of the second glacial epochAnn 3	,
pp 314–31	5
Map of a portion of the terminal moraine of the second glacial epochAnn 3	,
pp 322–323, 346–347, 382–38	3
Map showing areas occupied by the Newark system	3
Map showing areal distribution of Columbia and Lafayette formationsAm	a
12, 1, pocke	t
Map of the glacial striæ of eastern United StatesAnn 7, pp 154-15	5
Map, general, of the drift of northeastern United States, showing the rela-	
tions of the driftless area	5
Map, geological, of the northeastern statesBull 86, pp 348-34	
Map showing glaciated region and Pleistocene water bodies of northern	
and eastern half of United States	9
Map, geological, of mount Desert island, MaineAnn 8, 11, pp 1060-106	
Map showing the Quaternary deposits of mount Desert island, Maine Ann 8	
II, pp.994-99. New realization of some Aug. Messachusette shewing distribution of	9
Map, geological, of cape Ann, Massachusetts, showing distribution of	
dikes, etc	1
Map, geological, of cape Ann, Massachusetts, showing distribution of	-
glacial scratches, etcAnn 9, pp 606-60	(
Map, geological, of cape Ann, Massachusetts, showing superficial de-	
posits	
Map, geological, of Martha's vineyard, showing substructureAnn 7, pp 308-30	9

.

.

~

•.

-

.

1

,

New realeries (amongoil reasonables) continued
Maps, geological (arranged geographically)—continued.
Map of Martha's vineyard, showing the surface geologyAnn 7, pp 308-309
Map of the island of Nantucket, showing the distribution of glacial and
post-glacial depositsBull 53, pp 2–3 Map of Connecticut valley and Southbury areas of the Newark systemBull
stap of connecticat varies and southoury areas of the Newark system
Map and section of Southbury area, Connecticut valleyBull 85, p 82
Map and section of SouthBury area, Connected tvaney
tion of
Map of Rockland county, N. Y., showing geologic formationsBull 67, p 40
Map of the New York-Virginia and other Newark areasBull 85, pp 20-21
Map of the New Torker light and other New Jersey
Map and sections showing relations of Granton trap to Palisade trap,
New JerseyBull 67, p 54
Map of a portion of northeastern New Jersey, showing the relations of the
Watchung traps
Map of Flemington, New Jersey, and vicinity, showing the extent and
position of the three trap masses
Map of Rocky hill, Ten mile run mountain, Lawrence brook trap and
vicinity, New JerseyBull 67, p 60
Map of the New Germantown trap region, New JerseyBull 67, p 36
Map of the region adjacent to the New Vernon trap, Long hill, and the
inner side of the terminal hook of the second Watchung mountain, New
JerseyBull 67, pp 34–35
Map of the region near Arlington and the Schuyler copper mine, north of
Newark, New Jersey, showing trapsBull 67, p 57
Map showing the relations of the Palisade trap north and northeast of
Hoboken, New JerseyBull 67, p 45
Map, stereogrammic, and sections of Cushetunk and Round mountains
and vicinity, New Jersey, showing trapBull 67, p 63
Map, stereogrammic, and sections of Snake hill, New JerseyBull 67, p 55
Map, geological, of part of northern New Jersey and adjacent portions of
New York and Penney ¹ vaniaBull 67, pp 2-3; Bull 85, pp 24-25
Map of the Delaware river region, New Jersey and Pennsylvania, show-
ing trap, etcBull 67, pp 62–63
Map of gabbro area in DelawareBull 59, pp 6-7
Map, geological, of the Baltimore gabbro-areaBull 28, pp 73-74
Map of the head of Chesapeake bay, showing the distribution of the Co-
lumbia formation Ann 7, pp 552-553
Map of the Richmond area of the Newark system
Map of the Newark areas in southwestern Va. and N. CBull 85, pp 22-23
Map, geological, of the southeastern states,Bull 86, pp 416-417
Map of a portion of North Carolina, showing phosphate bedsBull 46, pp 70-71
Map of a portion of South Carolina, showing phosphate bedsBull 46, pp 60-61
Map, geologic, of Florida
Map of Alabama, showing the distribution of Cenozoic and Mesozoic strata Bull
43, pp 134-135
Map of Alabama, showing the distribution of Eocene strata Bull 83, pp 60-61
Map showing the general distribution of the upper and middle Carbonif-
erous formations in the bituminous coal regions of Pennsylvania, West
Virginia, and Ohio
Map of llamilton county, Ohio, showing situation of glacial terrace in
which paleolith was formed
Map showing glacial boundary in Ohio
Map, geological, of portions of Ohio and Indiana
Map, geologic, of Indiana, showing gas and oil fieldsAnn 11, 1, pp 620–621

.

Maps, geological (arranged geographically)-continued. Map showing approximate topography of the Trenton limestone in west-Map, hypsographic, of the Trenton formation in Indiana .. Ann 11, 1, pp 648-649 Map of southern Indiana, showing glacial boundary......Bull 58, p 65 Map of southern Illinois, showing glacial boundaryBull 58, pp 70-71 Map, preliminary geological, of the NorthwestAnn 5, pp 180-181; Mon x1x, pp xx-1 Map, preliminary geological, of the Northwest (smaller arca).....Ann 10, I, pp 348, 349 Map, geological, of the original Huronian rocks......Bull 86, pp 34-35 Map, geological, of the lake Superior basin Ann 3, pp 92-93; Mon v, pp 24-25; Bull 86, pp 52-53 Map of the lake Superior basin, designed to show the structure and extent of the Keweenawan trough.....Ann 3, pp 172-173; Mon v, pp 410-411 Map, geological, of the northwestern coast of lake Superior Ann 3, pp 140-141; Mon v, pp 262-263 Map, geological, of Keweenaw point, MichiganAnn 3, pp 116-117; Mon v, pp 162-163 Map, outline geological, of the Marquette regionBull 62, pp 14-15 Map, geological, of the Porcupine mountains, MichiganAnn 3, pp 132-133; Mon v, pp 208-209 Map, geological, Brooks and Pumpelly's, of the upper peninsula of Michi-Map, geological, of the region between the Ontonagon river, Michigan, and Numakagon lake, Wisconsin.....Ann 3, pp 138-139; Mon v, pp 224-225 Map, diagrammatic, of drift currents adjacent to the driftless area......Aun 6, pp 312-313 Map, geological, of central Wisconsin, designed to indicate the character of the ante-Potsdam land surface Ann 7, pp 404-405 Map, geological, of the driftless region of the upper Mississippi and envi-Map, Quaternary, of the driftless area of the upper Mississippi and environs Ann 6, pp 258–259 Map of the Green bay loop (Wisconsin) of the terminal moraine of the second glacial epochAnn 3, pp 316-317 Map showing positions of exposures of Keweenawan rocks in the upper Map showing glacial flood plain of the Chippewa river......Ann 6, pp 308-309 Map, general geological, of the Penokee region Ann 10, 1, pp 350-351; Mon XIX, pp 2-3 Map, geological, of the Penokee-Gogebic iron region Ann 7, pp 422-423 Map of exposures at West branch of Montreal river, Wis...Mon XIX, pp 178-179 x1x, pp 20-21 XIX, pp 520-521 Map, geological, Barnes and Whitney's, of region between Agogebic lake XIX, pp 522-523 Map and section showing position of rock exposures at Tyler's fork, Wis... Mon x1x, pp 177-178 Map, outline geological, of the Menominee iron region......Bull 62, pp 24-25

Map, geological, of Gunflint lake and vicinity, Minuesota...Ann 10, 1, pp 508-509

414 PUBLICATIONS OF THE U. S. GEOLOGICAL SURVEY. (BULL. 100.

Maps, geological (arranged geographically)-continued. Map, geological, of northeastern Minnesota......Ann 7, pp 418-419 Map of the upper beaches and deltas of the glacial lake Agassiz...Bull 39, pp 2-3 Map showing position of the exposures of Keweenawan rocks and Potsdam sandstone along the lower portions of Snake and Kettle rivers, Min-3, pp 156-157; Mon v, pp 328-329 Map showing regular deformations of northeastern Iowa and contiguous territory...... Ann 11, 1, pp 346-347 Map of topographic areas of northeastern Iowa, showing drift, loess, and other topography Ann 11, I, pp 360-361 Map showing representative paha in northeastern Iowa....Ann 11, I, pp 404-405 Map, tectonic, of northeastern Iowa, showing distribution of ice and water in glacial times......Ann 11, 1, pp 564-565, 566-567, 568-569, 570-571 Map showing principal lakes and rivers of northeastern lows during the Map showing primeval forests and swamps of northeast Iowa.. Ann 11, I, pocket Map showing indurated formations of northeastern Iowa.....Ann 11, 1, pocket Map showing Pleistocene deposits of northeastern Iowa......Ann 11, 1, pocket Map, geological, of part of the great Sioux reservation, Dakota...Bull 21, at end Map, geological, of southwest Kansas.....Bull 57, pp 2-3 Map, geological, of Leadville and vicinity, Lake county, Colorado...... Ann 2, pp 240-241; Mon XII, atlas sheets xiii, xiv Map, geological, of a portion of northwestern Colorado and adjacent parts of Utah and Wyoming......Ann 9, pp 684-685 Map, geological, of the region of Sepulchre mountain, Yellowstone national park.....Ann 12, 1, pp 664–665 Map, geological, of portions of Colorado and New Mexico....Bull 86, pp 308-309 Map, geological, of portions of Montana, Idaho, Wyoming, and Dakota...Bull 86, pp 258-259 Map, geological, of northwestern New Mexico......Aun 6, pp 128-129 Map, geological, of a portion of the Old river bed, Utah......Mon 1, pp 194-195 Map of the mouths of Little and Dry Cottonwood canyons, Utah, showing Map of the Old river bed, showing former connection of Great salt lake Map of lake Bonneville, showing its extent at the date of the Provo shore-Map of lake Bonneville, showing lines of recent faulting Mon 1, pp 352-353 Map of lake Bonneville, showing local variations of the vertical interval Map of lake Bonneville, showing the deformation of the Bonneville shore-Map of lake Bonneville, showing the deformation of the Provo shoreline Map of lake Bonneville, showing the distribution of basalt.. Mon I, pp 334-335 Map of lake Bonneville, showing the glaciated districts of the Bonne-Map of lake Bonneville, showing the present hydrographic divisions of 268-269; Mon I, pp 6-7; Mon XI, pp xiv-1

Maps, geological (arranged geographically)-continued. Map of the northwestern part of the Great basin, showing fault lines, etc Ann 4, pp 442–443 Map of the northwestern part of the Great basin, showing Quaternary lakes, etc..... Ann 4, pp 438-439 Map, geological, of Utah and Nevada.....Bull 86, pp 286-287 Map of Carson desert, Nevada, showing lake Labontan beach...Mon x1, pp 44-45 Map of lake Lahoutan, a Quaternary lake of northwestern Nevada Ann 3, pp 204-205; Mon XI, pocket Map of lake Lahontan, showing water area and boundary of hydrographic basin Mon x1, pp 30-31 Map showing depth of lake Lahontan at highest water stage ... Mon XI, pp 32-33 х, pp 274-275 Map showing pre-Quaternary fault lines in the Lahontan basin. . Mon XI, pp 28-29 Map showing water surface of lake Lahontan at the thinolite stage...... Mon x1, pp 192-193 Map of Walker lake, Nevada, showing Lahontan beach, etc ... Mon XI, pp 70-71 Map showing the Mono basin in Quaternary time.....Ann 8, 1, pp 328-329 II, atlas sheet II Map showing the distribution of volcanic areas around the borders of the Plateau country.....Ann 6, pp 118–119 Map, sketch, of the western part of the Plateau province, showing the faults Map, sketch, showing the distribution of the strata and the cruptive rocks in the western part of the Plateau province......Ann 2, pocket Map, geological, of the Colorado plateau and San Francisco moun-Map, geological, of Arizona and part of New Mexico Bull 86, pp 326-327 atlas sheet XIII Map, geological, of the Mesozoic terraces of the Grand canyon district and atlas sheets XI, XII, XIV Map, geological, showing the Kanab, Kaibab, Paria, and Marble canyon platforms......Mon II, atlas sheet XXII · Map, geological, showing the southwestern portion of the Mesozoic ter-Map of the Grand canyon platform and the surrounding Mesozoic forma-Map, geological, of the Eureka district, Nevada......Ann 3, pp 240-211; Mon xx, atlas sheet IV pp 22-23; Mon VII, pp 4-5; Mon XX, pp 116-117 atlas sheet XIV Map, geological, of Virginia, Nevada, and immediate vicinity ... Ann 2, pp 292-293 Map, geological, of a cinder-cone region in northern California. Bull 79, pp 22-23 Map, geological, of Lassen peak district, California......Ann 8, 1, pp 406-407 Map, geological, of the Clear lake district, Cal...... Mon XIII, atlas sheet III Map, geological, of the Knoxville district, Cal......Mon XIII, atlas sheet v

Map, geological, of the Knoxville district, Cal....... Mon XIII, atlas sheet v Map, geological, of the New Almaden district, Cal....... Mon XIII, atlas sheet vii

-116 PUBLICATIONS OF THE U. S. GEOLOGICAL SURVEY. [BULL. 100.

Maps, geological (arranged geographically)-continued. . Map, geological, of the Sulphur bank district, Cal..... Mon XIII, atlas sheet IV Map showing morainal embankments of Parker and Bloody canyons, Cali-Map showing the rock formations in the neighborhood of the Great west-Map showing the rock formations in the neighborhood of the Oathill Map, sketch, showing distribution of quicksilver mines in California. Ann 8, 11, pp 966-967 Map of eastern Washington, showing geologic formationsBull 40, at end Map showing the known distribution of the Neocene formations in Alaska.....Bull 84, pp 268-269 Marble from Georgia, Pickens county, analysis ofMR 1889-90, p 387 Marble from Louisiana, analysis ofBull 60, p 160 MR 1883-84, pp 665-667; MR 1885, pp 398, 402-404; MR 1886, pp 539, 541-546, 554-556; MR 1887, pp 517-520, 525-527; MR 1888, pp 541-543, 550-551; MR 1889-90, pp 375-376; MR 1891, pp 456, 468-471 Marble canyon, Grand canyon district, description of the .. Ann 2, p 71; Mon 11, p 10 Marcou (J.) and Marcou (J. B.), catalogue of geological maps of America....Bull 7 Margarite from near Gainesville, Georgia, description and analysis of....Bull 9, p 11 Marine Eocene, fresh-water Miocene, and other fossil Mollusca of western Marl, Arcadia, of Florida.....Bull 84, pp 131-132 Marl from Pyramid lake, Nevada, analysis ofBnll 9, p 14 Marl from Trego county, Kansas, analysis of......Bull 27, p 71 Marls, greensand, and Raritan clays of New Jersey, Brachiopoda and Lamel-Marls, greensand, and Raritan clays of New Jersey, Gasteropoda and Cephalo-Marls, greensand, of N. J., paleontological equivalents of the ... Mon XVIII, pp 31, 32 MR 1883-84, p 808; MR 1885, p 464; MR 1886, pp 619-620; MR 1887, p 592; MR 1888, pp 595-596; MR 1889-90, p 454; MR 1891, p 4 Marquette and Menominee regions of Michigan, the greenstone-schist areas of Marquette series of lake Superior Mon x1x, pp 470-472; Bull 86, pp 189-190 Marsh (O. C.), administrative report for 1882-83 Ann 4, pp 41-42 Marsh (O. C.), administrative report for 1883-84 Ann 5, pp 49-50 Marsh (O. C.), administrative report for 1884-85 Ann 6, pp 71-72 Marsh (O. C.), administrative report for 1885-86 Aun 7, pp 111-113 Marsh (O. C.), administrative report for 1886-87 Ann 8, 1, pp 173-174 Marsh (O. C.), administrative report for 1887-88 Ann 9, pp 114-115 Marsh (O. C.), administrative report for 1888-89 Aun 10, 1, pp 158-159 Marsh (O. C.), administrative report for 1889-90Ann 11, I, pp 101-102 Marsh (O. C.), administrative report for 1890-91 Ann 12, 1, pp 118-119 Marsh (O. C.), Dinocerata, a monograph of an extinct order of gigantie

F

Name $(0, 0)$ report is mampined of the Diposet of the second se
Marsh (O. C.), gigantic mammals of the DinocerataAnn 5, pp 243-302
Marshall (W. L.), hypsometric method ofAun 2, pp 519-550
Marshes, marine, formation and fertility of Ann 12, 1, 317-320
Marshes, salt, catalogue of the larger, of New Eng. and Long id. Ann 6, pp 390-398
Marshes, salt-water, process of development ofAnn 6, pp 363-373
Marshes. See, also, Swamps.
Martha's vineyard, classification of the strata ofBull 84, pp 35-38
Martha's vineyard, Cretaceous deposits ofBull 82, pp 86-87
Martha's vineyard, geology of Ann 7, pp 297-360
Martha's vineyard, phosphates ofBull 46, p 78
Martha's vineyard, surveys of, by H. L. Whiting
Martyn (W.), pyrites, statistics of
Maryland, altitudes inBull 5, pp 129–132; Bull 76
Maryland, boundary lines ofBull 13, pp 82-85
Maryland, brick industry ofMR 1887, pp 536, 538; MR 1888, pp 560, 566
Maryland, building stone from, statistics of
MR 1887, p 518; MR 1888, pp 536, 538, 541; MR 1889–90,
pp 373, 398-400; MR 1891, pp 457, 459, 461, 462, 464, 466
Maryland, Cambrian rocks of
Maryland, chromium industry of MR 1882, p 428; MR 1883-84, p 567; MR 1885, p 358
Maryland, clay production of
Maryland, coal area and statistics of Ann 2, p xxviii; MR 1882, pp 58-60;
MR 1883-84, pp 12, 49-50; MR 1885, pp 11, 33-34; MR 1886, pp 225,
230, 272–279; MR 1887, pp 169, 171, 263–270; MR 1888, pp 169, 171,
280–283; MR 1889–90, pp 146, 221–225; MR 1891, pp 180, 255–259
Maryland, Cretaceous deposits ofBull 82, pp 88–89
Maryland; dolomite marble from Cockeysville, analysis of Bull 60, p 159
Maryland, Eccene formations in
Maryland, fossils fromAnn 4, pp 309-310, 314; Ann 8, 11, pp 870-872
Maryland; gabbros and associated hornblende rocks occurring in the neighbor-
hood of BaltimoreBull 28
Maryland; gahnite from Montgomery county, analysis ofBull 9, p 9
Maryland, geologic and paleontologic investigations in Ann 7, pp 67, 110, 123;
Ann 8, 1, pp 167, 184, 185, 188; Ann 9, pp 115, 122; Ann 10, pp 152-
154; Ann 11, I, pp 66, 68, 116; Ann 12, I, pp 72, 76, 117, 120, 122
Maryland; geology of the head of Chesapeake bayAnn 7, pp 537-646
Maryland, granite production of
Maryland, iron and steel from, statistics of Ann 2, p xxviii; MR 1882, pp 120, 125,
129, 130, 131, 133, 134, 135, 136, 137; MR 1883-84, p 252; MR 1885,
pp 182, 184; MR 1886, pp 18, 33, 77; MR 1887, p 11; MR 1888,
pp 14, 23; MR 1889-90, pp 10, 17; MR 1891, pp 12, 27, 54, 55, 61
Maryland; iron ore, brown, from near Timonium, analysis ofBull 27, p 72
Maryland, lime production ofMR 1887, p 533; MR 1888, p 555
Maryland, limestone production ofMR 1891, pp 464, 466
Maryland, marble production ofMR 1891, pp 468-469
Maryland, mineral springs ofBull 32, pp 51-53;
MR 1889–90, p 528; MR 1891, pp 603, 605
Maryland, minerals and rocks from, analyses ofBull 64, pp 41-43
Maryland, minerals of, the useful MR 1882, pp 690-693; MR 1887, pp 739-742
Maryland, Neocene beds ofBull 84, pp 49-55
Maryland, Newark system in
Maryland, ocher production of
Maryland; Potomac or younger Mesozoic flora
Maryland, sandstone production of
Maryland; sandstone, Triassic, from near Hancock, analysis of
Bull. 100 -27

.

`

•

Maryland; serpentine from Harford county, analysis of MR 1889-90, p 400 Maryland, slate production ofMR 1891, pp 472-473 Maryland, topographic work in Ann 5, p 7; Ann 6, p 8; Aun 9, pp 52, 55; Ann 12, 1, p 26 Maryland, websterite from, analysis ofBull 78, p 122 Massachusetts, altitudes in Bull 5, pp 133-137; Bull 76 Massachusetts; Braintree argillites, fauna of theBull 10, pp 43-49 Massachusetts, boundary lines of, and cession of territory to general govern-Massachusetts, brick industry of..... MR 1887, pp 536, 538; MR 1888, pp 560, 566 Massachusetts, building stone from, statistics ofMR 1882, pp 451-452; MR 1887, pp 513, 521; MR 1888, pp 536, 538; MR 1889-90, pp 373, 400-403; MR 1891, pp 457, 459, 461, 462, 464, 466 Massachusetts; Cambrian, literature of the lower......Ann 10, I, pp 534-537, 543 Massachusetts, Cambrian rocks in, correlation of the......Bull 81, pp 72-78, 88-90, 93-94, 268-274, 381 Massachusetts; cape Ann, the geology of Anu 9, pp 529-611 Massachusetts, copper production of......MR 1882, p 231 Massachusette; feldspar from Hoosac tunnel, analysis of......Bull 55, p 79 Massachusetts; feldspars from Greylock mountain, analyses of Bull 55, p 79 Massachusetts; fossil fishes and fossil plants of the Triassic rocks of New Jersey and the Connecticut valley..... Mon XIV Massachusetts, fossils from......Ann 8, 11, pp 851-852; Ann 10, 1, pp 572-575, 612, 615, 617-622, 624, 631, 637, 650; Bull 10, pp 43-49 Massachusetts, geologic and paleontologic investigations in Ann 6, pp 19, 20, 21, 22, 24, 36; Ann 7, pp 60-61, 63, 84; Ann 8, 1, pp 124-125, 126, 127; Ann 9, pp 71, 72, 75, 117, 122; Ann 10, I, pp 115, 116, 117, 118, 170; Ann 11, 1, pp 62-63, 64, 115; Ann 12, 1, pp 54, 67, 69, 120, 121, 126 Massachusetts, geological maps of, listed Bull 7, pp 52, 53, 54, 56, 57 Massachusetts, glacial investigations in.....Ann 3, pp 377, 379, 380; Ann 7, p 157 Massachusetts; granite from Bradford and Worcester, analyses of ... MR 1889-90, p 401 Massachusetts, granite production of......MR 1891, pp 457-459 Massachusetts, iron and steel from, statistics of......Ann 2, p xxviii; MR 1882, pp 120, 125, 129, 130, 131, 133, 134, 135, 136, 137; MR 1883-84, p 252; MR 1885, pp 182, 184, 186; MR 1886, pp 17, 42; MR 1887, pp 11, 42; MR 1888, p 14; MR 1889-90, pp 10, 17; MR 1891, pp 12, 27, 61 Massachusetts; keratophyr from Marblehead neck, analysis of......Bull 78, p 121 Massachusetts, lime production of. MR 1887, p 533; MR 1888, p 555 Massachusetts; limestone from Berkshire county, analysis of..... MR 1889-90, p 403 Massachusette, limestone production of.....MR 1891, pp 464, 466 Massachusetts, maritime soils from, analyses of......Bull 27, pp 68-69 Massachusetts, mineral springs of.....Bull 32, pp 21-23; MR 1883-84, p 982; MR 1885, p 538; MR 1886, p 717; MR 1887, p 684; MR 1888, p 627; MR 1889-90, p 528; MR 1891, pp 603, 605 Massachusetts, minerals of, the useful.....MR 1882, pp 693-695; MR 1887, pp 742-745 55, pp 89-90 Massachusetts; Martha's vineyard, phosphates ofBull 46, p 78 Massachusetts; Martha's vineyard, report on the geology of Ann 7, pp 297-363 Massachusetts; Nantucket, the geology of.....Bull 53 Massachusetts, ocher production of......MR 1891, p 595 Massachusetts, pyrites from, statistics bf......MR 1883-84, p 878; MR 1885, p 503; MR 1886, p 654

ŀ

Massachusetts, rocks of.....Bull 80, pp 35, 253, 255 Massachusetts, salt from, statistics of.....MR 1882, pp 532-534 Massachusetts; sandstone from Maynard, Worcester, and Kibbe, analyses of....MR 1889-90, p 402

Massachusetts; sandstone from Maynard, Worcester, and Kibbe, analyses of MR 1889-90, p 402 Massachusetts; sea-coast swamps of eastern United States......Aun 6, pp 353-398 Massachusetts surveyed topographically by cooperation of the state......Ann 5, p xviii; Ann 6, p 4 Massachusetts, topographic work in.....Ann 5, pp 3-4; Ann 6, pp 3-5; Ann 7, pp 46-48; Ann 8, 1, pp 98-99; Ann 9, pp 50-51 Massachusetts; Triassic formation of the Connecticut valley, structure of Massalongo (Abramo), biographical sketch of.....Ann 5, pp 379-380 Massive rocks, especially those of Cal., origin of the Mon XIII, pp 164-175, 459 Mattes of Leadville, Colorado, analyses and assays of the Mon XII, pp 723-725 Maxwell's theory of viscosity, tensile, drawn, and other strains in their bearing on......Bull 94, pp 17-29 Measurements of rainfall......Ann 11, 11, pp 23-30 Mechanism of solid viscosity......Bull 94 Medicine bow range, literature of the geology of the......Bull 86, pp 272-277, 504 Melting-point and pressure of mercury, measurement of the Bull 92, pp 76-77 Molville (W. H.), metacinnabarito from New Almaden, California.... Bull 78, pp 80-83 Melville (W. H.), mineralogical notes......Bull 90, pp 38-40 Melville (W. H.), powellite, a new mineral speciesBull 90, pp 34-37 Melville (W. H.) and Hillebrand (W. F.), on the isomorphism and composition of thorium and uranous sulphates......Bull 90, pp 26-33 Melville (W. H.) and Lindgren (W.), contributions to the mineralogy of the Pacific coast......Bull 61 Menominee and Marquette regions of Michigan, the greenstone-schist areas of the.....Bull 62; Bull 86, passim Merced river, California, hydrography of the......Ann 12, 11, p 322 Mercuric sulphide, solution and precipitation of Mon XIII, pp 269, 419-437, 474 Mercury, electrical conductivity of, the effect of pressure on the Bull 92, pp 68-77 Mercury. See, also, Quicksilver. Meridian-Claiborne deposite......Ann 12, 1, pp 413-415 Merrimack group of rocks in New Hampshire......Bull 86, pp 353-355 Mesas in the Plateau country......Ann 6, p 127 Mesilla valley, N. M., irrigation possibilities and problems in . . . Ann 12, 11, pp 279-281 Mesolite from Table mountain, Colorado, general description and chemical composition ofBull 20, p 35 Mesozoic fossils from Texas and Alaska......Bull 4 Mesozoic Mollusca from the southern coast of the Alaskan peninsula. Bull 51, pp 64-70 Mesozoic strata in CaliforniaBull 19, pp 9-10, 20-21; Bull 51, pp 11-13 Mesozoic types of fossils from the Texan Permian......Bull 77 Mesozoic and Cenozoic paleontology of California......Bull 15 Mesozoic. See, also, Cretaceous; Jura-trias.

420 PUBLICATIONS OF THE U. S. GEOLOGICAL SURVEY. [BUIL 100.

Metacinnabarite from CaliforniaBull 61, pp 22–23 Metacinnabarite from New Almaden, California......Bull 78, pp 80-83 Metallic-paint production, statistics ofMB 1891, pp 596-598 Metallurgy of copperBull 26; MR 1882, pp 257-280 Metallurgy of copper, lead, zinc, etc., electrolysis in the..... MR 1882, pp 627-658 Metallurgy of nickel......MR 1882, pp 415-420 Metallurgy of the Leadville region, Colorado. . Ann 2, pp 285-290; Mon XII, pp 609-751 Metals, precious, of Eureka, Nevada......Mon VII Ann 2, pp xxxiv-xxxvii, 331-401; MR 1882, pp 172-185; MR 1883-84, pp 312-321; MR 1885, pp 200-207; MR 1886, pp 104-108; MR 1887, pp 58-65; MR 1888, pp 36-42; MR 1889-90, pp 48-55; MR 1891, pp 74-80 Metals, precious. See, also, Gold; Precious metal; Silver. Metamorphic origin of schistose and massive rocks discussedAnn 10, I, pp 362-364; Mon XIX, pp 107-111, 116-126 Metamorphic rocks; crystalline schists, metasomatic origin of.....Ann 10, 1, p 434 Metamorphic rocks; mica schists derived from greywacke..... Ann 10, 1, pp 431-434 Metamorphic rocks of the Animikie series.....Ann 10, I, pp 402-408 pp 56-59, 63, 74-87, 181-182, 455-458; Bull 19, pp 7-12 Metamorphic rocks; phthanite in the Coast ranges of Cal..... Mon XIII, pp 105-108 Metamorphic rocks; porphyroids of MichiganBull 62, pp 119-122 Metamorphic rocks; quartzite, Huronian, genesis of......Bull 8, pp 48-52 Metamorphic rocks, review of work of Geological Survey upon the .. Ann 10, I, pp 49-51 Metamorphic rocks of the Penokee series derived from sedimentary rocks...Ann 10, 1, pp 365-402, 423-435, 439-444; Mon x1x, pp 107-111, 116-126 Metamorphic rocks; schistose structure, pressure in relation toBull 59, p 43 Metamorphic rocks, structures in, produced by dynamic action...Bull 62, pp 206-208 Metamorphic, volcanic, and Cretaceous rocks of northern California, general Metamorphism; alteration of diorite to gabbro near Baltimore, Md. Bull 28, pp 33-49 Metamorphism; alteration of topaz to damourite at Stoneham, Me., Bull 27, pp 9-15 Metamorphism; contact phenomena of traps of N. J..... Bull 67, pp 25-31, 34, 45-53 Metamorphism; derivation of serpentine and other rocks near Baltimore, Maryland......Bull 28, pp 50-59 Metamorphism, dynamic, in eruptive rocks, a contribution to the subject of .. Bull 62 Metamorphism in relation to depth Ann 10, I, pp 457-458 pp 56-59, 63, 74-87; Bull 19, pp 7-8 Metamorphism in the Coast ranges of California, conditions attending..... Mon XIII, pp 129-139 Metamorphism in the Coast ranges of California, eras of Mon XIII, pp 131, 187, 210 Metamorphism in the Huronian of the northwestern states......Ann 5, pp 241-242 Metamorphism, macrostructural, of massive rocks.......... Bull 62, pp 46-50, 204-208

L

WARMAN.]

INDEX. Metamorphism, mineralogical, of massive rocksBull 62, pp 50-63, 208-217

Metamorphism; new structures produced by dynamic action Bull 62, pp 206-208 Metamorphism not marked about intrusive rocks of Mosquito range, Colo-Metamorphism of Archean igneous rocks in Delaware......Bull 59 Metamorphism of eruptive rocks......Bull 28, pp 9-11 Metamorphism of eruptive rocks_review of knowledge concerning.. Bull 62, pp 34-63 Metamorphism of igneous rocks of Yellowstone parkAnn 12, I, pp 658-659 Metamorphism of massive rocks, three types ofBull 62, p 43 Metamorphism, products ofBull 62, pp 209-213 Metamorphism resulting in soils......Ann 12, pp 250-268 Metamorphism; subacrial decay of rocks......Bull 52, pp 12-34, 39-42 Metamorphism; the gneiss-dunyte contacts of Corundum hill, North Carolina, in relation to the origin of corundum......Bull 42, pp 45-63 Metamorphism; the greenstone-schist areas of the Menominee and Marquette regions of Michigan.....Bull 62, pp 64-217 Metamorphism, value of the microscope in the study of......Bull 62, pp 34-40 Metasomatic origin of crystalline schists...... Ann 10, I, p 434 Meteoric irons, two new, and an iron of doubtful nature......Bull 42, pp 94-97 Metcorite, a new, from Mexico......Bull 64, pp 29-30 Meteorites from Johnson county, Ark., and Allen county, Ky Bull 55, pp 63-64 Meteorites, seven new, descriptions and analyses of......Bull 78, pp 91-97 Meteorites, two new, descriptions and analyses of......Bull 90, pp 45-46 Meters for stream measurementAnn 11, 11, pp 6–14 Moxican cement, ancient, analysis of.....Bull 27, p 72 Mexico; bismuthinite from Sinaloa, description and analysis ofBull 90, p 40 Mexico, copper production of MR 1883-84, pp 356, 373; MR 1885, p 229; MR 1886, p 128; MR 1887, p 87; MR 1888, p 73; MR 1891, pp 101, 102 Mexico, Cretaceous deposits ofBull 82, pp 201–202 Mexico, fossil plants of, literature of the Ann 8, 11, pp 825-826 Mexico, geological maps of, list of......Bull 7, pp 144-145 Mexico, gold and silver production of, compared with that of other countries MR 1883-84, pp 319-320 MR 1885, p 264; MR 1887, pp 99-100; MR 1888, pp 79-81

Mexico, mining law of MR 1883-84, p 999 Mica andesite from a canyon on the east side of San Mateo mountain, New Mexico, analysis ofBull 42, p 139 Mica group, a theory of the.....Bull 64, pp 9-19 Mica group, studies in the.....Bull 55, pp 13-18 Mica mining in North Carolina......MR 1887, pp 661-671 Mica schist derived from greywacke, Penokee series......Ann 10, 1, pp 431-434 MR 1885, pp 518-520; MR 1886, pp 5, 7, 9; MR 1887, pp 660-671; MR 1888, pp 614-615; MR 1889-90, pp 474-475 Micas, vermiculites, and chlorites, on the constitution of certain...Bull 90, pp 11-21

422 PUBLICATIONS OF THE U.S. GEOLOGICAL SURVEY [BULL. 100.

Michigan, altitudes inBull 5, pp 138-146; Bull 72, p 204; Bull 76 Michigan; Archean formations of the northwestern states Ann 5, pp 175-242 Michigan, boundary lines of, and formation of, from territory northwest of

Ohio riverBull 13, pp 28-29, 113-114 Michigan, brick industry of MR 1887, pp 536, 538; MR 1888, pp 560-561, 566 Michigan, bromine industry of MR 1885, p 487; MR 1886, p 642; MR 1887, p 626; MR 1888, p 613; MR 1889-90, p 493; MR 191, p 579 Michigan, building stone from, statistics of MR 1882, p 451; MR 1888, pp 540, 544; MR 1889-90, pp 373, 403; MR 1891, pp 461, 462, 464, 466 Michigan, coal area and statistics of Ann 2, p xxviii; MR 1883-84, pp 12, 50-51; MR 1885, pp 11, 34-35; MR 1886, pp 225, 230, 279-280; MR 1887, pp 169, 270-271; MR 1888, pp 169, 171, 284-285; MR 1889-90, pp 146, 226; MR 1891, pp 180, 260 Michigan; copper-bearing rocks of lake Superior, nature, structure, and extent of the Ann 3, pp 93-188; Mon v Michigan, copper from, statistics of Ann 2, p xxix; MR 1882, pp 215, 216, 218-220; MR 1883-84, pp 327, 329, 331-334; MR 1885, pp 210, 211-214; MR 1886, pp 112, 113-116; MR 1887, pp 69, 70-74; MR 1888, pp 53, 54-57; MR 1889-90, pp 59-64; MR 1891, pp 83, 85, 86 Michigan, fossils from......Ann 8, 11, pp 893-894; Mon XVI, pp 121, 126, 177, 178, 206 Michigan, geologic and paleontologic work in.....Ann 3, p 20; Ann 4, pp 24-25; Ann 5, pp 24-25; Ann 6, p 44; Ann 7, p 71; Ann 8, 1, pp 135, 137-138; Ann 9, pp 72, 80-81, 85; Ann 10, 1, pp 123-124; Ann 11, 1, p 78; Ann 12, 1, pp 85-86 Michigan, geologic maps of, listedBull 7, pp 77, 78, 79, 80, 81, 82, 83, 87, 87, 88 Michigan, glacial investigations in.....Ann 3, pp 322-337; Ann 7, p 157 Michigan, gold and silver statistics of Ann 2, p 385; MR 1882, pp 176, 177, 178; MR 1887, p 59; MR 1888, p 37; MR 1889-90, p 49; MR 1891, pp 75, 76 Michigan, gypsum deposits and industry of.....MR 1882, p 527; MR 1883-84, pp 810-811; MR 1885, p 462; MR 1886, p 621; MR 1887, pp 595, 601; MR 1889-90, p 465; MR 1891, pp 580, 581 pp 120, 125, 129, 130, 131, 133, 134, 135, 136, 137; MR 1883-84, pp 252, 264-266, 267-268; MR 1885, pp 182, 188; MR 1886, pp 14, 18, 62-72; MR 1887, pp 11, 16, 34-39; MR 1888, pp 14, 17, 23; MR 1889-90, pp 10, 17; MR 1891, pp 12, 16, 54, 55, 61 Michigan, iron-ore mines of, total production to date of the larger....MR 1891, p 16 Michigan, lime production of......MR 1887, p 533; MR 1888, p 555 Michigan, limestone production ofMR 1891, pp 464, 466 pp 188-190; MR 1887, p 151; MR 1888, pp 124, 128; MR 1891, p 135 Michigan, Menominee and Marquette regions of, the greenstone-schist areas of MR 1885, p 538; MR 1886, p 717; MR 1887, p 684; MR 1888, p 627; MR 1889-90, p 529; MR 1891, pp 603, 606 Michigan, minerals of, the useful......... MR 1882, pp 695-697; MR 1887, pp 745-747 Michigan, natural gas consumption in.....MR 1891, p 438 Michigan; novaculite from Marquette, analysis ofBull 60, p 151 Michigan; observations on the junction between the Eastern sandstone and the Keweenaw series on Keweenaw point, lake Superior......Bull 23 Michigan; on secondary enlargements of mineral fragments in certain rocks, mostly from Michigan, Wisconsin, and Minnesota......Bull 8 Michigan; on the classification of the early Cambrian and pre-Cambrian formations: a brief discussion of principles, illustrated by examples drawn Michigan; Penokee iron-bearing series of Michigan and WisconsinAnn 10, 1, pp 341-508; Mon x1x

.

•

.

Michigan, salt from, statistics of MR 1882, pp 532–534, 535–537; MR 1883–84,
pp 827, 828-830; MR 1885, pp 474-476; MR 1886, pp 629-632; MR 1887, pp
611-614; MR 1888, pp 597-600; -MR 1889-90, pp 483-484; MR 1891, pp 574-575
Michigan, salt-making inAnn 7, pp 504, 505, 507, 519-521
Michigan, sandstone from, analysis ofBull 27, p 66
Michigan, sandstone production of
Michigan, strata in, succession ofBull 80, pp 41, 175, 177-178
Michigan, topographic work inAnn 11, I. p 38; Ann 12, I, p 29
Michigan and Wisconsin, rocks from Menominee river, analyses of Ball 55, p 81
Micropegnatitic structure in granite-porphyry
Micropegnatitic structure in rhyolite
Microscope, quantitative determination of silver by means of the Ann 6, pp 323-352
Microscope, value of the, in the study of metamorphismBull 62, pp 34-36
Microscopic investigation of rocks
Microscopic netrography. See Petrography.
Microscopic studies in the Archean formations of the northwestern statesAnn 5,
pp 209–242
Microscopical characters of the rock forming Obsidian cliff, Yellowstone na-
tional park
Microstructural metamorphism of massive rocksBull 62, pp 46-50, 204-208
Middle park beds, ColoradoBull 83, p 137
Miliolite limestone of FloridaBull 84, pp 104-105
Mineral, a probably new, from Colorado, description ofBull 20, pp 107-109
Mineral and economic resources of Martha's vineyard Ann 7, pp 353-360
Mineral association of fayalite and lithophysæAnn 7, pp 279-282
Mineral enlargements in rock alterationBull 8, pp 37-52
Mineral fragments of certain rocks, secondary enlargement ofBull 8
Mineral notes, miscellancousBull 20, pp 89–99
Mineral paints, analyses of
Mineral paints, statistics of
Mineral phosphates; apatites and phosphorites, descriptions ofBull 46, pp 22-59
Mineral resources, general, and lesser metalsAnn 1, p 74
Mineral resources of the West Ann 11, 11, p 210
Mineral, rock, and ore analyses
Mineral species, new, from ColoradoBull 20, pp 100-109
Mineral springs of the United States, lists and analyses of theBull 32
Mineral springs of Knoxville district, California
Mineral springs of Lahontan basin
Mineral springs, salinity of, in connection with Molluscan lifeBull 11, pp 30-38
Mineral statistics of the United States in 1882Ann 4, pp 63-68; MR 1882
Mineral statistics of the United States in 1883-84 Ann 6, pp 89-92; MR 1883-84
Mineral statistics of the United States in 1885 Ann 7, pp 38-39, 131-134; MR 1885
Mineral statistics of the United States in 1886Ann 8, I, pp 85-87, 195-200; MR 1886
Mineral statistics of the United States in 1887 Ann 9, pp 27-28, 134-140; MR 1887
Mineral statistics of the United States in 1888 Ann 10, 1, pp 52-53, 182-188; MR 1888
Mineral statistics of the United States in 1889-90Ann 11, 1, pp 130-131; MR 1889-90
Mineral statistics of the United States in 1891Ann 12, J, pp 130-131; MR 1891
Mineral waters, action of, in formation of oresMon XII, p 563 Mineral waters, action of, in silicificationMon XIII, p 137
Mineral waters, analyses of Ann 8, 11, p 621; Ann 9, pp 639, 673;
Bull 27, pp 75–76; Bull 42, pp 147–149; Bull 55, p 92; Bull 60, pp 171–174
Mineral waters, chemical action of
Mineral waters, concentrated, treatment of, in analysisBull 47, pp 25-28
Mineral waters, statistics of
MR 1885, pp 536-543; MR 1886, pp 715-721; MR 1887, pp 680-687;
MR 1888, pp 623–630; MR 1889–90, pp 521–535; MR 1891, pp 601–610

.

.

.

	Mineralizing agents, effects of, upon crystallization of igneous magmasAnn 12, 1, pp 658-659
	Mineralogical composition and structure of peridotite of Elliott county, Ken-
	tucky
	Mineralogical constitution of the locss
	Mineralogical metamorphism of massive rocksBull 62, pp 50-63, 208-217
•	Mineralogical metamorphism; progress of alteration of original mineralsBull 62,
	pp 214–217
	Mineralogical notesBull 55, pp 48-55; Bull 60, pp 129-137
	Mineralogical variations in volcanic rocks from Tewan mountains, New Mex- icoBull 66, pp 17–19
	Mineralogy of the Pacific coast, contributions to the
	Mineralogy of the Rocky mountains, contributions to theBull 20
	Minerals, alteration of, in Comstock lode
	. Minerals, associated rare, from UtahBull 20, pp 83-88
	Minerals, certain rare copper, from Utah, notes on
•	Minerals composing lithophyseAnn 7, pp 266–272
	Minerals, effects of dynamic action onBull 62, pp 205–206
	Minerals from the basalt of Table mountain, Golden, ColoradoBull 20, pp 13-39
	Minerals from the neighborhood of Pike's peakBull 20, pp 40-73
	Minerals, new, in Knoxville district, California
	Minerals of Eureka district, NevadaMon vII, p 184
	Minerals of Litchfield, MaineBull 42, pp 28-38
	Minerals of North Carolina, analyses ofBull 74, pp 1-85
	Minerals of Redington mine, Knoxville district, California Mon XIII, pp 284-286
	Minerals of Ruby hill, Eureka district, Nevada
	Minerals of the crystalline metamorphics of the Coast ranges Mon XIII, pp 74-87
	Minerals of the granite of Wisconsin and MichiganAnn 10, 1, p 355
	Minerals, origin ofMon XII, pp 569-584
	Minerals, secondary, and their originBull 62, pp 209-214
	Minerals and rocks from Maryland, analyses ofBull 64, pp 41-43
	Mines, classification of
	Mining and metallurgy of zinc in the United States
	Mining and milling on the Comstock lode, Nevada, mechanical appliances
	used inAnn 1, pp 50–52, 72
	Mining and miners, Comstock
	Mining, coal-, industry, general view of theMR 1882, pp 1-7
	Mining geology of Eureka district, NevadaAnn 4, pp 221-251; Mon VII
	Mining industry, geology and, of Leadville, Colorado Ann 2, pp 201-290; Mon XII
	Mining law, historical sketch of MR 1883-84, pp 988-1004; MR 1886, pp 722-790
	Minnesota, altitudes in Bull 5, pp 147-154; Bull 72, pp 198-200, 206-214; Bull 76
	Minnesota; Archean formations of the northwestern statesAnn 5, pp 175-242
	Minnesota; artesian wells of the Red river valleyAnn 11, 11, pp 267-268
	Minnesota, boundary lines of, and formation of stateBull 13, pp 118-119 Minnesota; brick clay from New Ulm, analysis ofBull 60, p 151
	Minnesota, brick industry of
	Minnesota, building stone from, statistics of MR 1882, p 451; MR 1887, p 516; MR
	1888, p 540; MR 1889-90, pp 373, 403-405; MR 1891, pp 457, 459, 461, 462, 464, 466
	Minnesota, Cambrian rocks ofBull 81, pp 181-187, 334
	Minnesota, California rocks of
	Minnesota cement, hydraulic, product of
	Minnesota cement, hydraune, product of
	Minnesota, easy production of
	Minnesota; copper-bearing rocks of lake Superior, nature, structure, and ex-
	tent of the
	101. 0. mo

Minnesota; driftless area of the upper Mississippi valley Ann 6, pp 199-322 Minnesota, feldspars from gabbros from, analyses of......Bull 78, p 122 Minnesota, fossils from......Ann 8, 11, p 895 Minnesota, geologic and paleontologic investigations in.....Anu 4, pp 30-31; Ann 5, pp 21, 25-26; Ann 6, pp 40-44, 74, 75; Ann 7, pp 69-71, 72, 80, 81; Ann 8, 1, pp 135-137, 143; Ann 9, pp 72, 81, 82, 85; Ann 10, I, pp 123, 124, 125, 126; Ann 11, I, pp 75, 78, 104 Minnesota, geologic maps of, listed.....Bull 7, pp 89, 91, 92, 93, 96, 97, 98, 101 Minnesota, glacial investigations in Ann 3, pp 382-384, 388-393 Minnesota; glacial lake Agassiz, the upper beaches and deltas of the Bull 39 Minnesota, iron and steel from, statistics of MR 1882, pp 120, 129, 131; MR 1883-84, pp 252, 266-267; MR 1885, pp 182, 188; MR 1886, pp 14, 18, 62, 73-77; MR 1887, pp 11, 16, 39-42; MR 1888, p 17; MR 1889-90, pp 10, 17; MR 1891, pp 12, 22 Minnesota, lime production of......MR 1887, p 533; MR 1888, p 555 Minnesota, limestone production of MR 1891, pp 464, 466 Minnesota, mineral springs of.....Bull 32, pp 158-159; MR 1891, p 606 Minnesota, minerals of, the useful..... MR 1882, pp 697-698; MR 1887, pp 747-749 Minnesota; on secondary enlargements of mineral fragments in certain rocks, mostly from Michigan, Wisconsin, and Minnesota......Bull 8 Minnesota; on the classification of the early Cambrian and pre-Cambrian formations: a brief discussion of principles, illustrated by examples drawn Minnesota pipestone, red, analysis and tests ofMR 1889-90, p 404 Miocene, boundaries of the.....Bull 84, pp 21-22 Miocene, fresh-water, marine Eocene, and other fossil Mollusca of western North America.....Bull 18 Miocene. See, also, Neocene. Mississippi, altitudes in......Bull 5, pp 155-156; Bull 76 Mississippi, boundary lines of, and formation of stateBull 13, pp 30, 103-104 Mississippi, clay production of......MR 1891, p 508 Mississippi, Eocene deposits in......Bull 83, pp 66-70, 83, 87 Mississippi, fossils from....Ann 4, pp 293, 295, 298, 310, 311, 312; Ann 8, 11, pp 879-880 Mississippi, geologic and paleontologic work in Ann 4, pp 43, 48-49; Ann 6, p 74; Ann 8, 1, p 165; Ann 9, pp 110-111, 122; Ann 10, I, p 157; Ann 11, I, pp 67, 108; Ann 12, I, p 75 Mississippi, geologic maps of, listed......Bull 7, pp 103, 104, 105, 106, 140 Mississippi, iron-ore deposits of......MR 1887, pp 48-49 MR 1883-84, p 982; MR 1885, p 538; MR 1886, p 717; MR 1887, p 684; MR 1888, p 627; MR 1889-90, pp 522, 529; MR 1891, pp 603, 606 Mississippi, minerals of, the useful...... MR 1882, pp 698-699; MR 1887, pp 749-750 Mississippi, Neocene beds of......Bull 84, pp 160-167 Mississippi valley, upper, driftless area of theAnn 6, pp 199-322 Missouri, altitudes in Bull 5 pp 157-164; Bull 72, p 217; Bull 76

PUBLICATIONS OF THE U. S. GEOLOGICAL SURVEY. [BULL 100.

Missouri, barytes industry in, statistics of theMR 1891, p 599 Missouri, boundary lines of, and formation of stateBull 13, pp 30, 116-117 Missouri, building stone from, statistics of MR 1882, p 451; MR 1886, p 541; MR 1887, p 516; MR 1888, p 540; MR 1889-90, pp 373, 405-408 Missouri, Cambrian rocks ofBull 81, pp 199-201, 229, 339-341, 385 Missouri, classification of rocks inBull 80, pp 144-145, 147, 151, 157, 168-170 Missouri, clay, brick, and pottery industry ofMR 1882, pp 466, 470; MR 1887, pp 536, 538; MR 1888, p 561; MR 1891, pp 511-513 MR 1882, pp 60-61; MR 1883-84, pp 12, 51-52; MR 1885, pp 11, 35-36; MR 1886, pp 225, 230, 280-282; MR 1887, pp 169, 171, 272-275; MR 1888, pp 169, 171, 285-289; MR 1889-90, pp 147, 226-228; MR 1891, pp 180, 261-268 MR 1883-84, p 545; MR 1885, pp 362, 364; MR 1889-90, p 124 MR 1888, pp 395, 400, 411-412; MR 1891, pp 360, 366, 382 MR 1882, pp 216, 230; MR 1883-84, pp 329, 342; MR 1885, p 210; MR 1886, p 112; MR 1887, p 69; MR 1888, p 54; MR 1889-90, p 60; MR 1891, pp 83, 84 Missouri, fossils from Ann 8, 11, p 896 Missouri, flora of the outlying Carboniferous basins of southwesternBull 98 Missouri, geologic investigations in Ann 5, p 21; Ann 7, p 78; Ann 9, p 103; Ann 10, I, pp 124-125; Ann 11, I, pp 59, 75, 80-81; Ann 12, I, pp 56, 62, 88, 90 Missouri, geologic maps of, listedBull 7, pp 127-131 MR 1882, pp 120, 125, 129, 130, 131, 133, 134, 135, 136, 137; MR 1883-84, pp 252, 268-270; MR 1885, pp 182, 184; MR 1886, pp 14, 18, 97-98; MR 1887, pp 11, 16, 46-47; MR 1888, pp 14, 17, 23; MR 1889-90, pp 10, 12, 17; MR 1891, pp 12, 26, 54, 55, 61 Missouri; iron ore from Iron mountain, composition of MR 1889-90, pp 46-47 Missouri; latitudes and longitudes of certain points in Missouri, Kansas, and New MexicoBull 49 Missouri, lead from, statistics of Ann 2, p xxviii; MR 1882, p 312; MR 1883-84, pp 416, 425; MR 1885, pp 248, 259; MR 1886, p 147; MR 1887, p 110; MR 1889-90, p 80; MR 1891, p 105 Missouri, lime production ofMR 1888, p 555 Missouri, limestones from localities in, analyses of.....Bull 78, p 125; MR 1889-90, pp 406-407 Missouri, limestone production ofMR 1891, pp 464, 466 Missouri, mineral springs of......Bull 32, pp 164-170; MR 1883-84, p 982; MR 1885, p 538; MR 1886, p 717; MR 1887, p 684; MR 1888, p 627; MR 1889-90, pp 522, 529; MR 1891, pp 603, 606 Missouri, minerals of, the usefulMR 1882, pp 699-702; MR 1887, pp 750-753 Missouri, natural-gas consumption in......MR 1891, p 438 Missouri, nickel production of......MR 1882, p 403; MR 1883-84, p 539; MR 1889-90, p 124 Missouri, ochre production ofMR 1891, p 595 Ann 7, pp 53-54; Ann 8, 1, p 103; Ann 9, p 56; Ann 10, 1, p 93 Missouri; water from Lebanon, analysis of......Bull 60, p 172 Missouri; water from Webster grove, near St. Louis, analysis of......Bull 78, p 129 Missouri, zinc deposits of, investigation of the Ann 11, I, pp 54, 80-81 INDEX.

427

WARMAN.]

ŧ

MR 1882, pp 347, 368-373; MR 1883-84, p 475; MR 1885, p 273; MR 1886, pp 154, 155; MR 1887, p 113; MR 1888, p 92; MR 1889-90, p 88 Missouri, zinc region of, analyses of rocks and clays from the Bull 90, pp 63-64 Missouri river basin, hydrography of......Ann 11, 11, pp 41-43, 94, 107; Ann 12, 11, pp 236-238 Mixite from Utah, description and analysis ofBull 55, pp 45-46 Mokelumne river, California, hydrography of the...... Ann 12, 11, p 323 Mollusca, a review of the nonmarine fossil, of North America.....Ann 3, pp 403-550 Mollusca, doubtful species of nonmarine fossil, of North America ... Ann 3, pp 478-479 Mollusca, fossil, Cretaceous, from Vancouver island region......Bull 51, pp 33-48 Mollusca, fossil, description of species of, from the Texan Permian...Bull 77, pp 19-29 Mollusca, fossil, from the Chico-tejon series of CaliforniaBull 51, pp 4-27 Mollusca, fossil; Gasteropoda and Cephalopoda of the Raritan clays and green-Mollusca, fossil, Mesozoic, from the southern coast of Alaska......Bull 51, pp 64-70 Mollusca, fossil, nonmarine, of North America, table of Ann 3, pp 472-477 Mollusca, fossil, of the Puget groupBull 51, pp 49-63 Mollusca, fossil and recent, of the Great basin, description and tables of....Bull 11, pp 23-25, 44, 49 Mollusca, list of marine, comprising the Quaternary and recent forms, from American localities between cape Hatteras and cape Roque, including the BermudasBull 24 Mollusca; marine Eocene, fresh-water Miocene, and other fossil Mollusca of western North America.....Bull 18 Mollusca, Mesozoic, of Alaska.....Bull 4, pp 10–15 Mollusca of the fresh-water North American JurassicBull 29, pp 15-23 Mollusca of the Wasatch group, description of species of theBull 34, pp 20-32 Mollusca, Quaternary and recent, of the Great basin, with descriptions of new Mollusca. See, also, Brachiopoda; Cephalopoda; Gasteropoda; Lamellibranchiata; Pteropoda. Molybdenum, statistics of......MR 1882, p 446 Mono lake, California, analysis of water of Ann 8, 1, p 293; Bull 42, p 149 Mono lake, California, description and history ofAnn 8, 1, pp 269-320 Mono lake, California, obsidian of...... Ann 7, p 292 261-394; Mon I, pp 306, 311, 337 Monoclines in the Plateau country.....Ann 6, p 118 Monoclines. See, also, Faulting; Faults. Monocotyledons of the Dakota group......Mon xvii, pp 37-41 Monocotyledons of the Laramie flora......Bull 37, pp 16-18 Montalban group of rocks in New Hampshire and Massachusetts......Bull 86, pp 351-355, 368, 463-464 Montana, altitudes inBull 5, pp 165-168; Bull 72, pp 196, 223-224; Bull 76 Montana, boundary lines of, and formation of the territory Bull 13, pp 32, 122 Montana; Butte city, mines and reduction works of MR 1883-84, pp 374-396 Montana, coal area and statistics of Ann 2, p xxviii; MR 1882, pp 61-62; MR 1883-84, pp 12, 52-55; MR 1885, pp 11, 36-39; MR 1886, pp 225, 230, 282-288; MR 1887, pp 169, 275-276; MR 1888, pp 169, 171, 289-292; MR 1889-90, pp 147, 228-231; MR 1891, pp 180, 269-271

Montana, coals and charcoals from, analyses ofMR 1889-90, pp 229, 230 Montana, coke in, the manufacture of MR 1883-84, pp 168-169; MR 1885, pp 80, 92-93; MR 1886, pp 378, 384, 402; MR 1887, pp 383, 389, 405-406; MR 1888, pp 395, 400, 412; MR 1891, pp 360, 361, 366, 382-383 Montana, constitution of, extract from the, relating to irrigation Ann 11, 11, p 241 . Montana, copper from, statistics of Ann 2, p xxix; MR 1882, pp 216, 224-225; MR 1883-84, pp 329, 336-340; MR 1885, pp 210, 215-217; MR 1886, pp 112, 117-118; MR 1887, pp 69, 74; MR 1888, pp 54, 57-58; MR 1889-90, p 60; MR 1891, pp 83, 84, 91-99 Montana, Cretaceous rocks of.....Bull 82, pp 145, 149, 161, 166–179 Montana; descloizite from Beaverhead county, analysis of Bull 60, pp 130-131 Montana, Devonian rocks ofBull 80, p 224 Montana; eruptive rock from Bear creek, analysis of.....Bull 78, p 123 Montana, fossils from Ann 6, pp 549-557; Ann 8, 11, pp 904-906; Bull 34, pp 25, 28, 31 Ann 5, pp 28-30, 50, 55-56; Ann 6, pp 48-53; Ann 7, pp 77-78. 85-87; Ann 8, 1, pp 146-148; Ann 9, pp 111-113, 128; Ann 10, 1, pp 22-23, 130-131, 139, 144; Ann 11, I, p 82; Ann 12, I, pp 56, 91, 92-94 Montana, geologic maps of, listed......Bull 7, pp 114, 115, 116 Montana, gold and silver from, statistics of......Ann 2, p 385; MR 1882, pp 172, 174, 176, 177, 178, 182; MR 1883-84, pp 312, 313, 314, 315; MR 1885, pp 201, 203; MR 1886, pp 104, 105; MR 1887, pp 58, 59; MR 1888, pp 36-37; MR 1889-90, p 49; MR 1891, pp 75, 77, 78, 79 Montana, iron in, statistics of......MR 1882, p 147; MR 1883-84, p 285; MR 1888, pp 34-35; MR 1891, pp 12, 27 Montana; iron ore, magnetic, from near Bozeman, analysis of.....Bull 9, p 17 Montana, irrigation surveys, engineering, hydrography, segregations, etc., in Anu 10, 11, pp viii, 17-18, 58, 59, 60, 61, 71-72, 89, 91-93; Ann 11, 11, pp 113-133; Ann 12, 11, pp 127-165 Montana, Laramie flora, types of the, largely from......Bull 37 Montana, lead from, statistics of......MR 1882, p 311; MR 1883-84, pp 416, 422-424; MR 1885, pp 248, 257-258; MR 1887, pp 109-110; MR 1888, p 89; MR 1889-90, p 80 Montana, lime production of......MR 1888, p 555 Montana, manganese ore in......MR 1885, p 349 Montana; mineral resin from Livingston, a supposed......Bull 78, pp 105-108 Montana, mineral springs of......Bull 32, pp 177-180; MR 1891, p 606 Montana, minerals of, the useful........ MR 1882, pp 754-756; MR 1887, pp 753-755 Montana, Neocene beds ofBull 84, pp 287-288 Montana, reservoir sites and irrigable lands inAnn 11, 11, pp 306, 310 Montana, tin ore in MR 1883-84, p 614 Montana, topographic work in Ann 4, pp 9-11; Ann 8, 1, pp 105-106; Ann 9, p 59; Ann 10, I. p 97; II, pp 17, 71-72; Ann 11, II, p 305; Ann 12, I, p 48 Montana; water from near Bozeman, analysis of......Bull 27, p 75 Montana; water from White sulphur springs, analysis ofBull 27, p 75 Montana, waters from four localities in, analyses of......Bull 9, pp 31-32 Moraine. See, also, Glacial; Glacier. Morasses, economic uses of...... Anu 10, 1, pp 303-310 Morasses, fresh-water, of United States, with description of Dismal swamp.....Ann 10, 1, pp 255-339

WARMAN.]

Morasses. See, also, Swamps. Morsell (W. F.), administrative report for 1890-91.....Ann 12, I, p 145 Moses (O. A.), the phosphate deposits of South Carolina......MR 1882, pp 504-521 Mosquito range, Colorado, general geology, rock formations, and descriptive geology of the Ann 2, pp 211-214; Mon XII, pp 19-201 Mount Desert, Maine, geology ofAun 8, 11, 987-1061 Mountain building in the Great basin, evidence of, in the Lahontan basin Ann 3, pp 232-233 Mountain building. See, also, Diastrophism. Mountain structure, diverse, in western United States......Ann 6, pp 191-195 Mundie and gossan ores of Virginia, analyses of MR 1891, p 24 Muscovite from Alexander county, North Carolina, description and analysis of......Bull 55, pp 13-14 Myriapods, index to the known fossil, of the world......Bull 71 Myriapods, systematic review of our present knowledge of......Bull 31, pp 9-18 Nails, twenty years of progress in the manufacture of MR 1891, pp 65-66 Nantucket, age of the beds of......Bull 84, p 35 Nantucket, the geology of......Bull 53 Napalite, a new mineral from California, description of Mon XIII, pp 372-373 Naphthaline, compressibility ofBull 92, pp 40-41 Natrolite from Arkansas, Magnet cove, description and analysis of Bull 90, p 38 Natrolite from Colorado, Table mountain, description and analysis of ... Bull 20, p 36 Natural gas. See Gas. Naugus head group of rocks in Massachusetts......Bull 86, pp 367-368 Naushon, island of, age of the sauds of theBull 84, p 38 Navy, the new United States...... MR 1891, p 69 Nebraska, altitudes in......Bull 5, pp 169-172; Bull 72, p 225; Bull 76 Nebraska, boundary lines of, and formation of territory Bull 13, pp 31, 120-121 Nebraska, brick industry of MR 1887, pp 536, 538; MR 1888, p 561 1888, p 540; MR 1889-90, pp 373, 408-409 Nebraska, coal area and statistics of....Ann 2, p xxviii; MR 1883-84, pp 55-56; MR 1886, p 225; MR 1887, pp 169, 276-277; MR 1888, pp 169, 171, 292; MR 1889-90, pp 147, 231; MR 1891, pp 180, 271 Nebraska, Cretaceous rocks of......Bull 82, pp 154, 159 Nebraska, fossils from Ann 8, II, pp 901-902 Nebraska, geologic and paleontologic investigations in Ann 5, p 49; Ann 6, pp 34, 72; Anu 7, pp 80-81, 112, 157; Ann 8, 1, p 143; Ann 11, 1, p 101 Nebraska, geologic maps of, listed Bull 7, pp 113, 114, 115 Nebraska, iron and steel from, statistics of MR 1882, pp 120, 125, 133, 134; MR 1885, p 186; MR 1886, p 18 Nebraska, limestone production of......MR 1891, pp 464, 466 Nebraska, mineral springs of .. Bull 32, p 171; MR 1889-90, pp 522, 529; MR 1891, p 606 Nebraska, minerals of, the useful......MR 1882, pp 702-703; MR 1887, pp 755-756 Nebraska, Neocone beds ofBull 84, pp 293-299 Nebraska and Kansas, the Permian problem ofBull 80, pp 193-212 Necks, volcanic, in northwestern New Mexico......Ann 6, pp 167-178 Neocene, American and exotic, correlation of......Bull 84, p 178

430 PUBLICATIONS OF THE U. S. GEOLOGICAL SURVEY. [BULL. 100.

Neocene, Dinocerata from the Ann 5, pp 252-254; Mon x, pp 6-7 Neocene formations of America, correlation of theBull 84 Neocene formations of the Atlantic coast, table showing the vertical range of theBull 84, p 193 Neocene in Alabama, Georgia, etcBull 43 Neocene in northwestern Colorado......Ann 9, pp 690-691 Neocene in the Lassen peak district, California......Ann 8, 1, pp 422-424 Ncocene; Lafayette formation, the area, features, history, etc., of the Ann 12, 1, pp 347-521 Neocene; marine Eocene, fresh-water Miocene, and other fossil Mollusca of western North America.....Bull 18 Neocene; Miocene, boundaries of the.....Bull 84, pp 21-22 Neocene; Miocene time in the Grand canyon district, erosion in......Ann 2, p 67 Neocene, nonmarine fossil Mollusca of the, in North America...... Ann 3, pp 411-486 Neocene of the Coastal plain, stratigraphic characters of the Bull 83, pp 39-40 Neocene, Ostreidæ of the, in North America Ann 4, pp 312-314 Neocene; Pliocene, boundaries of the......Bull 84, p 22 Neocene. See, also, Tertiary. Netherlands, fossil plants of the, literature of the.....Ann 8, 11, pp 777-778 Nevada, altitudes inBull 5, pp 173-181; Bull 76 MR 1883-84, pp 642-643; MR 1889-90, p 141; MR 1891, p 174 Nevada; bluestone, the manufacture of, at Lyon mill, Dayton...MR 1882, pp 297-305 Nevada, borate fields of, the principalMR 1882, pp 567-570 MR 1883-84, pp 860, 861-862; MR 1885, pp 491-492; MR 1886, pp 678-680; MR 1889-90, p 494; MR 1891, p 587 Nevada, boundary lines of, and organization of territory.....Bull 13, pp 31, 125-127 Nevada; Cambrian faunas of North America (fossils largely from Nevada), studies on theBull 30 Nevada, Cambrian rocks of......Bull 81, pp 156, 158, 159, 160 Nevada; clays from Mill city; analyses of......Bull 9, p 15 Nevada; Comstock lode and the Washoe district, geology of the Ann 2, pp 293-330; Mon III and atlas Nevada, copper from, statistics of Ann 2, p xxix; MR 1882, pp 216, 230; MR 1883-84, pp 329, 342; MR 1885, p 210; MR 1886, p 112; MR 1887, p 69; MR 1888, p 54; MR 1889-90, p 60; MR 1891, pp 83, 84 Nevada; dacite from Washoe, analysis ofBull 27, p 65 Nevada; Eureka district, geology of the.....Ann 3, pp 241-290; Mon xx and atlas Nevada; Eureka district, mining geology of the Ann 4, pp 221-251 Nevada; Eureka district, rocks of theBull 80, pp 222-223 Ann 8, 11, p 919; Ann 10, 1, pp 572-575, 598-602, 607, 609 Nevada, geologic and paleontologic investigations in Ann 1, pp 32-35, 38, 39-46; Aun 2, pp 15-16, 23-25; Ann 3, pp 19-20, 25-26; Ann 4, pp 16-18, 40, 44-45; Ann 5, pp 31, 32; Ann 7, pp 93, 94, 115 Nevada; glaciers, existing, of the United States......Ann 5, pp 303-355 INDEX.

Nevada, gold and silver from, statistics of...... Ann 2, p 385; MR 1882, pp 172, 174, 176, 177, 178, 182; MR 1883-84, pp 312, 313, 314, 315; MR 1885, pp 201, 203; MR 1886, pp 104-105; MR 1887, pp 58, 59; MR 1888, pp 36, 37; MR 1889-90, p 49; MR 1891, pp 75, 77, 78, 79 Nevada, incrustations from, analysis of.....Bull 27, pp 69-70 Nevada, irrigation surveys, engineering, hydrography, segregations, etc., in Ann 10, 11, pp viii, 18, 58, 59, 66-67, 87-88, 104-106; Ann 11, 11, pp 65-66, 168-183; Ann 12, 11, pp 45, 209-212, 325 Nevada; lake Lahontan, a Quaternary lake of northwestern Nevada, geological history of......Ann 3, pp 195-235; Mon XI 1883-84, pp 412, 416, 418-419; MR 1885, pp 248, 250; MR 1886, p 143; MR 1887, p 104; MR 1888, p 86; MR 1889-90, p 80 Nevada, manganese ore in MR 1885, p 349; MR 1886, pp 181, 197; MR 1888, pp 124, 128; MR 1889-90, pp 127, 134; MR 1891, pp 127, 136 Nevada; marl from Pyramid lake, analysis of.....Bull 9, p 14 Nevada, mineral springs of......Bull 32, pp 197-202; MR 1883-84, p 983 Nevada, minerals of, the useful......MR 1882, p 772; MR 1887, pp 756-757 Nevada, natural soda in.....Bull 60, pp 46-53 Nevada, Neocene beds of......Bull 84, pp 313-316 Nevada; on the development of crystallization in the igneous rocks of Washoe, Nevada, with notes on the geology of the district......Bull 17 Nevada; on the Quaternary and recent Mollusca of the Great basin, with descriptions of new forms, introduced by a sketch of the Quaternary lakes of the Great basin......Bull 11 Nevada; rhyolite from Washoe, analysis ofBull 27, p 66 Nevada, salt from, statistics of......MR 1882, pp 532-534, 543-547; MR 1883-84, pp 827, 847-848; MR 1885, pp 474, 483; MR 1886, pp 628, 638; MR 1887, p 611; MR 1888, pp 597, 598; MR 1889-90, p 182; MR 1891, p 572 Nevada, soda, carbonate and nitrate of, from...... MR 1882, pp 599, 601 MR 1883-84, pp 865-866; MR 1885, p 496; MR 1886, p 644 Nevada; thinolite of lake Lahontan, a Quaternary lake, crystallographic study Nevada, topographic work in......Ann 1, p 36; Ann 2, p 21; Ann 4, pp 16, 20-21; Ann 10, 11, pp 18, 66-67; Ann 11, 11, pp 294-296; Ann 12, 1, p 45 Nevada, waters from localities in, analyses of Mon x1, p 225; Bull 9, pp 19-26 Nevada-California, reservoir sites and irrigable lands in, reported by topographers Ann 11, 11, pp 297-298, 310 Nevadite from Chalk mountain, Colorado, description of Mon XII, pp 345-349 New Brunswick, literature of the lower Cambrian inAnn 10, 1, pp 529-531, 544 New Brunswick; review of the fauna of the St. John formation contained in the Hartt collection at Cornell universityBull 10, pp 9-42 New Caledonia, nickel production of MR 1882, pp 406-407; MR 1885, pp 299-301 New Hampshire, altitudes inBull 5, pp 182-186; Bull 76 New Hampshire, boundary lines ofBull 13, pp 40-44 New Hampshire, brick industry of. MR 1887, pp 536, 538; MR 1888, p 561; MR 1891, 502 New Hampshire, building stone from, statistics of......MR 1882, p 451; MR 1887, p 514; MR 1888, pp 536, 539; MR 1889-90, pp 374, 409; MR 1891, pp 457, 459 New Hampshire, Cambrian rocks of, correlation of the Bull 81, pp 70-72, 267, 268 MR 1882, p 230; MR 1883-84, p 329; MR 1885, p 210; MR 1886, p 112; MR 1887, p 69; MR 1888, p 54; MR 1889-90, p 60; MR 1891, pp 83, 84

New Hampshire, corals inBull 80, p 243 New Hampshire, geologic investigations inAnn 6, p 24; Ann 7, p 157; Ann 8, 1, p 126; Ann 12, 1, pp 66-67 New Hampshire, geologic maps of, listedBull 7, pp 54, 56, 57 MR 1882, pp 176, 177, 178 New Hampshire, iron and steel from, statistics ofMR 1882, pp 120, 125, 133. 134, 135; MR 1886, p 17; MR 1887, p 11; MR 1888, p 14; MR 1891, p 61 New Hampshire, mica production of......MR 1888, p 614 New Hampshire, mineral springs ofBull 32, pp 17-18; MR 1883-84, p 983; MR 1885, p 539; MR 1886, p 717; MR 1887, p 684; MR 1888, p 627; MR 1889-90, pp 522, 529; MR 1891, pp 603, 606 New Hampshire, minerals of, the useful MR 1882, pp 703-706; MR 1887, pp 757-760 New Hampshire, pyrites from, statistics ofMR 1883-84, pp 877-878; MR 1885, pp 501-502; MR 1886, pp 652-653 New Hampshire, topographic work inAnn 9, p 76; Ann 10, I, p 85 New Jersey, boundary lines ofBull 13, pp 76-78 New Jersey, building stone from, statistics of MR 1882, pp 451, 452; MR 1888, pp 536, 544; MR 1889-90, pp 373, 410; MR 1891, pp 457, 459, 461, 463, 464, 466 New Jersey, Cambrian rocks of Bull 81, pp 122-123, 154, 287, 382 New Jersey, clay, brick, and pottery industry of MR 1882, pp 465, 469, 471-472; MR 1883-84, pp 686-687, 696, 699, 700; MR 1885, pp 416, 418; MR 1886, p 569; MR 1887, pp 536, 538, 540; MR 1888, pp 561-562, 566; MR 1891, p 503 New Jersey, Cretaceous and Tertiary formations of, sketch of the geology of New Jersey, Cretaceous rocks of, correlation of the Bull 82, pp 78-84, 214-215 New Jersey, Eocene formations inBull 83, pp 40-43, 80, 85 New Jersey; fossil fishes and fossil plants of the Triassic rocks of New Jersey New Jersey, fossils from. Ann 4, pp 293, 296, 299, 301, 303, 313, 314; Ann 8, 11, pp 860-862 Ann 8, 1, p 130; Ann 9, pp 122, 124, 126, 131; Ann 12, 1, pp 53, 54, 69-70 New Jersey, geologic maps of, listed Bull 7, pp 58, 60, 61, 62, 63 Now Jersey, glacial investigations in.....Ann 3, pp 346, 368-369; Ann 7, pp 157, 161 New Jersey, granite production ofMR 1891, pp 457, 459 New Jersey, iron and steel from, statistics of .. Ann 2, p xxviii; MR 1882, pp 117, 120, 125, 129, 130, 133, 134, 135, 136, 137; MR 1883-84, pp 252, 274-275; MR 1885, pp 182, 184, 186, 188; MR 1886, pp 14, 18, 50-52; MR 1887, pp 11, 16, 44; MR 1888, pp 14, 17, 23; MR 1889-90, pp10, 12, 17; MR 1891, pp 12, 26, 54, 55, 61 New Jersey, lime production of MR 1888, p 556 New Jersey; limestone from Hunterdon county, analysis of MR 1889-90, p 410 . New Jersey, limestone production ofMR 1891, pp 464, 466 New Jersey, marl deposits of......MR 1882, pp 522, 525, 526; MR 1883-84, p 808; MR 1885, p 464; MR 1886, p 619; MR 1887, p 592; MR 1888, p 595; MR 1889-90, p 454 New Jersey, mineral springs of Bull 32, pp 42-43; MR 1889-90, p 530 New Jersey, minerals of, the useful...... MR 1882, pp 706-708; MR 1887, pp 760-762 New Jersey, Newark system in Bull 85, pp 20-21, 83-84 New Jersey, Newark system in, the relations of the traps of theBull 67

INDEX.

New Jersey, ocher production in......MR 1891, p 595 New Jersey; pyroxene and serpentine from Montville, description and analyses New Jersey, Raritan clays and greensand marls of, Brachiopoda and Lamelli-New Jersey, Raritan clays and greensand marls of, Gasteropoda and Cophalo-New Jersey, sandstone production of......MR 1891, pp 461, 463 New Jersey surveyed by cooperation of the stateAnn 6, pp 5-7 New Jersey, topographic work in......Ann 6, pp 5-7; Ann 7, pp 48-49; Ann 8, 1, pp 99-100; Ann 9, p 52 New Jersey; willemite from the Trotter mine, Franklin, description and anal-MR 1882, pp 360-361, 373; MR 1883-84, p 476 New Mexico; alum rock, so-called, from Grant county, analyses of Bull 9, p 13 New Mexico; basalt from six miles northeast of Grant, analysis of Bull 42, p 140 New Mexico, boundary lines of, and formation of territory Bull 13, pp 31, 123-124 New Mexico, cement, hydraulic, statistics of the production of, in MR 1891, p 532 New Mexice, clay, brick, and pottery industry of MR 1891, p 525 MR 1883-84, pp 12, 56-59; MR 1885, pp 11, 40-41; MR 1886, pp 225, 230, 288-289; MR 1887, pp 169, 278-279; MR 1888, pp 169, 171, 292-294; MR 1889-90, pp 147, 231-233; MR 1891, pp 180, 271-274 'New Mexico, coke in, the manufacture of......MR 1883-84, p 170; MR 1885, pp 80, 93; MR 1886, pp 378, 384, 402; MR 1887, pp 383, 389, 406; MR 1888, pp 395, 400, 412-413; MR 1891, pp 360, 361, 366, 383 New Mexico, copper from, statistics of......Ann 2, p xxix; MR 1882, pp 216, 225-226; MR 1883-84, pp 329, 340; MR 1885, p 210; MR 1886, p 112; MR 1887, pp 69, 76; MR 1888, p 54; MR 1889-90, p 60; MR 1891, pp 83-84 New Mexico, Cretaceous rocks of Bull 82, pp 149, 154-155, 157, 161, 164, 226-227 New Mexico, eruptive rocks from, analyses ofBull 27, pp 64-65 New Mexico, fossils from...... Ann 4, pp 297, 302, 304, 306; Ann 8, 11, pp 914-916; Bull 34, pp 21, 26, 27 New Mexico, geologic and paleologic investigations inAnn 6, p 61; Ann 11, 1, pp 97-98, 107, 114, 126 New Mexico, geologic maps of, listedBull 7, pp 140, 141, 142, 143 MR 1882, pp 172, 174, 176, 177, 178, 182; MR 1883-84, pp 312, 313, 314, 315; MR 1885, pp 201, 203; MR 1886, pp 104-105; MR 1887, pp 58-59; MR 1888, pp 36-37; MR 1889-90, p 49; MR 1891, pp 75, 76, 77, 78, 79 MR 1883-84, pp 285-286; MR 1889-90, pp 24, 40; MR 1891, pp 12, 27 New Moxico, irrigation surveys, engineering, hydrography, segregations, etc., in..... Ann 10, 11, pp viii, 19, 58, 63-64, 72-74, 87, 98-102; Ann 11, 11, pp 145-150; Ann 12, 11, pp 165-209, 251-290 New Mexico; latitudes and longitudes of certain points in Missouri, Kansas,

. .

434 PUBLICATIONS OF THE U. S. GEOLOGICAL SURVEY. [BULL 100.

New Mexico; mica andesite from a canyon on the east side of San Mateo mountain, analysis of.....Bull 42, p 139 New Mexico, mineral springs of......Bull 32, pp 193-195; MR 1889-90, p 530; MR 1891, pp 603, 606 New Mexico, minerals of, the useful...... MR 1882, pp 756-758; MR 1887, pp 762-765 New Mexico; mount Taylor and the Zuñi plateau..... Ann 6, pp 105-198 New Mexico; on a group of volcanic rocks from the Tewan mountains, and on New Mexico, Permian rocks in......Bull 80, pp 199-200 New Mexico, petroleum found in MR 1882, p 212; MR 1889-90, p 365 New Mexico; picrallumogene from vicinity of Las Vegas, analysis of...Bull 78, p 121 New Mexico, reservoir sites and irrigable lands in, reported by topographers....Ann 11, 11, pp 308, 310 New Mexico; rocks from the Tewan mountains, analyses ofBull 60, p 155 New Mexico, topographic work in.....Ann 3, pp 30-40; Ann 4, pp 11-12; Ann 5, pp 11-12; Ann 7, p 57; Ann 9, p 58; Ann , 10. I, p 97; II, pp 19, 72-74; Ann 11, II, pp 306-308; Ann 12, I, p 48 New Mexico; water from a spring near Fort Wingate, analysis of Bull 55, p 92 New Mexico; water from mineral spring one mile west of Santa Fé, analysis ofBull 27, p 76 New Mexico and Colorado, Rio Grande basin in, irrigation problems relating New South Wales, manganese production ofMR 1886, p 207 New York, altitudes in Bull 5, pp 203-222; Bull 76 New York, boundary lines of, and cession of territory to general government New York, building stone from, statistics ofMR 1882, pp 451, 452; MR 1883-84, pp 171, 518; MR 1888, pp 536, 540, 541, 544; MR 1889-90, pp 373, 411-414; MR 1891, pp 457, 459, 461, 463, 464, 466, 468, 469 New York; Cambrian faunas of North America, studies on the (fossils, largely from New York)Bull 30 New York, Cambrian, lower, in, literature and fauna of the......Ann 10, 1, pp 534-536, 541-542, 570, 583-584 New York, Cambrian rocks ofBull 81, pp 109, 311, 381 New York, cement manufacture inMR 1882, p 460; MR 1883-84, p 671; MR 1886, p 556; MR 1887, p 527; MR 1888, p 551; MR 1889-90, p 461; MR 1891, pp 532, 536 New York, clay, brick, and pottery industry of MR 1883-84, pp 695, 709; MR 1885, p 416; MR 1886, p 568; MR 1887, pp 536, 539; MR 1888, pp 562, 566 New York; Crotaceous deposits of Staten island and Long island ... Bull 82, pp 84-86 New York, Devonian, upper, in, fossil faunas of theBull 3; Bull 41 New York; dolomite from Tuckahoe, analyses ofBull 60, p 159 New York, dumortierite fromBull 60, pp 133-135 New York; faunas, the fossil, of the upper Devonian along the meridian of 76° 30' from Tompkins county, New York, to Bradford county, Pennsylvania.....Bull 3 New York; faunas, the fossil, of the upper Devonian, the Genesce section, New York; faunas, the higher Devonian, of Ontario county, New York Bull 16 New York, fossils from 10, 1, Ann 8, 11, pp 854-859; Ann 10, 1, pp 572-575, 601-658; Mon xvi, pp 20-115

Ann 4, p 25; Ann 5, pp 52, 54; Ann 6, pp 24, 28, 32, 74, 75; Ann 7, pp 65, 83, 85, 113, 114-115; Ann 8, 1, pp 128, 130, 174, 175, 176; Ann 9, pp 71, 77, 105, 115, 116, 117, 122; Ann 10, I, p 160; Ann 11, I, pp 103, 104, 114; Ann 12, I, pp 107, 121 New York, geologic maps of, listedBull 7, pp 58, 59, 60, 62, 63 New York, glacial investigations in _.....Ann 3, pp 344, 346, 348-350, 353-377; Ann 7, pp 157, 166, 171 New York, granite production of MR 1891, pp 457, 459 New York, graphite mined in MR 1882, pp 591-592; MR 1883-84, pp 915, 916; MR 1887, p 672; MR 1889-90, p 507 New York; hornblende from Pierrepont, analyses ofBull 78, p 119 New York; inclusion in diorite from near Peekskill, analysis of Bull 60, p 158 New York, iron and steel from, statistics of Ann 2, p xxviii; MR 1882, pp 120, 125, 129, 130, 131, 133, 134, 135, 136, 137; MR 1883-84, pp 252, 271-274; MR 1885, pp 182, 184, 186, 188; MR 1886, pp 14, 18, 43-50; MR 1887, pp 11, 16, 43-44; MR 1888, pp 14, 17, 23; MR 1889-90, pp 10, 12, 17; MR 1891, pp 12, 21, 54, 55, 61 New York, lime production of MR 1887, p 533; MR 1888, p 556 New York, limestone production ofMR 1891, pp 461, 466 New York, marble production of......MR 1891, pp 468, 469 MR 1883-84, p 983; MR 1885, p 539; MR 1886, p 717; MR 1887, p 685; MR 1888, p 627; MR 1889-90, p 530; MR 1891, pp 603, 606 New York, minerals of, the useful MR 1882, pp 708-713; MR 1887, pp 765-769 New York, natural gas localities and statistics of MR 1883-84, pp 236, 243; MR 1885, pp 169, 174; MR 1886, p 490; MR 1887, pp 466, 474-479; MR 1888, p 489; MR 1889-90, p 367; MR 1891, pp 438, 439, 440 New York, petroleum localities and statistics ofMR 1882, pp 190. 199-202; MR 1883-84, pp 214-215, 221-224; MR 1885, pp 131-145; MR 1886, pp 441, 442-457; MR 1887, pp 438, 439-450; MR 1888, pp 444, 445-459; MR 1889-90, pp 292, 297-318; MR 1891, pp 412-426 New York, rocks of, their classification, etc......Bull 80, pp 32-31, 38-10, 42-43, 45-46, 48-74, 260, 266 New York, salt-making in Ann 7, pp 504, 505, 506, 507, 510 New York, salt from, statistics of......MR 1882, pp 532-534, 537-539; MR 1883-84, pp 827, 830-835; MR 1885, pp 474, 476-479; MR 1886, pp 628, 632-636; MR 1887, pp 611, 614-617; MR 1888, pp 597-598, 600-603; MR 1889-90, pp 482, 484-487; MR 1891, pp 575-576 New York; sea-coast swamps of eastern United States......Ann 6, pp 353-398 New York, tale production and industry of .. MR 1885, pp 534-535; MR 1889-90, p 476 pp 85, 86, 87, 89; Ann 11, 1, p 36; Ann 12, 1, p 26 New York; warwickite from Edenville, Orange county, analysis of Bull 64, p 41 New Zealand, fossil plants of, literature of theAnn 8, 11, pp 815-817 New Zealand, geyserites from, analyses of.....Bull 64, p 45 New Zealand, manganese production of......MR 1886, p 207; MR 1888, p 142; MR 1889-90, p 130; MR 1891, p 145 New Zealand, petroleum production ofMR 1888, p 473

436 PUBLICATIONS OF THE U. S. GEOLOGICAL SURVEY. (BULL 100.

New Zealand sinters and spring waters.....Ann 9, pp 672-676 New Zealand, waters from springs of, analyses ofAnn 9, p 673 Newark system, areas occupied by theBull 85, pp 19-24 Newark system in the New Jersey region, the relations of the traps of the ... Bull 67 Newark system, lithology and stratigraphy of the.....Bull 85, pp 32-44 Newark system. See, also, Jura-trias. Newberry (J. S.), administrative report for 1887-88.....Ann 9, pp 131-132 Newberry (J. S.), administrative report for 1888-89......Ann 10, I, pp 174-175 Newberry (J. S.), biographic sketch of Ann 5, pp 381-382 Newberry (J. S.), fossil fishes and fossil plants of the Triassic rocks of New Newberry (S. B.), natural and artificial cements MR 1891, pp 529-538 Newberry (S. B.), product of hydraulic and Portland cement in the United States in 1890 and 1891 MR 1889-90, pp 461-462 Newell (F. H.), hydrography of the arid regions of the U. S..., Ann 12, 11, pp 213-361 Newfoundland, Cambrian, lower. in, literature and fauna of the Ann 10, 1, pp 528-529, 586 Newfoundland, Cambrian rocks of, investigations of theBull 81. pp 50-55, 78-80, 253-262, 380, 406-407 Newfoundland, copper production of MR 1883-84, pp 356, 373; MR 1885, p 229; MR 1886, p 128; MR 1887, p 87; MR 1888, p 73; MR 1891, pp 101, 102 Newfoundland; geologic section on Manuel's brook, Conception bay. Ann 10, 1, p 554 Newfoundland, geologic maps of, list of theBull 7, pp 36-38 Newfoundland, pyrites deposits in MR 1883-84, p 507 Newfoundland, submarine strata off.....Bull 84, p 32 Newfoundland. See, also, Canada. Niagara falls, survey of, by R. S. Woodward, in 1886..... Ann 8, 1, p 122 MR 1883-84, pp 539-540; MR 1885, pp 299-301; MR 1889-90, p 125 Nickel ores, analyses ofBull 64, pp 20, 21; MR 1882, pp 404, 406 Nickel orcs at Sudbury, Can., mode of occurrence, treatment, etc. MR 1888, pp 110-117 MR 1883-84, pp 537-543; MR 1885, pp 297-302; MR 1886, pp 169-173; MR 1887, pp 126-129; MR 1888, pp 108-118; MR 1889-90, pp 124-126; MR 1891, pp 167-169 Niobrara group of rocks of NebraskaBull 84, pp 293–296 Niter from Utah, analysis of......Bull 55, p 88 Nitrogen in uraninite, the occurrence of, and the composition of uraninite in Nomenclature and classification of fossil plants Ann 5, pp 425-439 Nomenclature and taxonomy, geologic, conference of geologists and lithologists on, in January, 1889 Ann 10, 1, pp 56-67 Nomenclature of pre-CambrianBull 86, p 191 Nomenclature. Sec. also, Correlation. Nonabsorption of sedimentary rocks by eruptive masses Mon XII, pp 308-313 Nonconformity. See Unconformity.

.

Norian terrane defined	Bull 86, p 462
Norite from Delaware described	
North America, fossil plants of, literature of	of the Ann 8, 11, pp 835-926
North America, geological maps of, a list of	
North Carolina, altitudes in	Bull 5, pp 223–226; Bull 76
North Carolina, barytes production of	MR 1891, p 599
North Carolina, boundary lines of, and ces	sion of territory to general govern-
North Carolina, brick industry of	
North Carolina, building stone from, statis	tics ofMR 1889-90, pp 374, 414-415;
	MR 1891, pp 457, 459, 461, 463, 470
North Carolina, Cambrian rocks of	Bull 81, pp 138–139, 299, 383
North Carolina, clay production of	MR 1891, p 505
North Carolina, coal areas and statistics of	f Ann 2, p xxviii;
MR 1883–84, p 59; MR	1885, pp 41-43; MR 1887, pp 169, 279-281;
MR 1888, p 169; MR 1	1889-90, pp 146, 234; MR 1891, pp 180, 274
North Carolina, coals from, analyses of	Bull 42, p 146
North Carolina, copper mines and statistic	s of Ann 2, p xxix; MR 1882, p 231
North Carolina, corundum deposits and sta	
	883-84, pp 715-716; MR 1885, p 429; MR
1886, p	p 585-586; MR 1887, p 553; MR 1888, p 577
North Carolina; Corundum hill, the gneis	s dunyte contacts of, in relation to
North Carolina, Cretaceous deposits of	
North Carolina; Dismal swamp district of	
	Ann 10, 1, pp 313-339
North Carolina, Eocene deposits in	
North Carolina, emeralds in, the discovery	
North Carolina, fertilizer trade in, in 1886.	
North Carolina, fossils from	
North Carolina, geologic and paleontologic	
	p 66; Ann 8, 1, p 129; Ann 10, 1, pp 118, 120,
	; Ann 11, 1, p 69; Ann 12, 1, pp 75, 114, 117
North Carolina, geologic maps of, listed	
North Carolina, gold and silver from, stati	
	7, 178; MR 1883-84, pp 312, 313; MR 1885,
	6, pp 104, 105; MR 1887, pp 58, 59; MR 1888,
	R 1889–90, p 49; MR 1891, pp 75, 77, 78, 79
North Carolina, granite production of	
North Carolina, graphite deposits of	
North Carolina, iron and steel from, statist	
	AR 1883-84, pp 252, 277-278; MR 1885, p 182,
	8, 33, 82-83; MR 1887, pp 11, 16; MR 1888,
	9-90, pp 10, 17; MR 1891, pp 12, 27, 54, 55
North Carolina, manganese ore in	
	93; MR 1887, pp 145, 151; MR 1888, pp 124,
	1889-90, pp 127, 134; MR 1891, pp 127, 136
North Carolina, marl deposits of	
North Carolina, Mesozoic flora of, the olde	
North Carolina, meteoric iron from, descrip	
North Carolina, mica mining in	
North Carolina, mica production of	
	pp 908-909; MR 1885, pp 518, 519; MR 1887,
	660; MR 1888, p 614; MR 1889–90, p 474
1	,,, r,, r,,,,, r,, r, r, r, r, r, r, r

-

-

1 ...

•

North Carolina, mineral springs ofBull 32, pp 74-78; MR 1883-84, p 984; MR 1885, p 539; MR 1886, p 718; MR 1887, p 685; MR 1888, p 628; MR 1889-90, pp 530-531; MR 1891, pp 603, 607 North Carolina, minerals ofBull 74 North Carolina, minerals of, the minor.....MR 1882, pp 659-661 North Carolina, minerals of, the useful MR 1882, pp 713-718; MR 1887, pp 769-774 North Carolina, nickel deposits in...... MR 1886, p 170; MR 1889-90, p 125; MR 1891, p 168 North Carolina; oligoclase from Bakersville, description and analysis of Bull 60, pp 129-130 North Carolina, phosphate deposits of Bull 46, pp 70-75; MR 1883-84, pp 788-793; MR 1885, pp 449-450; MR 1888, p 592 North Carolina, precious stones mined for in..... MR 1882, p 483; MR 1883-84, pp 724, 729, 733-734, 739; MR 1885, p 437; MR 1886, p 595 North Carolina; residual deposit from subaërial decay of chloritic schist from eight miles west of Cary, analysis of......Bull 42, p 137 North Carolina, slate found in MR 1891, p 473 North Carolina, topographic work in Ann 4, pp 13-15; Anu 5, pp 4-5; Ann 6, pp 8, 9; Ann 7, p 52; Ann 8, 1, p 102; Ann 9, pp 54, 55; Ann 10, 1, p 90; Ann 11, 1, p 38 North Carolina; trap, decomposed, from near Sanford, analysis of Bull 42, p 138 North Carolina; water from Lincoln county, analysis ofBull 60, p 171 North Carolina; websterite from Webster, analyses ofBull 78, p 123 North Carolina, zirconium deposits in......MR 1885, p 393 North Dakota. See Dakotas. Northwest territories, geological maps of the, list of the.....Bull 7, pp 117-121 Northwest territory, fossil plants of the, literature of the Ann 8, 11, pp 838-842 Northwest territory. See, also, Canada. Norway, copper production of MR 1883-84, p 356; MR 1885, p 228; MR 1886, p 128; MR 1887, p 87; MR 1888, p 73; MR 1889-90, p 73; MR 1891, pp 100, 102 Norway, fossil plants of, literature of the Ann 8, 11, pp 778-779 Norway, silver production of, compared with that of other countries.... MR 1883-84, pp 319, 320 Nova Scotia, coal area and output of, compared with those of other countries........... MR 1882, p 5; MR 1885, p 11; MR 1886, p 235; MR 1887, p 189 Nova Scotia, gypsum deposits of MR 1883-84, p 809; MR 1885, pp 459-460; MR 1887, pp 602, 603 Nova Scotia. See, also, Canada. Novaculite from Marquette, Michigan, analysis of......Bull 60, p 151 MR 1886, pp 589-594; MR 1887, p 553; MR 1889-90, p 460 Obsidian, analyses of......Ann 7, pp 282, 291 Obsidian, andesitic, described......Mon XIII, pp 153-154 Obsidian, columnar structure inAnn 7, p 257 Obsidian, scoriaceous, from Mono valley, California, analysis of......Bull 9, p 14 Obsidian cliff, Yellowstone national park Aun 7, pp 249–295 Ocala limestone of FloridaBull 84, pp 103-104 er, statistics of MR 1889-90, pp 508-509; MR 1891, pp 595-596 ntornithes, classification of the subclassAnn 3, p 86

Ogden and Weber rivers, Utah, hydrography ofAnn 12, 11, p 334 Ohio, altitudes in......Bull 5, pp 227-240; Bull 76 Ohio, artesian wells in Ann 11, 11, p 263 Ohio, Berea grit or sandstone from, analysis ofBull 60, p 158 Ohio, Berea grit or sandstone from, statistics of MR 1882, p 478; MR 1886, p 583 Ohio blue sandstone, analysis of......Bull 27, p 66 Ohio, boundary lines of, and formation of, from territory northwest of Ohio riverBull 13, pp 28, 110-111 MR 1885, p 487; MR 1886, p 642; MR 1887, pp 626, 627; MR 1888, p 613; MR 1889-90, p 493; MR 1891, p 579 Ohio, building stone from, statistics of......MR 1882, p 451; MR 1886, p 540; MR 1887, pp 516-517, 521; MR 1888, pp 540, 545; MR 1889-90, pp 373, 415-417; MR 1891, pp 461, 463, 464, 467 Ohio, cement production of MR 1889-90, p 461; MR 1891, pp 532, 536 Ohio, clay, brick, and pottery industry ofMR 1882, pp 466, 470; MR 1883-84, pp 681, 684, 685-686, 693; MR 1885, pp 416, 418; MR 1886, pp 568-569; MR 1887, pp 536, 539, 540; MR 1888, pp 562-563, 566; MR 1891, p 509 MR 1882, pp 65-66; MR 1883-84, pp 12, 59, 66; MR 1885, pp 11, 43-45; MR 1886, pp 224, 230, 289-294; MR 1887, pp 169, 171, 281-288; MR 1888, pp 169, 171, 294-301; MR 1889-90, pp 147, 235-240; MR 1891, pp 180, 275, 287 MR 1885, pp 80, 93-96; MR 1886, pp 378, 384, 403-408; MR 1887, pp 383, 389, 407-409; MR 1888, pp 395, 400, 413-414; MR 1891, pp 360, 361, 366, 384-386 Ohio, fossils from Ann 8, 11, pp 884-891; Mon XVI, pp 27-228 Ohio, geologic and paleontologic investigations inAnn 3, pp 20-21; Ann 4, p 25; Ann 5, p 23; Ann 6, pp 35, 36, 74, 75; Ann 7, p 67; Ann 9, p 77; Ann 11, 1, p 74; Ann 12, 1, p 89 Ohio, geologic maps of, listed Ball 7, pp 77, 78, 80, 81, 82, 83, 84, 85, 86, 87 Ohio; glacial boundary in western Pa., Ohio, Ky, Ind., and Ill.....Bull 58 Ohio, glacial investigations in Ann 3, pp 334, 337, 339-342; Ann 7, pp 157, 227-228 Ohio, gypsum deposits and industry of MR 1882, p 527; MR 1883-84, p 811; MR 1885, p 462; MR 1886, p 620; MR 1887, pp 596-599; MR 1889-90, p 465; MR 1891, pp 580, 582 Ohio, iron and steel from, statistics of Ann 2, p xxviii; MR 1882, pp 120, 125, 129, 130, 131, 132, 133, 134, 135, 136, 137; MR 1883-84, pp 252, 275-276; MR 1885, pp 182, 184, 186; MR 1886, pp 18, 56-61; MR 1887, pp 11, 16, 46; MR 1888, pp 14, 17, 23; MR 1889-90, pp 10, 12, 17; MR 1891, pp 12, 26, 54, 55, 61 Ohio, lime production of MR 1887, p 533; MR 1888, p 556 Ohio, limestones, analyses ofBull 55, p 80; MR 1889-90, p 417 Ohio, limestone production of......MR 1891, pp 464, 467 Ohio, mineral springs of......Bull 32, pp 130-134; MR 1883-84, p 984; MR 1885, p 539; MR 1886, p 718; MR 1887, p 685; MR 1888, p 628; MR 1891, pp 603, 607 Ohio, minerals of, the useful......MR 1882, pp 718-721; MR 1887, pp 775-778 Ohio, mining laws of...... MR 1886, pp 734-740 Ohio, natural gas localities and statistics ofMR 1883-84, pp 236, 237, 243; MR 1885, pp 166-167; MR 1886, pp 504-508; MR 1887, pp 466, 479-484; MR 1888, pp 483-485, 489-499; MR 1889-90, p 367; MR 1891, p 438 Ohio; petroleum and inflammable gas in Ohio and Indiana, the Trenton lime-Ohio, petroleum localities and statistics of......MR 1882, p 189; MR 1883-84, pp 215-216; MR 1885, p 146; MR 1886, pp 441,

> 458-461; MR 1887, pp 438, 451; MR 1888, pp 444, 459-462; MR 1889-90, pp 292, 318-329; MR 1891, pp 405, 407, 426-431

.

-

١

-

Ohio, rocks of, their classification, etc	
pp 41, 43, 87, 94, 101-102, 140, 177, 18	
Ohio, salt-making in	
Ohio, salt from, statistics of	
MR 1883-84, pp 827, 836-839; MR 1885, pp 474	
1886, pp 628, 637; MR 1887, pp 611, 618–619; pp 597–598, 604; MR 1889–90, pp 482, 488; M R 1	
Ohio sandstone, analyses of	
Ohio, sandstone production of	
Ohio; stratigraphy of the bituminous coal field in Pennsylvania, Ohio,	and
West Virginia	
Ohio and Indiana, limestones from, analyses ofBull 60, j Oil fields of the United StatesMR 1883-84, j	
• Oil. See, also, Petroleum.	p 214-220
Oilstones and whetstones, statistics of	on 55 3-555
Olenellus Howelli, from the Eureka dist., Nev., observations on Mon VIII	
Olenellus shale of NevadaMon xx	
Olenellus zone, bibliography of the rocks and fossils of the Ann 10, 1, 1	op 516-524
Olenellus zone, geographic distribution of the fauna of the, in Europe	
	pp 577–581
Olenellus zone, geographic distribution of the fauna of the, in North Ame	ricaAnn
	pp 564–577
· Olenellus zone, geologic description of theAnn 10, 1, 1	
Olenellus zone, historical review of the, for EuropeAnn 10, 1, 1	
Olenelius zone, historical review of the, for North America Ann 10, 1, 1	
Olenellus zone, notes on the genera and species of the	
North America	
Olenellus zone, the lower Cambrian, fauna of the	
Oligocene insects from Colorado and Utah	
Oligoclase from Bakersville, N. C., description and analysis of Bull 60, 1	
Olivenite from the Tintic mining district, Utah, descriptions and analyses	
20, pp 83–84; Bull 55	
Olivine in basalts of the Eureka district, Nevada	pp 258-259
Ontario. See Canada.	
Oölite from Ireland compared with Kentucky limestone	
Oölitic sand from shore of Great salt lake, analysis ofBu Oölitic sand of lake Bonneville and of Great salt lakeMe	
Opal. See Precions stones.	л , р 10а
Optical properties of plagioclase in pyroxene-andesite	on 350-354
Oquirrh mountains, Utah, Archean and Algonkian rocks of theBul	
Orange sandAnn 12, 1, 1	
Ore bodies and fissures, connection between	
Ore bodies and tissures, relative ages of	n VII, p 76
Ore bodies, caves in connection with	
Ore bodies, effects of oxidation on the bulk ofMon	
Ore bodies, electrical activity of Ann 2, pp 320-324; Mon 111, pp 309-36	
Ore bodies of New Almaden, California, form of the	
Ore bodies of Virginia group of bonanzas in Nevada	
Ore bodies; vein formation, theories of Mon 111, pp 18–21, 30; Mon VII, 187–190; Mon XII, p 378; Mon XIII, pp 407–450, 473–475; Mon XX, j	
Ore deposits, age of	
Fire deposite, age of	
deposits, fallacies regarding	
deposits in general, classification of Ann 2, pp 231-233; Mon XII, p	

Ore deposits of New Idria mine, California, age of, etc.... Mon XIII, pp 302-304, 307 pp 261-263, 289-290, 308-309, 327-330, 394-450, 471-475 Ore in Prospect mountain, Eureka district, Nevada, source of the..... Mon VII, p 91 Ore roasting......Bull 26, pp 16–18, 22–24, 76 Ores and slags, classification of.....Bull 26, pp 70–73 Mon XIII, pp 397, 438; Mon XX, pp 310-311 Ores, iron, analyses ofBull 42, pp 144-145; Bull 78, pp 125-127 Ores, iron, of Wisconsin and MichiganAnu 10, 1, pp 409-422 Ores of Eureka district, Nevada, comparison of, with deposits of Raibl, Carin-VII, pp 93-106, 188 Ores of Eureka district, Nevada, miner's classification of the Mon VII, pp 59-60 Ores of Eureka dist., Nev., source of the .. Ann 4, pp 247-249; Mon VII, pp 80-92, 187 Ores of Leadville district, Colorado, description and composition of the Ann 2, p 235; Mon XII, pp 376-377, 543-548, 616-619 Ores of Leadville dist., Colo., manner of occurrence of Mon XII, pp 375, 540-543 Ores of manganese, analyses of......Bull 78, pp 127-128 Ores of Prospect mountain and Ruby hill, Eureka district, Nevada......Ann 4, p 250; Mon VII, pp 50-63 Oregon, aboriginal lapidary work inMR 1891, p 551 Oregon, altitudes inBull 5, pp 241-244; Bull 72, p 226; Bull 76 Oregon; basalt from mount Thielson, analysis ofBull 9, p 15 Oregon; borax deposits at Chetco MR 1889-90, pp 504-505 Oregon, boundary lines of, territory formed, state admitted......Bull 13, pp 31, 128 Oregon; Chico-tejon series in Oregon and Washington territory, the occurrence of equivalents of the......Bull 51, pp 28-32

442 PUBLICATIONS OF THE U. S. GEOLOGICAL SUBVEY. (BULL 100.

,

MR 1882, pp 94-95; MR 1883-84, pp 12, 66; MR 1885, pp 11, 45; MR 1886, pp 225, 230, 294-295; MR 1887, pp 169, 288-290; MR 1888, pp 170, 171, 301; MR 1888-90, pp 147, 240-241; MR 1891, pp 180, 287 Oregon, Cretaceous rocks of......Bull 82, pp 181, 183, 184, 187, 194 Oregon, fossils from......Ann 8, 11, pp 922-923 Oregon, geologic and paleontologic investigations in.....Ann 4, p 41; Ann 5, p 49; Ann 6, pp 60, 73; Ann 7, p 102; Ann 8.1, pp 156-164; Ann 10, r, p 145; Ann 12, r, pp 57, 100, 116 Oregon, geologic reconnaissance in southernAnn 4, pp 431-464 Oregon; glaciers, existing, of the United States...... Ann 5, pp 303-355 1882, pp 172, 174, 176, 177, 178, 182; MR 1883-84, pp 312, 313, 314, 315; MR 1885, pp 201, 203; MR 1886, pp 104, 105; MR 1887, pp 58, 59; MR 1888, pp 36, 37; MR 1889-90, p 49; MR 1891, pp 75, 76, 77, 78, 79 Oregon, iron and steel from, statistics of Ann 2, p xxviii; MR 1882, pp 120, 129, 131; MR 1883-84, pp 252, 287; MR 1885, p 182; MR 1886, p 18; MR 1888, p 15; MR 1889-90, pp 10, 17; MR 1891, pp 12, 27 Oregon, mineral springs of Bull 32, pp 215-217; MR 1883-84, p 984; MR 1885, p 540; MR 1886, p 718; MR 1887, p 685; MR 1888, p 628; MR 1889-90, p 531 MR 1883-84, pp 537, 539; MR 1887, pp 127-128; MR 1891, p 168 Oregon; on marine Eocene, fresh-water Miocene, and other fossil Mollusca of Oregon; on the Quaternary and recent Mollusca of the Great basin, with descriptions of new forms; introduced by a sketch of the Quaternary lakes Oregon, California, and Washington, Cenozoic epoch in, general considera-Oregon, quicksilver production of MR 1887, pp 118, 125; MR 1889-90, p 94 Oregon, Tejon strata of......Bull 83, p 103 Oregon, topographic work in .. Ann 7, p 57; Ann 8, 1, p 105; Ann 9, p 59; Ann 10, 1, p 97 Oregon; water from Abert lake, analysis ofBull 9, p 28 pp 64-68 Organic processes of soil formation Ann 12, 1, pp 268-287 Organization, the business, of the United States Geological Survey ... Aun 8, 1, pp 3-69 Orogeny. See Diastrophism. Orton (E.), gypsum or land plaster in Ohio MR 1887, pp 596-601 Orton (E.), quoted on natural gas in Ohio......MR 1887, pp 479-484 Orton (E.), the Trenton limestone as a source of petroleum and inflammable gas in Ohio and Indiana...... Ann 8, 11, pp 475-662 Osmiridium, analyses of MR 1883-84, p 581 Ostreidæ, a review of the fossil, of North America......Ann 4, pp 273-430 Ostreidæ, Carboniferous, of North AmericaAnn 4, p 288 Ostreidæ, Crotaceous, of North America......Ann 4, pp 290-308 Ostreidæ, Jurassic, of North America Ann 4, pp 289, 290 Ostreidæ; life-history of the oyster.....Ann 4, pp 317-333 Ostreidæ, Miocene, of North America Ann 4, pp 312-314 Ostreidæ, North American Tertiary.....Ann 4, pp 309-316 Ostreidæ, Oligocene, of North America. Ann 4, pp 311, 312

• .

.

,

.

Ostreidæ, Pliocene and post-Pliocene, of North AmericaAnn 4, pp 314–316 OverplacementAnn 12, 1, pp 296–300
Owen's lake, California, analysis of water fromAnn 8, I, p 295; Bull 55, p 93 Owyhee river basin, Oregon, hydrography ofAnn 11, II, pp 85–86, 106 Oxide films on steel, relation between time of exposure, temper-value, and
color in
Oyster, life-history of the
Ozocerite, statistics of
Pachnolite from near Pike's peak, Colo., description, etc., ofBull 20, pp 49-55
Pacific coast, invertebrate fossils from theBull 51
Pacific coast, mineralogy of the, contributions to theBull 61
Pacific coast. See, also, California; Oregon; Washington.
Pacific slope, quicksilver deposits of the
Packard (R. L.), aluminum, statistics of
141; MR 1888, pp 160-164; MR 1889-90, pp 110-118; MR 1891, pp 147-163
Pahoehoe lava, character of Ann 4, p 95
Paints, mineral, analyses of
Paints, mineral, statistics ofMR 1883-84, pp 920-929; MR 1885, pp 524-533;
MR 1886, pp 702-714; MR 1887, pp 674-679; MR 1888, pp
616-622; MR 1889-90, pp 508-512; MR 1891, pp 595-598
Paleobotanists, biographical sketches of
Paleobotany, classification in, the natural method ofAnn 5, pp 431-452 Paleobotany, definition ofAnn 5, p 363
Paleobotany; flora of the Laramie group, synopsis of theAnn 6, pp 399–557
Paleobotany; flora, the older Mesozoic, of Virginia
Paleobotany; flora, the Potomac or younger Mesozoic
Paleobotany; flora, types of the LaramieBull 37
Paleobotany, future prospects of
Paleobotany; lignite and fossil wood of the Potomac formation
Paleobotany of the Dakota group
Paleobotany of the Eocene
Paleobotany of the Newark system
Paleobotany; plants, fossil, internal structure of, value of the study of the Bull 56,
рр 11–38
Paleobotany; plants, fossil, of the Triassic rocks of New Jersey and the Con-
necticut valley
Paleobotany; plants, fossil, the geographical distribution of Ann 8, 11, pp 663-960
Paleobotany, sketch of
Paleobotany; stratigraphy of the bituminous coal fields of Pennsylvania, Ohio,
and West Virginia (fossil plants mentioned)Bull 65 Paleobotany; travertine and siliceons sinter, the formation of, by the vegeta-
tion of hot springs
Paleobotany and botany, interdependence ofAun 5, pp 366–367
Paleobotany. See, also, Paleontology.
Paleontology; Aucella of California, remarks on the genus Mon XIII, pp 226-232
Paleontology; birds with teethAnn 3, pp 45-88
Paleontology; Brachiopoda and Lamellibranchiata of the Raritan clays and
greensand marks of New Jersey
Paleontology; butterflies, the fossil, of Florissant, ColoradoAnn 8, 1, pp 433-474
Paleontology; classification, paleontologic characters as a basis forAnn 7,
• pp 372–377
Paleontology; correlation papers: Archean and AlgonkianBull 86
Paleontology; correlation papers: CambrianBull 81
N .

١

4

~

444 PUBLICATIONS OF THE U. S. GEOLOGICAL SURVEY. [BULL 100.

•

.

Paleontology; correlation papers: CretaceousBull 82
Paleontology; correlation papers: Devonian and CarboniferousBull 80
Paleontology; correlation papers: EoceneBull 83
Paleontology; correlation papers: NeoceneBull 84
Paleontology; correlation papers: Newark
Paleontology; Crustacea, Paleozoic, a bibliography of, from 1698 to 1889Bull 63
Paleontology; Dinocerata, an extinct order of gigantic mammalsAnn 5,
pp 243-302; Mon x
Paleontology; Eureka district, Nevada, paleontologic divisions of strata in
the
Paleontology; fauna of the lower Cambrian or Olenellus zone Ann 10, 1, pp 509-763
Paleontology; faunas, Cambrian, of North AmericaBull 10; Bull 30
Paleontology; faunas, fossil, of the upper Devonian, from Tompkins county,
New York, to Bradford county, PennsylvaniaBull 3
Paleontology; faunas, fossil, of the upper Devonian, the Genesee section,
New YorkBull 41
Paleontology; faunas, the higher Devonian, of Ontario county, New YorkBull 16
Paleontology; fishes, fossil, of the Triassic rocks of New Jersey and the Con-
necticut valley
Paleontology; fishes, the Paleozoic, of North America
Paleontology; fossils, new Cretaceous, from CaliforniaBull 22
Paleontology; Gasteropoda and Cephalopoda of the Raritan clays and green-
sand marls of New Jersey
Paleontology; insects, fossil, a classed and annotated bibliogfaphy ofBull 69
Paleontology; insects, fossil, including myriapods and arachnids, systematic
review of our present knowledge ofBull 31
Paleontology; insects, known fossil, of the world, including myriapods and
arachnids, index to theBull 71
Paleontology; invertebrate fossils from the Pacific coastBull 51
Paleontology, invertebrate, of the EoceneBull 83
Paleontology, invertebrate, of the NeoceneBull 84
Paleontology, invertebrate, of the Newark systemBull 85, pp 58-61
Paleontology; invertebrates, the fresh-water, of the N. A. JurassicBull 29
Paleontology; Lahontan basin, Nevada, paleontologic contributions from
the
Palcontology, Mesozoic and Cenozoic, of CaliforniaBull 15
Palcontology; Mesozoic fossils
Paleontology; Mollusca, fossil, of western North America, marine Eocene,
fresh-water Miorene, and other
Paleontology; Mollusca, marine, list of, comprising the Quaternary fossils and
recent forms from American localities between cape Hatteras and cape
Roque, including the Bermudas
Paleontology; Mollusca, nonmarine fossil, of North America, a review of
the
Paleontology; Mollusca, the Quaternary and recent, of the Great basin, with
descriptions of new formsBull 11, pp 13-49
Paleontology; Molluscan fauna, the relation of the Laramie, to that of the
succeeding fresh-water Eocene and other groupsBull 34
Paleontology; Nantucket, the geology of, with lists of invertebrates. Bull 53, pp 34-38
Paleontology, objects of Ann 5, pp 363-364
Paleontology of the Eureka district. NevadaAnn 3, pp 256-259,
261, 262, 265–267, 269, 270–271; Mon VIII; Mon XX, pp 319–333
Paleontology; Ostreidæ, fossil, of North America, a review of the Ann 4, pp 27-430
Paleontology; quicksilver belt of California, historical geology of the, with
lists of fossils
tology tendency to specialize in
atology, tendency to specialize inAnn 9, p 22

1

.

Paleontology; Tertiary and Cretaceous strata of the Tuscaloosa, Tombigbee, and Alabama rivers, with mention of invertebrates.....Bull 43 Paleontology; Texas, the present condition of knowledge of the geology of, with mention of invertebrates.....Bull 45 Paleontology, value of, to stratigraphyBull 56, pp 11-12 Paleontology, vertebrate, of the Newark system......Bull 85, pp 54-58 Paleontology. See, also, Paleobotany. Paleozoic Crustacea, bibliography of, from 1698 to 1889, including a list of North American species and a systematic arrangement of genera.....Bull 63 Paleozoic formations in the Acadian province, correlations and classifications of. Bull 80, pp 226-257 Paleozoic formations in the Eureka district, Nevada......Ann 3, pp 248-272; Mon xx, pp 11-13, 34-185 pp 216-220; Mon XII, pp 53-70, 277-278 Paleozoic history of the Mississippi valley and of the Rocky mountain region...Bull 57, pp 11, 12 Paleozoic rocks and history of northeastern Iowa and contiguous territory Ann 11, 1, pp 308-334, 347-353 Paleozoic rocks of California......Bull 19, pp 21-23 Paleozoic section of Nevada, with vertical range of genera..... Mon VIII, pp 284-285 Paleozoic. See, also, Cambrian; Carboniferous; Devonian; Silurian. Pallasite from Kausas, description and analysis of......Bull 78, p 94 Palmitic acid, compressibility and thermal expansion ofBull 92, pp 32-33 Paramorphism, general discussion ofBull 28, pp 45-49 Paramorphism in relation to uralitizationBull 62, pp 52-54 Paramorphism of pyroxene to hornblendeBull 28, p 46; Bull 59, pp 25-27 Paria plateau, Grand cañon district, description of the......Ann 2, p 70; Mon 11, pp 10, 199-202 Park range, Wyo., literature of the geology of the Bull 86, pp 272, 274, 275, 316 Parker (E. W.), asbestos, statistics of MR 1891, pp 591-592 Parker (E. W.), asphaltum, statistics ofMR 1889-90, pp 477-481; MR 1891, pp 452-455 Parker (E. W.), buhrstones, statistics ofMR 1891, p 552 Parker (E. W.), coal, statistics of MR 1889-90, pp 145-286; MR 1891, pp 177-356 Parker (E. W.), emery and corundum, statistics of...... MR 1891, p 556 Parker (E. W.), fluorspar, statistics of MR 1891, p 586 Parker (E. W.), gypsum, statistics of MR 1891, pp 580-583 - Parker (E. W.), oilstones and whetstones, statistics ofMR 1891, pp 554-555 Parker (E. W.), soapstone, statistics of MR 1891, pp 593-594 Parker (E. W.), sulphur, statistics of MR 1891, pp 564-571 Peace creek bone bedBull 84, pp 130-131 Peale (A. C.), administrative report for 1886-87 Ann 8, I, pp 146-148

INDEX.

WARMAN.] .

445

İ

Peale (A. C.), administrative report for 1887-88.....Ann 9, pp 111-114 Peale (A. C.), administrative report for 1888-89 Ann 10, I, pp 130-132 Peale (A. C.), administrative report for 1889-90Ann 11, I, p 82 Peale (A. C.), lists and analyses of the mineral springs of the U. S. Bull 32 Peale (A. C.), mineral waters, statistics ofMR 1883-84, pp 978-987; MR 1885, pp 536-543; MR 1886, pp 715-721; MR 1887, pp 680-687; MR 1888, pp 623-630; MR 1889-90, pp 521-535; MR 1891, pp 601-610 Pecos valley, New Mexico, irrigation in the Ann 12, 11, pp 282-290 Pele's hair in Hawaii......Ann 4, p 108 Pennsylvania, altitudes in......Bull 5, pp 245-274; Bull 76 Pennsylvania, anthracite coal fields of, description and production of the......MR 1882, pp 7-24 Pennsylvania; bituminous coal field in Pennsylvania, Ohio, and West Virginia, stratigraphy of theBull 65 Pennsylvania, boundary lines ofBull 13, pp 78-80 Pennsylvania, bromine industry ofMR 1885, p 487; MR 1886, p 642; MR 1887, pp 626, 627; MR 1888, p 613; MR 1889-90, p 493; MR 1891, p 579 MR 1887, pp 514, 516; MR 1888, pp 536, 541, 545; MR 1889-90, pp 373, 418-427; MR 1891, pp 457, 460, 461, 463, 464, 467 Pennsylvania, Cambrian rocks ofBull 81, pp 124-132, 288-289, 382-383 Pennsylvania, coment manufacture inMR 1887, p 527; MR 1888, p 551; MR 1889-90, p 461; MR 1891, pp 532, 536 Pennsylvania, Cenozoic gravels of.....Bull 84, pp 44-45 Pennsylvania, clay, brick, and pottery industry of.....MR 1882, pp 465, 469; MR 1883-84, pp 696, 698; MR 1885, pp 416, 418; MR 1886, p 569; MR 1887, pp 536, 539, 540; MR 1888, pp 563, 566; MR 1891, pp 503-504 Pennsylvania, coal area and statistics ofAnn 2, p xxviii; MR 1882, pp 7-32, 67-72; MR 1883-84, pp 12, 66-87; MR 1885, pp 11, 45-64; MR 1886, pp 224, 230, 295-340; MR 1887, pp 169, 171, 290-350; MR 1888, pp 169, 171, 301-360; MR 1889-90, pp 241, 252-269; MR 1891, pp 180, 288-320 Pennsylvania, cobalt deposit in ... MR 1882, p 421; MR 1883-84, p 546; MR 1885, p 363 Pennsylvania, coke in, the manufacture of MR 1883-84, pp 175-196; MR 1885, pp 80, 96-111; MR 1886, pp 378, 384, 408-417; MR 1887, pp 383, 389, 409-420; MR 1888, pp 395, 400, 414-425; MR 1891, pp 360, 366, 386-394 Pennsylvania, Cretaceous deposits ofBull 82, p 87 Pennsylvania; fossil faunas of the upper Devonian along the meridian of 76° 30', from Tompkins county, N Y., to Bradford county, Penn......Bull 3 Pennsylvania, fossils from Ann 8, 11, pp 862-870; Mon XVI, pp 85-123 Pennsylvania, geologic and paleontologic investigations in Ann 5, p 52; Ann 6, pp 25, 31, 35, 74, 75; Ann 7, pp 67, 83; Ann 8, 1, p 168; Ann 9, pp 77, 122 Pennsylvania, geologic maps of, listedBull 7, pp 64-76, 162, 163 Pennsylvania; glacial boundary in western Pennsylvania, Ohio, Kentucky, Indiana, and IllinoisBull 58 Pennsylvania, glacial investigations in . . . Ann 3, pp 341-343, 346, 348, 351; Ann 7, p 157 Pannsylvania, graphite mines in MR 1886, p 686 Pennsylvania, iron and steel from, statistics ofAnn 2, p xxviii, MR 1882, pp 120, 125, 129, 130, 131, 132, 133, 134, 135, 136, 137; MR 1883-84, pp 252, 270; MR 1885, pp 182, 184, 186, 188; MR 1886, pp 14, 18, 52-56; MR 1887, pp 11, 16, 44-46; MR 1888, pp 14, 17, 23, 25; MR 1889-90, pp 10, 12, 17; MR 1891, pp 12, 20, 54, 55, 61 Pennsylvania, limestone from localities in, analyses of MR 1889-90, pp 421-424

Pennsylvania, limestone production ofMR 1891, pp 464, 467 Pennsylvania, manganese ore in.....MR 1885, pp 342-343; MR 1888, p 124 Pennsylvania, marble production of......MR 1891, pp 468-469 Pennsylvania, mineral springs of......Bull 32, pp 44-49; MR 1883-84, p 984; MR 1885, p 540; MR 1886, p 718; MR 1887, p 685; MR 1888, p 628; MR 1889-90, pp 531-532; MR 1891, pp 603, 607 Pennsylvania, minerals of, the useful MR 1882, pp 721-726; MR 1887, pp 779-785 Pennsylvania, mining laws of MR 1886, pp 759-790 Pennsylvania, natural gas localities and statistics of MR 1883-84, pp 236, 243; MR 1885, pp 162-165; MR 1886, pp 490, 502-504; MR 1887, pp 466, 467-474; MR 1888, p 489; MR 1889-90, p 367; MR 1891, p 438 Pennsylvania, Newark system in......Bull 85, pp 20, 21, 83, 84 Pennsylvania, nickel ore in MR 1882, pp 404-405; MR 1883-84, p 537; MR 1889-90, p 124 Pennsylvania, ocher production of......MR 1891, p 595 Pennsylvania; petroleum, localities and statistics of MR 1882, pp 190, 199-202; MR 1883-84, pp 214-215, 221-224; MR 1885, pp 131-145; MR 1886, pp 441, 442-457; MR 1887, pp 438, 439-450; MR 1888, pp 444, 445-459; MR 1889-90, pp 292, 295-318 Pennsylvania, rocks of, their classification, etoBull 80, pp 42, 83-112, 124-125, 131, 260-261 Pennsylvania, salt from, statistics of......MR 1882, pp 532-534, 835-836 Pennsylvania, sandstone from Luzerne, Blair, and Fayette counties, analyses of.....MR 1889-90, pp 419, 420 Pennsylvania, slate production of......MR 1891, pp 472, 473 Pennsylvania, topographic work in.....Ann 10, r, pp 87, 89; Ann 11, 1, p 36; Ann 12, 1, p 26 Pennsylvania, zinc and zinc works in......Anu 2, p xxix, MR 1882, pp 361-365, 373; MR 1883-84, p 476 Penokee iron-bearing series of Mich. and Wis......Ann 10, 1, pp 341-507; Mon XIX Penrose (R. A. F.), jr., nature and origin of deposits of phosphate of lime, with an introduction by N. S. Shaler.....Bull 46 Penrose (R. A. F.), jr., quoted, on the lignite beds of Texas..... MR 1891, pp 327-328 Perezonal formationsBull 84, pp 98-99 Peridotite of Elliott co., Ky., composition, origin, etc., of. Bull 38; Bull 42, pp 136-137 Peridotites and associated serpentines near Baltimore, Maryland......Bull 28, p 50 Perkins (J.), lists of ores, minerals, and mineral substances of industrial importance in Alaska, California, Nevada, Oregon, and Washington..... MR 1882, pp 760, 767-769, 772, 773, 775 Permian in Kansas and Nebraska and other parts of the United States, discus-Permian of the Grand canyon district Ann 2, pp 64, 91-94; Mon 11, pp 16, 43-46, 117-121 Permian strata of the Plateau country.....Ann 6, pp 134-135, 184-185 Permian. See, also, Carboniferous. Perrenoud (G. F.); talc, statistics ofMR 1885, pp 534-535 Persia, fossil plants of, literature of the Ann 8, 11, p 797 Persia, gold from, analysis ofBull 60, p 137 MR 1885, p 229; MR 1886, p 128; MR 1887, p 88; MR 1888, p 73; MR 1889-90, p 73; MR 1891, pp 101, 102 Peru, iodine production ofMR 1883-84, pp 856-857; MR 1885, p 488

Petalite from Peru, Maine, description and analysis ofBull 60, p 129 Peters (E. D.), jr., the mines and reduction works of Butte city, MontanaMR 1883-84, pp 374-396 Peters (E. D.), jr., the roasting of copper ores and furnace products......MR 1882, pp 280-297 Petrographic and paleontologic characters of Devonian beds in New York...Bull 16, pp 13-17, 35-39, 67-68 Petrographic character as a basis for classification of formations ... Ann 7, pp 377-390 Petrographic character of Obsidian cliff, Yellowstone park......Ann 7, pp 261-272 Petrographic description of rocks from the Tewan mts., N. M......Bull 66, pp 10-17 Petrographic descriptions; ferruginous slates, cherts, etc., of the Penokee Petrographic descriptions; general or miscellaneous schists of the Penokee series Ann 10, 1, pp 354-362, 372-375, 426-434 1, pp 427, 429-432 Petrographic laboratory of the Geological Survey Ann 10, 1, pp 29, 43-44 Potrographic studies in the Archean formations of the northwestern states Ann 5, pp 209-242 Petrographic work of the Geological Survey, review of the Ann 10, 1, pp 42-52 Petrography, bibliography of American, 1886......Bull 44, p 27 Petrography, bibliography of American, 1887-89 Bull 75, p 128 Petrography; description and analyses of the yellow clay and white marl of Petrography, microscopic, development of......Bull 62, p 35 Petrography, microscopic, of the eruptive rocks of the Eureka district, Petrography, microscopic, of the Great basin and mounts Rainier, Hood, Shasta, Petrography of cape Ann, Massachusetts.....Ann 9, pp 605-610 Petrography of rocks of the basement series in northern WisconsinAnn 10, I, pp 354-363 Petrography of the rocks of the Keweenaw series Ann 3, pp 101-115; Mon v, pp 34-133 Petrography; thinolite from lake Lahontan and the Mono basinBull 12 Petrography; transitions in mineralogical composition of igneous rocks......Bull 66, pp 17-20 Petrography. See, also, Lithology. Petroleum, accumulation of, modes ofAnn 8, 11, pp 507-519 Petroleum, American, character and composition ofMR 1889-90, pp 288-230 pp 463-487; MR 1887, pp 456-463; MR 1888, pp 467-480 Petroleum from Cuba......Bull 78, pp 98-104 Petroleum; geological factors in gas and oil production Ann 8, 11, pp 581-589 Petroleum, statistics of MR 1882, pp 186-212; MR 1883-84, pp 214-232; MR 1885, pp 130-154; MR 1886, pp 439-487; MR 1887, pp 436-463; MR 1888, pp 442-480; MR 1889-90, pp 287-365; MR 1891, pp 403-435 Petroleum, total product of, in the United States and Canada since 1859.......MR 1888, pp 443-444; MR 1891, pp 408-409 ٠

WABMAN.]	INDEX.	449
Petroleum and inflamma	ble gas in Ohio and Indiana, the Tre	nton limestone
	tore gas in only and initiana, the file	
	as, theories respecting the origin of	
	ited bitumens, the origin, constitution	
01		. Ann 11, 1, pp 589-616
Phanerogams from the pa	arboniferous basins of southwestern M	
		, 98, pp 105–109
Phenacite from Crystal p	oark and Florissant, Colorado	Bull 20, pp 68-70
	ining in North Carolina	
I (<i>ji</i>)	tilizer trade in North Carolina in 1886.	
	ural-gas field of Indiana	
	re and origin of deposits of	
Phosphate rock, statistic	es and analyses of MR	1882. pp 504–521 ; MR
	ор 783–805; MR 1885, pp 445–455; MR 1	
1887, pp	580-590; MR 1888, pp 586-593; MR	1889–90, pp 450–455
	y of	
Phosphates, foreign sour	rces of MR 1883-84, pp 803-801;	; MR 1885, pp 454-455
Phosphates of Florida	Bull 46, pp 78–79;	; MR 1891, pp 562-563
Phosphates of Martha's v	vineyard	Bull 46; p 78
Phosphates of North Car	rolina	Bull 46, pp 70–75
Phosphates of South Car	olina	MR 1882, pp 504-521;
-	MR 1887, pp 580-584;	; MR 1891, pp 557-562
Phosphatic deposits of F	lorida, character and correlation of t	hoBull 84,
	nn 111	110 190 191 194 140
Phosphatic limestone be	ds of Kentucky	Bull 46, pp 116-117
	mulation of, in morrasses	
Phosphoric acid, separat	ion of, in rock analyses	Bull 78, pp 87-90
Phosphorites, foreign		Bull 46, pp 46-59
	۱g	
	ntries, production of	
Phosphorus in steel	•••••••••••••••••••••••••••••••••••••••	Bull 25, p 14
Phosphorus oxychloride,	, the action of, on the ethers and ch	lorhydrines of
Phosphorus, statistics of	,	.MR 1886, pp 676-677
	anges of California described	
Physical and chemical ef	fect of sudden cooling of glass	Bull 42, pp 98-131
Physical effect of precipi	itants	Bull 36, pp 24-26
Physical effect of temperative	ature in subsidence of fine solid partic	cles in liquidsBull
• -		36, pp 21-24
Physical geology of the (Grand canyon district	Ann 2, pp 47-166
	e iron-carburetsBull	
Physics and chemistry, v	work in, during 1884–85Ann	1 6, pp 86-88; Bull 27
	vork in, during 1885–86Ann 7	
	vork in, during 1886-87Ann 8, 1	
Physics and chemistry, w	vork in, during 1887–88	, pp 141-143; Bull 60
	vork in, during 1888-89Ann 10, 1	
	vork in, during 1889–90Ann 11, 1	
	vork in, during 1890-91Ann 12, 1	
-	Iges and deltas of lake Agassiz	
	Foroweap valley, Arizona	
	of the Paria plateau	
	asins, origin of	
	bearing rocks of lake Superior, in rela	
		Mon 11 nn 165 160

.

•

•

,

-

450 PUBLICATIONS OF THE U. S. GEOLOGICAL SURVEY. (BUIL 100.

Physiography of Texas.....Bull 45, pp 45-54 Physiography of the Hawaiian islands.....Ann 4, pp 81-89, 212-219 Physiography of the region about Chesapeake bayAnn 7, pp 548-564 Physiography; river courses in Washington territory, changes in, due to gla-Physiography; surface of the Kaibab plateau......Mon 11, pp 135-139, 192-198 Physiography; terraces of the Grand canyon dist ... Mon 11, pp 32, 35-37, 40, 42, 46-47 Physiography; terraces of the upper Ohio river district.....Bull 58, pp 22-38, 80-96 Mon I, pp 23-170; Mon XI, pp 87-124 pp 156, 181-182 Physiography; walls of the Grand canyon of the Colo...Mon 11, pp 140-170, 173-178 Physiography and geology of portions of Colo., Utah, and Wyo. Ann 9, pp 677-712 Piorallumogene from vicinity of Las Vegas, New Mexico, analysis of. Bull 78, p 121 Piedmont region of the middle Atlantic slope.....Ann 7, pp 548-550 Pig iron. See iron. Pilling (J.C.), resignation of, from office of chief clerk.....Ann 12, I, p 19 Pipestone, red, from Minnesota, analysis and tests ofMR 1889-90, p 404 Plantamour (E.), hypsometric method of.....Ann 2, pp 480-488, 548-549 Plant life, past and present, of the earth, table and diagrams of, by types and geologic formations, with discussions thereof......Ann 5, pp 439-452 Plants and animals in relation to soil formation Ann 12 I, pp 268-287 Plants, fossil, description of silicified species of, from the Potomac formation......Bull 56, pp 43-52 Plants, fossil, description of species of the Laramie......Bull 37, pp 13-115 Plants, fossil, description of the species of the Potomac or younger Meso-Plants, fossil, descriptions of genera and species of, from the Trias of New Jersey and the Connecticut valley...... Mon xiv, pp 82-95 Plants, fossil, discussion of table of distribution of the Laramie.. Ann 6, pp 515-536 Plants, fossil, geological affinities of the Potomac or younger Mesozoic Mon xv, pp 333-348 Plants, fossil; list of species of the Potomac formation identical with or allied to species described from other localities and formations... Mon xv, pp 358-367 Plants, fossil; list of species of the Potomac formation, with the localities Plants, fossil, localities for the Potomac or younger Mesozoic Mon xv, pp 10-33 Plants, fossil; localities other than those of the Potomac formation at which Potomac species or their allies have been found......Mon xv, pp 368-372 Plants, fossil, of the Devonian of the Eureka district, Nevada Mon xx, pp 69-70 Plants, fossil, of the higher Devonian of Ontario co., N. Y., Bull 16, pp 25-28, 63-65 Plants, fossil, of the Laramie age Ann 6, pp 436-440 Plants, fossil, of the Newark systemBull 85, pp 62-65, 126-129

ming.

Plants, fossil; sketch of paleobotany......Ann 5, pp 357-452 Plants, fossil; stratigraphy of the bituminous coal field of Pennsylvania, Ohio, and West Virginia, with mention of species......Bull 65 Plants, fossil, synopsis of the flora of the Laramie group of Ann 6, pp 399-557 Plants, fossil, table of distribution of the LaramieAun 6, pp 440-514 Plants, fossil, table of number of species of, from each geological formation .. Ann 5, pp 440-441 Plants, fossil, table of the, from the older Mesozoic of N. C..... Mon VI, pp 122-123 Plants, fossil, table of the, from the older Mesozoic of Virginia.e.. Mon VI, pp 92-93 Plants, fossil, the geographical distribution of.....Ann 8, 11, pp 663-960 Plants, fossil; the older Mesozoic flora of North Carolina, with description of N Plants, fossil; the older Mesozoic flora of Virginia, with description of species. . Mon VI, pp 1-96 Plants, fossil, value of the study of the internal structure of, with review of its progress......Bull 56, pp 11-38 Plants; travertine and siliceous sinter, the formation of, by the vegetation of Plateau country of the western part of the United States, map showing the ... Ann 6, pp 114-115 Plateau province of western United StatesAnn 2, pp 49-68; Ann 6, 113-124; Mon 11, pp 9-15, 217-218 Plateau province. See, also, Arizona; Colorado; New Mexico; Utah; Wyo-Platinum, foreign sources of MR 1883-84, pp 576-577; MR 1885, pp 367-368 Platinum, pyro-electric qualities of alloys ofBull 54, pp 126-164

MR 1883-84, pp 576-580; MR 1885, pp 367-369; MR 1886, pp 222-223; MR 1887, pp 112-143; MR 1888, pp 165-167; MR 1889-90, pp 143-144 Platte river basin, hydrography of the......Ann 12, 11, pp 238-240 Playa lakes and playas, especially those in the Lahontan basin Mon XI, pp 81-85 Pleistocene bitumen deposits......Ann 11, 1, pp 595-596 Pleistocene climate as revealed by the lake Lahontan records.... Mon x1, pp 255-268 Pleistocene climate, especially of the Great basin......Ann 4, pp 163-161; Mon I, pp 265-318 Pleistocene; Columbia formation, description of the...... Ann vii, pp 594-612, 635; Ann 12, 1, pp 384-407 Pleistocene; Columbia formation in relation to the Lafayette. Ann 12, 1, pp 430-496 Pleistocene, donudation in the Grand canyon of the Colorado during the Ann 2, pp 95-101 Pleistocene; deposits of hot springs......Aun 9, pp 619-676

Pleistocene; driftless area of the upper Mississippi.....Ann 6, pp 205-322 Pleistocone; earthquake, the CharlestonAnn 9, pp 209-528 Pleistocene; earthquakes in California in 1889.....Bull 68 Pleistocene epochs, provisional classification of the, with attendant or characteristic phenomena.....Ann 6, p 212; Mon 1, p 273 Pleistocene formations of the Leadville district, Colorado......Ann 2, pp 220-221, 256; Mon XII, pp 40-42, 71-73 Pleistocene fossils and recent forms from American localities between cape Hatteras and cape Roque, including the Bermudas......Bull 24 Pleistocene; glacial phenomena about Leadville, Colorado Ann 2, pp 228-230 Pleistocene; glaciation; terminal moraine of the second glacial epoch...... Ann 6, pp 285-402 Pleistocene history of Mono valley, California......Ann 8, 1, pp 261-394 Pleistocene history of northeastern Iowa Ann 11, 1, pp 189-577 Pleistocene history recorded in the Columbia formation......Ann 7, pp 637-639 Pleistocene; lake Bonneville, geological history of Ann 2, pp 167-200; Mon 1 Pleistocene; lake Lahontan, northwestern Nevada, geological history of..... Ann 3, pp 195-235; Mon XI Pleistocene; lake shores, topographic features of Ann 5, pp 75-123 1, pp 268-269; Mon 1, pp 6-7 Pleistocene lakes of the Great basin, sketch of the Bull 11, pp 9-12 Pleistocene Mollusca of the Great basin Bull 11, pp 13-66; Mon 1, pp 298-299 Pleistocene; morasses, fresh-water, of the United States Ann 10, 1, pp 261-339 Pleistocene of central OregonAnn 4, pp 435-464 Pleistocene of Martha's vineyard...... Ann 7, pp 306-325, 347-353 Pleistocone of mount Desert, Maine......Ann 8, 11, pp 984-1034 Pleistocene of southwestern Kansas......Bull 57, pp 38-45 Pleistocene of the vicinity of Chesapeake bay Ann 7, pp 545-646 Pleistocene on Nantucket island......Bell 53 Pleistocene, Ostreidæ of the......Ann 4, pp 314-316 Pleistocene, Quaternary, and Glacial, remarks on the use of the names...... Mon I. pp 22, 395-396 Pleistocene; river courses in the state of Washington, changes in, due to glaciation......Bull 40 Pleistocene; rock-scorings of the great ice invasions......Aun 7, pp 155-248 Pleistocene; subaërial decay of rocks and origin of the red color of certain Pleistocene; swamps, sea-coast, of castern United States......Ann 6, pp 359-398 Pleistocene; volcanic eruption, a late, in northern California and its peculiar Pleistocene volcanic eruptions in western U. S. Mon 1, pp 323, 326, 330, 336-338 Pliocene, boundaries of theBull 84, p 22 Pliocene. See, also, Neocene. Poicilitic structure of igneous rocks......Bull 62, pp 78, 79, 183, 196 Pollock (W. C.), digest of decisions relating to the use and control of water in the arid region. See p. 324 of this bulletin. Porcelain clays from China, analyses ofBull 27, pp 71-72

INDEX.

WARMAN.]

Porphyroids, schistose porphyries or, of MichiganBull 62, pp 119-122 Portland cement in America, history ofMR 1891, pp 535-537 Portland group of rocks of New Brunswick......Bull 86, pp 230-238 Portugal, copper production of MR 1882, p 254; MR 1883-84, pp 356, 367-368; MR 1885, pp 228, 237-238; MR 1886, pp 128, 133-135; MR 1887, pp 87, 95–96; MR 1888, p 73; MR 1889–90, p 73; MR 1891, p 100 Portugal, manganese production ofMR 1886, p 201; MR 1889-90, p 130 MR 1885, pp 507-508; MR 1886, pp 654-656 Portugal, tin production of MR 1883-84, p 618 Potassium and sodium, a method for the separation of, from lithium by the action of amyl alcohol on the clorides, with some reference to a similar separation of the same from magnesium and calcium Bull 42, pp 73-88 Potomac beds, location and geology of the Ann 7, pp 546-547, 613-616, 636; Mon xv, pp 33-62; Bull 56, pp 38-39 Potomac clays, description of the......MR 1891, p 492 Potomac formation, fossil wood and lignite of theBull 56 MR 1883-84, pp 685-692, 698-700; MR 1885, pp 419-421; MR 1886, pp 571-572; MR 1887, pp 542-545; MR 1888, pp 571-575; MR 1889-90, pp 441-444 Powell (J. W.), appointment of, to directorship......Anu 2, pp xi-xii Powell (J. W.), report of director for 1880-81.....Ann 2, pp xi-lv Powell (J. W.), report of director for 1881-82.....Aun 3, pp xv-xviii Powell (J. W.), report of director for 1882-53Ann 4, pp xiii-xxxii Powell (J. W.), report of director for 1883-84......Ann 5, pp xvii-xxxvi Powell (J. W.), report of director for 1884-85Ann 6, pp xv-xxix Powell (J. W.), report of director for 1885-86..... Ann 7, pp 3-42 Powell (J. W.), report of director for 1886–87......Aun 8, 1, pp 3–93 Powell (J. W.), report of director for 1887-88 Ann 9, pp 3-46 Powell (J. W.), report of director for 1888-89 Ann 10, 1, pp 3-80 Powell (J. W.), preliminary report of director on the irrigation survey (reprint of)..... Ann 10, 11, pp 15-29 Powell (J. W.), report of director on the irrigation survey for 1888-89...... Ann 10, II, pp 1-65 Powell (J. W.), report of director on the irrigation survey for 1889-90....Ann 11, 11, pp 1-200 Powell (J. W.), report of director for 1890-91......Aun 12, 1, pp 3-19 Powell (J. W.), report of director on the irrigation survey for 1890-91 Ann 12, II Powell (J. W.), statements before the committee on irrigation of the house of representatives...... Ann 11, 11, pp 203-289

454 PUBLICATIONS OF THE U. S. GEOLOGICAL SURVEY. [art. 100.

.

Powellite, a new mineral species, description and analysis ofBull 90, pp 34-37 Prairie soils
Pre-Cambrian rocks of North America, review of present state of knowledge of
the
Precions-metal ore deposits of the Comstock lode, Nevada, source of genesis
of the
Precions-metal ore deposits of the Leadville district, Colorado, source or
genesis of the
Precions-metal ore deposits, popular fallacies regarding
Precious metal statistics
331-401; MR 1882, pp 172-185; MR 1883-84, pp 312-321; MR
1885, pp/200-207; MR/1886, pp/104-108; MR/1887, pp/58-65;
MR 1899, pp 36-42; MR 1889-90, pp 48-55; MR 1891, pp 74-80
Precions metals, discovery of the, in Colorado
Precious metals of Eureka, Nevada
Precious metals. See, also, Gold; Silver.
Precious stores, Americau
Precious stones, foreign sources of
Precious stones, localities of, in the United StatesMR 1883-84, pp 728-781 Precious stones, statistics ofMR 1882, pp 482-503; MR 1883-84, pp 723-782; MR
rections atomes, statistics of MR 1882, pp 42-305; MR 1885-49, pp 125-182; MR 1886, pp 595-605; MR 1887, pp 555-579; MR
1889, pp 580-585; MR 1889-90, pp 445-448; MR 1891, pp 539-551
Pressure and temperature, dependence of fluid volume ou
Pressure, contractions due to cooling under
Pressure, effect of, on the electrical conductivity of mercury Bull 92, pp 68-77
Pressure, high, the behavior of solids under
Pressure in relation to schistose structure
Pressure, influence of, on crystallization of igneous magmas
Pressure, very high, method of obtaining and of measuringBull 96, pp 17-32
Pre Tertiary igneous rocks of Eureka district, NevadaAnn 3, pp 273-276;
Mon xx, pp 218-229
Priceite from Chetco, Oregon, analysis ofMR 1889-90, p 505
Primeval rocks, possible character of
Primitive rocks, history of the termBull 86, p 470
Prince Edward island, presence or absence of Newark rocks on Bull 85, pp 25-31
Principles and definitions in geologic scienceAnn 11, 1, pp 238-303
Prochlorite from Foundry ran, Georgetown, D. C., analysis of
Proctor (J. R.), list of ores, minerals, and mineral substances of industrial im-
portance in Kentucky
Propylite, a decomposition product of various rocksAnn 2, p 297; Mon 111, pp 81-
90, 135–144, 375; Bull 17, p 30
Prosopite from near Pike's peak, Colorado, occurrence, chemical investiga-
tion, etc., ofBull 20, pp 62-66
Prospect mountain limestone at Eureka, Nevada
Prospect mountain quartzite at Eureka, Nevada
Prospecting, methods of, in the Eureka district, Nevada Mon VII, pp 139-149
Prospecting rules for Penokee district
Pseudodiabase of the Coast ranges of CaliforniaMon XIII, pp 94-99, 101-102
Pseudodiorite of the Coast ranges of California
Pseudomorphism after limestone, evidences of, in ores
Pteropoda; Matthevia from the upper Cambrian of New York, description
ofBull 30, pp 223–225
Pteropoda of the Cambrian of the Eureka district, Nevada Mon VIII, pp 23-24 Pteropoda of the Carboniferous of the Eureka district, Nevada Mon VIII, p 264
Pteropoda of the Devonian of the Eureka district, Nevada
- the point of the matched districtly riot dam the pp 100-200

•

.

Pteropoda of the higher Devonian of Ontario county, New YorkBull 16, pp 22, 56-57	
Pteropoda of the lower Silurian of the Eureka district, Nevada Mon VIII, pp 85-86	
Pteropoda of the middle Cambrian of North AmericaBull 30, pp 131-146	
Pteropoda of the Olenellus zoneAnn 10, 1, pp 620-625	
Puerco beds, literature and correlation of theBull 83, pp 119-129, 137-138, 145-146	
Puerco river, New Mexico, irrigation possibilities along the Ann 12, 11, pp 275-277	
Puget group, digest of the literature pertaining to theBull 83, pp 107-110	
Puget group of WashingtonBull 84, pp 229-230	
Puget sound region, Molluscan fauna from theBull 51, pp 49-63	
Pumice refused by basalt	
Pumice, rhyolitic, of the Eureka district, Nevada	
Pumice-stone, statistics of MR 1882, pp 480; MR 1883-84, p 721; MR 1885, p 433	
Pumpelly (R.), administrative report for 1879-80Aun 1, pp 57-60	
Pumpelly (R.), administrative report for 1880-81Ann 2, pp 35-40	
Pumpelly (R.), administrative report for 1884-85Ann 6, p 18	
Pumpelly (R.), administrative report for 1885-86Ann 7, pp 60-61	
Pumpelly (R.), administrative report for 1886-87	
Pumpelly (R.), administrative report for 1887-88Aun 9, pp 75-76	
Pumpelly (R.), administrative report for 1888-89Ann 10, 1, pp 114-116	
Pumpelly (R.), administrative report for 1889-90Ann 11, I, pp 64-65	
Pumpelly (R.), administrative report for 1890-91 Ann 12, I, pp 67-70	
Pumpelly (R.), report on chemical work in 1879-80Aun 1, pp 47-48	
Pyramid lake, analysis of the water of	
Pyrite, formation of, in Comstock lode	
Pyrite, solubility of	
Pyrites, analyses of MR 1883-84, pp 877, 878, 879, 880, 881, 884, 885;	
MR 1885, pp 501-508, 514; MR 1886, pp 652, 712	
Pyrites, foreign deposits ofMR 1883-84, pp 881-886;	
MR 1885, pp 506-508; MR 1886, pp 654-656 Pyrites, statistics of	
Pyrites, statistics of	
MR 1885, pp 501-517; MR 1886, pp 650-675; MR 1887, pp 95, 556, 609-	
610; MR 1888, pp 5, 584; MR 1889-90, p 518; MR 1891, pp 570-571	
Pyrites residue, ordinary, analysis of MR 1885, p 514	
Pyro-electric qualities of alloys of platinumBull 54, pp 126-164	
Pyrolusite from the Crimora mine, Virginia, analysis ofMR 1883-84, p 551	
Pyrolusite from the Etowah region, Georgia, analyses ofMR 1883-84, p 552	
Pyrometric use of viscosityBull 54, pp 239-306	
Pyrometry, general account of methods of	
Pyroxene and serpentine from Montville, New Jersey, description and anal-	
yses ofBull 60, p 137	
Pyroxene magma in the Eureka district, Nevada	
Pyroxene, rhombic, in andesitesBull 1, pp 31-36	
Pyroxene, rhombic, in diabasic rocksBull 1, p 35	
Pyroxene rocks free from feldspar and olivineBull 28, p 55	
Pyroxene-audesite of the Eureka district, NevadaMon xx, pp 239-242, 348-364	
Pyrrhotite, typical composition of	
Quantitative determination of silver by means of the microscope Ann 6, pp 323-352	
Quartz as a product of mineralogical metamorphismBull 62, p 210	
Quartz, conversion of, to serpentine	
Quartz fragments, enlargements of, and genesis of quartzitesBull 8, 1, pp 11-43	
Quartz in basalt	
Quartz, primary, the occurrence of, in certain basaltsBull 66	
Quartz, secondary enlargement of, in sandstones Ann 5,	
• pp 218–237; Bull 8, pp 11–43	

•

.

456 PUBLICATIONS OF THE U.S. GEOLOGICAL SUBVEY. [SUIL 100.

Quartz, statistics of
MR 1883-84, pp 748-756, 763-765; MR 1885, pp 438, 440, 441,
443; MR 1886, pp 585, 586, 604; MR 1887, pp 556, 557; MR
1888, pp 584-585; MR 1889-80, p 446; MR 1891, pp 539, 547
Quartz-bearing basalt, distribution ofBull 79, pp 30-33
Quartz-bearing basalt from Arizona
Quartz-bearing basalt from Colorado
Quartz-bearing basalt from northern CaliforniaBull 79
Quartz-bearing basalt from the Tewan mountains, New Mexico Bull 66, pp 16, 20
Quartzite, Cambrian. of the Mosquito range. Colorado
Quartzite of the Penokee seriesAnn 10, 1, p 375
Quartzite, the Eureka
Quartzites, genesis of
Quartzite mountains, Colo., literature of the geology of the Bull 86, pp 319-323, 507
Quartz-porphyry of the Eureka district. NevadaMon xx, pp 220-221, 345
Quartz-porphyry of the Keweenaw series
Quartz-porphyry of the Marquette region, MichiganBull 62, pp 148-151
Quartz-porphyry of the Mosquito range, Colorado Mon XII, pp 76-81, 323-332
Quartz-porphyry of the Washoe district. Nevada Mon 111. pp 45-48, 108-112, 150, 196
Quartz-slate member of the Penokee series
pp 370–379; Mon x1x, pp 146–171
Quaternary. See Pleistocone.
Quicksilver, African localities of
Quicksilver, Asian localities ofMon XIII, pp 44-48
Quicksilver, Australian localities of
Quickeilver deposits of the Pacific slope Ann 8, 11, pp 961-985; Mon XIII
Quicksilver deposits, similarity of
Quicksilver, European localities of
Quicksilver, foreign occurrences of, notes on
Quicksilver, foreign production of, statistics of theMR 1882, pp 392-393;
MR 1883-84, pp 496-497; MR 1885, pp 290-293; MR 1887, p 125;
MR 1888, pp 105-107; MR 1889-90, p 102; MR 1891, p 123
Quicksilver mines in California and throughout the world, maps showing the
distribution of the Ann 8, 11, pp 966-967, 968-969; Mon XIII, plates 1, 11
Quicksilver, North American localities of
Quicksilver-ore deposits of the Coast ranges, age of the
Quicksilver-ore deposits of Huancavelica, Peru
Quicksilver ore, genesis and source of Ann 8, 11, p 985; Mon X111, pp 55, 438-450
Quicksilver ores of the Pacific slope, mineralogical character of the Mon XIII,
pp 388-394
Quicksilver ores, solution and precipitation of Mon XIII, pp 269-270, 419-437, 473-474
Quicksilver reduction at New Almaden, CaliforniaMR 1883-84, pp 503-536
Quicksilver, South American localities of
Quicksilver, statistics of
MR 1883-84, pp 492-536; MR 1885, pp 284-295; MR 1886, pp 160-168; MR 1887,
pp 118-125; MR 1888, pp 97-107; MR 1889-90, pp 94-109; MR 1891, pp 117-125
Quicksilver, uses, relative value, principal districts, total product, etc.,
ofMon XIII, pp 1–13, 451–452
Raborg (W. A.), buhrstones, statistics of
Raborg (W. A.), corundum, statistics of
Raborg (W. A.), graphite, statistics of
Raborg (W. A.), grindstones, statistics of
Raborg (W. A.), salt, statistics of
MR 1887, pp 611-625; MR 1888, pp 597-612; MR 1889-90, pp 482-492
Rails, iron and steel, twenty years of changes in the manufacture ofMR 1891,
pp 62–65

.

ς.

1

٠.

ì

- .

R	ainfall measurements
	ainfall of western United States
	ainfall. See, also, Hydrography.
	Calstonite from near Pike's peak, ColoradoBull 20, p 56
K	caritan clays and greensand marls of New Jersey, Brachiopoda and Lamelli-
	branchiata of the
R	aritan clays and greensand marls of New Jersey, Gasteropoda and Cepha-
	lopoda of the
· R	attlesnake mountains, Wyo., literature of the geology of the
	aymond (R. W.), historical sketch of mining lawMR 1883-84, pp 988-1004
	aymond (R. W.), the divining rod
	lead (M. C.), Berea gritMR 1882, pp 478–479
	Lecession of cliffs
	econnaissance, a geological, in southern OregonAnu 4, pp 431-464
	ecord of North American geology. See Bibliography.
	econnaissance, a geological, in southwestern KansasBull 57
	ed color of certain formations, origin of the, and subaërial decay of rocksBull 52
R	ed Creed quartzite of WyomingBull 86, pp 287-289
R	equisite and qualifying conditions of artesian wellsAnn 5, pp 125-173
	eservoir sites and canal lines of Snake river basin Ann 11, 11, pp 190-200
	eservoir sites and canal lines in Montana surveyed for irrigation pur-
	poses
; R	eservoir sites and canal lines in Nevada surveyed for irrigation pur-
· K	
п	poses
R	teservoir sites, cauals, and irrigable lands in New Mexico Ann 11, 11,
	pp 145–150; Ann 12, 17, pp 165–209
R	eservoir sites in Colorado surveyed for irrigation purposes Ann 11, 11,
	pp 133–144; Ann 12, 11, pp 55–127
R	eservoir sites segregated in CaliforniaAnn 11, 11, pp 150–168; Ann 12, 11, pp 10–54
R	eservoir system of Utah lake
R	eservoirs. See Irrigation.
R	esidual clays, characteristics of
	esidual deposit from subacrial decay of chloritic schist from eight miles west
	of Cary, North Carolina, analysis of
P	esidual products from the decay of rocksBull 52, pp 12-43
	esiduary products of erosion in the driftless area of the upper Mississippi,
п	
	character and constitution of
R	esin, a supposed mineral, from Livingston, Montana, description and anal-
	ysis ofBull 78, pp 105–108
R	esorption of quartz crystals in basaltBull 79, p 25
	hætic formation in Virginia
R	hætic of Germany and France and the Triassic of United States, parallelism
	of theMon xiv, pp 10-11, 13
R	hetic plants, or those nearly allied to such, from the Mesozoic of Virginia
	and North Carolina
R	hætic. See, also, Jura-trias.
ມ ບ	hizopoda from the lower Silurian of the Eureka district
n D	hade blond a bit day in
R F	hode Island, altitudes in
R	hode Island, boundary lines of
	hode Island, brick industry of
R	hode Island, building stone from, statistics of MR 1882, p 451; MR 1887, p 513;
	MR 1888, p 536; MR 1889–90, pp 373, 427–428; MR 1891, pp 457, 460, 464, 467
R	hode Island, clay production of MR 1891, p 502
	hode Island, coal area and statistics ofAnn 2, p xxviii;
	MR 1883-84, pp 12, 87; MR 1885, p 11; MR 1886, p 224;
	MR 1887, pp 169, 351-352; MR 1888, pp 169, 171, 361

458 PUBLICATIONS OF THE U. S. GEOLOGICAL SURVEY. [BULL 100.

Rhode Island; coal from Cranston, analysis of......Bull 9, p 18 Rhode Island, fossils from Ann 8, 11, p 853 Rhode Island, geologic and paleontologic investigations inAnn 6, pp 19-20; Ann 9, pp 72, 76; Ann 10, 1, p 118; Ann 11, 1, p 63; Ann 12, 1, p 66 Rhode Island, geologic maps of, listed Bull 7, pp 53, 54, 55 Rhode Island, glacial investigations inAnn 3, pp 377, 380; Ann 7, p 157 Rhode Island, granite production of MR 1891, pp 457, 460 Rhode Island, iron and steel from, statistics of MR 1882, pp 120, 125, 133, 134, 135; 1886, pp 17, 42-43; MR 1887, p 11; MR 1888, p 14; MR 1891, p 61 Rhode Island, mineral springs of Bull 32, p 24; MR 1885, p 540; MR 1886, p 718; MR 1887, p 685; MR 1888, p 628; MR 1889-90, p 532; MR 1891, pp 603, 607 Rhode Island, minerals of, the useful......MR 1882, p 727; MR 1887, pp 785-786 Rhode Island surveyed by cooperation of the state. Ann 9, p 51; Ann 10, r, pp 7, 85-86 Rhyolite, analyses of.....Ann 8, 1, p 380 Rhyolite from Washoe, Nevada, analysis of......Bull 27, p to Rhyolite, topaz in......Mon x11, p 347; Bull 20, p 81 Rhyolites, lustre exhibited by sanidine in certain...... Bull 20, pp 75-80 Rhyolites of the Tewan mountains, New Mexico......Bull 62, pp 10–12 Rifting in the rocks of cape Ann, Massachusetts......Ann 9, pp 602-605 Riggs (R. B.), analysis and composition of tourmaline......Bull 55, pp 19-37 Riggs (R. B.), two new meteoric irons and an iron of doubtful nature.....Bull 42, pp 94-97 Rigidity of the earth, considerations concerning the, derived from a study of Rio Grande, Pleistocene origin of the......Ann 12, I, pp 517-518 107; Ann 12, 11, pp 240-290 Rio Grande basin, irrigation problems relating to the Ann 11, 11, pp 215-227 Rio Grande basin, surveys for reservoir sites and canals in the ... Ann 11, 11, pp 145-150 Rio Grande valley, water supply of theAnn 12, 11, pp 277-278 River courses in Washington territory, changes in, due to glaciation......Bull 40 River courses. See, also, Drainage. Rivers, origin and persistence of Ann 2, pp 60-61; Mon 11, pp 72, 219 Rizer (H. C.), appointment of, to office of chief clerk Ann 12, I, p 19 Rock builders, plants as......Ann 9, p 619 Rock constituents, decomposition of Mon III, pp 214-215, 369-372 Rock, eruptive, from Bear creek, Montana, analysis of.....Bull 78, p 123 Rock, eruptive, from New Mexico, analyses of......Bull 27, pp 64-65 Rock, eruptive, from the Henry mountains, Utah, analysis ofBull 60, p 154 Rock, ferruginous, from Penokee iron range, Wisconsin, analysis of...Bull 42, p 138 Rock formations of the Leadville district, Colorado, general description of Rock phosphates, classes, nature, and localities of......Bull 46, pp 59-116 Rock phosphates. See, also, Phosphates.

Rock structures, importance of understanding the significance of Bull 62, p 196

Rock structures produced by dynamic action Bull 62, pp 206-208
Rock temperatures of Comstock lode, Nevada
Rockingham group of rocks in New HampshireBull 86, pp 353-355
Rocks as the source of soilsAun 12, 1, pp 293-296, 300-306
Rocks, chemical alteration ofBull 52, p 37
Rocks, chemical analysis of, separation of titanium, chromium, aluminum,
iron, barium, and phosphoric acidBull 78, pp 87–90
Rocks, educational series of, and bulletin to accompany the same, progress of
the preparation of theAnn 12, 1, pp 102–103
Rocks, eruptive, from Electric peak and Sepulchre mountain, Yellowstone
park, mineral and chemical composition of the. Ann 12, 1, pp 619–632, 647–650
Rocks from California, analyses ofBull 55, pp 84–85
Rocks from Kakabikka falls, Kaministiquia river, Ontario, Canada, analyses
ofBull 42, p 139
Rocks from Menominee river, Michigan and Wisconsin, analyses of Bull 55, p 81
Rocks from Montana, analyses ofBull 55, pp 83–84; Bull 60, pp 152–154
Rocks from Pigeon point, Minnesota, analyses ofBull 55, pp 81-83
Rocks from sandstone dikes of northern California and from the Diablo, anal-
yses ofBull 78, pp 123–124
Rocks from Tewan mountains, New Mexico, analyses ofBull 60, p 155
Rocks from Wisconsin, Michigan, and Minnesota, analyses ofBull 60, pp 149-151
Rocks, miscellancous, analyses ofBull 9, pp 9-18; Bull 27, pp 63-66; Bull
42, pp 136-144; Bull 52, pp 18, 24; Bull 55, pp 80-85; Bull 60, pp 149-
160; Bull 62, pp 89, 91, 103, 104, 113, 119-121, 152-153; Bull 64, pp 41-50;
Bull 66, p 30; Bull 78, pp 90, 116-117, 121-125; Bull 79, p 29; MR 1883-84,
p 969; MR 1886, pp 542, 543, 547, 583; MR 1887, p 588; MR 1888, p 537
Rocks of the Washoe district, Nevada, nature and decomposition of the Mon III,
pp 32-80, 372-376
Rocks, physical constants of, investigations into the
Rocks, primeval, possible character of the
Rocks, sedimentary and massive, of the Pacific slope Mon XIII, pp 56-175, 453-460
Rocks, sodimentary and massive, of the Pacific slopeMon XIII, pp 56–175, 453–460 Rocks, stratified, of mount Desert island, MaineAnn 8, 11, pp 1037–1047
Rocks, stratified. of mount Desert island, Maine Ann 8, 11, pp 1037-1047
Rocks, stratified. of mount Desert island, MaineAnn 8, 11, pp 1037-1047 Rocks, subaërial decay of, and origin of the red color of certain formationsBull 52
Rocks, stratified. of mount Desert island, MaineAnn 8, 11, pp 1037–1047 Rocks, subaërial decay of, and origin of the red color of certain formationsBull 52 Rocks, the copper-bearing, of lake SuperiorMon v
Rocks, stratified. of mount Desert island, MaineAnn 8, 11, pp 1037-1047 Rocks, subaërial decay of, and origin of the red color of certain formationsBull 52 Rocks, the copper-bearing, of lake SuperiorMon v Rocks. See, also, Igneous; Petrography; Sedimentary.
Rocks, stratified. of mount Desert island, MaineAnn 8, 11, pp 1037-1047 Rocks, subaërial decay of, and origin of the red color of certain formations Bull 52 Rocks, the copper-bearing, of lake SuperiorMon v Rocks. See, also, Igneous; Petrography; Sedimentary. Rocky mountain province, literature and fauna of the lower Cambrian in theAnn
Rocks, stratified. of mount Desert island, MaineAnn 8, 11, pp 1037-1047 Rocks, subaërial decay of, and origin of the red color of certain formations Bull 52 Rocks, the copper-bearing, of lake SuperiorMon v Rocks. See, also, Igneous; Petrography; Sedimentary. Rocky mountain province, literature and fauna of the lower Cambrian in theAnn 10, 1, pp 537-538, 542-543, 571, 584-586
Rocks, stratified. of mount Desert island, MaineAnn 8, 11, pp 1037-1047 Rocks, subaërial decay of, and origin of the red color of certain formations Bull 52 Rocks, the copper-bearing, of lake SuperiorMon v Rocks. See, also, Igneous; Petrography; Sedimentary. Rocky mountain province, literature and fauna of the lower Cambrian in theAnn 10, 1, pp 537-538, 542-543, 571, 584-586 Rocky mountains, contributions to the mineralogy of theBull 20
Rocks, stratified. of mount Desert island, MaineAnn 8, 11, pp 1037-1047 Rocks, subaërial decay of, and origin of the red color of certain formations Bull 52 Rocks, the copper-bearing, of lake SuperiorMon v Rocks. See, also, Igneous; Petrography; Sedimentary. Rocky mountain province, literature and fauna of the lower Cambrian in theAnn 10, 1, pp 537-538, 542-543, 571, 584-586 Rocky mountains. contributions to the mineralogy of theBull 20 Rocky mountains in Colorado, structure of theMon XII, pp 19-27
Rocks, stratified. of mount Desert island, MaineAnn 8, 11, pp 1037-1047 Rocks, subaërial decay of, and origin of the red color of certain formations Bull 52 Rocks, the copper-bearing, of lake SuperiorMon v Rocks. See, also, Igneous; Petrography; Sedimentary. Rocky mountain province, literature and fauna of the lower Cambrian in theAnn 10, 1, pp 537-538, 542-543, 571, 584-586 Rocky mountains. contributions to the mineralogy of theBull 20 Rocky mountains in Colorado, structure of theMon XII, pp 19-27 Rocky mountains. See, also, Colorado; Montana; New Mexico; Wyoming.
Rocks, stratified. of mount Desert island, MaineAnn 8, 11, pp 1037-1047 Rocks, subaërial decay of, and origin of the red color of certain formations Bull 52 Rocks, the copper-bearing, of lake SuperiorMon v Rocks. See, also, Igneous; Petrography; Sedimentary. Rocky mountain province, literature and fauna of the lower Cambrian in the Ann 10, 1, pp 537-538, 542-543, 571, 584-586 Rocky mountains. contributions to the mineralogy of the
Rocks, stratified. of mount Desert island, MaineAnn 8, 11, pp 1037-1047 Rocks, subaërial decay of, and origin of the red color of certain formations Bull 52 Rocks, the copper-bearing, of lake SuperiorMon v Rocks. See, also, Igneous; Petrography; Sedimentary. Rocky mountain province, literature and fauna of the lower Cambrian in the Ann 10, 1, pp 537-538, 542-543, 571, 584-586 Rocky mountains. contributions to the mineralogy of the
Rocks, stratified. of mount Desert island, MaineAnn 8, 11, pp 1037-1047Rocks, subaërial decay of, and origin of the red color of certain formations Bull 52Rocks, the copper-bearing, of lake Superior
Rocks, stratified. of mount Desert island, MaineAnn 8, 11, pp 1037-1047Rocks, subaërial decay of, and origin of the red color of certain formations Bull 52Rocks, the copper-bearing, of lake Superior
Rocks, stratified. of mount Desert island, MaineAnn 8, II, pp 1037-1047 Rocks, subaërial decay of, and origin of the red color of certain formations Bull 52 Rocks, the copper-bearing, of lake SuperiorMon v Rocks. See, also, Igneous; Petrography; Sedimentary. Rocky mountain province, literature and fauna of the lower Cambrian in theAnn 10, I, pp 537-538, 542-543, 571, 584-586 Rocky mountains. contributions to the mineralogy of the
Rocks, stratified. of mount Desert island, MaineAnn 8, II, pp 1037-1047 Rocks, subaërial decay of, and origin of the red color of certain formations Bull 52 Rocks, the copper-bearing, of lake SuperiorMon v Rocks. See, also, Igneous; Petrography; Sedimentary. Rocky mountain province, literature and fauna of the lower Cambrian in theAnn 10, I, pp 537-538, 542-543, 571, 584-586 Rocky mountains. contributions to the mineralogy of the
Rocks, stratified. of mount Desert island, MaineAnn 8, 11, pp 1037-1047 Rocks, subaërial decay of, and origin of the red color of certain formations Bull 52 Rocks, the copper-bearing, of lake Superior
Rocks, stratified. of mount Desert island, MaineAnn 8, II, pp 1037-1047 Rocks, subaërial decay of, and origin of the red color of certain formations Bull 52 Rocks, the copper-bearing, of lake Superior
Rocks, stratified. of mount Desert island, MaineAnn 8, II, pp 1037-1047 Rocks, subaërial decay of, and origin of the red color of certain formations Bull 52 Rocks, the copper-bearing, of lake SuperiorMon v Rocks. See, also, Igneous; Petrography; Sedimentary. Rocky mountain province, literature and fauna of the lower Cambrian in the Ann 10, I, pp 537-538, 542-543, 571, 584-586 Rocky mountains. contributions to the mineralogy of the
Rocks, stratified. of mount Desert island, MaineAnn 8, II, pp 1037-1047 Rocks, subaërial decay of, and origin of the red color of certain formations Bull 52 Rocks, the copper-bearing, of lake SuperiorMon v Rocks. See, also, Igneous; Petrography; Sedimentary. Rocky mountain province, literature and fauna of the lower Cambrian in the Ann 10, I, pp 537-538, 542-543, 571, 584-586 Rocky mountains. contributions to the mineralogy of the
Rocks, stratified. of mount Desert island, MaineAnn 8, II, pp 1037-1047 Rocks, subaërial decay of, and origin of the red color of certain formations Bull 52 Rocks, the copper-bearing, of lake Superior
Rocks, stratified. of mount Desert island, Maine.Ann 8, 11, pp 1037-1047Rocks, subaërial decay of, and origin of the red color of certain formations.Bull 52Rocks, the copper-bearing, of lake Superior.Mon vRocks.See, also, Igneous; Petrography; Sedimentary.Rocky mountain province, literature and fauna of the lower Cambrian in the.Ann10, 1, pp 537-538, 542-543, 571, 584-586Rocky mountains, contributions to the mineralogy of the.Bull 20Rocky mountains.See, also, Colorado, structure of the.Mon x11, pp 19-27Rocky mountains.See, also, Colorado; Montana; New Mexico; Wyoming.Rolling-mill devolopment, twenty years of.MR 1891, pp 60-62Roots as agents of soil formationAnn 12, 1, pp 269-274Rothwell (R. P.), pyrites, statistics ofMR 1886, pp 650-675Rottenstone, statistics ofMR 1883-84, p 722Ruffner (W. H.), the coal fields of WashingtonAnn 2, pp 550-552Russell (I. C.), existing glaciers of the United StatesAnn 5, pp 303-355Russell (I. C.), ecological history of lake Labontau.Ann 3, pp 189-235; Mon xrRussell (I. C.), geological history of lake Labontau.Ann 4, pp 431-464Russell (I. C.), Quaternary history of Mono valley, California.Ann 8, 1, pp 261-394
Rocks, stratified. of mount Desert island, Maine.Ann 8, 11, pp 1037-1047Rocks, subaërial decay of, and origin of the red color of certain formations.Bull 52Rocks, the copper-bearing, of lake Superior.Mon vRocks.See, also, Igneous; Petrography; Sedimentary.Rocky mountain province, literature and fauna of the lower Cambrian in the.Ann10, 1, pp 537-538, 542-543, 571, 584-586Rocky mountains, contributions to the mineralogy of the.Bull 20Rocky mountains.See, also, Colorado; Montana; New Mexico; Wyoming.Rolling-mill devolopment, twenty years of.MR 1891, pp 60-62Roots as agents of soil formation.Ann 12, 1, pp 269-274Rothwell (R. P.), pyrites, statistics ofMR 1886, pp 650-675Rottenstone, statistics ofMR 1883-84, p 722Ruffner (W. H.), the coal fields of Washington.MR 1891, pp 334-341Rühlmann (R.), hypsometric method ofAnn 1, pp 57-58; Ann 12, 1, pp 59-61Russell (I. C.), explorations in Alaska.Ann 11, 1, pp 57-58; Ann 12, 1, pp 59-61Russell (I. C.), geological history of lake Labontau.Ann 3, pp 189-235; Mon xrRussell (I. C.), Rowark system, a correlation essay.Bull 85Russell (I. C.), Quaternary history of Mono valley, California.Ann 8, 1, pp 261-394Russell (I. C.), subaërial decay of rocks and origin of the red color of certain
Rocks, stratified. of mount Desert island, Maine.Ann 8, 11, pp 1037-1047Rocks, subaërial decay of, and origin of the red color of certain formations.Bull 52Rocks, the copper-bearing, of lake Superior.Mon vRocks.See, also, Igneous; Petrography; Sedimentary.Rocky mountain province, literature and fauna of the lower Cambrian in the.Ann10, 1, pp 537-538, 542-543, 571, 584-586Rocky mountains, contributions to the mineralogy of the.Bull 20Rocky mountains.See, also, Colorado, structure of the.Mon x11, pp 19-27Rocky mountains.See, also, Colorado; Montana; New Mexico; Wyoming.Rolling-mill devolopment, twenty years of.MR 1891, pp 60-62Roots as agents of soil formationAnn 12, 1, pp 269-274Rothwell (R. P.), pyrites, statistics ofMR 1886, pp 650-675Rottenstone, statistics ofMR 1883-84, p 722Ruffner (W. H.), the coal fields of WashingtonAnn 2, pp 550-552Russell (I. C.), existing glaciers of the United StatesAnn 5, pp 303-355Russell (I. C.), ecological history of lake Labontau.Ann 3, pp 189-235; Mon xrRussell (I. C.), geological history of lake Labontau.Ann 4, pp 431-464Russell (I. C.), Quaternary history of Mono valley, California.Ann 8, 1, pp 261-394

.

•

,

۰.

.

Russia, coal area and output of, compared with those of other countries...MR 1882, p 5; MR 1883-84, p 13; MR 1885, p 11; MR 1886, p 235; MR 1887, p 189; MR 1888, p 208; MR 1891, p 73 Russia, copper production of MR 1882, p 257; MR 1883-84, p 356; MR 1885, pp 228, 241-242; MR 1886, p 128; MR 1887, p 87; MR 1888, p 73; MR 1889-90, p 73; MR 1891, p 100 Russia, fauna of the Olencllus zone in Ann 10, 1, pp 579-580 Russia, fossil plants of, literature of the......Ann 8, 11, pp 781-785 Russia, gold and silver production of, compared with that of other coun-Russia, iron and steel production of, compared with that of other countries....MR 1882, p 109; MR 1883-84, p 257; MR 1885, p 193; MR 1886, p 21; MR 1887, p 18; MR 1888, pp 28, 29, 30, 31; MR 1889-90, pp 21, 22; MR 1891, p 73 Russia, lead production of MR 1883-84, p 431; MR 1885, pp 264, 270 MR 1887, p 161; MR 1888, p 141; MR 1891, p 146 Russia, petroleum production ofMR 1883-81, pp 231-232; MR 1886, pp 463-478; MR 1887, pp 458-463; MR 1888, pp 478-480 Russia, phosphates of.....Bull 46, pp 112-116 Russia, phosphorous production of MR 1886, pp 676-677 Russia, platinum mines and production ofMR 1882, p 443; MK 1883-84. p 576; MR 1885, pp 367-368; MR 1888, p 165; MR 1889-90, p 143 Russia, zinc production ofMR 1883-84, p 480; MR 1885, pp 277, 283; MR 1886, p 159; MR 1887, p 117; MR 1888, p 95 Ryder (J. A.), life-history of the oyster.....Aun 4, pp 317-333 Sacramento and San Joaquin basins, California, hydrography of the Ann 12, 11, pp 316-324 Salines and refineries in California......MR 1882, pp 570-571 Salines of Louisiana...... MR 1882, pp 554-565 Salisbury (R. D.) and Chamberlin (T. C.), driftless area of the upper Mississippi valley......Aun 6, pp 199–322 MR 1883-81, pp 834, 840, 841, 849; MR 1885, 479, 482; MR 1888, p 619 Salt, foreign commerce inMR 1882, pp 550-553; MR 1883-84, pp 848-849 Salt from Hutchinson, Kansas, analysis ofBull 60, p 171 Salt in Kansas......Bull 57, pp 25-26, 48 Salt-making processes in the United States......Ann 7, pp 491-535 Salt; salines of Louisiana......MR 1882, pp 554-565 MR 1883-84, pp 827-850; MR 1885, pp 474-485; MR 1886, pp 628-641; MR 1887, pp 611-625; MR 1888, pp 597-612; MR 1889-90, pp 482-492; MR 1891, pp 572-578 Salt-works in the Lahontan basin Ann 3, pp 226-227; Mon XI, pp 232-235 Salt lake basin, hydrography of Ann 11, 11, pp 66-77, 109

Salt lake group of rocks of Idaho.....Bull 84, pp 286-287 San Francisco district, Utah, reconnaissance of the......Ann I, pp 37-38 San Joaquin and Sacramento basins, California, hydrography of the Ann 12, 11, pp 316-324 San Luis valley. Colorado, hydrography and irrigation in Ann 11, 11, p 146; Anu 12, 11, pp 247-251 San Pedro river basin, Arizona, hydrography of.....Ann 11, 11, pp 59-61, 99 Sand, building, statistics of......MR 1883-84, pp 667-668; MR 1885, pp 404-405 Sand dunes of cape Ann district, MassachusettsAnn 9, pp 574-575 Sands, green, analyses of...... MR 1883-84, p 798 Sandstone, analysis of, from Arizona, Flagstaff......Bull 78, p 124 Sandstone, analysis of, from Colorado, Armejo quarry and Boulder county.. Bull 42, p 141; MR 1889-90, p 384 Sandstone, analysis of, from Massachusetts, Maynard, Worcester, and Sandstone, analysis of, from Michigan......Bull 27, p 66 Sandstone, analysis of, from Ohio, various localitiesBull 27, p 66; Bull 60, p 158; MR 1889-90, p 416 Sandstone, analysis of, from Pennsylvania, Luzerne, Blair, and Fayette coun-Sandstone from South Dakota, tests ofMR 1889-90, p 429 Sandstone, secondary enlargement of mineral fragments in Ann 5, pp 218-241 Sandstone, secondary enlargement of quartz and feldspar grains in.. Bull 8, pp 11, 44 MR 1887, pp 520-521; MR 1888, pp 544-547; MR 1889-90, pp 374-375; MR 1891, pp 456, 460-463 Sandstone, the Eastern, junction between the, and the Kewcenaw series on Keweenaw point, lake Superior, observations on theBull 23 Sandstone, Triassic, from near Hancock, Maryland, analysis of......Bull 55, p 80 Sandstones, Cretaceous, of the Coast ranges of California, metamorphism of.... Mon хш, pp 63, 87-93 Sandstones of the Coast ranges of California, petrography of the... Mon XIII, pp 59-63 Sandstones, origin of the red color ofBull 52, pp 44-55 Sandwich islands. See Hawaiian. Sangre de Cristo and Wet mountains, Colo., geology of the Bull 86, pp 313-314 Sauitary conditions of soils......Ann 12. I, pp 340-344 Santa Fé district, New Mexico, irrigation in the......Ann 11, 11, pp 149, 219, 224; Ann 12, 11, pp 269-270 Saporta (Marquis Gaston.de), biographical sketch ofAun 5, pp 383-384

461

1

462 PUBLICATIONS OF THE U. S. GEOLOGICAL SURVEY. [BULL 100.

Sapphire. See Precious stones. Sawatch mountains, Colo., Archean and Algonkian rocks of the Bull 86, p 316 Scheuchzer (Johann Jacob), biographical sketch of Ann 5, p 370 Schist areas, the greenstone, of the Menominee and Marquette regions of Michigan, a contribution to the subject of dynamic metamorphism in Schistose structure in relation to pressure......Bull 59, p 43 Schists, metamorphic, of the Penokee iron-bearing series, origin of the Mon xix, pp 107-111, 116-126 Schlotheim (Ernst Friederich, Baron von), biographical sketch of.. Ann 5, pp 370-371 Schneider (E. A.), on the colloidal sulphides of gold......Bnll 90, pp 56-61 Schneider (E. A.) and Clarke (F. W.), on the constitution of certain micas, Schneider (E. A.) and Clarke (F. W.), experiments upon the constitution of the natural silicatesBull 78, pp 11-33 Schwatka (F.), exploration of the Yukon valley, etc., byAnn 12, 1, p 62 Scolecite from Table mountain, Colo., description and analyses of ... Bull 20, pp 36-37 Scorodite from Steamboat springs, Nevada......Bull 60, p 30 Scorodite from the Yellowstone national park......Bull 55, pp 65-66 Scotland, fossil plants of, literature of theAnn 8, 11, pp 684-687 Scotland. See, also, Great Britain. Scudder (S. H.), administrative report for 1885-86......Ann 7, p 127 Scudder (S. II.). administrative report for 1886-87......Ann 8, 1, pp 188-189 Sendder (S. H.), administrative report for 1887-88......Ann 9, p 133 Scudder (S. H.), administrative report for 1888-89Ann 10, I, p 176 Scudder (S. H.), classed and annotated bibliography of fossil insectsBull 69 Scudder (S. II.), fossil butterflies of FlorissantAnn 8, 1, pp 433-474 Scudder (S.H.), index to the known fossil insects of the world, including myriapods and arachnids......Bull 71 Scudder (S. H.), some insects of special interest from Florissant, Colorado, and other points in the Tertiaries of Colorado and Utah......Bull 93 Scudder (S. H.), systematic review of our present knowledge of fossil insects, including myriapods and arachnids.....Bull 31 Sea-level, the form and position of theBull 48 pp 353, 354, 411-413 Secondary enlargements of mineral fragments in certain rocksBull 8 Sedimentary rocks; chert in limestone, origin of......Aun 10, 1, pp 367-369 Sedimentary rocks, dolomitic, discussion of..... Mon XII, p 276 Sedimentary rocks, induration of, by enlargement of mineral fragments......Bull 8,

pp 13-17

WARMAN.]

.

٠

•

-

.

.

Sedimentary rocks; limestone, decay ofBull 52, pp 20-25
Sedimentary rocks of the Coast ranges of CaliforniaMon XIII, pp 56-139
Sedimentary rocks of the Eureka district, Nevada
Sedimentary rocks of the Keweenaw series
Sedimentary rocks of the Leadville district, ColoradoAnn 2, pp 225-226;
Мон хи, pp 45-73, 276-281
Sedimentary rocks of the Penokee series Ann 10, 1, pp 365-402, 423-435, 430-444
Sedimentary rocks; origin of the red color of sandstones, etcBull 52, pp 44-55
Sedimentary rocks; quartzites, genesis ofBull 8, pp 11-43, 48-52
Sedimentary rocks; residual clays, characteristics ofBull 52, p 39
Sedimentary rocks. See, also, Limestone; Marl; Quartzite; Sandstone; Tufa.
Sedimentation. See Deposition.
Sediments, lacustral, of Mono lake, California
Sediments of lake Lahontan
Scismology. See Earthquakes. Selkirk range, comparative table of formations met with in the, and the
eastern border of the interior plateau of British Columbia and on the
western side of the adjacent portion of the Rocky mountains Bull 86, p 340
Senonian, Laramie, and Eocene plants, table of distribution of, and discussion
thereof Ann 6, pp 443-536
Sepulchro mountain and Electric peak, Yellowstone national park, the erup-
tive rocks of
Sericitization, a kind of mineralogical metamorphismBull 62, pp 60-62
Serpentine, analyses of
Serpentine and its associates, analyses of
Serpentine and pyroxene from Montville, New Jersey, description and analyses
Serpentine and pyroxene from Montville, New Jersey, description and analyses ofBull 60, p 137
ofBull 60, p 137 Serpentine and serpentinization, especially in the Coast ranges of CaliforniaMon
ofBull 60, p 137 Serpentine and serpentinization, especially in the Coast ranges of CaliforniaMon X111, pp 108-128, 251, 276-278, 293, 311, 359, 457-458
ofBull 60, p 137 Serpentine and serpentinization, especially in the Coast ranges of CaliforniaMon XIII, pp 108–128, 251, 276–276, 293, 311, 359, 457–458 Serpentine, decomposition ofMon XIII, pp 127–128
ofBull 60, p 137 Serpentine and serpentinization, especially in the Coast ranges of CaliforniaMon XIII, pp 108–128, 251, 276–276, 293, 311, 359, 457–458 Serpentine, decomposition ofMon XIII, pp 127–128 Serpentine from Harford county, Maryland, analysis ofMk 1889–90, p 400
ofBull 60, p 137 Serpentine and serpentinization, especially in the Coast ranges of CaliforniaMon XIII, pp 108-128, 251, 276-278, 293, 311, 359, 457-458 Serpentine, decomposition ofMon XIII, pp 127-128 Serpentine from Harford county, Maryland, analysis ofMk 1889-90, p 400 Serpentine from Newburyport, Massachusetts, analysis ofBull 27, p 63
ofBull 60, p 137 Serpentine and serpentinization, especially in the Coast ranges of CaliforniaMon XIII, pp 108–128, 251, 276–278, 293, 311, 359, 457-458 Serpentine, decomposition ofMon XIII, pp 127-128 Serpentine from Harford county, Maryland, analysis ofMk 1889–90, p 400 Serpentine from Newburyport, Massachusetts, analysis ofBull 27, p 63 Serpentine, microstructure ofMon XIII, pp 114–117
ofBull 60, p 137 Serpentine and serpentinization, especially in the Coast ranges of CaliforniaMon XIII, pp 108–128, 251, 276–278, 293, 311, 359, 457-458 Serpentine, decomposition ofMon XIII, pp 127-128 Serpentine from Harford county, Maryland, analysis ofMk 1889–90, p 400 Serpentine from Newburyport, Massachusetts, analysis ofBull 27, p 63 Serpentine, microstructure ofMon XIII, pp 114–117 Serpentine of the Lassen peak district, CaliforniaMon 8, 1, p 405
ofBull 60, p 137 Serpentine and serpentinization, especially in the Coast ranges of CaliforniaMon XIII, pp 108–128, 251, 276–278, 293, 311, 359, 457-458 Serpentine, decomposition ofMon XIII, pp 127-128 Serpentine from Harford county, Maryland, analysis ofMk 1889–90, p 400 Serpentine from Newburyport, Massachusetts, analysis ofBull 27, p 63 Serpentine, microstructure ofMon XIII, pp 114–117 Serpentine of the Lassen peak district, CaliforniaMon XII, pp 281–284
ofBull 60, p 137 Serpentine and serpentinization, especially in the Coast ranges of CaliforniaMon XIII, pp 108–128, 251, 276–276, 293, 311, 359, 457-458 Serpentine, decomposition ofMon XIII, pp 127–128 Serpentine from Harford county, Maryland, analysis ofMk 1889–90, p 400 Serpentine from Newburyport, Massachusetts, analysis ofBull 27, p 63 Serpentine, microstructure ofMon XIII, pp 114–117 Serpentine of the Lassen peak district, CaliforniaMon XII, pp 281–284 Serpentine, origin ofMon XII, pp 117–126
ofBull 60, p 137 Serpentine and serpentinization, especially in the Coast ranges of CaliforniaMon XIII, pp 108–128, 251, 276–276, 293, 311, 359, 457-458 Serpentine, decomposition ofMon XIII, pp 127-128 Serpentine from Harford county, Maryland, analysis ofMk 1889–90, p 400 Serpentine from Newburyport, Massachusetts, analysis ofBull 27, p 63 Serpentine, microstructure ofMon XIII, pp 114–117 Serpentine of the Lassen peak district, CaliforniaMon XII, pp 114–117 Serpentine of the Mosquito range, ColoradoMon XII, pp 281–284 Serpentine, origin ofMon XII, pp 117–126 Serpentine near Baltimore, Maryland, origin ofBull 28, pp 56–58
ofBull 60, p 137 Serpentine and serpentinization, especially in the Coast ranges of CaliforniaMon XIII, pp 108–128, 251, 276–276, 293, 311, 359, 457-458 Serpentine, decomposition ofMon XIII, pp 127-128 Serpentine from Harford county, Maryland, analysis ofMk 1889–90, p 400 Serpentine from Newburyport, Massachusetts, analysis ofBull 27, p 63 Serpentine, microstructure ofMon XIII, pp 114–117 Serpentine of the Lassen peak district, CaliforniaMon XIII, pp 114–117 Serpentine of the Mosquito range, ColoradoMon XII, pp 281–284 Serpentine, origin ofMon XII, pp 282–284; Mon XIII, pp 117–126 Serpentine near Baltimore, Maryland, origin ofBull 28, pp 56–58 Serpentine, pseudomorphicMon XIII, pp 123–126
ofBull 60, p 137 Serpentine and serpentinization, especially in the Coast ranges of California Mon XIII, pp 108–128, 251, 276–276, 293, 311, 359, 457-458 Serpentine, decomposition ofMon XIII, pp 127–128 Serpentine from Harford county, Maryland, analysis ofMk 1889–90, p 400 Serpentine from Newburyport, Massachusetts, analysis ofMk 1889–90, p 400 Serpentine, microstructure ofMon XIII, pp 114–117 Serpentine of the Lassen peak district, CaliforniaMon XIII, pp 114–117 Serpentine of the Mosquito range, ColoradoMon XII, pp 281–284 Serpentine, origin ofMon XII, pp 282–284; Mon XIII, pp 117–126 Serpentine near Baltimore, Maryland, origin ofBull 28, pp 56–56 Serpentine, pseudomorphicMon XII, pp 123–126 Serpentinization, character ofMon XIII, pp 120–127
ofBull 60, p 137 Serpentine and serpentinization, especially in the Coast ranges of California Mon XIII, pp 108–128, 251, 276–276, 293, 311, 359, 457-458 Serpentine, decomposition ofMon XIII, pp 127-128 Serpentine from Harford county, Maryland, analysis ofMu XIII, pp 127-128 Serpentine from Newburyport, Massachusetts, analysis ofMu XIII, pp 114–117 Serpentine of the Lassen peak district, CaliforniaMon XIII, pp 114–117 Serpentine of the Lassen peak district, CaliforniaMon XII, pp 114–117 Serpentine of the Mosquito range, ColoradoMon XII, pp 281–284 Serpentine, origin ofMon XII, pp 282–284; Mon XIII, pp 117–126 Serpentine near Baltimore, Maryland, origin ofBull 28, pp 56–58 Serpentine, pseudomorphicMon XIII, pp 123–126 Serpentinization, character of
ofBull 60, p 137 Serpentine and serpentinization, especially in the Coast ranges of California Mon XIII, pp 108–128, 251, 276–276, 293, 311, 359, 457-458 Serpentine, decomposition ofMon XIII, pp 127-128 Serpentine from Harford county, Maryland, analysis ofMon XIII, pp 127-128 Serpentine from Newburyport, Massachusetts, analysis ofMull 27, p 63 Serpentine, microstructure ofMon XIII, pp 114–117 Serpentine of the Lassen peak district, CaliforniaMon XIII, pp 114–117 Serpentine of the Mosquito range, ColoradoMon XII, pp 281–284 Serpentine, origin ofMon XII, pp 282–284; Mon XIII, pp 117–126 Serpentine near Baltimore, Maryland, origin ofBull 28, pp 56–58 Serpentine, pseudomorphicMon XII, pp 123–126 Serpentinization, character ofMon XIII, pp 120–127 Severn formationAnn 12, 1, p 421 Sevier lake, Utah, analyses of the products and brine ofMon XII, pp 227
ofBull 60, p 137 Serpentine and serpentinization, especially in the Coast ranges of California Mon XIII, pp 108–128, 251, 276–276, 293, 311, 359, 457-458 Serpentine, decomposition ofMon XIII, pp 127-128 Serpentine from Harford county, Maryland, analysis ofMit 1889–90, p 400 Serpentine from Newburyport, Massachusetts, analysis ofMult 27, p 63 Serpentine, microstructure ofMon XIII, pp 114–117 Serpentine of the Lassen peak district, CaliforniaMon XIII, pp 114–117 Serpentine of the Mosquito range, ColoradoMon XII, pp 281–284 Serpentine, origin ofMon XII, pp 282–284; Mon XIII, pp 117–126 Serpentine near Baltimore, Maryland, origin ofBull 28, pp 56–58 Serpentine, pseudomorphicMon XII, pp 123–126 Serpentinization, character ofMon XIII, pp 120–127 Severn formation
ofBull 60, p 137 Serpentine and serpentinization, especially in the Coast ranges of California Mon XIII, pp 108–128, 251, 276–276, 293, 311, 359, 457-458 Serpentine, decomposition ofMon XIII, pp 127-128 Serpentine from Harford county, Maryland, analysis ofMuk 1889–90, p 400 Serpentine from Newburyport, Massachusetts, analysis ofMuk 1889–90, p 400 Serpentine, microstructure ofMon XIII, pp 114–117 Serpentine of the Lassen peak district, CaliforniaMon XIII, pp 114–117 Serpentine of the Mosquito range, ColoradoMon XII, pp 281–284 Serpentine, origin ofMon XII, pp 282–284; Mon XIII, pp 117–126 Serpentine near Baltimore, Maryland, origin ofBull 28, pp 56–58 Serpentine, pseudomorphicMon XII, pp 123–126 Serpentinization, character ofMon XIII, pp 120–127 Severn formationAnn 12, 1, p 431 Sevier lake, Utah, analyses of the products and brine ofAnn 12, 1, p 339–314 pp 74–77, 105; Ann 12, 11, pp 339–314
ofBull 60, p 137 Serpentine and serpentinization, especially in the Coast ranges of California Mon XIII, pp 108–128, 251, 276–276, 293, 311, 359, 457-458 Serpentine, decomposition ofMon XIII, pp 127-128 Serpentine from Harford county, Maryland, analysis ofMon XIII, pp 127-128 Serpentine from Newburyport, Massachusetts, analysis ofMon XIII, pp 114–117 Serpentine, microstructure ofMon XIII, pp 114–117 Serpentine of the Lassen peak district, CaliforniaMon XIII, pp 114–117 Serpentine of the Mosquito range, ColoradoMon XII, pp 281–284 Serpentine, origin ofMon XII, pp 282–284; Mon XIII, pp 117–126 Serpentine near Baltimore, Maryland, origin ofBull 28, pp 56–58 Serpentine, pseudomorphicMon XII, pp 123–126 Serpentinization, character ofMon XII, pp 120–127 Severn formationAnn 12, 1, p 431 Sevier lake, Utah, analyses of the products and brine ofMon 1, pp 339–314 Shaler (N. S.), administrative report for 1884–85Ann 6, pp 18–22
ofBull 60, p 137 Serpentine and serpentinization, especially in the Coast ranges of California Mon XIII, pp 108–128, 251, 276–276, 293, 311, 359, 457-458 Serpentine, decomposition ofMon XIII, pp 127-128 Serpentine from Harford county, Maryland, analysis ofMit 1889–90, p 400 Serpentine from Newburyport, Massachusetts, analysis ofMit 1889–90, p 400 Serpentine microstructure ofMon XIII, pp 114–117 Serpentine of the Lassen peak district, CaliforniaMon XIII, pp 114–117 Serpentine of the Mosquito range, ColoradoMon XII, pp 281–284 Serpentine, origin ofMon XII, pp 282–284; Mon XIII, pp 117–126 Serpentine near Baltimore, Maryland, origin ofBull 28, pp 56–58 Serpentine, pseudomorphicMon XII, pp 123–126 Serpentinization, character ofMon XII, pp 123–126 Serpentinization, character of
ofBull 60, p 137 Serpentine and serpentinization, especially in the Coast ranges of California Mon XIII, pp 108–128, 251, 276–276, 293, 311, 359, 457-458 Serpentine, decomposition ofMon XIII, pp 127-128 Serpentine from Harford county, Maryland, analysis ofMuk 1889–90, p 400 Serpentine from Newburyport, Massachusetts, analysis ofMuk 1889–90, p 400 Serpentine, microstructure ofMon XIII, pp 114–117 Serpentine of the Lassen peak district, CaliforniaMon XIII, pp 114–117 Serpentine of the Mosquito range, ColoradoMon XII, pp 281–284 Serpentine, origin ofMon XII, pp 282–284; Mon XIII, pp 117–126 Serpentine near Baltimore, Maryland, origin ofMon XII, pp 123–126 Serpentine, beaudomorphicMon XII, pp 120–127 Severn formationAnn 2, 1, p 421 Sevier lake, Utah, analyses of the products and brine ofAnn 12, 1, p 431 Sevier lake, Utah, analyses of the products and brine ofAnn 12, 1, p 339–314 Shaler (N. S.), administrative report for 1884–85Ann 6, pp 18–22 Shaler (N. S.), administrative report for 1885–86Ann 7, pp 61–65 Shaler (N. S.), administrative report for 1886–87Ann 8, r, pp 125–128
ofBull 60, p 137 Serpentine and serpentinization, especially in the Coast ranges of CaliforniaMon XIII, pp 108–128, 251, 276–276, 293, 311, 359, 457-458 Serpentine, decomposition ofMon XIII, pp 127-128 Serpentine from Harford county, Maryland, analysis ofMu XIII, pp 127-128 Serpentine from Newburyport, Massachusetts, analysis ofMu XIII, pp 114–117 Serpentine of the Lassen peak district, CaliforniaMon XIII, pp 114–117 Serpentine of the Lassen peak district, CaliforniaMon XIII, pp 114–117 Serpentine of the Mosquito range, ColoradoMon XII, pp 281–284 Serpentine, origin ofMon XII, pp 282–284; Mon XIII, pp 117–126 Serpentine near Baltimore, Maryland, origin ofMon XIII, pp 123–126 Serpentine, pseudomorphicMon XII, pp 282–284; Mon XIII, pp 123–126 Serpentine, character ofMon XII, pp 123–126 Servent formationAnn 8, 1, p 421 Sevier lake, Utah, analyses of the products and brine ofAnn 11, II, pp 339–344 Shaler (N. S.), administrative report for 1885–86Ann 7, pp 61–65 Shaler (N. S.), administrative report for 1885–88Ann 8, I, pp 125–128 Shaler (N. S.), administrative report for 1887–88Ann 9, pp 71–74 Shaler (N. S.), administrative report for 1887–88Ann 9, pp 71–74 Shaler (N. S.), administrative report for 1887–88Ann 9, pp 71–74
ofBull 60, p 137 Serpentine and serpentinization, especially in the Coast ranges of California Mon XIII, pp 108–128, 251, 276–276, 293, 311, 359, 457-458 Serpentine, decomposition ofMon XIII, pp 127-128 Serpentine from Harford county, Maryland, analysis ofMu XIII, pp 127-128 Serpentine from Newburyport, Massachusetts, analysis ofMu XIII, pp 114–117 Serpentine of the Lassen peak district, CaliforniaMon XIII, pp 114–117 Serpentine of the Lassen peak district, CaliforniaMon XIII, pp 114–117 Serpentine of the Mosquito range, ColoradoMon XII, pp 281–284 Serpentine, origin ofMon XII, pp 282–284; Mon XIII, pp 117–126 Serpentine near Baltimore, Maryland, origin ofMon XIII, pp 123–126 Serpentine, pseudomorphicMon XIII, pp 123–126 Serpentinization, character ofMon XII, pp 282–284; Mon XIII, pp 120–127 Severn formationAnn 8, I, p 401 Sevier lake, Utah, analyses of the products and brine ofAnn 12, I, p 421 Sevier lake, Utah, analyses of the products and brine ofAnn 12, II, pp 339–344 Shaler (N. S.), administrative report for 1885–86Ann 7, pp 61–65 Shaler (N. S.), administrative report for 1887–88Ann 8, I, pp 125–128 Shaler (N. S.), administrative report for 1887–88Ann 9, pp 71–74 Shaler (N. S.), administrative report for 1887–88Ann 10, I, pp 117–119 Shaler (N. S.), administrative report for 1888–89Ann 11, II, pp 62–64
of
of
ofBull 60, p 137 Serpentine and serpentinization, especially in the Coast ranges of California Mon XIII, pp 108–128, 251, 276–278, 293, 311, 359, 457–458 Serpentine, decomposition of
of

•

464 PUBLICATIONS OF THE U. S. GEOLOGICAL SURVEY. [BULL 100.

Shaler (N. S.), geology of mount Desert, Maine.....Ann 8, 11, pp 987-1061 Shaler (N. S.), geology of Nantucket.....Bull 53 Shaler (N. S.), introduction to Penrose's "Nature and origin of deposits of phosphate of lime"......Bull 46, pp 9-20 Shaler (N. S.), sea-coast swamps of eastern United States Ann 6, pp 353-398 Shaler (N. S.), the origin an l nature of soils.....Ann 12, 1, pp 213-345 Shasta, mount, topographical sketch of..... Ann 5, pp 330-340 Sheavwits plateau, Grand canyon district, description of the Ann 2, pp 72, 126; Mon 11, pp 10, 101 Shipbuilding, iron and steel, twenty years of.MR 1891, pp 68-69 Shore features, formations, and phenomena Ann 2, pp 171-172; Ann 3, pp 204-208; Ann 5, pp 69-123; Mon 1, pp 23-89; Mon x1, pp 87-99 Shoreline of Martha's vineyard, recent changes in the Ann 7, pp 361-363 Shorelines of mount Desert, Maine......Anu 8, 11, pp 1009-1034 Shutt (G. W.), administrative report for 1883-81.....Ann 5, pp 64-66 Shutt (G. W.), administrative report for 1884-85..... Ann 6, p 93 Shutt (G. W.), administrative report for 1885-86.....Ann 7, pp 135-136 Shutt (G. W.), administrative report for 1886-87.....Ann 8, 1, pp 201-202 Siberia, fossil plants of, literature of the Ann 8, 11, pp 786-788 Siberia, quicksilver deposits of. Mon XIII, pp 44-46 Sicilian asphaltum, statistics of......MR 1891, p 455 Sicilian sulphur industry...... MR 1891, p 570 Bull 33, pp 19-20 Sierra nevada range, structure of the Ann 8, 1, pp 426-428; Bull 33, pp 12-15 Sierra nevada. Sec, also, California; Nevada. Sjerra, the high, in California, description ofAnn 8, 1, pp 321-324 Silesia, zine production of..... MR 1891, pp 113-111 Silica, source of, in ferruginous cherts.....Ann 10, 1, pp 398-399 Silicates, fusibility ofBull 26, pp 50-52 Silicates, the natural, experiments upon the constitution of Bull 78, pp 11-33 Silicates, the natural, the chemical structure ofBull 60, pp 13-20 Siliceous sinter, formation of, by the vegetation of hot springs......Ann 9, p 613 Siliceous sinter of New ZealandAnn 9, pp 672-676 Siliceous sinter, rate of deposition of.....Ann 9, p 666 Silicic acid, the action of phosphorus oxychloride on the ethers and chlorhy-Silicon in steel.....Bull 25, p 13 Silicon, use of, in preventing blowholes in steel Bull 25, pp 67-68 Silurian fauna of the Eureka district, Nevada Mon xx, pp 49-54, 59-62, 191-192 pp 65-98, 270-273; Mon xx, pp 322-325 Silurian rocks containing bitumen depositsAnn 11, 1, pp 600, 625-634 Silurian rocks, enlargements inBull 8, pp 41-42 Silurian rocks in northeastern Iowa......Ann 11, 1, pp 323-333 Silurian rocks in the Leadville district, Colorado......Ann 2, p 218

	Shurian rocks of rexas
	Silurian rocks of the Eureka district, Nevada Ann 3, pp 260-263; Mon xx, pp 34-62
	Silurian rocks of the lake Superior regionAnn 3, pp 147-155
	Silurian rocks of the Mosquito range, Colorado
	Silurian; Trenton limestone as a source of petroleum and inflammable gas in
	Ohio and IndianaAnn 8, 11, pp 475-662
	Silurian; Uinta sandstone in northwestern ColoradoAnn 9, pp 687-688
	Silurian, upper, fishes of the
	Silurian. See, also, Paleozoic.
	Silver, discovery of, in western United States
	Silver in country rocks, determination ofAnn 6, pp 345-348
	Silver, quantitative determination of, by means of the microscope. Ann 6, pp 323-352
	Silver and gold conversion tablesBull 2
	Silver and gold, discovery of, in Colorado
	Silver and gold in eruptive rocks
	Silver and gold in the United States, production of, since 1804 MR 1888, p 38
	Silver and gold in the United States since 1792, product of MR 1891, pp 74-75
	Silver and gold of the Comstock lode, Nevada Mon 111, pp 6-7, 9, 18, 224-225, 268
	Silver and gold, statistics of Ann 1, p 73; Ann 2, pp 331-401; MR 1882, pp
	172-185; MR 1883-84, pp 312-321; MR 1885, pp 200-207; MR 1886, pp 104-108;
	MR 1887, pp 58-65; MR 1888, pp 36-42; MR 1889-90, pp 48-55; MR 1891, pp 74-80
	Silver and gold, the world's production of
	pp 319-321; MR 1888, p 40; MR 1889-90, p 54
	Silver-lead deposits of Eureka, Nevada
	Silver-lead deposits of the Leadville district, Colorado Mon XII, pp 367-584
	Silver salts, the indirect estimation of chlorine, bromine, and iodine by the
	electrolysis of their, with experiments on the convertibility of the sil-
	ver salts by the action of alkaline haloidsBull 42, pp 89-93
	Sinter, algous Ann 9, p 665
	Sinter at Steamboat springs, Nevada Mon XIII, p 341
	Sinter, dendritic
	Sinter from Queensland, analysis ofBull 90, p 74
	Sinter, moss
	Sinter, siliceous, formation of, by the vegetation of hot springsAnn 9, p 613
	Sinter, siliceous, nature ofAnn 9, pp 669-676
	Sinter, siliceous, of New Zealand
	Sinter, siliceous, of Yellowstone national parkAnn 9, p 650
	Sinter, siliceous, origin of
	Sinter, siliceous, rate of deposition of Ann 9, p.666
	Sioux quartzites, relations of the, to the Huronian Bull 86, pp 186-187
	Sioux reservation, lignites of the greatBull 21
	Slag, blast-furnace, utilization of
	Slags, lead, statistics of
	Slags of Leadville, analyses and composition of the
	Slate member of the Penokee iron-bearing series, origin and petrographical
	character of the
	Slate series, auriferous, of the Lassen peak district, California. Ann 8, 1, pp 404-407
•••	Slate, statistics of
	398–401, 532–533; MR 1886, pp 549–553; MR 1887, pp 522–527; MR
	1888, pp 547-551; MR 1889-90, p 376; MR 1891, pp 456, 472-473
	Slates from the Penokee district of Mich. and Wis., analyses of Mon XIX, p 306
	Sloan (E.), investigations relating to the Charleston earthquake
	pp 210, 294–295, 297, 305, 312
	Smelting, copperBull 26
	Smelting, materials used in
	Bull. 100

.

.

466 PUBLICATIONS OF THE U. S. GEOLOGICAL SURVEY. [BULL 100.

Smelting of argentiferous lead in the far WestMR 1882, pp 324-345 Smith (E. A.), list of ores, minerals, and mineral substances of industrial im-Smith (E. A.), the iron ores of Alabama in their geological relations MR 1882, pp 149-161 Smith (E. A.) and Johnson (L. C.), Tertiary and Cretaceous strata of the Smith (W. B.), notes upon the occurrence of topaz at Devil's head mountain, Colorado......Bull 20, pp 73-74 Smithsonite from Arkansas, analysis ofBull 90, p 62 Smock (J. C.), lists of ores, minerals, and mineral substances of industrial Smoky mountains, Tenn., literature of the geology of the Bull 86, pp 421, 422 Snake River basin, hydrography of Ann 11, 11, pp 77-92, 106, 110; Ann 12, 11, p 344 Snake River basin, reservoir sites and canal lines surveyed in, for irrigation Snake River valley, irrigation problems in the Ann 11, 11, p 239 Soapstone and diabases from the Penokee district of Mich. and Wis. . Mon x1x, p 357 Soda, analyses of......Bull 60, pp 27-101; MR 1882, pp 601, 602, 603, 604: MR 1885, pp 546, 551, 553, 554; MR 1887, p 655 Soda, natural, its occurrence and utilization......Bull 60, pp 27-101 Sodalite from Litchfield, Maine, description and analysis of Bull 42, pp 30-31 Sodium and potassium, a method for the separation of, from lithium by the action of amyl alcohol on the chlorides; with some reference to a similar separation of the same from magnesium and calcium.....Bull 42, pp 73-88 Soil and man, action and reaction of the Ann 12, 1, pp 329-345 Soil formation, processes of.....Ann 12, 1, pp 230-250 Soil movement Ann 12, I, pp 260-300 Soil, red, from Bermuda, and the coral from which it was derived, analyses of......Bull 52, p 29 Soils and clays from various localities, analyses ofBull 64, p 51 Soils, effect of animals and plants on.....Ann 12, I, pp 268-287 Soils, effects of, on health.....Ann 12, I, pp 340-344 Soils, maritime, from Massachusetts, analyses ofBull 27, pp 68-69 Solfataric action in the Comstock lode and the Washoe district, Nevada....Ann 2, p 313; Mon 111, pp 21, 206, 238, 240, 389 Solfataric action in the Eureka district, Nevada, cause of Mon VII, pp 89, 188 Solfataric gases at Knoxville, California......Mon XIII, pp 287-288 Solid and liquid, the continuity ofBull 96, pp 71-97 Solid viscosity, the mechanism ofBall 94 Solids, the flow of, or the behavior of solids under high pressure... Bull 55, pp 67-75; Bull 64, pp 38-39

INDEX.

Solution as affecting topography......Bull 84, pp 88-89 Solutions, molten magmas considered asBull 66, pp 26-29 South America, Cambrian rocks ofBull 81, p 379 South America, copper preduction of......MR 1883-84, p 356; MR 1885, p 229; MR 1886, p 128; MR 1887, p 88; MR 1888, p 73; MR 1889-90, p 73; MR 1891, p 101 South America, fossil plants of, literature of the.....Ann 8, 11, pp 820-823 South America, geological maps of, list of theBull 7, pp 150-157 South America, lead production of...... MR 1883-84, p 434; MR 1885, p 264 South America, tin production ofMR 1883-84, p 625 South America. See, also, each country thereof. South Carolina, altitudes in.....Bull 5, pp 276-278; Bull 76 South Carolina, boundary lines of, and cession of territory to general governmentBull 13, pp 26, 96–97 South Carolina, brick industry of......MR 1888, p 563 South Carolina, building stone from, statistics ofMR 1889-90, pp 373, 428; MR 1891, pp 464, 467 South Carolina; Charleston earthquake of August 31, 1886.....Ann 9, pp 203-528 South Carolina, Cretaceous deposits ofBull 82, p 92 South Carolina, geologic and paleontologic investigations in......Ann 7, p 121; Ann 8, 1, pp 168–169; Ann 10, 1, p 155; Ann 11, 1, p 69; Ann 12, 1, pp 75, 76, 82 South Carolina, geologic maps of, listed......Bull 7, pp 102, 104, 105, 106, 107 South Carolina, gold from, statistics of Ann 2, p 385; MR 1882, pp 172, 176, 177, 178; MR 1883-84, pp 312, 313; MR 1885, p 201; MR 1886, pp 104, 105; MR 1887, pp 58, 59; MR 1888, pp 36, 37; MR 1889-90, p 49; MR 1891, pp 75, 77 South Carolina; kaolin from Aiken, analysis of.....Bull 27, p 63 South Carolina, limestone production ofMR 1891, pp 464, 467 South Carolina, manganese ore in......MR 1886, p 193; MR 1888, pp 124, 130; MR 1889-90, pp 127, 134; MR 1891, p 136 South Carolina, mineral springs ofBull 32, pp 79-80; MR 1883-84, p 984; MR 1885, p 540; MR 1886, p 718; MR 1887, p 685; MR 1888, p 628; MR 1889-90, pp 522, 532; MR 1891, p 607 South Carolina, minerals of, the useful MR 1882, pp 728-729; MR 1887, pp 786-788 South Carolina, Neocene beds ofBull 84, pp 74-81 *South Carolina, phosphate deposite of Bull 46, pp 60-70; MR 1882, pp 504-521; MR 1883-84, pp 783-788; MR 1885, pp 445-449; MR 1886, pp 607-610; MR 1887, pp 580-584; MR 1888, pp 586-590; MR 1889-90, pp 449-451; MR 1891, pp 557-562 Ann 8, 1, p 102; Ann 10, 1, p 92; Ann 12, 1, p 27 South Dakota. See Dakotas. Southern complex of the Penokee dist., lake Superior .. Mon XIX, pp 103-126, 441-454 Spain, coal area and output of, compared with those of other countries....MR 1882, p 5; MR 1883-84, p 13; MR 1885, p 11; MR 1886, p 235; MR 1887, p 189; MR 1888, p 208; MR 1891, p 73 Spain, copper production ofMR 1882, pp 253-254; MR 1883-84, pp 356, 364-367; MR 1885, pp 228, 234-237; MR 1886, pp 128, 133-135; MR 1887, pp 87, 93-95; MR 1888, p 73; MR 1889-90, p 73; MR 1891, pp 100, 102 Spain, fossil plants of, literature of the Ann 8, 11, pp 702-705

Spain, iron and steel production of, compared with that of other countries.....MR 1882, p 109; MR 1883-84, p 257; MR 1886, p 21; MR 1887, p 18; MR 1888, pp 28, 29, 30, 31; MR 1889-90, pp 21, 22; MR 1891, pp 46, 73 MR 1883-84, pp 434, 436; MR 1885, pp 264-267 Spain; iron-ore product of Bilboa district, compared with that of Michigan.....MR 1891, pp 18, 38 MR 1887, pp 159-160; MR 1889-90, p 130 Spain, mining law of...... MR 1883-84, p 1000 Spain, phosphate deposits of......Bull 46, pp 45, 53-59 Spain, pyrites production of...... MR 1883-84, pp 882-884; MR 1885, pp 507-508; MR 1886, pp 654-656 Spain, quicksilver mines of Ann 8, 11, pp 965, 966; Mon XIII, pp 4, 7, 14; 27-32 Spain, quicksilver production ofMR 1882, pp 392, 393; MR 1883-84, p 496; MR 1885, pp 290-292; MR 1887, p 125; MR 1888, pp 105, 106; MR 1891, pp 123, 124 Spain, silver production of, compared with that of other countries.....MR 1883-84, pp 319, 320 pp 480, 489-490; MR 1885, p 277; MR 1886, p 159; MR 1887, p 117; MR 1888, p 95; MR 1891, pp 113, 114 Specific gravity of lampblack.....Bull 42, pp 132-135 Spencer (J. W.), elevations in the Dominion of Canada......Bull 6 Spessartite from Amelia county, Virginia, description and analysis of.. Bull 60, p 129 Spessartite garnet from Llano county, Texas, description and analysis of Bull 90, pp 39-40 Spheroidal parting in greenstones..... Bull 62, pp 166-168, 177 Spherulites of Obsidian cliff, Yellowstone national park. Ann 7, pp 262-264, 276-278 Spherulites, relation of granophyre groups to......Ann 7, pp 274-276 Spongiæ from the Cambrian of the Eureka district, Nevada Mon VIII, pp 11-12 Spongiæ from the middle Cambrian of North America, description of species of......Bull 30, pp 72-91 Spongiæ of the Olenellus zone...... Ann 10, 1, pp 597-599 Spring section, idealAnn 3, p 219 Spring waters from Maine, Arkansas, and New Moxico, analyses of ... Bull 55, pp 91-93 Spring waters of New Zealand, analyses ofAnn 9, p 673 Springs, hot, travertine and siliceous sinter ofAnn 9, pp 613-676 Springs, mineral, of the United States, lists and analyses of theBull 32 Springs of the Kaibab plateau......Mon 11, pp 129-130 Springs of Mono lake, CaliforniaAnn 8, 1, pp 287-292 Sproull (H. S.), gypsum, statistics ofMR 1885, pp 458-464 Sproull (H. S.), structural materials, statistics ofMR 1885, pp 395-427 Stahl (E.) and Huntley (D. B.), list of ores, minerals, and mineral substances of industrial importance in Arizona......MR 1882, pp 760-764 States surveyed by their coöperation: Massachusetts......Ann 5, p xviii; Ann 6, p 4 States surveyed by their coöperation-continued. . Statistics of the mineral production of the United States.....Ann 2, pp xxvii-xxx, xxxv-xxxvii, 331-401; Ann 4, pp 63-68; Ann 6, pp 88-92; Ann 7, pp 38-39, 131-134; Ann 8, 1, pp 85-87, 195-200; Ann 9, pp 27-28, 134-140; Ann 10, 1, pp 52-53, 182-188; MR 1882; MR 1883-84; MR 1885; MR 1886; MR 1887; MR 1888; MR 1889-90; MR 1891 Steamboat springs, Nevada, scorodite from......Bull 61, p 30 Steel, analyses ofBull 55, p 88 Steel industry of the United States.....Bull'25 Steel, oxide films on, relation between time of exposure, temper-value, and color in......Bull 27, pp 51–61 Steel, physical definition ofBull 14, p 173 Steel, solution of, the effect of strain on the rate ofBull 94, pp 48-62 Steel, temper of, relation between electrical resistance and density when varying with the.....Bull 27, pp 30-50 Steel, tempered, the internal structure of......Bull 35, pp 11-50 Steel, the galvanic, thermo-electric, and magnetic properties of, etc Bull 14 Steel, the viscosity of, and its relations to temper and to temperature.. Bull 73, pp 1-73 Steel and glass, the effect of sudden cooling exhibited byBull 42, pp 98-131 Steel and iron from Krupp shell and Gruson armor plate, analyses ofBull 55, pp 87--88 Steel and iron in the United States, the manufacture of.....MR 1883-84, pp 246-257 Steel and iron in the United States, twenty-one years of progress in the man-Steel and iron in the United States, twenty years of progress in the manufac-Steel and iron industries of the United States in 1887 and 1888.... MR 1887, pp 10-27 Steel and iron industries of the United States in 1888 and 1889....MR 1888, pp 12-32 Steel and iron industries of the U. S. in 1889, 1890, and 1891 ... MR 1889-90, pp 10-22 Steel and iron rails, miles of, in use each year since 1880 MR 1891, p 64 Steel. See, also, Iron. Steep rock series of rocks in Outario......Bull 86, pp 70-72 Stilbite from Table mountain, Colo., description, analysis, etc., of. Bull 20, pp 19-23 Stokes (H. N.), a petroleum from CabaBull 78, pp 98-104 Stokes (H. N.), a supposed mineral resin from Livingston, Mont. Bull 78, pp 105-108 Stokes (H. N.), on the action of phosphorus oxychloride on the ethers and chlorhydrines of silicic acid......Bull 90, pp 47-55 Stone, building, statistics of MR 1882, pp 450-457; MR 1883-84, pp 662-667; MR 1885, pp 396-404; MR 1886, pp 536-556; MR 1887, pp 511-527; MR 1888, pp 521-547; MR 1889-90, pp 373-440; MR 1891, pp 456-473 Stones, precious, statistics of......MR 1882, pp 482-503; MR 1883-84, pp 723-782; MR 1885, pp 437-444; MR 1886, pp 595-605; MR 1887, pp 555-579; MR 1888, pp 580-585; MR 1889-90, pp 445-448; MR 1891, pp 539-551 Stowell (S. H.), petroleum, statistics ofMR 1882, pp 186-211; MR 1883-84, pp 214-232; MR 1885, pp 130-154 Strains, tensile, drawn, and other, in their bearing on Maxwell's theory of Stratigraphy of California, notes on theBull 19

......

Stratigraphy of Cretaceous and Tertiary formations of New Jersey. Mon IX, pp ix-xii Stratigraphy of the bituminous coal field of Penn., Ohio, and W. VaBull 65 Stratigraphy of the Coast ranges.....Bull 84, pp 200-217 Stratigraphy of the driftless area of the upper Mississippi valley. Ann 6, pp 219-220 Stratigraphy of the lake Superior regionBull 86, pp 173-174 Stratigraphy of the Plateau countryBull 86, pp 131-140 Stratigraphy and lithology of the Newark systemBull 85, pp 32-44 Stratigraphy. See, also, Pleistocene; Neocene; Eocene; Cretaceous; Jura-

trias; Carboniferous; Devonian; Silurian; Cambrian; Algonkian; Archean.

Alchoan.
Stream measurements in western U. S Ann 11, 11, pp 2-22; Ann 12, 11, pp 235-345
Stream work in relation to soilsAun 12, I, pp 288-293
Streams, migration of
Streams, terraces of construction and destruction formed by Ann 11, 1, pp 256-273
Striæ of the great ice invasions
Striæ, the glacial, of eastern United States, map of theAnn 7, pp 154-155
Striation, cross-, and changes of glacier movement
Strike, hade, throw, etc., definedAnn 4, p 442
Strikes in coal mines
Stromeyerite from CaliforniaBull 61, p 27
Strontia, statistics of
Strontium, statistics of
Strouhal (V.) and Barus (C.), electrical and magnetic properties of the iron-
carburets
Strouhal (V.) and Barus (C.), physical properties of the iron-carburetsBull 35
Strouhal (V.) and Barus (C.), relation between electrical resistance and den-
sity when varying with the temper of steelBull 27, pp 30-50
Strouhal (V.) and Barus (C.), relation between time of exposure, temper-value,
and color in oxide films on steel
Strouhal (V.) and Barus (C.), the effect of sudden cooling exhibited by glass
and by steelBull 42, pp 98-131
Structure of the Mosquito range, Colorado Mon XII, pp 34-39, 202-263, 284-291
Structure of mountains, especially of the Rocky mountains Mon XII, pp 24-27
Structure of the Potomac formation
Structure of the Sierra nevada
Structure of the Trias in Connecticut and New Jersey
Structure. See, also, Diastrophism; Fault; Unconformity.
Stubbs (W. C.), phosphate rock in Alabama MR 1883-84, pp 794-803
Subaërial decay of rocks and origin of the red color of certain formationsBull 52
Subsidence of fine solid particles in liquidsBull 36; Bull 60, pp 139-145
Subsidence of mount Desert, Maine, during and after the Glacial period, evi-
dences of
Subsidence of Nantucket island
-
recent
Subsidence and elevation inferred from Cenozoic and Mezozoic rocks of Ala-
bamaBull 43, pp 136–138
Subsidence and elevation. See Diastrophism.
Substitution theory of formation of quicksilver ores
Sulphantimonites from Colorado, analyses ofBull 60, pp 116, 117
Sulphate of lime as an impurity of brinesAnn 7, pp 500-504
Sulphate of soda, analyses of
Sulphates, basic ferric
Sulphur, deposition of, at Sulphur bank, California
Sulphur, foreign, statistics of
Sulphur in steelBull 25, p 13

WARMAN.]

MR 1883-84, pp 864-876; MR 1885, pp 494-500; MR 1886, pp 644-647; MR 1887, pp 604-610; MR 1888, pp 5, 10-11; MR 1889-90, pp 515-517; MR 1891, pp 564-571 Sumatra, fossil plants of, literature of the......Ann 8, 11, p 805 Sun river basin, Montana, surveys in.....Ann 11, 11, pp 120-133 Superior, lake. See Lake Superior. Superior (lake) basin, geological maps of the Ann 3, pp 92-93, 172-173 pp 70-71; Ann 2, pp xxxi-xxxiv; Ann 3, pp 89-188; Mon v Superior, lake, fluctuations of, from 1870 to 1888..... Bull 72, p 18 Superior, lake, sandstone.....Bull 86, pp 157-160 Superior, lake. See, also, Michigan; Minnesota; Wisconsin. Survey, the United States Geological, laws establishing and extending the...Ann 1, pp 3-4; Ann 4, p xiii Survey, the United States Geological, laws governing the printing and distribution of the publications of the. See pp 11-14 of this bulletin. Survey, the United States Geological, the plan and organization of the Ann 1, pp 6-14; Ann 7, pp 3-17; Ann 8, 1, pp 3-69 Surveys of states by their cooperation: Swamp reclamation in India.....Ann 12, II, p 561 Swamp soil, fertility of, after drainage and removal of peat.... Ann 10, 1, pp 308-310 Swamps; catalogue of the larger salt marshes of New England and Long Swamps, classification of Ann 10, I, pp 261-285 Swamps; economic uses of morasses......Ann 10, I, pp 303-310 Swamps; effect of certain plants on formation of morasses..... Ann 10, I, pp 285-295 Swamps; fresh-water morasses of the United States, with description of the Swamps; process of development of salt-water marshes.....Ann 6, pp 363-373 Swamps, sea-coast, of eastern United States......Ann 6, pp 353-398 Swamps which owe their origin to glacial action Ann 10, 1, pp 295-303 Swank (J. M.), iron ores in the United States......MR 1883-84, pp 257-281 Swank (J. M.), the American iron industry from the beginning in 1619 to 1886.....MR 1886, pp 23-38 Swank (J. M.), the American iron trade in 1886......MR 1886, pp 11-22 Swank (J. M.), the iron and steel industries of the United States in 1887 and Swank (J. M.), the iron and steel industries of the United States in 1888 and 1889.....MR 1888, pp 12-32 Swank (J. M.), the iron and steel industries of the United States in 1889, 1890. and 1891, compared with those of other countries......MR 1889-90, pp 10-22 Swank (J. M.), the manufacture of iron and steel in the United States......MR 1883-84, pp 246-257 Swank (J. M.), twenty-one years of progress in the manufacture of iron and

472 PUBLICATIONS OF THE U. S. GEOLOGICAL SURVEY. (BULL 100.

Swank (J. M.), twenty years of progress in the manufacture of iron and steel Sweden, coal output of, compared with that of other countries MR 1882, p 5; MR 1883-84, p 13; MR 1885, p 11; MR 1886, p 235; MR 1887, p 189; MR 1888, p 208; MR 1889-90, p 22; MR 1891, p 73 MR 1885, p 228; MR 1886, p 128; MR 1887, p 87; MR 1888, p 73; MR 1889-90, p 73; MR 1891, p 100 Sweden, fauna of the Olenellus zone inAnn 10, 1, pp 577-578 Sweden, fossil plants of, literature of the Ann 8, 11, pp 779-781 Sweden, gold and silver production of, compared with that of other coun-Sweden, iron and steel production of, compared with that of other coun-MR 1883-84, p 257; MR 1885, p 193; MR 1886, p 21; MR 1887, p 18; MR 1888, pp 28, 29, 30, 31; MR 1889-90, pp 21, 22; MR 1891, p 73 Sweden, manganese production of......MR 1889-90, p 130 Sweden, nickel production of MR 1882, pp 405-406 Sweetwater and adjacent mountains, literature of the geology of. Bull 86, pp 278-279 Switzerland, fossil plants of, literature of theAnn 8, 11, pp 738-744 Syenites, Arkansas, results of tests of MR 1889-90, p 379 Synclinal of the lake Superior basinAun 3, pp 174-179; Mon v, pp 410-418 Table mountain, Golden, Colorado, minerals from the basalt of Bull 20, pp 13-39 Taconian terrane defined......Bull 86, pp 464-466 Taconic, on the use of the name......Bull 30, pp 65-70 Taconic range, literature of the geology of the Bull 86, pp 361, 363, 379, 390, 393 Tahoe lake as a reservoir for irrigation purposesAnn 11, 11, pp 169-172 Tahoe lake, water of, analysis of the Mon XI, p 42 MR 1885, pp 534-535; MR 1889-90, p 476; MR 1891, p 594 Tampa group of rocks of FloridaBull 84, pp 112-123 Taos district of the Rio Grande, hydrography and irrigation in theAnn 12, 11, pp 251-256 Tasmania, fossil plants of, literature of the Ann 8, 11, pp 814-815 Taxonomy and nomenclature, geologic, conference of geologists and lithologists on, in January, 1889..... Ann 10, r, pp 56-67 Taxonomy. See Correlation; Nomenclature. Taylor, mount, and the Zuñi plateau Ann 6, pp 105-198 Tejon, Chico-, series......Ann 6, pp 68-70, 73; Bull 15, pp 11-17; Bull 19, pp 14, 17; Bull 83, pp 100-110 Tejon, Chico-, series in Oregon and Washington, equivalents of the.. Bull 51, pp 28-32 Tejon, Chico-, series of California, new fossil Mollusca from the Bull 51, pp 11-27 Tejon. See, also, Cretaceous; Eocene. Temper chemically interpretedBull 14, pp 77-79, 88, 98

Temper and viscosity of steel, relation betweenBull 73, pp 1-52 Temper in steel, hydroelectric effect ofBull 42, pp 121-129 Temperature and electrical conductivity, relation between......Bull 14, pp 15-27 Temperature and pressure, dependence of fluid volume on......Bull 92, pp 17-67 Temperature and strain from sudden cooling, relations between...Bull 42, pp 98-112 Temperature coefficient of steel......Bull 14, pp 15-24 Temperature, constant high, degree of, attained in metallic vapor baths of Temperature data for color effect in oxidation of iron carburets....Bull 35, pp 51-57 Temperature, effect of, in production of petroleum and natural gas......Ann 8, н, рр 493, 495-496 Temperature, effect of, in subsidence of fine solid particles in liquids.....Bull 36, pp 20-24 Temperature, effect of, on glaciation......Mon 1, pp 276-283 Temperature, effect of, on Molluscan life......Bull 11, p 38 Temperature gradients, underground, determination of, at the Wheeling deep well (4,471 feet), West Virginia.....Ann 12, 1, p 63 Temperature, inequalities of, as cause of errors in barometric hypsometry Ann 2, pp 420-425, 536 Temperature, influence and effect of, in annealing of steel......Bull 14, pp 43-59 Temperature, influence of, on crystallization of igneous magmas......Bull 66, p 25 Temperature of artesian water.....Ann 5, pp 165-167 Temperature. See, also, "Heat; Thermal. Temperatures, high, of the mines of the Comstock lode, Nevada......Ann 2, p 312; Mon III, pp 228-265, 387-392; Mon IV, pp 389-400 Temperatures, high, thermo-electric measurement ofAnn 4, pp 53-59; Ann 10, pp 179-180; Bull 54 Tempering of steel and magnetic retention and stability.....Bull 14, pp 151-172 Tempering of steel, the conditions which determine the efficacy of the operation of.....Bull 14, pp 28-75 Tennessee, altitudes in Bull 5, pp 279-282; Bull 76 Tennessee; berf from Greene county, analysis ofBull 9, p 11 Tennessee, boundary lines of, and formation of stateBull 13, pp 30, 108-109 Tennessee, brick industry of MR 1887, pp 536, 539; MR 1888, p 563 MR 1886, pp 543-544; MR 1887, p 518; MR 1888, pp 533, 541, 543; MR 1889-90, pp 373, 429-430; MR 1891, pp 464, 467, 468, 470 Tennessee, Cambrian rocks of, correlation of theBull 81, pp 139-144, 154-155, 299-303, 311, 383 Tennessee, coal area and statistics of......Ann 2, p xxviii; MR 1882, pp 72-73; MR 1883-84, pp 12, 88; MR 1885, pp 11, 64-67; MR 1886, pp 225, 230, 341-347; MR 1887, pp 169, 171, 352-357; MR 1888, pp 169, 171, 362-366; MR 1889-90, pp 146, 269-271; MR 1891, pp 180, 320-325 Tennessee, coals and cokes from, analyses ofBull 64, pp 54-55 MR 1885, pp 80, 111-116; MR 1886, pp 378, 384, 417-421; MR 1887, pp 383, 389, 420; MR 1888, pp 395, 400, 425; MR 1891, pp 360, 361, 366, 395 Tennessee, copper deposits and statistics of Ann 2, p xxix; MB 1882, p 231 Tennessee, Eocene deposits of..... Bull 83, pp 70-71, 83 Tennessee, geologic and paleontologic investigations inAnn 5, pp 52, 53; Ann 6, pp 24, 25; Ann 7, pp 67, 114; Ann 8, I, p 175; Ann 9, p 76; Ann 10, I, pp 120, 157; Ann 11, I, pp 58, 71, 72, 75; Ann 12, I, pp 54, 62, 75, 78, 79

474 PUBLICATIONS OF THE U. S. GEOLOGICAL SURVEY. [BULL 100.

Tennessee, gold from, statistics of Ann 2, p 385; MR 1882, pp 172, 176, 177, 178; MR 1883-84, p 312; MR 1886, p 104; MR 1887, pp 58, 59; MR 1888, pp 36, 37; MR 1891, pp 76, 77 Tennessee, iron and steel from, statistics of Ann 2, p xxviii; MR 1882, pp 120, 125, 129, 130, 131, 133, 134, 135, 136, 137; MR 1883-84, pp 252, 278; MR 1885, pp 182, 184, 186, 188; MR 1886, pp 14, 18, 33, 92-96, 98; MR 1887, pp 11, 16; MR 1888, pp 14, 17, 23; MR 1889-90, pp 10, 17, 24, 40; MR 1891, pp 12, 25, 54, 55, 61 Tennessee, lime production of MR 1887, p 533; MR 1888, p 556 Tennessee, limestone production of......MR 1891, pp 464, 467 193-194; MR 1888, pp 124, 131; MR 1889-90, pp 127, 135; MR 1891, p 137 Tennessee, marble industry of MR 1891, pp 468, 470 Tennessee, metallic-paint production of MR 1891, p 597 MR 1883-84, p 985; MR 1885, p 540; MR 1886, p 718; MR 1887, p 686; MR 1888, p 628; MR 1889-90, p 532; MR 1891, pp 603, 608 Tennessee, petroleum localities and statistics ofMR 1885, pp 147-148; MR 1889-90, pp 362-363 Tennessee, rocks of, their classification, etcBull 80, pp 37, 41, 164-166 Tennessee, topographic work in Ann 4, pp 13-15; Ann 5, pp 4-5; Ann 6, pp 8, 9, 10; Ann 7, pp 50, 52; Ann 8, 1, p 102; Ann 9, p 55; Aun 10, 1, p 89; Ann 12, 1, pp 27-28 Tennessee; water from Mountain city, analysis ofBull 64, p 58 Tennessee, zinc deposits in Ann 2, p xxix; MR 1882, p 367 Terra rossa of southern Europe, equivalent of, in America......Bull 52, p 25 Ann 3, pp 206-208; Mon I, pp 36, 46-58, 78-86; Mon XI, pp 88-99 Terraces, embankments, deltas, etc., of shore topography Mon xI, pp 88-99 Terraces of the glacial flood deposits in the Mississippi valley Ann 6, pp 308-311 Mon 11, pp 32, 35-37, 40, 43, 46-47 Terraces, stream-formed, analysis and classification of Ann 11, 1, pp 256-273 Territorial changes in the United States, historical sketch of the...Bull 13, pp 24-32 Tertiaries of Colorado and Utah, some insects of special interest from the ... Bull 93 Tertiary bitumen depositsAnn 11, I, pp 596-597 Tertiary history of the Grand canyon district.....Ann 2, pp xii-xvi, 47-166; Mon II pp 252-254; Mon x, pp 5-8 Tertiary Ostreidæ, North AmericanAnn 4, pp 309-316 Tertiary rocks in CaliforniaBull 15, pp 15-16, 32; Bull 19, pp 10, 13, 17; Bull 51, pp 11-14; Mon XIII, pp 214-221, 461 Tertiary rocks in the Lassen peak district, California......Ann 8, 11, pp 413-424 Tertiary rocks of Martha's vineyard......Ann 7, pp 326-347 Tertiary rocks of Texas......Bull 45, pp 84-86 Tertiary and Cretaceous formations of New Jersey, sketch of the geology of Tertiary and Crotacious strata of the Tuscaloosa, Tombigbee, and Alabama Tertiary and Mesozoic paleontology of CaliforniaBull 15



Tertiary and post-Tertiary volcanic rocks of Eureka dist., Nev....Ann 3, pp 277-287 Tertiary. See, also, Eocene; Neocene. Teton range, Archean and Algonkian literature of theBull 86, p 281 Tewan mountains, New Mexico, a group of volcanic rocks from the, and the occurrence of primary quartz in certain basalts......Bull 66 Texan formations, diagram showing interrelation ofBull 82, p 127 Texas, boundary lines of, and admission of Republic of Bull 13, pp 21, 105-106 Texas, altitudes in......Bull 5, pp 283-289; Bull 76 Texas, artesian wells of, list of the.....Ann 11, 11, p 272 Texas, Cambrian rocks of, correlation of the. Bull 81, pp 216-219, 234-235, 354-356, 385 Texas, Chamidæ from the Cretaceous rocks of, aberrant forms ofBull 4, pp 5-9 Texas, coal area and statistics of.....MR 1882, p 74; MR 1883-84, pp 12, 89; MR 1885, pp 11, 67-68; MR 1886, pp 225, 230, 347-350; MR 1887, pp 169, 357-359; MR 1888, pp 169, 171, 367-374; MR 1889-90, pp 147, 271; MR 1891, pp 180, 325-328 Texas, Eocene deposits in.....Bull 83, pp 76-79, 84 Texas; fixation of the 105th meridian in El Paso countyBull 70, pp 71-79 Texas, gadolinite from Llano county, analysis of......Bull 64, p 40 Ann 8, 1, pp 179-180; Ann 9, pp 120-121; Ann 10, 1, pp 163-164; Ann 11, 1, pp 58, 107; Anu 12, 1, p 114 Texas, iron and steel from, statistics of MR 1882, pp 120, 129, 131; MR 1883-84, p 252; MR 1885, pp 182, 184; MR 1886, pp 18, 33; MR 1887, pp 11, 51-52; MR 1888, pp 14, 23; MR 1889-90, pp 10, 17, 24, 40; MR 1891, pp 12, 27, 54, 55 Texas; iron regions of northern Louisiana and eastern Texas, a report on the, by Lawrence C. Johnson. See p 323 of this bulletin. Texas; latitudes and longitudes of Cisco and Sierra Blanca determined Ann 11, I, p 129; Bull 70 Texas; limestone from El Paso county, analysis of.....MR 1889-90, p 432 Texas; lithographic stone in Blanco countyMR 1889-90, p 519 Texas, meteoric iron from, description and analysis of.....Bull 78, p 95 Texas, mineral springs ofBull 32, pp 124-128; MR 1883-84, p 985; MR 1885, p 540; MR 1886, p 718; MR 1887, p 686; MR 1888, p 628; MR 1889-90, p 532; MR 1891, pp 603, 608 Texas, Neocene beds of Bull 84, pp 172-177 Texas, petroleum from, statistics of MR 1889-90, pp 292, 359-361 Texas; spessartite garnet from Llano county, description and analysis of......Bull 90, pp 39-40

476 PUBLICATIONS OF THE U. S. GEOLOGICAL SURVEY. [SULL 100.

Texas, topographic work in......Ann 6, pp 12-13; Ann 7, p 55; Ann 8, I, p 104; Ann 9, pp 57-58; Ann 10, 1, pp 95-96; Ann 11, 1, p 40; Ann 12, 1, pp 30, 47 pp 325-330; Mon III, pp 290-308, 397-400 Thermal expansion of certain rocks, preliminary note on the coefficients of..... Bull 78, pp 109-118 Thermal springs and Molluscan life......Bull 11, p 40 Thermal. See, also, Heat; Temperature. Thermo-electric effect of magnetization......Bull 14, pp 104-110 Thermo-electric, galvanic, and magnetic properties of wrought iron, steel, and cast iron in different states of hardness......Bull 14 Thermo-electric measurement of high temperatures Ann 4, pp 53-59; Bull 54 Thermo-electric power and specific resistance of steel, relation between Bull 14, pp 62-70 Thermo-electric power, measurement of.....Bull 14, pp 31-36 Thermo-electric properties, specific resistance, and hardness of steel, rela-Thinolite, chemical nature of......Bull 12, pp 22-25 Thinolite, crystallographic study ofBull 12, p 14; Mon x1, pp 194-201 Thinolite in the Mono basin, Cal......Ann 8, 1, pp 315-317, 320; Bull 12, pp 19-20 pp 315-318; Mon XI, pp 194-200; Bull 12 Thinolite of Walker lake, Nevada......Bull 12, p 20 Thinolite, original crystalline form of......Bull 12, pp 20-22 Thinolite, relation of, to gaylussite pseudomorphsBull 12, pp 25-28 Thomsenolite from near Pike's peak, Colorado, occurrence and description of...Bull 20, pp 55-56 Thompson (A. H.), report on topographic branch of irrigation survey for 1888–89 Ann 10, п. рр 65–77 Thompson (A. H.), report on topographic branch of irrigation survey for 1889-90Анп 11, п, pp 291-343 Thompson (A. H.), report on topographic work during 1890-91 .. Ann 12, I, pp 42-52 Thompson (A. H.), report on the location and survey of reservoir sites during Thompson (G.), administrative report for 1881–82.....Ann 3, pp 32–41 Thompson (G.), quoted on glaciers of mount ShastaAnu 5, pp 332-334 Thomsonite from Table mountain, Colorado, general description and chemical Thomsonite spherules from Table mountain, Colorado, chemical identification of.....Bull 20, pp 18–19 Thorium and uranous sulphates, on the isomorphism and composition ofBull 90, pp 26-33 Thymol, compressibility and thermal expansion ofBull 92, pp 37-38 pp 457-458; MR 1883-84, pp 679-711; MR 1885, pp 415-427; MR 1886, pp 566-580; MR 1887, pp 534-551; MR 1888, pp 557-575 Till, summary of facts concerning the unstratified deposit called ... Bull 58, pp 42-75 Till. See, also, Glacial; Glacier.

Time ratios of the Coastal plain Ann 12, 1, pp 428-429
Tin, analyses of MR 1883-84, pp 626, 629
Tin, foreign sources of
MR 1883-84, pp 615-625; MR 1885, pp 376-383; MR 1889-90, p 121
Tin, physical properties of
Tin, statistics of
1883-84, pp 592-640; MR 1885, pp 370-385; MR 1886, pp 214-217; MR 1887, pp
134-137; MR 1888, pp 144-159; MR 1889-90 pp 119-123; MR 1891, pp 164-166
Tin ore, analyses of
MR 1883-84, p 614; MR 1885, p 370; MR 1888, pp 151-154
Tin ore, assays of
Tin-plate industry
Tin-plate industry, efforts to establish the
Titanium and aluminum, separation of, and of titanium and iron Bull 27, pp 16-26
Titanium, separation of, in rock analysesBull 78, pp 87-90
Tombigbee, Tuscaloosa, and Alabama rivers, Tertiary and Cretaceous strata
of theBull 43
Topaz, an unusual occurrence of
Topaz at Devil's head mountain, Colorado, notes upon the occurrence of Bull 20,
pp 73-74
Topaz from Florissant and Devil's head mountain, ColoradoBull 20, pp 70-73
Topaz from Stoneham, MaineBull 27, pp 9-15
Topaz in nevadite from Chalk mountain, Colorado
Topaz in rhyolite
Topographic features of the Penokee district in relation to geology
pp 145, 188–189, 301–302 Topographic forms, classification of, by hydrographyAnn 7, pp 558–564
Topographic forms, classification of, by hydrographyAnn 7, pp 568-564
Topographic map of the United States, plan and description of theAnn 4,
pp xiii–xxiv; Ann 6, pp xvi–xix; Ann 7, pp 3–8
Topographic map of the United States; altas sheets engraved to May 20, 1893.
See pp 307-320 of this bulletin.
Topographic work in the United States done by national and state organiza-
tions and by corporate and private enterprise, sketch ofAnn 4, pp xiv-xx
Topographic work in the various states and territories. See each state and
· territory.
Topographic work, reports on Ann 3, pp xv-xvi; Ann 4, pp xiii-xxiv,
3-16; Ann 5, pp xvii-xx, 3-14; Ann 6, pp xv-xix, 3-17; Ann 7, pp 3-8,
45-60; Ann 8, 1, pp 70-74, 97-122; Ann 9, pp 3-7, 49-69; Ann 10, I,
pp 5-9, 83-108; Ann 11, 1, pp 4-10, 33-48; Ann 12, 1, pp 3-8, 23-52
Topography, analysis of
Topography and geology, interdependence of
Topography and geology of IudiaAnn 12, 11, pp 399-403
Topography as affected by solutionBull 84, pp 88-89
Topography due to faultingAnn 4, pp 443-450
Topography. See, also, Physiography.
Toroweap valley and the middle portion of the Grand canyonAnn 2, pp
104–121; Mon 11, pp 78–100
Tourmaline from Nevada county, California, description and analysis of Bull 90, p 39
Tourmaline, the analysis and composition ofBull 55, pp 19-37
Tourmaline. See, also, Precious stones.
Trade wind confined within narrow vertical limitsAnn 4, p 145
Transportation, littoral
Transportation. See, also, Degradation.
Trap, decomposed, from near Sanford, North Carolina, analysis ofBull 42, p 138
Trap dikes and sheets, characteristics ofBull 85, p 69
TTOL TIPAD WITT DIDAAD OTTOT WAS TO ATO ATO ATO

•

.

WARMAN.]

INDEX.

.

٠

--

.*

478 PUBLICATIONS OF THE U. S. GEOLOGICAL SURVEY. [BULL 100.

Trap rocks, geographical distribution of, in eastern United States. . Bull 85, pp 70-72 Trap rocks of the Newark systemBull 85, pp 66-77 Traps as data for correlation of Newark areas......Bull 85, pp 30-31 Traps of the Newark system in the New Jersey region, the relations of the... Bull 67 Traps of the Triassic series in Connecticut valley......Ann 7, pp 462-468 Traps. See, also, Basalt. Travertines, analyses of Ann 9, p 646 Travertine and siliceous sinter, formation of, by hot springs Ann 9, pp 613-676 Travertine. See, also, Tufa. Trees as agents of soil formation......Ann 12 I, pp 269-274 Trenton limestone as a source of petroleum and inflammable gas in Ohio and 92-93, 95, 100-101, 125-126 Trias. See, also, Jura-trias. Triassic age, fossil insects of, found in the Leadville district, Colo Mon XII, p 71 Triassic of the Connecticut valley, structure of the......Ann 7, pp 455-490 Triassic rocks of New Jersey and the Connecticut valley, fossil fishes and Triassic rocks of New Jersey and the Connecticut valley, geological relations Triassic. See, also, Jura-trias. Trilobita, catalogue of American Paleozoic.....Bull 63, pp 79-148 Trilobita from the Cambrian of the Eureka district, Nevada..... Mon VIII, pp 24-64 Trilobita from the Carboniferous of the Eureka district, Nev....Mon VIII, pp 266-267 Trilobita from the Devonian of the Eureka district, Nevada ... Mon VIII, pp 207-211 Trilobita from the lower Silurian of the Eureka district, Nevada.. Mon VIII, pp 89-98 Trilobita from the middle Cambrian of North America......Bull 30, pp 149-222 Trilobita of the Olenellus zoneAnn 10, I, pp 629-658 MR 1883-84, p 937; MR 1891, pp 453-454 Trinidad asphalt pavements, cities where usedMR 1891, p 454 Triplite from the Black hills, Dakota, analysis ofBull 60, pp 135-136 Troilite, typical composition ofMR 1885, p 517 Truckee group of rocks of Oregon, Idaho, and Nev...Bull 84, pp, 282, 285-286, 313-315 Truckee reservoir sites and canal line......Ann 11, 11, pp 172, 175, 176 Truckee river basin, hydrography ofAnn 11, 11, pp 63-65, 101, 108; Ann 12, 11, pp 324-325 Tscheffkinite and astrophyllite, new analyses ofBull 90, pp 41-44 Tufa and sinter of hot springsAnn 9, pp 613-676 Tufa, calcareous, of Mono valley, California, varieties and formation of Ann 8, 1, pp 297, 310-318 Tufa, dendritic, of lake Lahontan Ann-3, pp 214-215; Mon XI, pp 201-203 Tufa deposits, succession of, in lake Lahontan......Ann 3, pp 215-221; Mon XI, pp 204-207; Bull 12, pp 10-14 Tufa in lake Lahontan, conditions favoring the deposition of Mon XI, pp 210-222 Tufa in the lake Bonneville basin Ann 2, pp 190-191; Mon 1, pp 167-169

WARMAN.]

INDEX.

Tufa, lithoid, of lake LahontanAnn 3, pp 212-213; Mon xI, pp 190-192
Tufa, thinolitic, nature and origin ofBull 12, pp 20-28 Tufa, thinolitic, of lake LahontanAnn 3, pp 213-214; Mon XI, pp 192-200
Tufa, thinolitic, of lake Lahontan Ann 3, pp 213-214; Mon XI, pp 192-200
Tufa, thinolitic, of Mono valley, CaliforniaAnn 8, 1, pp 315-318
Tufas from lake Lahontan, analyses of
Mon XI, pp 53, 203; Bull 12, p 12 Tuff, basaltic, of the Bonneville basinMon I, pp 319-336
Tuff, basaltic, of the Bonneville basin
Tuff, diabase
Tuff of acid rocksBull 62, pp 151-154
Tule lands, formation and fertility of Ann 12, 1, pp 320-321
Tule river, California, hydrography of
Tungsten, statistics of
pp 574–575; MR 1885, p 366; MR 1886, pp 218–219
Tuolumne river, California, hydrography of Ann 12, 11, pp 322-323
Turkestan, fossil plants of, literature of the Ann 8, 11, pp 796-797
Turkey, geld and silver production of, compared with that of other coun-
tries
Turkey, lead production of
Turkey, manganese production of MR 1886, p 205; MR 1888, p 142; MR 1889-90, p 130
Turkey, quicksilver deposits in
Turner (G. M.), novaculite, statistics of MR 1885, pp 433-436; MR 1886, pp 589-594
Turner (G. M.), phosphorus, statistics of
Turquoise from New MexicoBull 42, pp 39-44
Turquoise. See, also, Precious stones.
Tuscaloosa and Potomac formationsAnn 12, I, pp 421-424
Tuscaloosa, Tombigbee, and Alabama rivers, Tertiary and Cretaceous strata of
theBull 43
Twin lakes, Colorado, surveyed for reservoir siteAnn 11, 11, pp 135-139
Tyrolite from the Mammoth mine, Tintic district, Utah, analyses ofBull 55,
pp 41-43; Bull 64, p 40
Uinkaret plateau, Grand canyon district, description of theAnn 2,
pp 72, 121–126; Mon 11, pp 10, 101–121 Uinta fold, the
Uinta fold, the
Uinta group of rocks, correlation of the
Uinta mountains, Archean and Algonkian literature of the Bull 86, pp 286-289, 505
Uinta sandstone, the
Unconformities above and below the Potomac formation
Unconformities in the Coast ranges of California Mon XIII, pp 188-195, 295-299
Unconformities in the Penokee district
Unconformities near Gunnison, Colorado
Unconformity as a basis for classification of formations Ann 7, pp 390-395, 438-445
Unconformity at base of and within the clastic series of the lake Superior
region
Unconformity at base of Eastern sandstone, lake Superior Mon XIX, pp 461-463
Unconformity at base of Keweenaw series
Unconformity between Archean and Algonkian in the Penokee district Mon xix,
pp 444-454
Unconformity between cherty limestone and Penokee series Mon xix, pp 454-455
Unconformity, distinguishing characters ofAnn 7, pp 395-437
Unconformity of Keweenaw and Huronian rocks
Unconformity of Keweenaw series and Eastern sandstoneAnn 3, pp 152-155;
Mon v, pp 251-259; Bull 23
Unconformity of Silurian rocks at Eureka, Nevada
Unconformity seen in the walls of the Grand canyon of the Colorado

-

480 PUBLICATIONS OF THE U. S. GEOLOGICAL SURVEY. [BULL 100.

United States Geological Survey, laws establishing and extending the; laws governing its publications. Ann 1, pp 3-4; Ann 4, p xiii; this Bull (100), pp. 11-14 United States Geological Survey, plan and organization of the Ann 1, pp 6-14; Ann 7, pp 3-17; Ann 8, 1, pp 3-69 Upham (W.), altitudes between lake Superior and the Rocky mountains.....Bull 72 Upheaval. See Diastrophism; Elevation. Uralitization, cause, nature, etc.. Bull 28, pp 40-43, 49; Bull 59, p 24; Bull 62, pp 52-55 Uraninite, new analyses ofBull 90, pp 22-25 Uraninite, the occurrence of nitrogen in, and the composition of uraninite in Umaninites, North American, preliminary remarks onBull 60, pp 131-133 Uranium, statistics of......MR 1882, p 448 Uranous sulphates, the isomorphism and composition of thorium and . Bull 90, pp 26-33 Utah, altitudes in Bull 5, pp 290-300; Bull 76 Utah, antimony deposits inMR 1883-84, pp 643-644; MR 1891, p 174 Utah, asphaltum deposits and industry ofMR 1888, p 513; MR 1889-90, p 478 Utah, associated rare minerals fromBull 20, pp 83-88 Utah, boundary lines of, and formation of territoryBull 13, pp 31, 124-125 Utah; Cambrian faunas of North America, studies on theBull 30 Utah, cement industry at Salt lake city......MR 1891, p 532 Utah, coal area and statistics of......MR 1882, pp 74-81; MR 1883-84, pp 12, 89-90; MR 1885, pp 11, 68-69; MR 1886, pp 225, 230, 350-352; MR 1887, pp 169, 359-360; MR 1888, pp 169, 171, 374-376; MR 1889-90, pp 147, 272; MR 1891, pp 180, 329-330 Utah coals, analyses and calorific values of some......MR 1882, pp 76-81 MR 1885, pp 80, 116-117; MR 1886, pp 378, 384, 422; MR 1887, p 389; MR 1888, p 400; MR 1891, pp 360, 361, 366, 368 Utah, copper minerals from, notes on certain rare......Bull 55, pp 38-47 Utah, copper from, statistics of ... MR 1882, pp 216, 228-229; MR 1883-84, pp 329, 342; MR 1885, p 210; MR 1886, p 112; MR 1887, p 69; MR 1888, p 54; MR 1889-90, p 60; MR 1891, pp 83, 84 Utah, Cretaceous rocks of.....Bull 82, pp 148, 154, 156, 162, 164, 234-235 Ann 4, pp 293, 299, 300, 304, 313, 314; Ann 8, 11, p 918; Bull 34, pp 21-32 Utah, geologic and paleontologic investigations in Ann 1, pp 24-25, 37-38; Ann 2, pp 11-13; Ann 3, pp 28-29; Ann 7, pp 115-116, 118 Utah, geologic maps of, listedBull 7, pp 133, 134, 135, 136, 137, 170 Utah; geology and physiography of a portion of northwestern Colorado and adjacent parts of Utah aud WyomingAnn 9, pp 677-712 Utah, gold and silver from, statistics of Ann 2, p 385; MR 1882, pp 172, 174, 176, 177, 178, 182; MR 1883-84, pp 312, 313, 314, 315; MR 1885, pp 201, 203; MR 1886, pp 104, 105; MR 1887, pp 58, 59; MR 1888, pp 36, 37; MR 1889-90, p 49; MR 1891, pp 75, 77, 78, 79 Utah; Grand canyon district, physical geology of the Ann 2, pp 49-166 Utah, iron and steel from, statistics of MR 1882, pp 120, 129, 131; MR 1883-84, pp 252, 288-289; MR 1885, p 182; MR 1889-90, pp 24, 40; MR 1891, pp 12, 27 Utah, irrigation facilities and problems in.....Ann 11, 11, pp 231-233, 238

1

WARMAN.]	INDEX.	••	481
Utah, irrigation sur	~· veys, engineering, hydrography, s	segregations, etc	e., inAnn 10,
		iii, 63, 88; Ann 1 09; MR 1883-84,	2, 11, рр 325–344 pp 412, 416–418;
	104; MR 1888, p 86; MR		
	ille, a Pleistocene lake of Utah		
	gs of		
	he useful MR 1882, p		
Itah, Neocene beus	of aly tis of		Bull 55 n 88
	ernary and recent Mollusca of th		
scriptions of	new forms, introduced by a sketc	h of the Quatern	ary lakes
	rom the shore of Great salt lake .		
Utah, ozocerite depe	Desit in MR 1883-84, pp 955-957; MI		MR 1882, p 609;
Utah, Permian rock	is in		
Utah, quicksilver p	roduction of	•••••••••••••••••	.MR 1886, p 168
	tistics of MR 1882, pp 532–53		
	1885, pp 474, 483–484; MR 1886, pj		
	3, pp 597–598, 605–607; MR 1889–		
	oduction of		
	ion ofMR 18		
Coan, suiphar prou	MR 1887, p 604; MR		
Utah, topographic v	work in	•••••	Ann 2, pp 13-15
	, analyses of, etc		
	Tertiaries of, some insects of spe		
	yo., geology and physiography of		
	system, hydrography of Ann 11, 1 system		
	eck's hot springs, near Salt lake o		
	Jtah lake, City creek, Bear river, e		
Uwarowite from Ca	lifornia, mineralogical description	n of	Bull 61, p 30
	в of		
	gion, Cretaceous fossils from		
	dministrative report for 1887–88.		
	dminis tr ative report for 1888–89 dministrative report for 1889–90		
Van Hise (C. R.), a	dministrative report for 1890-91.		in 12. I. nn 84-87
	orrelation papers—Archean and A		
Van Hise (C. R.) an	d Irving (R. D.), secondary enlar ain rocks	gements of min	eral frag-
Van Hise (C. R.) an	d Irving (R. D.), the Penokee iro	n-bearing series	of Mich-
Vapor, aqueous, the	rmal effect of the action of, on fe	ldspathic rocks	Ann 2,
Vein formation the	ories ofMon 111, pp 18-21, 3	pp 325-330; Moi 30 · Mon VII pp	
М	on XII, p 378; Mon XIII, pp 407-48		
	ee, also, Ore deposits. 1 the Leadville district, Colo., and	alveen of	Mon Wr 557
	reduction of		
opport	374; MR 1885, pp 229, 243;		
	pp 88, 96; MR 1888, p 73; M		
Bull. 100–	—31		

· •

Venezuela, gold production of, compared with that of other countries......MR 1883-84, pp 319, 320 Venezuela, petroleum localities inMR 1886, pp 486-487 Vermiculites, micas, and chlorites, on the constitution of certain...Bull 90, pp 11-21 Vermilion cliffs and valley of the Virgen, Grand canyon district, description of..... Ann 2, pp 83-91; Mon 11, pp 51-60 Vermont, altitudes in......Bull 5, pp 301-303; Bull 76 Vermont, boundary lines of......Bull 13, pp 45-47 Vermont, building stone from, statistics ofMR 1882, pp 451, 452; MR 1886, p 541; MR 1887, pp 513, 518; MR 1888, pp 536, 541; MR 1889-90, pp 373, 432-435; MR 1891, pp 457, 460, 464, 467 Vermont; Cambrian faunas of North America, studies on theBull 30 Vermont, Cambrian, lower, in, literature and fauna of theAnn 10, 1, pp 531-534, 539-541, 569, 583-584 Vermont, Cambrian rocks in, correlation of theBull 81, pp 95, 96, 98, 99, 100, 102, 104, 105, 107, 113, 283, 310-311, 381-382 465, 469; MR 1888, p 563; MR 1891, p 502 Vermont, copper from, statistics ofAnn 2, p xxix; MR 1882, pp 216, 231; MR 1883-84, pp 329, 343; MR 1885, p 210; MR 1886, p 112; MR 1887, p 69; MR 1888, p 54; MR 1889-90, p 60; MR 1891, pp 83, 84 Vermont, fossils from. . Ann 8, 11, p 850; Ann 10, 1, pp 572-575, 602, 605, 607, 609, 628, 645 Vermont, geologic and paleontologic investigations in.....Ann 5, pp 52, 54; Ann 6, pp 74, 75, 76; Ann 7, pp 60, 157; Ann 8, 1, pp 125, 175, 176; Ann 9, p 116; Ann 10, I, pp 114, 160; Ann 11, I, pp 64, 104, 114; Ann 12, I, pp 66, 68, 69, 72, 76, 122 Vermont, geologic maps of, listedBull 7, pp 54, 55, 56, 57, 161 Vermont, granite production of MR 1891, pp 457, 460 MR 1882, pp 120, 129, 131, 133, 136, 137; MR 1883-84, p 252; MR 1885, pp 182, 184; MR 1886, pp 17, 42; MR 1891, p 61 Vermont, lime production of MR 1887, p 533; MR 1888, p 556 Vermont, limestone production ofMR 1891, pp 464, 467 Vermont, manganese-ore production ofMR 1888, pp 124, 131-132; MR 1889-90, pp 127, 135; MR 1891, pp 127, 137 Vermont, marble production ofMR 1891, pp 468, 470 Vermont, mineral springs of......Bull 32, pp 18-21; MR 1883-84, p 985; MR 1885, p 540; MR 1886, p 719; MR 1887, p 686; MR 1888, p 629; MR 1889-90, p 533; MR 1891, pp 603, 608 Vermont, minerals of, the useful. MR 1882, pp 736-738; MR 1887, pp 796-799 Vermont, pyrites from, statistics of MR 1885, pp 502-503 Vermont, topographic work in..... Ann 9, p 76; Ann 11, I, p 35 Vertebrate life in America, section to illustrateAnn 5, p 253; Mon x, p 7 Vertebrate remains from the Neocene of FloridaBull 84, pp 127-131 Vertebrates, fossil; birds with teeth.....Ann 3, pp 45-88 Vertebrates, fossil; Dinocerata, an extinct order of gigantic mammals......Ann 5 pp 243-302; Mon x Vertebrates, fossil; fishes from the upper Devonian of New York, description of two species ofBull 41, pp 62-63 Vertebrates, fossil; fishes of the Triassic rocks of New Jersey and the Connec-Vertebrates, fossil, of Alaska, distribution of theBull 84, p 266 Vertebrates, fossil, of the higher Devonian of Ontario county, New York...Bull 16, pp 17-20, 40-43

Vicksburg group of rocks of La., Miss., and Fla Bull 83, pp 69-70, 76, 101-103 Vicksburg-Jackson limestone.....Ann 12, 1, pp 412-413 Victoria, antimony production of......MR 1883-84, pp 646-648 Virgen, valley of the, and Vermilion cliffs, Grand canyon district, description of..... Ann 2, pp 83-91; Mon 11, pp 51-60 Virginia, altitudes in.....Bull 5, pp 304-311; Bull 76 Virginia, boundary lines of......Bull 13, pp 88-92 Virginia, building stone from, statistics of MR 1882, pp 451, 452; MR 1887, p 514; MR 1888, p 536; MR 1889-90, pp 373, 435-437; MR 1891, pp 457, 460, 461, 463, 467 Virginia, cement industry inMR 1891, p 532 Virginia, Cambrian rocks of, correlation of the Bull 81, pp 133-138, 290-299, 311, 383 Virginia, coal area and statistics of......Ann 2, p xxviii; MR 1882, p 82; MR 1883-84, pp 12, 90-98; MR 1885, pp 11, 69; MR 1886, pp 225, 230, 352-356; MR 1887, pp 169, 171, 360-367; MR 1888, pp 169, 171, 377-381; MR 1889-90, pp 146, 272-275; MR 1891, pp 180, 330-331 pp 80, 117-119; MR 1886, pp 378, 384, 422-423; MR 1887, pp 383, 389, 421; MR 1888, pp 395, 400, 425-426; MR 1891, pp 360, 366, 395-396 Virginia; coke, "natural," from Midlothian, analysis of......Bull 42, p 146 Virginia, copper mining in......MR 1882, p 231 Virginia, Cretaceous deposits of.....Bull 82, pp 90-91 Virginia, Eocene deposits of.....Bull 83, pp 46-48, 80, 86 Virginia, forestry investigations in..... Ann 5, pp 64-66; Ann 6, p 93; Ann 7, p 135 Virginia, fossils from......Ann 4, pp 311, 312, 313, 314; Ann 8, 11, pp 873-876 Virginia, geologic and paleontologic investigations in Ann 5, p 53; Ann 6, pp 24, 31, 86; Ann 7, pp 63, 66, 110, 123, 124; Ann 8, 1, pp 170, 188; Ann 9, pp 77, 78; Ann 10, 1, pp 118, 120, 121, 156; Ann 11, I, pp 71, 72, 109, 116, 117; Ann 12, I, pp 54, 79, 125 Virginia, geologic maps of, listed Bull 7, pp 103, 106, 107, 108, 109, 110, 111, 112, 167 Virginia; geology of the Dismal swamp district of Virginia and North Carolina...... Ann 10, 1, pp 313-339 Virginia, gold from, statistics of Ann 2, p 385; MR 1882, pp 172, 176, 177, 178; MR 1883-84, pp 312, 313; MR 1885, p 201; MR 1886, p 104; MR 1887, pp 58, 59; MR 1888, pp 36, 37; MR 1889-90, p 49; MR 1891, pp 76, 77 Virginia, granite production ofMR 1891, pp 457, 460 Virginia, gypsum production of......MR 1891, pp 580, 582 pp 120, 125, 129, 130, 131, 133, 134, 135, 136, 137; MR 1883-84, pp 252, 276-277; MR 1885, pp 182, 184, 186; MR 1886, pp 18. 33, 77-81, 98; MR 1887, pp 11, 16; MR 1888, pp 14, 17, 23; MR 1889-90, pp 10, 12, 17, 24, 40; MR 1891, pp 12, 23, 54, 55, 61 Virginia, lead from, statistics of..... Ann 2, p xxviii: MR 1883-84, p 416; MR 1885, p 248 Virginia, lime production ofMR 1888, p 556 Virginia; limestone from Lexington, analysis ofBull 42, p 137 Virginia, limestone production ofMR 1891, p 467 Virginia, manganese deposits in......MR 1882, p 424; MR 1883-84, pp 551-552; MR 1885, pp 305, 307-328; MR 1886, pp 181, 194-196; MR 1887, pp 145, 146, 151-152; MR 1888, pp 124, 125, 132-133; MR 1889-90, pp 127, 135; MR 1891, pp 127, 137 Virginia, marble production ofMR 1891, p 470 Virginia, Mesozoic flora of, the older......Mon vi Virginia; meteoric iron from Pulaski co., description and analysis of.. Bull 90, p 45

Virginia, mineral springs ofBull 32, pp 54-68; MR 1883-84, p 985; MR 1885, p 541; MR 1886, p 719; MR 1887, p 686; MR 1888, p 629; MR 1889-90, p 533; MR 1891, pp 603, 608 Virginia, minerals of, the useful......MR 1882, pp 738-743; MR 1887, pp 799-803 Virginia, Neocene beds ofBull 84, pp 55-67 Virginia, other production ofMR 1891, p 595 MR 1885, pp 504-505; MR 1886, pp 653-654 Virginia; pyrolusite from the Crimora mine, analysis of......MR 1883-84, p 551 Virginia, rocks and coal ofBull 80, pp 29, 86, 112-113 MR 1883-84, p 840; MR 1891, p 572 Virginia, sandstone production ofMR 1891, pp 461, 463 Virginia; spessartite from Amelia county, description and analysis of .. Bull 60, p 129 Virginia, tin ore in....MR 1883-84, pp 599-601; MR 1885, pp 371-376; MR 1891, p 164 Ann 5, p 5; Ann 6, p 8; Ann 7, pp 50, 51; Ann 8, 1, p 101; Ann 9, pp 52-53, 54, 55; Ann 10, 1, p 90; Ann 11, 1, p 36; Ann 12, 1, p 27 Virginia; waters from springs in Loudoun county, analyses ofBull 42, p 147 Virginia; waters from Virginia hot springs, Bath co., analyses of ... Bull 9, pp 33-35 Virginia, zinc and zinc works in Ann 2, p xxix; MR 1882, p 365 Virginia, Nevada, and immediate vicinity, geological map of......Ann 2, pp 292–293 Viscosity of solids......Bull 73 Viscosity, solid, the mechanism of......Bull 94 Vogdes (A. W.), bibliography of Paleozoic Crustacea from 1698 to 1889, including a list of North American species and a systematic arrangement of generaBull 63 Volatility, coefficients of, for aqueous chlorhydric acidBull 60, pp 115-117 Volcanic action in the Grand canyon district......Ann 2, pp 118-119, 122: Mon 11, pp 81-83, 94-97, 104-112, 120-121 Volcanic activity in the Great basin during the epoch of lake Bonneville Ann 2, pp 190-192; Mon I, pp 319-339 Volcanic activity. See, also, Solfataric action. Volcanic areas around the borders of the Plateau country, description of, and map showing the......Ann 6, pp 118-121 Volcanic cones and craters of the Uinkaret plateau, basaltic......Ann 2, pp 118, 121-124; Mon II, pp 104-109 Volcanic dust from Idaho, Montana, and Nebraska, analyses of .. Bull 42, pp 141-142 pp 146-149; Bull 9, p 14 Volcanic eruption in northern California (a late one) and its peculiar lava...Bull 79 Volcanic lavas of Eureka dist., Nev., manner of occurrence of Mon xx, pp 243-249 Volcanic necks in northwestern New Mexico.....Ann 6, pp 167-178 Volcanic phenomena, deposition of quicksilver in relation to Mon XIII, pp 52, 417 Volcanic phenomena, recent and Quaternary, of Mono valley, California.....Ann 8, ı, pp 371-389 •

	Volcanic rocks from the Tewan mountains, New Mexico, a group of, and the
	occurrence of primary quartz in certain basaltsBull 66
	Volcanic rocks of Sepulchre mountain, Yellowstone parkAnn 12, 1, pp 634-650
	Volcanic rocks of the Eureka district, Nevada
	Mon xx, pp 230, 249–253, 348–394
,	Volcanic rocks of the Penokee series, lake Superior districtAnn 10, 1, pp 439-444
'	
	Volcanic rocks of Washoe, Nevada, chemical analyses ofBull 17, p 33
	Volcanio rocks, stratified, of mount Desert id., Me. Ann 8, 11, pp 1037, 1043-1047, 1051
	Volcanie rocks. See, also, Igneous rocks.
	Volcanic soils, origin and nature ofAnn 12, I, pp 239-245
	Volcanic source of the heat of the Comstock lode
	Volcanism; dike of peridotite in KentuckyBull 38
	Volcanism in AlaskaBull 84, p 268
	Volcanism in relation to diastrophism in the Sierra nevada Ann 8, 1, pp 428-430
	Volcanism; traps of the Newark system, N. J. region, relations of the Bull 67
	Volcances, cause of, the problem of the Ann 4, pp 183-198
	Volcanoes, HawaiianAnn 4, pp 75-219
	Volcances, relation of, to mountain structure in the Rocky mountains Mon XII, p 27
•	Volcanoes. See, also, Igneous rocks.
	Vulcanized India rubber, the solution of
	Wages and labor at coal mines of the United States
	pp 169–171; MR 1891, pp 203–204
	Walcott (C. D.), administrative report for 1882-83 Ann 4, pp 44-48
	Walcott (C. D.), administrative report for 1883-84Aun 5, pp 52-55
-	Walcott (C. D.), administrative report for 1884-85
	Walcott (C. D.), administrative report for 1885-86 Ann 7, pp 113-117
	Walcott (C. D.), administrative report for 1886-87 Ann 8, 1, pp 174-178
	Walcott (C. D.), administrative report for 1887-88Ann 9, pp 115-120
	Walcott (C. D.), administrative report for 1888-89 Ann 10, 1, pp 160-162
	Walcott (C. D.), administrative report for 1889-90Ann 11, I, pp 102-106
	Walcott (C. D.), administrative report for 1890-91Aun 12, 1, pp 106-111
	Walcott (C. D.), Cambrian faunas of North AmericaBull 10; Bull 30
	Walcott (C. D.), correlation papers—CambrianBull 81
	Walcott (C. D.), paleontology of the Eureka district
	Walcott (C. D.), systematic list of fossils of each geological formation in the
	Eureka district, NevadaMon xx, pp 317-333
	Walcott (C. D.), the fauna of the lower Cambrian or Olenellus zoneAnn 10, 1,
	pp 509-763
	Walcott (C. D.), the North American continent during Cambrian timeAnu 12, I,
	pp 523-568
	Wales, Cambrian rocks ofBull 81, pp 373-374
	Wales, fossil plants of, literature of the Ann 8, 11, pp 683-684
	Wales, lower Cambrian strata and fauna ofAnn 10, 1, p 580
	Wales, phosphate deposits of
	Wales. See, also, Great Britain.
	Walker (J. A.), graphite, statistics ofMR 1882, pp 590-594; MR 1883-84, pp 915-919
٠.	Walker lake and river, Nevada, analysis of water of
	Ward (L. F.), administrative report for 1881-82Ann 3, pp 26-29
	Ward (L. F.), administrative report for 1882-83
	Ward (L. F.), administrative report for 1883-84
	Ward (L. F.), administrative report for 1884-85Ann 6, pp 81-85
	Ward (L. F.), administrative report for 1885-86Ann 7, pp 123-126
	Ward (L. F.), administrative report for 1886-87Ann 8, 1, pp 184-188
	Ward (L. F.), administrative report for 1887-88Ann 9, pp 128-131
	Ward (L. F.), administrative report for 1888-89 Ann 10, I, pp 169-175

Ward (L. F.), administrative report for 1889-90...... Ann 11, I, pp 114-123 Ward (L. F.), administrative report for 1890-91......Ann 12, I, pp 120-125 Ward (L. F.), geographical distribution of fossil plantsAnn 8, 11, pp 663-960 Ward (L. F.), sketch of paleobotany......Ann 5, pp 357-452 Ward (L. F.), synopsis of the flora of the Laramie group Ann 6, pp 399-557 Ward (L. F.), types of the Laramie flora......Bull 37 Warder (R. B.), coefficients of volatility for aqueous chlorhydric acid......Bull 60, pp 115-117 Warwickite from Edenville, Orange county, New York, analysis of Bull 64, p 41 Wasatch group of rocks, literature and correlation of theBull 83 pp 117-126, 139, 145-146 Wasatch mountains, Archean and Algonkian literature of the Bull 86, pp 289-295 Wasatch mountains, geologic section of the Ann 2, p 217; Ann 10, 1, pp 549-550; Mon XII, p 58; Mon XX, p 206; Bull 30, p 37; Bull 81, p 157 Wasatch mountains, recent growth of the, the testimony of the Bonneville Washington, altitudes in Bull 5, pp 312-313; Bull 72, pp 196, 225-226; Bull 76 Washington, boundary lines of, and formation of territory....Bull 13, pp 31, 128-129 Washington, brick industry of MR 1888, p 564 MR 1889-90, pp 373, 437; MR 1891, pp 461, 463, 464, 468 Washington, Chico-tejon series of rocks inBull 51, pp 28-32 Washington, clay deposits of MR 1891, pp 525-526 Washington, coal area and statistics of Ann 2, p xxviii; MR 1882, pp 95-96; MR 1883-84, pp 12, 99-100; MR 1885, pp 11, 70; MR 1886, pp 225, 230, 357-367; MR 1887, pp 169, 171, 367-373; MR 1888, pp 170, 171, 381-385; MR 1889-90, pp 147, 275-276; MR 1891, pp 180, 331-341 Washington, coke in, the manufacture ofMR 1883-84, p 206; MR 1885, pp 80, 119-120; MR 1886, pp 378, 384, 423; MR 1887, pp 383, 389, 422; MR 1888, pp 395, 400, 426-427; MR 1891, pp 360, 361, 366, 396 Washington, constitution of, extract from the, relating to irrigation...Ann 11, 11, p 241 Washington, Cretaceous rocks of Bull 82, pp 181, 183, 184, 187, 194 • Washington, fossils from Ann 8, 11, pp 923-924 Washington, glaciers, existing, of the United States Ann 5, pp 303-355 MR 1882, pp 172, 174, 176, 177, 178, 182; MR 1883-84, pp 312, 313, 314, 315; MR 1885, pp 201, 203; MR 1886, pp 104, 105; MR 1887, pp 58, 59; MR 1888, pp 36, 37; MR 1889-90, p 49; MR 1891, pp 75, 77, 78, 79 Washington, iron and steel from, statistics ofMR 1882, pp 129, 131; MR 1883-84, pp 252, 288; MR 1885, p 182; MR 1886, p 18; MR 1887, p 11; MR 1888, p 15; MR 1889-90, pp 10, 17, 40 Washington, limestone production ofMR 1891, pp 464, 468 Washington, mineral springs ofBull 32, pp 217-218; MR 1889-90, p 534; MR 1891, pp 603, 608 Washington, minerals of, the usefulMR 1882, p 775; MR 1887, pp 803-804 Washington, Neocene deposits ofBull 84, pp 227-230 Washington; Puget group, the Molluscan fauna of theBull 51, pp 49-63 Washington, river courses in, changes in, due to glaciationBull 40 Washington, Tejon and Puget strata of.....Bull 83, pp 103, 107 Washington, Oregon, and California, Cenozoic epoch in, general considerations on the.....Bull 84, pp 269-273 Washington (H.S.) and Hillebrand (W.F.), notes on certain rare copper minerals from Utah......Bull 55, pp 38-47 Washoe district, Nev., development of crystallization in igneous rocks of Bull 17 Washoe district, Nevada, rocks from the, analyses of Mon xx, p 282; Bull 17, p 33 •

.

بعن

÷,

.

Washoe district and Comstock lode, Nevada, geology of the
Washoe district, Nevada. See, also, Comstock lode. Water above 100°, the compressibility of, and its solvent action on glassBull 92,
pp 78 -84
Water, action of, in formation of cherty iron carbonates
Water, action of, in formation of iron oresAnn 10, 1, pp 415–417
Water, analyses of, from— Alabama :
artesian well at Fitzpatrick'sBull 55, p 91
Arkansas :
Happy hollow springBull 55, p 92
Potash sulphur springs, Garland countyBull 55, p 92
springs at Hominy hill
California:
Borax lake
· •
Honey lake valley
lake Tahoe
Matilija hot springs near San Buenaventura Bull 60, p 174
Mono lakeAnn 8, 1, pp 292-296; Bull 9, pp 26, 27; Bull 42, p 149
Owens lake
Sulphur bank
Truckee river
Colorado:
spring near DenverBull 60, p 174
Florida:
artesian wells at St. AugustineBull 64, p 59
Georgia :
artesian well at AlbanyBull 55, p 91
artesian well at AmericusBull 55, p 91
artesian well at MontezumaBull 55, p 91
artesian well at SmithvilleBull 55, p 91
Savannah river and artesian well at SavannahBull 55, p 91; Bull 64, p 59
Illinois:
spring at McLeansboroughBull 60, p 172
Iowa:
artesian wells at Story city
Kentucky:
Murray well, one mile north of FrankfortBull 64, p 57
Maine:
spring near ParisBull 55, p 91
Mississippi :
well near ClintonBull 64, p 60
Missouri :
spring at Webster grove, near St. LouisBull 78, p 129
well at Lebanon, Laclede countyBull 60, p 172
Montana:
Emigrant gulch warm springs, Yellowstone valleyBull 9, p 31
Unione bet availe springs, renowswite valies
Helena hot springs
Livingston warm springsBull 9, p 31
Matthews' warm springs, near BozemanBull 27, p 75
Mill creek cold spring, Yellowstone valleyBull 9, p 32
White sulphur springs, Meagher countyBull 27, p 75
Nevada:
hot spring, foot of Granite mountainBull 9, p 24
hot spring at Hot spring station, C. P. R. R

:

488 PUBLICATIONS OF THE U. S. GEOLOGICAL SURVEY. [BUIL. 100.

`

Water, analyses of, from-continued. Nevada-continued. New Mexico: mineral spring one mile west of Santa Fé......Bull 27, p 76 spring near fort Wingate......Bull 55, p 92 New Zealand: springs...... Ann 9, p 673 North Carolina: spring twenty miles from Charlotte, Lincoln countyBull 60, p 171 Oregon: Tennessee: spring at Mountain city......Bull 64, p 58 Utah: Bear riverBull 9, p 30 Beck's hot springs, near Salt lake cityBull 42, p 148 Utah hot springs, eight miles north of OgdenBull 9, p 30 Utah lake.....Bull 9, p 29 Virginia: springs in Loudoun county......Bull 42, p 147 Virginia hot springs, Bath countyBull 9, p 33 Yellowstone national park: Mammoth hot springs Ann 9, p 639 Water, apparatus for determination of, in mineral analysisBull 78, pp 84-86 Water, artesian, chemical impregnations of......Ann 5, pp 165-167 Water, artesian; requisite and qualifying conditions of artesian wells......Ann 5, pp 125-173 Water, artesian, temperature of Ann 5, p 165 Water-bearing beds, character of...... Ann 5, pp 135-137 Water supply, dangerous, conditions of Ann 12, I, pp 342-344 Water supply of Mono lake, California Ann 8, 1, p 287 Water vapor, influence of, in producing favalite and various structures in ob-Water vapor, rôle of, in molten magmas......Bull 66, pp 26-29 Waters and wells, artesian, for irrigation in western United States and in variious countries.....Ann 11, 11, pp 257-278 Waters, mineral, of the United States, lists and analyses of theBull 32 Waters, mineral, statistics of......MR 1883-84, pp 978-987; MR 1885, pp 536-543; MR 1886, pp 715-721; MR 1887, pp 680-687; MR 1888, pp 623-630; MR 1889-90, pp 521-535; MR 1891, pp 601-610 Waters, natural, treatment of, in analysis......Bull 47, pp 12-25 Waters of Comstock lode, source and temperatures of ... Mon III, pp 241-243, 252, 390

INDEX.

è

Waters of rivers, springs, oceans, and inland seas, chemistry of ... Mon X1 pp 172-187 Waters of the Yellowstone national park, analyses of; with an account of the methods of analysis employedBull 47 Wave motion, especially in solid media, nature and mechanism of ... Ann 9, pp 390-409 Wave work on shores......Ann 5, pp 80-99; Mon 1, pp 29-60; Mon XI, pp 88-99 Weathering, analysis of, and the results of, in the Grand canyon......Ann 2, рр 161-166; Mon II, pp 245-249 Weathering of rocks and origin of the red color of certain formations Bull 52 Weathering, products of, in massive rocks......Bull 62, pp 213-214 Weathering. See, also, Degradation. Webber lake, California, surveyed as a reservoir site Ann 11, 11, pp 175, 181-182 Websterite from North Carolina and Maryland, analyses ofBull 78, p 122 Weed (W. H.), travertine and siliceous sinter of hot springs Ann 9, pp 613-676 pp 958-977; MR 1885, pp 544-557 Weeks (J. D.), manganese, statistics of ... MR 1885, pp 303-356; MR 1886, pp 180-213; MR 1887, pp 144-167; MR 1888, pp 123-143; MR 1889-90, pp 127-136; MR 1891, pp 126-146 Weeks (J. D.), natural gas, statistics of... MR 1885, pp 155-179; MR 1886, pp 488-516; MR 1887, pp 464-502; MR 1888, pp 481-512; MR 1889-90, pp 366-372; MR 1891, pp 436-451 Weeks (J. D.), petroleum, statistics of...MR 1886, pp 439-487; MR 1887, pp 436-463; MR 1888, pp 442-480; MR 1889-90, pp 287-365; MR 1891, pp 403-435 Weeks (J. D.), the manufacture of coke, statistics of MR 1883-84, pp 144-213; MR 1885, pp 74-129; MR 1886, pp 378-438; MR 1887, pp 383-435; MR 1888, pp 395-441; MR 1891, pp 357-402 Weiser river basin, Idaho, hydrography of Ann 11, 11, pp 89-92, 106 Wells, artesian, requisite and qualifying conditions of Ann 5, pp 125-173 Wells, artesian, in Kansas Ann 11, 11, p 271; Bull 57, pp 13, 30, 48 Wells, artesian, irrigation by Ann 5, pp 148-150; Ann 11, 11, pp 257-278 Wells, the art of sinking......Ann 5, pp 168-170 West Indies, fossil plants of, literature of theAnn 8, 11, pp 819-820 West Indies, geological maps of, listed Bull 7, pp 146-148 West Virginia, altitudes inBull 5, pp 314-316; Bull 76 West Virginia; bituminous coal field in Pennsylvania, Ohio, and West Virginia, stratigraphy of theBull 65 West Virginia, boundary lines ofBull 13, p 92 West Virginia, brick industry of MR 1887, p 536; MR 1888, pp 564, 566, 569 West Virginia, bromine industry of MR 1883-84, pp 851-852; MR 1885, pp 846-847; MR 1886, p 642; MR 1887, p 626; MR 1888, p 613; MR 1889-90, p 493; MR 1891, p 579 West Virginia, building stone from, statistics of MR 1882, p 451; MR 1887, p 521; MR 1889-90, pp 373, 437-438; MR 1891, pp 461, 463, 464, 468 West Virginia, clay deposits and industry ofMR 1891, p 515 West Virginia, coal area and statistics of Ann 2, p xxviii; MR 1882, pp 83-85; MR 1883-84, pp 12, 90-98; MR 1885, pp 11, 71; MR 1886, pp 225, 230, 369-374; MR 1887, pp 169, 171, 373-379; MR 1888, pp 169, 171,

385-389; MK 1889-90, pp 147, 277-280; MR 1891, pp 180, 341-351 West Virginia; coal from Jefferson county, analysis of......Bull 42, p 146 West Virginia; coal from Randolph county, analyses of.....Bull 27, pp 73-74 West Virginia, coal and coke from, analyses of.....Bull 64, p 54 490 PUBLICATIONS OF THE U. S. GEOLOGICAL SURVEY. [BULL 100.

West Virginia; coal and coke from near Piedmont, analyses of......Bull 60, p 169 West Virginia, Coal measures of......Bull 80, pp 87,88 West Virginia; coal mining in the Kanawha valley MR 1883-84, pp 131-143 West Virginia; coals from Barbour county, analyses of Bull 78, p 128 West Virginia, coke in, the manufacture of......MR 1883-84, pp 207-213; MR 1885, pp 80, 120-129; MR 1886, pp 378, 384, 424-429; MR 1887, pp 383, 389, 422-431; MR 1888, pp 395, 427-441; MR 1891, pp 360, 366, 396-401 West Virginia, forestry investigations inAnn 5, pp 64-66; Ann 6, p 93 West Virginia, geologic and paleontologic investigations in Ann 5, pp 52, 53; Ann 6, pp 24, 25, 31, 36; Ann 7, pp 65, 67; Ann 8, 1, p 130; Ann 9, p 77; Ann 10, 1, pp 119-120; Ann 12, 1, pp 55, 78 West Virginia, geologic maps of, listed.....Bull 7, pp 109, 111, 112 West Virginia, iron and steel from, statistics of......Aun 2, p xxviii; MR 1882, pp 120, 125, 129, 130, 131, 133, 134, 135, 136, 137; MR 1883-84, p 252; MR 1885, pp 182, 184, 186; MR 1886, pp 18, 33, 81; MR 1887, pp 11, 16; MR 1888, pp 14, 17, 23; MR 1889-90, pp 10, 12, 17, 24, 34; MR 1891, pp 12, 27, 54, 55, 61 West Virginia; iron ore, brown, from Randolph county, analyses of .. Bull 27, pp 72-73 West Virginia, limestone production ofMR 1891, pp 464, 468 -West Virginia; limestones from below Wheeling, analyses ofBull 9, p 17 West Virginia; limonite from Canaan mountain, analysis ofBull 9, p 18 West Virginia, mineral springs of......Bull 32, pp 69-73; MR 1883-84, p 985; MR 1885, p 541; MR 1886, p 719; MR 1887, p 686; MR 1888, p 629; MR 1889-90, p 534; MR 1891, pp 603, 608 West Virginia, minerals of, the useful..... MR 1882, pp 743-745; MR 1887, pp 804-896 West Virginia, mining laws of MR 1886, pp 741-746 West Virginia, natural-gas localities and statistics of ... MR 1883-84, pp 236, 237, 243; MR 1885, p 167; MR 1886, p 504; MR 1887, pp 466, 484; MR 1889-90, p 367; MR 1891, p 438 West Virginia, petroleum localities and statistics ofMR 1882, p 189; MR 1883-84, p 216; MR 1885, pp 146-147; MR 1886, p 441; MR 1887, pp 438, 451, 463; MR 1889-90, pp 292, 329-332; MR 1891, pp 405, 407, 431 West Virginia, salt from, statistics of MR 1882, pp 532-534, 539-541; MR 1883-84, pp 827, 839-840; MR 1885, pp 474, 479; MR 1886, pp 628, 637; MR 1887, pp 611, 620; MR 1888, pp 597-598, 604; MR 1889-90, pp 482, 488; MR 1891, p 572 West Virginia, sandstone production of MR 1891, pp 461, 463 West Virginia, topographic work in Ann 5, pp 6-8; Ann 6, pp 8, 9, 10; Ann 7, 50, 51, 53; Ann 8, 1, p 101; Ann 9, p 53; Ann 10, I, p 92; Ann 11, I, p 37; Ann 12, I, p 27 West Virginia; Wheeling deep well (4,471 feet), determination of underground temperature gradients at the.....Ann 12, I, p 63 Wet and Sangre de Cristo mountains, Colorado, Archean and Algonkian literature of theBull 86, pp 313-314 Whetstones and oilstones, statistics of MR 1889-90, p. 460; MR 1891, pp 553-555 White (C. A.), administrative report for 1882-83 Ann 4, pp 42-44 White (C. A.), administrative report for 1883-84Ann 5, pp 50-51 White (C. A.), administrative report for 1884-85 Ann 6, pp 72-74 White (C. A.), administrative report for 1885-86 Ann 7, pp 117-120 White (C. A.), administrative report for 1886-87Ann 8, pp 1, 178-181 White (C. A.), administrative report for 1887-88 Ann 9, pp 120-123 White (C. A.), administrative report for 1888-89..... Ann 10, 1, pp 162-165 White (C. A.), administrative report for 1889-90......Ann 11, I, pp 107-109 White (C. A.), administrative report for 1890-91Ann 12, I, pp 112-115 White (C. A.), correlation papers, CretaceousBull 82 White (C. A.), fossil Ostreidæ of North America......Ann 4, pp 273-430 - WARMAN.]

نې: مړي

!.

	White (C. A.), fresh-water invertebrates of the North American JurassicBull 29
	White (C. A.), geology and physiography of portions of Colorado, Utah, and Wyoming
	White (C. A.), invertebrate fossils from the Pacific coastBull 51
	White (C. A.), marine Eocene, fresh-water Miocene, and other fossil Mollusca
<u>,</u>	of western North America
•	White (C. A.), Mesozoic and Cenozoic paleontology of CaliforniaBull 15
	White (C. A.), Mesozoic fossilsBull 4
	White (C. A.), new Cretaceous fossils from CaliforniaBull 22
-	White (C. A.), nonmarine fossil Mollusca of North AmericaAnn 3,
-	pp. 403-550; Bull 18, pp 17-19
	White (C. A.), remarks on the genus Aucella, with especial reference to its oc-
	currence in California
	White (C. A.), the relation of the Laramie Molluscan fauna to that of the suc-
	ceeding fresh-water Eccene and other groupsBull 34
	White (C. A.), the Texan Permian and its Mesozoic types of fossilsBull 77
	White (D.), flora of the ontlying Carboniferous basins of southwestern Mis- souri
	White (I. C.), comparative stratigraphy of the bituminous coal field of the
	northern half of the Appalachian fieldBull 65
	White Mountains, Archean and Algonkian literature of theBull 86, 350-352
	White pine shale at Eureka, Nevada
	White river group of rocks of South Dakota, Colorado, and Wyoming Bull 84,
	pp 289-292, 304-305, 311-312
3	pp 289-292, 304-305, 311-312 Whitfield (J. E.), a new meteorite from MexicoBull 64, pp 29-30
	Whitfield (J. E.), analyses of natural borates and borosilicatesBull 55, pp 56-62
	Whitfield (J. E.), analyses of six new meteoritesBull 60, pp 103-114
	Whitfield (J. E.), dumortierite from New York and ArizonaBull 60, pp 133-135
	Whitfield (J. E.), meteorites from Johnson county, Arkansas, and Allen county,
	Kentucky
	Whitfield (J. E.), scorodite from the Yellowstone national parkBull 55, pp 65-66
	Whitfield (J. E.), the indirect estimation of chlorine, bromine, and iodine by
	the electrolysis of their silver salts, with experiments on the converti- bility of the silver salts by the action of alkaline haloidsBull 42, pp 89–93
	Whitfield (J. E.) and Diller (J. S.), dumortierite from Harlem, New York, and
	Clip, Arizona
	Whitfield (J. E.) and Gooch (F. A.), analyses of waters of the Yellowstone
	national park, with an account of the methods of analysis employed. Bull 47
	Whitfield (R. P.), Brachiopoda and Lamellibranchiata of the Raritan clays
	and greensand marls of New Jersey
	Whitfield (R. P.), Gasteropoda and Cephalopoda of the Raritan clays and
	greensand marls of New Jersey
	Whiting (H. L.), successive surveys in Martha's vineyard by Ann 7, pp 361-363
	Whitney (J. D.), hypsometric method of
	Wilber (F. A.), apatite, statistics of MR 1882, p 521 Wilber (F. A.), clays, statistics of MR 1883-84, pp 676-711
	Wilber (F. A.), fire-clay in the eastern divisionMR 1882, pp 465-469
•	Wilber (F. A.), gypsum, statistics ofMR 1883-84, pp 809-815
	Wilber (F. A.), marls, statistics ofMR 1882, pp 522-526; MR 1883-84, p 808
	Willemite from the Trotter mine, Franklin, New Jersey, description and
	analysis ofBull 60, p 130
	Williams (A.), jr., administrative report for 1882-83Ann 4, pp 59-72
	Williams (A.), jr., administrative report for 1883-84Ann 5, pp 63-64
	Williams (A.), jr., administrative report for 1884-85Ann 6, pp 88-93
	Williams (A.), jr., administrative report for 1885-86 Ann 7, pp 130-134

•

.

...

Williams (A.), jr., gold and silver conversion tablesBull 2
Williams (A.), jr., list of ores, minerals, and mineral substances of industrial
importance in IdahoMR 1882, pp 770-771
Williams (A.), jr., mineral resources of the United States in 1882 MR 1882
Williams (A.), jr., mineral resources of the United States in 1883 and 1884. MR 1883-84
Williams (A.), jr., popular fallacies regarding precious-metal ore depositsAnn 4, pp 253-271
Williams (A.), jr., useful minerals of the United States; a list by statesMR 1887, pp 688-812
Williams (G. H.), gabbros and associated hornblende rocks near Baltimore,
MarylandBull 28
Williams (G. H.), reports on studies of the crystalline rocks of Maryland Ann 10,
I, pp 152–154; Ann 11, I, pp 66–67; Ann 12, I, pp 73–74
Williams (G. H.), the greenstone-schist areas of the Menominee and Marquette
regions of Michigan, a contribution to the subject of dynamic metamorph-
ism in eruptive rocksBall 62
Williams (H. S.), correlation papers-Devonian and CarboniferousBull 80
Williams (H. S.), fossil faunas of the upper Devonian, along the meridian of
76° 30' in New YorkBull 3
Williams (H. S.), fossil faunas of the upper Devonian, the Genesee section,
New York
Williamson (R. S.), hypsometric method of
Willis (B.), administrative report for 1888-89Anu 10, I, pp 119-128
Willis (B.), administrative report for 1889-90 Ann 11, I, pp 70-73
Willis (B.), administrative report for 1890-91Aun 12, 1, pp 78-81
Willis (B.), changes in river courses in Washington due to glaciationBull 40
Willis (B.), lignites of the great Sioux reservationBull 21
Wilson (H. M.), irrigation in India
Wind-blown soils
Wind river group of rocks, correlation of the Bull 83, pp 115-125, 140-141, 145-146
Wind river mountains, Archean and Algonkian literature of the Bull 86, pp 279–280
Wind, the trade, confined within narrow vertical limitsAnn 4, p 145
Winds in the lake Bonneville basin in Pleistocene time
Winnemucca lake, Nevada, analysis of water of
Winslow (A.), Arkansas coal
Wisconsin, altitudes inBull 5, pp 317-320; Bull 72, pp 197-198, 204-205; Bull 76 Wisconsin: Archeon formations of the northernation status
Wisconsin; Archean formations of the northwestern statesAnn 5, pp 175-242 Wisconsin, boundary lines of, and formation of, from territory northwest of
Ohio river
Wisconsin, brick industry of
Wisconsin, building stone from, statistics of
MR 1887, pp 514, 516; MR 1888, pp 536, 541, 546; MR
1889-90, pp 373, 438-439; MR 1891, pp 461, 463, 464, 468
Wisconsin, cement production of
Wisconsin, clay deposits of
Wisconsin; copper-bearing rocks of lake Superior, nature, structure, and ex-
tent of the Ann 3, pp 93-188; Mon v
Wisconsin, Cambrian rocks in, correlation of theBull 81, pp 171-181, 331
Wisconsin, coke in, the manufacture of
MR 1891, pp 361, 366, 401-402
Wisconsin; driftless area of the upper Mississippi valleyAnn 6, pp 199-322 Wisconsin, fossile from
Wisconsin, fossils fromAnn 8, 11, p 894; Mon XVI, pp 47, 51, 62, 66 Wisconsin, geologic and paleontologic investigations inAnn 3, p 19; Ann 5,
pp 20, 21, 24-25, 52-53; Ann 6, pp 31, 34-35, 37, 38, 74, 75; Ann 7, pp 71, 83;
Ann 8, I, p 143; Ann 9, pp 72, 86; Ann 10, I, pp 125, 129; Ann 11, I, pp 76, 104
o, o, Fo, o, FF, oo, Ann ro, o, PP mo, mo, and H, b, PP to, IVE

1

-.1

Wisconsin, geologic maps of, listed......Bull 7, pp 89-101, 164-166 381-382, 384-385; Ann 7, p 157 MR 1882, pp 120, 125, 129, 130, 131, 133, 135, 136, 137; MR 1883-84, p 252; MR 1885, pp 182, 184, 186; MR 1886, pp 14, 18, 62-73; MR 1887, pp 11, 16, 34-39; MR 1888, pp 14, 17, 23; MR 1889-90, pp 10, 12, 17, 30, 40; MR 1891, pp 54, 55, 61 MR 1883-84, pp 416, 425; MR 1885, p 248; MR 1886, p 148 Wisconsin, lime production ofMR 1887, p 533; MR 1888, p 556 Wisconsin; limestone from Calumet and Winnebago counties, analyses ofMR 1889-90, p 439 Wisconsin, limestone production of......MR 1891, pp 464, 468 Wisconsin, manganese deposits in......MR 1886, pp 188-190; MR 1887, p 151; MR 1888, p 128 Wisconsin, mineral springs ofBull 32, pp 151-157; MR 1883-84, p 986; MR 1885, p 541; MR 1886, p 719; MR 1887, p 687; MR 1888, p 629; MR 1889-90, pp 534-535; MR 1891, pp 603, 609 Wisconsin, minerals of, the useful......MR 1882, pp 745-747; MR 1887, pp 806-808 Wisconsin, ocher production of MR 1891, p 595 Wisconsin; on secondary enlargements of mineral fragments in certain rocks (mostly from Michigan, Wisconsin, and Minnesota).....Bull 8 Wisconsin; on the classification of the early Cambrian and pre-Cambrian formations; a brief discussion of principles, illustrated by examples drawn mainly from the lake Superior region......Ann 7, pp 365-454 Wisconsin, Penokee iron-bearing series of Mich. and .. Ann 10, I, pp 341-508; Mon XIX Wisconsin, residuary clays from, analyses ofBull 27, pp 67-68 Wisconsin; rock, ferruginous, from Penokee iron range, analysis of Bull 42, p 138 Wisconsin, sandstone production of MR 1891, pp 461, 463 Wisconsin, topographic work in.....Ann 9, p 57; Ann 10, 1, p 94; Ann 11, 1, p 38; Ann 12, 1, p 29 Wisconsin, zinc deposits and statistics of Ann 2, p xxix; MR 1882, pp 366, 367; MR 1886, p 156; MR 1889-90, p 88 Wisconsin and Michigan, rocks from Menominee river, analyses of Bull 55, p 81 Witham (Henry T. M.), biographical sketch of Ann 5, pp 372-373 Wolff (J.E.), study of the geology of the Crazy mountains of Mont....Ann 11, I, p 55 Wolframite, German, partial analysis of MR 1883-84, p 575 Wood, silicified species of, from the Potomac formationBull 56, pp 43-52 Wood, fossil, and lignite of the Potomac formationBull 56 Wood rivers, Snake river basin, hydrography of Ann 11, 11, pp 83-85, 106 Woodward (R. S.), administrative report for 1886-87 Ann 8, 1, pp 121-124 Woodward (R.S.), administrative report for 1887-88.....Ann 9, pp 68-71 Woodward (R. S.), administrative report for 1888-89 Ann 10, I, pp 106-108 Woodward (R. S.), administrative report for 1889-90 Ann 11, I, pp 128-129 Woodward (R. S.), deformation of the geoid by the removal, through evapo-Woodward (R. S.), elevation of the surface of the Bonneville basin by expan-Woodward (R. S.), formulas and tables to facilitate the construction and use of maps.....Bull 50 Woodward (R. S.), latitudes and longitudes of certain points in Missouri, Kansas, and New Mexico.....Bull 49 Woodward (R.S.), report on astronomical work of 1889 and 1890......Bull 70 Woodward (R.S.), the form and position of the sea-levelBull 48

494 PUBLICATIONS OF THE U. S. GEOLOGICAL SURVEY. (BULL 102.

Wright (G. F.), the glacial boundary in western Pennsylvania, Ohio, Kentucky, Indiana, and Illinois.....Bull 58 Wyoming. altitudes inBull 5, pp 321-325; Bull 72, pp 196, 225; Bull 76 Wyoming, boundary lines of, and formation of territory......Bull 13, pp 32,123 Wyoming, Cambrian rocks of, correlation of the Bull 81, pp 211-214, 349-351 Wyoming, coal area and statistics of Ann 2, p xxviii; MR 1882, pp 85-89; 1883-84, pp 12, 100-104; MR 1885, pp 11, 71-73; MR 1886, pp 225, 230, 374-377; MR 1887, pp 169, 171, 380-382; MR 1888, pp 169, 171, 390-394; MR 1889-90, pp 147, 280-286; MR 1891, pp 180, 351-356 Wyoming coals, analyses of MR 1889-90, pp 282, 284 Wyoming, coke industry of......MR 1891, pp 360, 366, 402 MR 1883-84, pp 329, 342; MR 1885, p 210; MR 1886, p 112; MR 1887, pp 69, 76; MR 1888, p 54; MR 1889-90, p 60; MR 1891, pp 83-84 Wyoming, Cretaceous rocks ofBull 82, pp 153, 154, 156, 161 Wyoming; Dinocerata, an extinct order of gigantic mammals (remains found 289, 290, 300, 308; Ann 5, p 249; Ann 6, pp 549-556; Ann 8, 11, pp 906–908; Bull 29, pp 19, 22; Bull 34, pp 22, 23, 25, 29, 30 Wyoming, geologic and paleontologic investigations in Ann 4, p 41; Ann 5, pp 49, 57; Ann 6, p 72; Ann 7, pp 112, 118, 119; Ann 8, I, p 173; Ann 9, p 114; Ann 10, 1, p 159; Ann 11, 1, pp 101, 123; Ann 12, 1, p 119 Wyoming, geologic maps of, listed......Bull 7, pp 115, 116, 169, 170 Wyoming; geology and physiography of a portion of northwestern Colorado 177, 178, 182; MR 1883-84, pp 312, 313; MR 1885, p 201; MR 1886, pp 104, 105; MR 1887, pp 58, 59; MR 1888, pp 36, 37; MR 1889-90, p 49; MR 1891, pp 76, 77 133, 135, 136, 137, 147; MR 1883-84, p 285; MR 1885, p 184; MR 1886, p 18; MR 1887, p 11; MR 1888, pp 15, 35 Wyoming, mineral springs of......Bull 32, pp 183-184 Wyoming, minerals of, the useful...... MR 1882, pp 758-759; MR 1887, pp 808-810 Wyoming, Neocene beds ofBull 84, pp 309-312 Wyoming, petroleum localities and statistics ofMR 1882, p 211; MR 1883-84, pp 217-218; MR 1885, pp 153-154; MR 1888, pp 466-467; MR 1889-90, pp 363-365 Wyoming, salt from, statistics of MR 1882, pp 532-534, 541 Wyoming, sandstone production of......MR 1891, pp 461, 463 Wyoming, soda deposits worked in Bull 60, pp. 42-46; MR 1885, pp 550-554 Wyoming; types of the Laramie flora (largely from Wyoming)......Bull 37 Wyoming, Colorado, and Utah, geology and physiography of portions of Ann 9, pp 677-712 Wyoming and Gros ventre ranges, Archean and Algonkian literature of theBull 86, p 280 Wyoming conglomerate of Wyoming and UtahBull 84, pp 311, 313 Xanthitane from Green river, Henderson county, North Carolina Bull 60, p 135 Yale (C. G.), boraxMR 1889-90, pp 494-506 Yale (C. G.), iron on the Pacific coast ... MR 1883-84, pp 286-290; MR 1885, pp 196-199 Yale (C. G.), minor minerals of the Pacific coast.....MR 1882, pp 662-663 .

.

,

.

Yellowstone basin, hydrography of Ann 11, 11, pp 36-38, 93, 107; Ann 12, 11, pp 236-238
Yellowstone lake, altitude, area, discharge, etc., ofAnn 9, p 93
Yellowstone national park, analyses of waters of the, with an account of the
methods of analysis employedBull 47
Yellowstone national park, fayalite from the, analysis ofBull 27, p 63
Yellowstone national park; formation of travertine and siliceous sinter by the
vegetation of hot springsAnn 9, pp 613-676
Yellowstone national park, fossils from the Ann 8, 11, pp 909-910
Yellowstone national park, geologic and paleontologic investigations in
theAnn 5, pp 15-18; Ann 6, pp 54-58; Ann 7, pp 87-89;
Ann 8, 1, pp 149–151; Ann 9, pp 91–94, 128–129; Ann 10, 1, pp
23-25, 132-136, 169-170; Anu 11, 1, pp 83-85; Anu 12, 1, pp 56, 94
Yellowstone national park, geologic maps of the, listed
Yellowstone national park, Mammoth hot springs, analyses of waters from
the
Yellowstone national park, Obsidian cliffAnn 7, pp 249-295
Yellowstone national park, reasons for the maintenance of the Ann 5, pp 17-18
Yellowstone national park, scorodite from theBull 55, pp 65-66
Yellowstone national park, topographic work in the
Aun 6, pp 14–15; Ann 7, p 57; Ann 9, p 60
Yosemite valley, California, origin of the
Zamieæ of the older Mesozoic of Virginia
Zamiese of the Potomac or younger Mesozoic
Zeolite, derivation of, from feldspar
Zeolites from the basalt of Table mountain, ColoradoBull 20, pp 15-38
Zickenite from San Juan county, ColoradoBull 20, pp.93-95
Zinc deposits of Missouri, investigation of the
Zinc, mining and metallurgy of, in the United StatesMR 1882, pp 358-386
Zinc ores, analyses of
Zinc, statistics of MR 1882, pp 346-386;
MR 1883-84, pp 474-491; MR 1885, pp 272-283; MR 1886, pp 154-159; MR 1887,
pp 113-117; MR 1888, pp 92-96; MR 1889-90, pp 88-93; MR 1891, pp 111-116
Zinc sulphide, solubility of
Zinc, the principal foreign producers ofMR 1882, pp 356-358; MR 1883-84,
pp 480-491; MR 1885, pp 276-283; MR 1886, p 159; MR 1888, pp 95-96
Zircon from near Pike's peak, ColoradoBull 20, pp 66-67
Zirconium mineral from Colorado, an ill-definedBull 55, p 52
Zirconium, statistics of
Zirkel (F.), report of, on a lithological collection from the Washoe district,
Nevada, quoted
Zoisite, a component of metamorphic rocks in the Coast ranges of Cali-
fornia
Zoisite a product of mineralogical metamorphismBull 62, p 210 Zoisite an evidence of metamorphismMon XIII, pp 129–130
Zubi platean mount Taplan and the
Zuñi plateau, mount Taylor and theAnn 6, pp 105–198 Zunyite, a new mineral from San Juan county, ColoradoBull 20,pp 100–105

0


.

_

. , ī • ٠ • . • . i : • į ļ

-.

. • • • · .



.

• •

-

•

. . . . •

Starterd University Libranes

.

Ϊ.

,

